

```
*A Street, H.P., Private way, from 33 Fulton
Street to 1406 Hyde Park Avenue.
```

A Street, S.B., Public way, from 347 Congress Street to between 200 and 220 Dorchester Avenue.

iii.	
1 - 121, 2 - 130	6
	1
	2
	5
	02127
123 - 331, 132 - 330	6
	1
	2
	5
	02210

Abbot Street, Dor., Public way, from 798 Blue Hill Avenue to opposite 214 Harvard Street.

rivenue to opposite 214 Harvara Street.	
1 - 35	14
	9
	4
	3
	02124
2 - 36	14
	7
	4
	3
	02124

Abbotsford Street, Rox., Public way, from 108 Crawford Street to 340 Walnut Avenue.

Abby Road, Bri., Public way, from 64 Waverly Street to approximately 275 feet southwesterly.

Aberdeen Street, B.P., Public way, from 857 Beacon Street to approximately 376 feet southeasterly at the M.B.T.A. Railroad.

Acacia Road, W.R., Public way, from Ansonia Road to 2231 Centre Street.

 *Academic Way, Bri., Private way, from North Harvard Street to Science Drive.

Wd

Academy Court, Rox., Public way, from Academy Road to approximately 150 feet northerly.

Academy Road, Rox., Public way, from opposite 1647 Columbus Avenue to approximately 640 feet southeasterly.

Academy Terrace, Rox., Public way, from Academy Road to approximately 150 feet northerly.

Academy Hill Road, Bri., from 344 Wash-ington Street to southwest of William Jackson Avenue.

Public way, from 344 Washington Street to approximately 48 feet southwest of Rushmore Street.

*Private way, from the end of the public way to southwest of William Jackson Avenue.

Acadia Street, S.B., Public way, from 853 East First Street to 832 East Second Street.

Adams Place, S.B., Private way, from 346 E

Street to northwesterly.

```
WdPrec Dist PWD Zip
                                                                                    6
                                                                                    3
 2
                                                                                    2
                                                                                    5
 02127
                                                                                    02127
*Achorn Circle, W.R., Private way, from 53
 South Street to southwesterly.
 19
 9
 6
 2
                                                                                        14 - 28
 02130
Ackley Place, W.R., Public way, from 3275
 Washington Street to approximately 215 feet
northwesterly.
 11
 6
 6
 2
 02130
                                                                                        1 - 55
Acorn Street, B.P., Private way, from 5 West
 Cedar Street to opposite 9 Willow Street.
 3
                                                                                        2 - 80
 8
 02108
*Acton Street, H.P., Private way, from 152
Turtle Pond Parkway to opposite 15 Vernon
Street.
 18
 19
 5
 8
 02136
*Ada Street, W.R., Private way, from 195
 Cummins Highway to 8 Seymour Street.
 19
 10
 5
 6
 02131
Adair Road, Bri., Public way, from 387
Faneuil Street to approximately 528 feet
northeasterly.
 22
 7
 9
 4
 02135
Adams Park, W.R.
Note; see Irving W. Adams Park.
```

```
Adams Street, Chsn., Public way, from
 Lowney Way to 61 Winthrop Street.
     1 - 27, 2 - 12
                                          2
                                          3
                                          1
                                      02129
                                          2
                                          1
                                          1
                                      02129
Adams Street, Dor., Public way, from 339
 Bowdoin Street at Eaton Square to 500
 Gallivan Boulevard and after an interval,
 from 429 Gallivan Boulevard to the Boston
 and Milton Boundary Line.
                                         15
                                          3
                                          3
                                          3
                                      02122
                                         15
                                          4
                                          3
                                          3
                                      02122
     59 - 195, 84 - 208
                                         15
                                          9
                                          3
                                          3
                                      02122
     199 - 241, 224 - 256
                                         15
                                          8
                                          3
                                         3/7
                                      02122
     210 - 222
                                         15
                                          6
                                          3
                                          3
                                      02122
     260 - 396
                                         16
                                          2
                                          3
                                          7
                                      02122
     261 - 377
                                         16
                                          1
                                          3
                                      02122
     379 - 447, 400 - 496
                                         16
                                          5
                                          3
                                          7
                                      02122
     457 - 531
                                         16
                                          4
                                          3
```

Dist PWD Zip

Wd

```
Street
                                          WdPrec Dist PWD Zip
                                                                   Street
*Adirondack Place, Dor., Private way, from
2269 Dorchester Avenue to southwesterly.
 17
 13
 3
 7
 02124
Admiral George Dewey Square, B.P., at the
junction of Atlantic Avenue, Federal Street,
 Purchase Street and Summer Street.
 3
 6
 1
 02210
*Adrian Street, Rox., Private way, from 200
Blue Hill Avenue to 108 Dacia Street.
 1
 7
 3
 02125
Agassiz Park, W.R., Public way, from 48
Burroughs Street to approximately 230 feet
 southwesterly.
 19
 8
 6
 02130
Agassiz Road, B.P., from opposite 60 Fenway
 to opposite 55 Park Drive.
  Note; this is a park road, under the care,
 control and custody of the D.C.R.
 7
 8
 02215
Agawam Street, Dor., Public way, from 77
Neponset Avenue to 30 Train Street.
 16
 5
 3
 02122
Agganis Way, B.P.
Note; see Harry Agganis Way.
*Agnes Avenue, H.P., Private way, from 812
 River Street to southerly at the M.B.T.A.
```

Railroad.

18

```
Agri Street, S.B.
 Note; see Joseph Agri Street
Aguadilla Street, B.P., Public way, from 636
 Tremont Street to 664 Tremont Street.
 1
 2
 02118
Ainsley Street, Dor., Public way, from
 opposite
                   Rosemont
                                 Street
            18
 approximately 323 feet southeasterly at the
 Mary Hemenway Playground.
 16
 7
 3
 02122
Ainsworth Street, W.R., Public way, from
 1562 Centre Street to 57 Tyndale Street.
     1 - 3
                                          20
                                           4
                                           5
                                           6
                                      02131
     5 - 67, 2 - 68
                                          20
                                           7
                                           6
                                           6
                                      02131
Ainsworth Street Footway, W.R., Public way,
 from 207 Belgrade Avenue to 60 Tyndale
 Street.
 20
 7
 6
 6
 02131
*Akron Place, Rox., Private way, from 30
 Akron Street to northeasterly.
 12
 1
 7
 10
Akron Street, Rox., Public way, from opposite
 21 Alpine Street to 29 Regent Street.
 12
 1
 7
 10
 02119
Alabama Street, Dor., from 170 Almont Street
 to 634 Cummins Highway.
```

Prec

1 - 143, 2 - 144 147 - 241, 148 - 240

Alameda Road, W.R., Public way, from opposite 159 Manthorne Road to 163 Willow Street.

Alaric Street, W.R., Public way, from 2135 Centre Street to 38 Spring Street.

*Alaric Terrace, W.R., Private way, from 30 Alaric Street to southwesterly.

Alaska Street, Rox., Public way, from 125 Blue Hill Avenue to 62 Perrin Street.

Alban Street, Dor., Public way, from 156 Ashmont Street to opposite 74 Welles Avenue at Talbot Avenue.

Albano Street, W.R., Public way, from 75 Kittredge Street to 80 Roslindale Avenue.

1 - 53, 2 - 54

```
55 - 107, 56 - 108
                                       20
                                        2
                                        5
                                        6
                                   02131
```

Albany Street, B.P., Rox., Public way, from Eustis Street between Bethune Way and Dearborn Street to 99 Kneeland Street.

Note; the portion of Albany Street, from 99 Kneeland Street to a point approximately 130 feet northeast of Union Park Street, is under the care, control and custody of the MassDOT.

Albany Street Connector, B.P., Rox., Public way, from Frontage Road between West Fourth Street and Widett Circle to approximately 128 feet southeasterly.

*Albemarle Court, H.P., Private way, from 9 Albemarle Street to 15 Waterloo Street.

```
02136
*Albemarle Street, H.P., Private way, from
 151 Neponset Valley Parkway to 88 Readville
 Street.
 18
 20
 5
 8
 02136
Albemarle Street, Rox., Public way, from 174
 St. Botolph Street to approximately 266 feet
 southeasterly.
 5
 1
 02115
Albemarle Terrace, Rox., Private way, from
 opposite 13 Albemarle Street to northeasterly.
 5
 7
 02115
Albert Place, Dor., Private way, from 309
 Adams Street to southwesterly.
 16
 1
 3
 7
 02122
*Albert Street, Rox., Private way, from
 Prentiss Street between Mindoro Street and
 Tremont Street to Ruggles Street between
 Annunciation Road and Tremont Street.
 4
 7
 10
 02120
Alberta Street, W.R., Public way, from 2053
 Centre Street to 27 Elgin Street.
 20
 5
 6
 6
 02132
Albion Place, Chsn., Public way, from 413
 Main Street to approximately 350 feet
 northeasterly.
 7
 1
 1
```

```
Albion Street, Dor., Public way, from opposite
 34 Clifton Street to opposite 535 Dudley
 Street.
 8
 5
 7
 3
 02119
Albion Street, H.P., Public way, from 41
 Beacon Street to 74 Highland Street.
 16
 5
 8
 02136
Albright Street, W.R., Public way, from
 opposite 34 Keith Street to 277 Vermont
 Street.
 20
 17
 6
 6
 02132
Alcorn Street, Bri., Public way, from between
 and opposite 86 and 120 Ashford Street to
 1055 Commonwealth Avenue.
 21
 3
 9
 4
 02134
Alcott Street, Bri., Public way, from 59
 Franklin Street to 32 Mansfield Street.
 22
 2
 9
 4
 02134
Alden Road, W.R.
 Note; see John Alden Road.
*Alder Street, W.R., Private way, from 155
 Roslindale Avenue to 106 Walworth Street.
     Odd
                                         20
                                          9
                                          5
                                          6
                                      02131
     Even
                                         20
                                          2
                                          5
                                          6
                                     02131
Aldie Street, Bri., Public way, from between
 175 and 201 Everett Street to 80 Franklin
```

Street.

Wd

Alfred Street, W.R., Public way, from 55

Everett Boundary Line.

7

```
22
 2
 9
 02134
Aldo Terrace, H.P., Private way, from 27
 Williams Avenue to southwesterly.
 18
 5
 8
 02136
Aldrich Street, W.R., Public way, from 200
 Belgrade Avenue to between 700 and 716
 West Roxbury Parkway.
      1 - 83, 2 - 38
                                         20
                                          2
                                          5
                                          6
                                     02131
     44 - 168, 91 - 171
                                         20
                                          8
                                          5
                                          6
                                     02131
Aldwin Road, W.R., Public way, from
 opposite 10 Brookway Road to 3920
 Washington Street.
 19
 7
 6
 02131
Aldworth Street, W.R., Public way, from 835
 Centre Street to opposite 19 Dane Street.
 19
 8
 6
 10
 02130
Alexander Street, Dor., Public way, from 115
 Bird Street to 683 Dudley Street.
      1 - 25, 2 - 28
                                         13
                                          2
                                          7
                                          3
                                     02125
     29 - 129, 30 - 116
                                         13
                                          4
                                          7
                                          3
                                     02125
Alford Street, Chsn., Public way, from Maffa
 Way at Sullivan Square to the Boston and
```

Green Street to 50 Seaverns Avenue. 6 6 2 02130 Alger Street, S.B., from 473 Dorchester Avenue to approximately 480 feet westerly and from 474 Dorchester Avenue to southeasterly. Public way, from 473 Dorchester Avenue to approximately 480 feet westerly. Private way, from 474 Dorchester Avenue to southeasterly. 5 2 5 02127 Algonquin Square, Dor., at the junction of Algonquin Street, Bradlee Street and Washington Street. 17 1 4 02124 Algonquin Street, Dor., Public way, from 60 Harvard Street to 389 Washington Street. 17 1 4 3 02124 Alhambra Road, W.R., Public way, from 45 Maple Street to 76 Willow Street. 20 18 6 6 02132 Alicia Road, Dor., Public way, from 270 Gallivan Boulevard to 73 Mercier Avenue. 17 4 3 02124 Alkyris Road, W.R., Private way, from Amoret Road to south of Altair Road. 20 3 6

```
6
02132
```

Allandale Street, W.R., Public way, from 1155 Centre Street to the Boston and Brookline Boundary Line.

maary Dinc.	
1 - 295	19
	2
	6
	2
	02130
2 - 296	20
	6
	6
	2
	02130

Alleghany Street, Rox., from 34 Calumet Street to 71 Terrace Street.

Public way, from 71 Terrace Street to approximately 692 feet northwest of 775 Parker Street.

*Private way, from the end of the public way to 34 Calumet Street.

4 Calumet Street.	
1 - 17, 2 - 98	10
	5
	8
	10
	02120
27 - 97	10
	2
	8
	10
	02120
99 - 199, 100 - 198	10
	3
	8
	10
	02120

*Allen Road, Bri., Private way, from 473 Washington Street to northwesterly.

*Allen Street, H.P., Private way, from 1503 Hyde Park Avenue to northwesterly.

*Allen Street, W.R., Private way, from 93 Brown Avenue to 73 Rowe Street.

```
19
10
5
6
02131
```

*Allen's Alley, B.P., Private way, from 219
Tremont Street to westerly.

Allenwood Street, W.R., Public way, from 100 Anawan Avenue to 34 Pelton Street.

Allerton Street, Rox., Public way, from 60 Gerard Street to 124 Magazine Street.

Alleyne Street, W.R., Public way, from opposite 45 Cowing Street to 41 Vershire Street.

*Alliance Way, Rox., Private way, from Atherton Street to Brewery Street.

Allstate Road, Dor., Public way, from 1170 Massachusetts Avenue to Willow Court.

Allston Square, Bri., Private way, from 75 Allston Street to northwesterly at the Stanley A. Ringer Playground.

```
4
02134
```

Allston Street, Bri., Public way, from 200 Brighton Avenue to 35 Washington Street.

```
Brighton Avenue to 35 Washington Street.
                                          21
     1 - 47, 2 - 48
                                           6
                                            9
                                            4
                                       02134
     49 - 139, 56 - 128
                                          21
                                           7
                                            9
                                            4
                                       02134
     157 - 197
                                          21
                                           9
                                            9
                                            4
                                       02134
     162 - 196
                                          21
                                           8
                                            9
                                            4
                                       02134
     198 - 260
                                          21
                                           8
                                            9
                                            4
                                       02146
     199 - 259
                                          21
                                           9
                                            9
                                       02146
     263 - 319, 264 - 320
                                          21
                                           10
                                           9
                                            4
                                       02146
```

Allston Street, Chsn., Public way, from 247 Bunker Hill Street to 306 Medford Street.

Allston Street, Dor., Public way, from 120 Centre Street to 33 Melville Avenue.

Almont Street, Dor., Public way, from 1451 Blue Hill Avenue to 605 Walk Hill Street.

*Alna Place, E.B., Private way, from 217 Webster Street to southwesterly.

Alpha Road, Dor., Public way, from 388 Park Street to opposite 37 Waldeck Street.

Alpheus Road, W.R., Public way, from 70 Bateman Street to 595 Beech Street.

*Alpine Place, Rox., Private way, from 54 Alpine Street to northeasterly.

*Alpine Street, H.P., Private way, from 679 River Street to approximately 185 feet northwesterly.

Alpine Street, Rox., Public way, from 41 Regent Street to 46 St. James Street.

Alpine Way, Dor., Private way, from 5 Caspian Way to 131 Grampian Way.

Altacrest Road, W.R., Public way, from 27 Ansonia Road to approximately 285 feet southeasterly.

Alveston Street, W.R., Public way, from

opposite 29 Greenough Avenue to 33

```
Wd
 16
                                                                                    Seaverns Avenue.
 6
                                                                                    19
 02132
                                                                                    6
                                                                                    6
*Altair Road, W.R., Private way, from
                                                                                    2
 Alkyris Road to 132 Grove Street.
                                                                                    02130
 3
 6
                                                                                    19
 6
 02132
                                                                                    6
                                                                                    6
Althea Street, Dor., Public way, from 339
                                                                                    2
 Centre Street to 50 Whitten Street.
                                                                                    02130
     Odd
                                         16
                                          4
                                          3
                                          7
                                     02122
     Even
                                         16
                                                                                    6
                                          5
                                                                                    6
                                          3
                                                                                    6
                                                                                    02131
                                     02122
Alther Street, Rox., Public way, from 68
Hampden Street to opposite 68 Reading
 Street.
                                                                                    19
 8
                                                                                    5
 3
                                                                                    8
                                                                                    02136
 10
 02119
Alvah Kittredge Park, Rox., Public way, from
                                                                                    southeasterly.
 35 Highland Street to opposite 6 Linwood
                                                                                    7
 Street.
                                                                                    8
 9
                                                                                    2
 5
                                                                                    5
                                                                                    02127
 10
 02119
Alvan Terrace, Dor., Public way, from 73
Sumner Street to approximately 192 feet
                                                                                    22
northwesterly at the Dorchester North Burial
                                                                                    1
 Ground.
                                                                                    9
                                                                                    4
                                                                                    02134
 10
 7
 3
                                                                                    Orchard Park.
 02125
Alvarado Avenue, H.P., Public way, from 5
                                                                                    8
Fairview Avenue to approximately 383 feet
                                                                                    3
westerly.
                                                                                    10
 18
 19
 5
 8
                                                                                    800 Hyde Park Avenue.
02136
```

```
*Alveston Terrace, W.R., Private way, from 2
 Alveston Street to southeasterly.
Alward Road, W.R., Public way, from 88
Buchanan Road to 167 Weld Street.
Alwin Street, H.P., Public way, from Dedham
Parkway to 236 Turtle Pond Parkway.
Al Zwiercan Way, S.B., Public way, from 82
Boston Street to approximately 42 feet
Amboy Street, Bri., Public way, from 15
Seattle Street to 10 Windom Street.
Ambrose Street, Rox., Public way, from 906
Albany Street to Orchard Park Street at
American Legion Highway, H.P., W.R.,
Public way, from 783 Blue Hill Avenue to
     1 - 249
                                        12
                                         7
                                         7
```

Amory Avenue, Rox., Public way, from

Alliance Way to 75 Amory Street.

Dist PWD Zip

Prec

Anawan Terrace, W.R., Public way, from

approximately 133 feet southeasterly.

Anawan Avenue

opposite 31

```
WdPrec Dist PWD Zip
                   Street
                                                                   Street
 20
 8
 5
 02132
*Anchor Street, S.B., Private way, from
 Butler Street to D Street.
 1
 2
 5
 02210
Anchor Way, S.B., Private way, from Fid
 Kennedy Avenue to South Jetty.
 1
 2
 5
 02210
Anderer Lane, W.R., Private way, from 905
 La Grange Street to southeasterly.
 20
 17
 6
 6
 02132
Anderson Place, B.P., Private way, from 22
 Anderson Street to northeasterly.
 4
 8
 1
 02114
Anderson Street, B.P., Public way, from 272
 Cambridge Street to 65 Pinckney Street.
     1 - 65, 2 - 54
                                          8
                                      02114
      58 - 66
                                          5
                                          3
                                          8
                                      02114
Andover Road, W.R., Public way, from 32
 Buchanan Road to 1401 Centre Street.
 20
 6
 6
 6
 02131
Andrew Square, S.B., at the junction of
```

Boston Street, Dorchester Avenue, Dorchester Street, Preble Street and Southampton Street.

Wd 6/8 2 02127 Andrew Street, W.R. Note: see John A. Andrew Street. Andrew P. McArdle Bridge, from 479 Meridian Street (in the City of Boston) to Pearl Street (in the City of Chelsea). 8 1 9 02128 Andrews Footbridge, E.B. Note; see Charles Ernest Andrews Footbridge. Andria Road, H.P., Public way, from opposite 39 George Street to approximately 200 feet southwesterly. 18 6 5 8 02126 Angell Street, W.R., Public way, from 50 American Legion Highway to 861 Blue Hill Avenue. 14 9 4 02124 *Angus Place, Bri., Private way, from 386 Washington Street to southwesterly. 22 3 9 02135 Anita Terrace, Rox., from 304 Roxbury Street to southeasterly. Public way, from 304 Roxbury Street to approximately 138 feet southwesterly. *Private way, from the end of the public way to southeasterly. 11 1 7 10 02119 *Ann Street, Dor., Private way, from 38 Minot Street to southeasterly.

```
WdPrec Dist PWD Zip
                   Street
                                                                   Street
 3
 02122
Annabel Street, Dor., Public way, from 641
 Columbia Road to 47 Sumner Street.
 10
 7
 3
 02125
Annafran Street, H.P., W.R., Public way, from
 515 Cummins Highway to between and
 opposite 86 and 92 Roanoke Road.
 18
 6
 5
 6
 02131
Annapolis Street, Dor., Public way, from 11
 Bakersfield Street to opposite 63 Sumner
 Street.
 13
 6
 3
 3
 02125
Annavoy Street, E.B., Public way, from 190
Bayswater Street to 1197 Saratoga Street.
 12
 1
 9
 02128
Annunciation Road, Rox., Public way, from
between 520 and 602 Parker Street to Ruggles
 Street (at the rear of 520 Parker Street).
 9
 7
 10
 02120
Ansel Road, Dor., Public way, from opposite
 54 Ashton Street to 1106 Blue Hill Avenue.
 14
 12
 4
 7
 02124
*Anselm Terrace, Bri., Private way, from 26
 Glenmont Road to approximately 350 feet
 southeasterly.
```

9

4

02135

Anson Street, W.R., Public way, from 204 South Street to approximately 275 feet southeasterly. 11 10 6 2 02130 Ansonia Road, W.R., Public way, from 23 Acacia Road to opposite 54 Baker Street. 1 - 37, 2 - 7020 16 6 6 02132 41 - 69 20 5 6 6 02132 *Anthony J. Grieco Terrace, E.B., Private way, from 92 Chelsea Street to northwesterly. 4 1 9 02128 Anthony "Rip" Valenti Way, B.P., Public way, from Merrimac Street to 88 North Washington Street. 1 - 67, 2 - 66 6 1 02114 70 - 92, 71 - 95 3 4 02114 Antrim Street, E.B., Public way, from 32 Ashley Street to 1024 Bennington Street. 13 1 Q 02128 Antwerp Street, Bri., from 130 Lincoln Street to 400 Western Avenue. Public way, from 130 Lincoln Street to 122 Holton Street. *Private way, from 123 Holton Street to 400 Western Avenue. Odd 2 9 02135 Even 5

```
4
02135
```

WdPrec Dist PWD Zip

Appian Place, E.B., Private way, from opposite 176 Marion Street to southwesterly.

Appian Way, Bri., Public way, from 118 Franklin Street to opposite 66 Raymond Street.

Appleton Street, B.P., Public way, from 398 Columbus Avenue to 439 Tremont Street.

1 - 67, 2 - 74	5
	1
	2
	1
	02116
69 - 165, 76 - 164	4
	1
	2
	1
	02116

*Aramon Street, E.B., Private way, from 200 Everett Street to 337 Maverick Street.

Arbella Road, Dor., Public way, from 44 Gallivan Boulevard to approximately 210 feet northwesterly.

Arborcrest Terrace, Dor., Public way, from opposite 50 Gladeside Avenue to 22 Ridgeview Avenue.

Arboretum Road, W.R., Public way, from 3895 Washington Street to approximately 358 feet northwesterly at the M.B.T.A Railroad.

 Arborfield Road, H.P., W.R., Public way, from opposite 30 Mansur Street to 410 Metropolitan Avenue.

Wd

Arborough Road, W.R., Public way, from 29 Conway Street to approximately 873 feet northeasterly at the Arnold Arboretum.

Arborview Road, W.R., Public way, from between and opposite 12 and 14 Malcolm Road to opposite 66 Malcolm Road at Whitcomb Avenue.

Arborway, W.R., from Forest Hills Street at the Forest Hills Rotary to 116 Prince Street.

Note; this is a park road, under the care, control and custody of the D.C.R. and MassDOT.

Wd

```
2
02130
```

WdPrec Dist PWD Zip

Street

*Arborway Terrace, W.R., Private way, from 869 Centre Street to approximately 207 feet northerly.

Arbroth Street, Dor., Public way, from opposite 18 Laban Pratt Road to 148 Train Street.

Arbutus Street, Dor., Public way, from 1070 Blue Hill Avenue to 19 Irma Street.

Arcadia Park, Dor., Public way, from 32 Arcadia Street to between 15 and 27 Ditson Street.

Arcadia Street, Dor., Public way, from 195 Adams Street to 3 Draper Street.

Arcadia Street, Rox., W.R., Public way, from 20 Atherton Street to 137 School Street.

Arcadia Terrace, Dor., Public way, from 16 Arcadia Street to approximately 110 feet southeasterly.

Arch Street, B.P., Public way, from 31 Milk Street to 50 Summer Street.

Archdale Road, W.R., from 562 South Street to southeasterly.

Public way, from 562 South Street to between 105 and 163 Brookway Road.

*Private way, from between and opposite 105 and 163 Brookway Road to southeasterly.

Note; the private portion of this street, is under the care, control and custody of the B.H.A.

*Archway Street, B.P., Private way, from 65 Richmond Street to northeasterly.

Arcola Street, Rox., Public way, from 71 Day Street to approximately 320 feet northwesterly.

Ardale Street, W.R., Public way, from 1438 Centre Street to 44 Walter Street.

Ardee Street, E.B., Public way, from 218 Everett Street to between 347 and 363 Mayerick Street.

Walden Street.

WdPrec Dist PWD Zip Street Street Arden Street, Bri., Public way, from 26 Coolidge Road to opposite 23 Hooker Street. Ardent Street, W.R., Public way, from 254 Belgrade Avenue to 23 Colberg Avenue. Ardmore Road, W.R., Public way, from 17 Sidley Road to 68 Theodore Parker Road. Odd Even *Argus Place, Bri., Private way, from 386 Washington Street to southwesterly. Argyle Street, Dor., Public way, from 502 Talbot Avenue to 97 Welles Avenue. *Argyle Terrace, Dor., Private way, from 9 Argyle Street to northeasterly at the M.B.T.A.

Railroad.

Arion Street, Dor., Public way, from 554 Columbia Road to Davern Avenue.

Arklow Street, Rox., Public way, from 25 Round Hill Street at Gay Head Street to 37

Arlington Avenue, Chsn., Public way, from 62 Alford Street to the Boston and Somerville Boundary Line. Arlington Court, Bri., Private way, from 72 Arlington Street to southerly. Arlington Square, B.P., at the junction of Arlington Street, Fayette Street, Herald Street, Marginal Road and Tremont Street. Arlington Street, B.P., Public way, from opposite 95 Beacon Street to 425 Tremont Street. 1 - 19, 2 - 20 21 - 177, 22 - 172 Public Garden side. Arlington Street, Bri., Public way, from between 330 and 339 Market Street to opposite 245 Faneuil Street at 109 Oakland Street. 1 - 127, 2 - 36

Dist PWD Zip

```
02111
Ashburton Place, B.P., Public way, from 126
 Bowdoin Street to Somerset Street.
 6
 1
 1
 02108
Ashcroft Street, W.R., Public way, from 39
 Moraine Street to 82 Perkins Street.
 3
 6
 2
 02130
*Asheville Path, H.P., Private way, from 52
 Deforest Street to 347 West Street.
 18
 22
 5
 8
 02136
Asheville Road, H.P., Public way, from 717
 Beechmont Street to 59 Deforest Street.
 18
 22
 5
 8
 02136
Ashfield Street, W.R., Public way, from 26
 Fairview Street to 77 Walter Street.
 20
 4
 5
 6
 02131
Ashford Court, Bri., Private way, from
 opposite 52 Ashford Street to southwesterly.
 21
 4
 9
 4
 02134
Ashford Street, B.P., Bri., Public way, from
 300 Babcock Street to 38 Linden Street.
      1 - 75, 2 - 68
                                          21
                                           4
                                           9
                                           4
```

72 - 120, 77 - 119

```
*Ashford Terrace, Bri., Private way, from 50
 Ashford Street to 15 Wadsworth Street.
 21
 4
 9
 4
 02134
*Ashland Avenue, W.R., Private way, from 66
 Cass Street to opposite 56 Summer Street.
 20
 5
 6
 6
 02132
Ashland Street, Dor., Public way, from
 Bernice Street to 40 Park Street.
 16
 2
 3
 7
 02122
Ashley Street, E.B., Public way, from 1072
 Bennington Street to 61 Boardman Street.
 13
 1
 9
 02128
Ashlev Street, Rox., Public way, from 22
 Armstrong Street to 53 Chestnut Avenue.
 10
 7
 6
 02130
Ashmont Court, Dor., Public way, from 451
 Ashmont Street to approximately 175 feet
 southeasterly.
 16
 9
 3
 7
 02122
Ashmont Park, Dor., Public way, from 212
 Ashmont Street to approximately 222 feet
 northwesterly.
 16
 6
 3
 02124
Ashmont Street, Dor., Public way, from 247
 Neponset Avenue to 760 Washington Street.
     1 - 103, 2 - 174
                                         17
                                           9
                                           3
```

*Ashwood Terrace, W.R., Private way, from 153 Cummins Highway to 9 Hawthorne Terrace.

Aspen Street, Rox., Public way, from 62 Copeland Street to 25 Montrose Street.

Athens Street, S.B., Public way, from 75 Dorchester Street to West Second Street near Dist PWD Zip

Prec

Note; the portion of Athens Street, from a point approximately 335 feet southeast of A Street to B Street, has been discontinued as a public way.

```
336 - 400, 349 - 411 6
4
2
5
02127
```

Atherstone Street, Dor., Public way, from opposite 34 Bailey Street to opposite 64 Fuller Street.

*Atherton Avenue, W.R., Private way, from 45 Albano Street to opposite 4309 Washington Street.

*Atherton Place, Rox., Private way, from 21 Atherton Street to northeasterly.

Atherton Street, Rox., W.R., Public way, from opposite 119 Lamartine Street to opposite 3080 Washington Street at Egleston Square.

Athol Street, Bri., Public way, from 36 Aldie Street to 17 Raymond Street.

Atkins Street, Bri., from 675 Washington Street to approximately 128 feet northeast of 33 Justin Road.

Public way, from 675 Washington Street to 33 Justin Road.

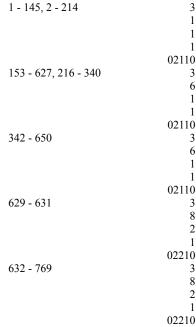
*Private way, from 33 Justin Road to approximately 128 feet northeasterly.

Atkinson Street, Rox., Public way, from 112 Southampton Street to 75 South Bay Avenue.

Atlantic Avenue, B.P., Public way, from 227 Commercial Street to 185 Kneeland Street (opposite the South Station M.B.T.A. Railroad Station).

Note; There is still a portion of the original Atlantic Avenue (before it was relocated in "1971"), that runs parallel with the current location of Atlantic Avenue, (from Milk Street to 237 State Street), that is still a public way.

Note; see Old Atlantic Avenue.



Atlantic Street, S.B., Public way, from 473 East Fourth Street to 22 Thomas Park.

Atlantis Street, W.R., Public way, from 82 Lasell Street to 864 Veterans of Foreign Wars Parkway.

Atwill Road, W.R., Public way, from 41 Park Street to approximately 620 feet southeast and southwest of 28 Richwood Street.

Prec

```
Street
 20
 12
 6
 6
 02132
*Atwood Square, W.R., Private way, from 71
South Street to southwesterly.
9
6
02130
```

Au Bon Pain Way, S.B., Private way, from Fid Kennedy Avenue to South Jetty.

Note; this way, is not for public use.

Auburn Place, Chsn., Private way, from 15 Auburn Street to southeasterly.

Auburn Square, Chsn., Private way, from 32 Auburn Street to northwesterly.

Auburn Street, Chsn., Public way, from 366 Bunker Hill Street to 399 Main Street.

Odd 2 6 02129 Even 02129

Auburn Terrace, Chsn., Private way, from 47 Auburn Street to southeasterly.

Auckland Street, Dor., Public way, from 37 Belfort Street to opposite 9 Dewar Street.

1 - 47, 2 - 44

13

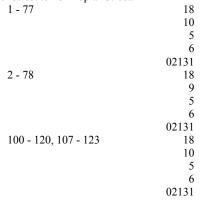
9

3

```
3
                                   02125
64 - 130, 65 - 97
                                       15
                                        6
                                        3
                                        3
                                   02125
```

Audubon Circle, B.P., at the junction of Beacon Street and Park Drive.

Augustus Avenue, W.R., Public way, from 1 Ethel Street to 181 Poplar Street.



Auriga Street, Dor., Public way, from 14 Westglow Street to approximately 234 feet northwest of Garner Road at the Mary Hemenway Playground.

*Austin Avenue, E.B., Private way, from 1141 Bennington Street to southwesterly at the M.B.T.A. Railroad.

Austin Street, Chsn., Public way, from 140 Main Street to the John F. Gilmore Bridge.

1 1

Austin Street, H.P., from 35 Gordon Avenue to 90 Sherrin Street.

Public way, from 35 Gordon Avenue to 134 Windham Road.

```
*Private way, from 134 Windham Road to 90
Sherrin Street.
     1 - 137, 2 - 136
                                         18
                                         12
                                          5
                                          8
                                      02136
     119 - 249, 140 - 260
                                         18
                                         22
                                          5
                                          8
                                      02136
*Austin Street, W.R., Private way, from 156
 American Legion Highway to 337 Harvard
 Street.
     Odd
                                         14
                                         11
                                          3
                                          7
                                      02124
     Even
                                         14
                                          9
                                          4
                                          7
                                      02124
*Autumn Lane, S.B., Private way, from East
 Service Road to Stillings Street.
 6
 1
 5
 02201
Autumn Street, W.R., Public way, from 2163
 Centre Street to 50 Summer Street.
 20
 5
 6
 6
 02132
Avalon Road, W.R., Public way, from near
 240 Maple Street to between 608 and 625
 Weld Street.
 20
 20
 6
 02132
Avenue De Lafayette, B.P., Public way, from
 opposite 88 Kingston Street to opposite 537
 Washington Street.
3
 8
 2
```

```
Avenue Louis Pasteur, Rox., Public way,
from 300 Fenway to 221 Longwood Avenue.
4
10
8
10
02115
*Averbuch Terrace, H.P., Private way, from
 17 Madison Street to southwesterly.
 18
 18
 5
 8
 02136
Averton Street, W.R., Public way, from 126
Walworth Street to 4441 Washington Street.
20
9
5
02131
*Avery Place, B.P., Private way, from 17
 Avery Street to northeasterly.
 8
 2
 1
 02111
Avery Street, B.P., Public way, from 172
 Tremont Street to opposite 580 Washington
 Street.
 8
 2
 02111
Avila Road, H.P., Public way, from 1339 River
 Street to opposite 15 Valencia Road.
 18
 12
 5
 8
 02136
*Avon Place, Chsn., Private way, from near
 and opposite 72 Sullivan Street to
 southeasterly.
 2
 5
 1
 02129
Avon Street, W.R., Public way, from 431 Pond
 Street to the Boston and Brookline Boundary
 Line.
```

02146

Public way, from 99 Safford Street to 34

Edwardson Street.

B

Wd

B Street, H.P., Public way, from 1416 Hyde Park Avenue to the Neponset River.

B Street, S.B., Public way, from West Seventh Street at 284 Dorchester Avenue to Cypher Street and after an interval, from 390 Congress Street to 145 Seaport Boulevard.

Note; the portion of B Street, from Cypher Street to West First Street, is inaccessible for public use.

1 - 249 6
1
2
5
02127
251 - 399 6
1
2
5
02210

B Street Footway, H.P., Public way, from opposite 8 B Street, across the Neponset River, to between 39 and 50 Easton Avenue.

*Babbitt Street, B.P., Private way, from 110 Cummington Street to 6 St. Mary's Street.

Babcock Street, B.P., Bri., Public way, from Ashford Street to 1001 Commonwealth Avenue.

Odd 21
2
8
4
02215
Even 21
3
9
4
02215

Babe Ruth Park Drive, S.B., from Columbia Road to William J. Day Boulevard.

Note; this is a park road, under the care, control and custody of the D.C.R.

 Babson Street, Dor., Public way, from 1366 Blue Hill Avenue to 1556 Blue Hill Avenue. 1 - 11, 2 - 116 15 - 45 69 - 117

*Back Street, B.P., Private way, from Embankment Road to Charlesgate East and after an interval, from Charlesgate West to Granby Street.

From Clarendon Street to Embankment

119 - 135, 120 - 130

Road. From Clarendon Street to Exeter Street. 5 From Exeter Street to Gloucester Street. From Charlesgate East to Gloucester Street. From Charlesgate West to Granby Street.

***Badger Place,** Chsn., Private way, from 65 Green Street to northwesterly.

```
Badger Road, H.P., Public way, from 16
 Cranmore Road to near 200 Wakefield
 Avenue.
 18
 17
 5
 8
 02136
```

Bagnal Street, Bri., Public way, from 16 Aldie Street to 48 Holton Street.

Bailey Street, Dor., Public way, from 1931 Dorchester Avenue to 824 Washington Street.

Baird Street, Dor., Public way, from 1141 Blue Hill Avenue to 652 Morton Street.

Odd Even

Baker Avenue, Dor., Public way, from 18 Bodwell Street to 266 Quincy Street.

*Baker Court, Dor., Private way, from 85 Willow Court to northeasterly.

Baker Place, W.R., from 346 Baker Street to southwesterly.

Public way, from 346 Baker Street to approximately 385 feet southwesterly.

*Private way, from the end of the public way to southwesterly.

*Baker Street, H.P., Private way, from a passageway in the Town of Dedham to southeasterly.

Note; this street, is within the City of Boston, running contiguous to the Boston and Dedham Boundary Line.

Baker Street, W.R., Public way, from 2315 Centre Street to the Boston and Newton Boundary Line.

Baker's Alley, B.P., Private way, from 192 North Street to northwesterly.

Bakersfield Street, Dor., Public way, from 110 Stoughton Street to 26 Willis Street.

*Baldwin Place, B.P., Private way, from 116 Salem Street to southwesterly.

*Baldwin Place, Bri., Private way, from 374 Washington Street to southwesterly.

```
WdPrec Dist PWD Zip
                  Street
                                                                  Street
02135
Baldwin Street, Chsn., Public way, from 500
Medford Street to 463 Rutherford Avenue.
7
 1
 1
02129
Baldwin Street, H.P., Private way, from 43
Suncrest Road to northwesterly at the
M.B.T.A. Railroad.
 18
5
 5
 8
02126
Balfour Street, Dor., Public way, from
opposite 7 Dalkeith Street to 99 Wayland
Street.
 13
 1
 7
3
 02125
Balina Place, Dor., Public way, from 179
Norfolk Street to approximately 184 feet
northwesterly at the M.B.T.A. Railroad.
 17
7
4
02124
Ball Street, Rox., Public way, from Shawmut
Avenue opposite Hammond Street to opposite
2000 Washington Street.
 9
3
 7
 10
021119
Ballard Street, W.R., Public way, from 804
Centre Street to 29 Custer Street.
19
9
 6
2
 02130
```

*Ballard Way, W.R., Private way, from 31

Jamaica Street to northeasterly.

```
Ballou Avenue, Dor., Public way, from
 opposite 95 Willowwood Street to between 52
 and 70 Woodrow Avenue.
     1 - 27
                                         14
                                         10
                                          4
                                          7
                                     02124
     2 - 162, 31 - 163
                                         14
                                         13
                                         4
                                     02124
*Ballou Place, Dor., Private way, from 14
 Ballou Avenue to southeasterly at the
 M.B.T.A. Railroad.
     Odd
                                         14
                                         13
                                          4
                                          7
                                     02124
     Even
                                         14
                                         10
                                          4
                                     02124
*Balmoral Park, S.B., Private way, from 667
 East Eighth Street to southerly.
 1
 2
 5
 02127
Balsam Street, Dor., Public way, from 1090
Blue Hill Avenue to opposite 40 Irma Street.
 14
 12
 4
 02124
Bancroft Street, Rox., Public way, from 1891
Columbus Avenue to 43 West Walnut Park.
 11
 4
 6
 10
Banfield Avenue, Dor., Public way, from 17
 Wooddale Avenue to approximately 413 feet
 northeasterly.
 18
 2
 4
 02126
Bangor Road, W.R., Public way, from 26
 Bonad Road to 167 Russett Road.
```

```
19
 6
 02132
*Banks Street, W.R., Private way, from 65
 Brook Farm Road to 33 Furbush Road.
 17
 6
 6
 02132
Banton Street, Dor., Public way, from 1815
Dorchester Avenue to approximately 332 feet
northwesterly at the M.B.T.A. Railroad.
 16
 3
 3
 7
 02124
Bantry Way, S.B., Public way, from 734 East
Eighth Street to 183 N Street.
 1
 2
 5
 02127
Barbara Street, W.R., Public way, from 413
 Centre Street to 404 South Huntington
 Avenue.
 19
 3
 6
 2
 02130
Barclay Road, W.R., Public way, from
 opposite 537 La Grange Street to
 approximately 355 feet southwesterly.
 20
 13
 6
 6
 02132
*Bard Avenue, Rox., Private way, from 235
Dudley Street to southwesterly.
 8
 4
 7
 10
Bardwell Street, W.R., Public way, from 20
 Ballard Street to 39 South Street.
 19
 9
 6
 2
 02130
```

```
Barker Street, Bri., Public way, from opposite
 80 Goodenough Street to 109 Parsons Street.
 22
 12
 9
 4
 02135
*Barlow Street, W.R., Private way, from 28
 and 29 Wachusett Street to southeasterly and
 northwesterly.
  Note; Barlow Street, goes in two different
 directions, from 28 Wachusett Street to
 approximately 206 feet southeasterly and
 from 29 Wachusett Street to approximately
 195 feet northwesterly.
 19
 7
 6
 2
 02130
Barna Road, Dor., Public way, from opposite
 27 Galty Avenue to opposite 19 Range Road.
 17
 4
 3
 02124
*Barnard Place, S.B., Private way, from 597
 East Second Street to southerly.
 6
 5
 5
 02127
*Barnard Place, S.B., Private way, from 540
East Third Street to northerly.
 6
 5
 2
 5
 02127
Barnes Avenue, E.B., Public way, from
 Shawsheen Road to approximately 110 feet
 southwest of 3 Thurston Street and from 44
 Barnes Avenue to approximately 85 feet
 northeasterly at the M.B.T.A. Railroad.
 12
 1
 9
 02128
Barnes Street, W.R., Private way, from Durant
Street to approximately 95 feet southeast of
 Berwick Street.
```

```
Street
 6
 6
 02132
*Barrett Avenue, S.B., Private way, from 211
M Street to westerly.
 2
 5
 02127
Barrington Road, Dor., Public way, from 16
 Beaumont Street to Elmer Road opposite
 Rundel Park.
 16
 8
 3
 02124
```

Barrows Street, Bri., Public way, from opposite 40 Armington Street to 514 Cambridge Street.

Barry Park, Dor., Public way, from 12 Barry Street to approximately 152 feet southeasterly.

Barry Street, Dor., Public way, from 425 Quincy Street to 42 Richfield Street.

1 - 61, 8 - 64	15
	3
	3
	3
	02125
69 - 95, 74 - 104	15
	2
	4
	3
	02125
97 - 109	15
	1
	3
	3
	02125

Barry Street, H.P., from 1378 River Street to southeasterly at the M.B.T.A. Railroad.

Public way, from 1378 River Street to 42 Business Street.

*Private way, from 42 Business Street to southeasterly at the M.B.T.A. Railroad.

Odd 18

Odd 18

	5
	8
	02136
Even	18
	18
	5
	8
	02136

***Barstow Street,** Bri., Private way, from 36 Saunders Street to northwesterly.

Wd

*Bartlett Avenue, W.R., Private way, from 40 and 41 Billings Street to northeasterly and southwesterly.

Note; Bartlett Avenue, goes in two different directions, from 40 Billings Street to northeasterly and from 41 Billings Street to southwesterly.

Bartlett Place, B.P., from 98 Salem Street to 18 Cooper Street and 13 Wiget Street. Public way, from 98 Salem Street to approximately 50 feet northwesterly.

*Private way, from the end of the public way to 18 Cooper Street and 13 Wiget Street.

Bartlett Street, Chsn., Public way, from 30 Monument Square to 55 School Street and after an interval, from 18 Pearl Street to 37 Walker Street.

ikei biieet.	
1 - 41	2
	4
	1
	1
	02129
2 - 26	2
	3
	1
	1
	02129
30 - 76, 45 - 91	2
	5
	1
	1
	02129
80 - 122, 97 - 125	2
•	6
	1

Bartlett Street, Rox., Public way, from near 3 Dudley Street at 1 John Eliot Square to 2499 Washington Street.

Bartlett Station Drive, Rox., Public way, from Bartlett Street to Washington Street.

Basile Street, W.R., Public way, from 14 Lindall Street to 4196 Washington Street.

Basto Terrace, W.R., Public way, from 835 South Street to approximately 328 feet northeasterly.

Batchelder Street, Dor., Public way, from 69 Burrell Street to 68 Clifton Street.

Bateman Street, H.P., W.R., Public way, from 583 Beech Street to 20 Grassmere Road.

1 - 89, 2 - 104

1 - 89, 2 - 104

18

22

5

8

02131

91 - 119, 106 - 120

18

22

5

8

02136

Bateswell Road, Dor., Public way, from 68 Beaumont Street to opposite 72 Elmer Road.

Battery Street, B.P., Public way, from 441 Hanover Street to approximately 242 feet northeast of 357 Commercial Street.

Wd

1 - 41 3
1
1
1
02109
2 - 50 3
2
1
1
02109

Battery Wharf, B.P., Private way, from opposite 390 Commercial Street to northeasterly.

Batterymarch Street, B.P., Public way, from 174 High Street to Water Street at 1 Liberty Square.

Note; there is a branch to Batterymarch Street, from 42 Batterymarch Street to 75 Broad Street, this branch, is part of the Public way.

Baxter Street, S.B., Public way, from opposite 62 C Street to opposite 207 E Street.

***Bay Street,** B.P., Private way, from 56 Fayette Street to southeasterly.

Bay Street, Dor., Public way, from 1152 Dorchester Avenue to approximately 90 feet southeast of South Sydney Street at the M.B.T.A. Railroad.

1 - 69, 2 - 34

```
3
                                  02125
40 - 70
                                      13
                                      10
                                      3
                                       3
                                 02125
```

Bayard Street, Bri., Public way, from 21 Myrick Street to 243 North Harvard Street.

Bayside Street, Dor., Public way, from 183 Savin Hill Avenue to approximately 279 feet southwesterly at the McConnell Park.

*Bay State Place, S.B., Private way, from 543 East First Street to southerly.

Bay State Road, B.P., Public way, from opposite 583 Beacon Street at Charlesgate West to Granby Street.

1 - 217, 2 - 214 5 10 8 10 02215 225 - 233, 226 - 232 21 2 8 10 02215

Bayswater Street, E.B., from 1035 Saratoga Street near Barnes Avenue to southeast of 36 Annavov Street.

Public way, from 1035 Saratoga Street to 36 Annavoy Street.

*Private way, from 36 Annavoy Street to southeasterly.

*Bay View Place, S.B., Private way, from 558 East Eighth Street to northerly.

2

2 5 02127

Street

Beach Street, B.P., Public way, from 727 Atlantic Avenue to 684 Washington Street.

Note; the portion of Albany Street, from Hudson Street to the John F. Fitzgerald Expressway Surface Road, is closed to vehicular traffic, it is open to pedestrian traffic only.

Beach Street, Dor., Public way, from 193 Freeport Street to 37 Park Street.

Beacham Street, Chsn., Public way, from 20 Arlington Avenue to Cambridge Street.

Beach Point Place, Dor., Private way, from Harbor Point Boulevard to Ocean View Drive.

Beachview Road, E.B., Public way, from 63 Montmorenci Avenue at Drumlin Road to 63 Orient Avenue.

Beacon Street, B.P., Bri., Public way, from opposite 58 Tremont Street to the Boston and Brookline Boundary Line (at St. Mary's Street) and after an interval (Beacon Street passes through the Town of Brookline), from the Boston and Brookline Boundary Line (at Ayr Road) to the Boston and Newton Boundary Line (at Stone Avenue).

Note; the portion of Beacon Street, from 700 Beacon Street to approximately 440 feet southwest of Mountfort Street, is under the care, control and custody of the MassDOT.

1 - 7, 2 - 22, 9 - 25

Street	WdPrec Dist PWD Zip	Street	Wd	Prec Dist PWD Zip
	1		1977 - 2193	21
	1 02108			16 9
27 - 65, 28 - 66	5 3			4 02146
	8		2496	21
	1 02108			16 9
67 - 99, 68 - 98	5 5			4 02167
	8 1		2498 - 2506	21 16
	02108			9
100 - 180, 101 - 201	5 6			4 02146
	8 1		Beacon Street, H.P., Public way,	from 172
102 200 202 207	02116		Fairmount Avenue to the Boston a Boundary Line.	and Milton
182 - 280, 203 - 297	5 7		18	
	8 1		16	
282 - 400, 299 - 399	02116 5		9 4	
262 - 400, 299 - 399	8		02136	
	8 1		*Beal Place, H.P., Private way,	from 20
401 - 489, 402 - 504	02116 5		Imbaro Road to southeasterly.	
101 102, 102 201	9		18 19	
	8 1		5 8	
491 - 535, 504 - 538	02115 5		02136	
	9 8		Beale Street, Dor., Public way,	
	1		Dorchester Avenue to approximate northeasterly at the M.B.T.A. Railro	oad.
541 - 721, 590 - 722	02215 5		16 3	8 7
	10 8		02124	
	10 02215		Bearse Avenue, Dor., Public way, 30 Medway Street to approximatel	
776 - 880, 777 - 843	21		northeast of Butler Street at the	
	2 8		River Reservation.	
	4 02215		17 13	
845 - 925, 896 - 930	21 14		3 7	
	9		02124	
	4 02146		Beatty Circle, Dor. Note; see Dr. Mary Moore Beatty C	Sircle
1862A - 1868, 1914 - 1960	21 14		Beaufield Street, Dor., Public way	
	9 4		Granite Avenue to approximately	
	02146		southwesterly.	
1927 - 1975	21 14		16 11	
	9 4		3 7	
1962 - 2002	02146 21		02124	
1702 - 2002	15		*Beauford Lane, Dor., Private v	
	9 4		Dacia Street between Dewey S Woodcliff Street to opposite 120	
	02146		Avenue.	

```
13
 1
 10
 02125
Beaufort Road, W.R., Public way, from 539
 Centre Street to Lakeville Road.
 5
 6
 2
 02130
Beaumont Street, Dor., Public way, from 697
 Adams Street to 26 Carruth Street.
 16
 8
 3
 7
 02124
*Beaver Place, B.P., Private way, from 71
 Brimmer Street to David G. Mugar Way.
 5
 8
 1
 02108
Beaver Street, B.P., Public way, from 91
 Beacon Street to opposite 25 Beaver Place.
 5
 8
 1
 02108
Beaver Street, H.P., from Enneking Parkway
 to opposite 244 Reservation Road.
Public way, from opposite 244 Reservation
 Road to approximately 525 feet northeast of
 45 Cleveland Street.
*Private way, from the end of the public way
 to Enneking Parkway.
 18
 12
 5
 8
 02136
Beck Street, E.B., Public way, from Bremen
 Street to between 481 and 570 Chelsea Street.
     East side.
                                           1
                                          11
                                           1
                                           9
                                      02128
      West side.
                                          10
                                           1
                                           9
                                      02128
```

```
Wd
Becket Street, Dor., Public way, from 338
 Gallivan Boulevard to 3 Van Winkle Street.
 16
 11
 3
 7
 02124
Beckler Avenue, S.B., Public way, from 292 K
 Street to
               approximately
                                221
 northeasterly.
 6
 6
 2
 5
 02127
*Beckwith Street, Dor., Private way, from
 Hillsboro Street to 9 Harrow Street and from
 24 Harrow Street to approximately 88 feet
 northwesterly.
 10
 7
 02125
Bedford Street, B.P., Public way, from 50
 Chauncy Street to 125 Summer Street at
 Church Green.
 3
 8
 2
 1
 02111
Beech Street, H.P., W.R., Public way, from
 Beechmont Footway to 408 Belgrade Avenue
 at Kenneth Street.
     58 - 64
     59 - 67
     92 - 184, 93 - 203
     186 - 370, 205 - 319
     325 - 573
```

Street at Goff Street.

Beechmont Street, H.P., Public way, from

Beechmont Footway to near 141 Sherrin

Street. 1 - 43

2 - 60

Dorchester Avenue to opposite 75 Saxton

```
14 - 60 20
11
6
6
02132
225 - 327, 228 - 328 20
10
6
6
6
```

Bellevue Hill Road, W.R., from 87 La Grange Street to 767 West Roxbury Parkway.

Note; this is a park road, under the care, control and custody of the D.C.R.

Bellflower Street, Dor., Public way, from 134 Boston Street to 769 Dorchester Avenue.

Bellingham Place, B.P., Private way, from 85 Revere Street to northwesterly.

Bellvista Road, Bri., Public way, from 198 Allston Street to the Boston and Brookline Boundary Line.

*Belmont Place, E.B., Private way, from 122 Everett Street to northeasterly.

Belmont Street, Chsn., Public way, from 295 Bunker Hill Street to between 354 and 412 Medford Street.

Belmore Terrace, W.R., Public way, from 14 Boylston Street to 15 Oakview Terrace.

Belnap Road, H.P., Public way, from 6 Eastmont Road to 80 Leighton Road.

Belnel Road, H.P., Public way, from 57 Osceola Street to between 36 Poydras Street and 750 River Street.

Belton Street, Dor., Public way, from 629 Gallivan Boulevard to 184 Milton Street.

Belvidere Street, B.P., Rox., Public way, from opposite 120 Huntington Avenue at West Newton Street to 154 Massachusetts Avenue.

Bennet Place, E.B., Private way, from 24 White Street to northerly.

Bennet Street, B.P., Public way, from between and opposite 150 and 200 Harrison Avenue to approximately 240 feet northwesterly.

```
02111
```

Bennett Street, Bri., Public way, from 359 Market Street to 91 Oakland Street.

1 - 27, 41 - 89	22
	12
	9
	4
	02135
2 - 38, 29 - 37	22
	3
	9
	4
	02135
42 - 126, 95 - 131	22
	10
	9
	4
	02135

Bennington Street, E.B., Public way, from 2 Porter Street at Central Square to the Boston and Revere Boundary Line

Revere Boundary Line.	
1 - 125, 2 - 200	1
,	6
	1
	9
	02128
149 - 187	1
149 107	5
	1
	9
	02128
202 466 215 465	1
202 - 466, 215 - 465	10
	10
	_
	9
467 610 460 704	02128
467 - 619, 468 - 704	1
	11
	1
	9
	02128
621 - 1349, 1170 - 1350	1
	12
	1
	9
	02128
708 - 1154	1
	13
	1
	9
	02128

Benson Street, Bri., Public way, from 32 Antwerp Street to 35 Litchfield Street.

22 5 9

Bentham Road, Dor., Public way, from opposite 50 Draper Street to between 97 and 107 Mt. Ida Road.

Bentley Street, Bri., Public way, from 35 Henshaw Street to 22 Sparhawk Street.

Benton Street, Rox., Public way, from 716 Columbus Avenue to 981 Tremont Street.

Beram Avenue, W.R., Public way, from 417 Beech Street to Beechland Circle.

Berkeley Street, B.P., Public way, from James J. Storrow Memorial Drive to 505 Tremont

Note; the portion of Berkeley Street, from Beacon Street to the James J. Storrow Memorial Drive, is under the care, control and custody of the D.C.R.

Note; the portion of Berkeley Street, from a point approximately 55 feet northwest of Cortes Street to approximately 252 feet southeasterly, is under the care, control and custody of the MassDOT.

```
1 - 221, 2 - 140
                                        1
                                        2
                                        1
                                   02116
142 - 218
                                        4
                                        2
                                        2
                                        1
                                   02116
224 - 308, 225 - 307
                                        5
                                        6
                                        8
                                   02116
```

*Berkshire Street, Dor., Private way, from 79 Beaumont Street to 33 Westmoreland Street.

16 8

```
7
02124
```

Bernard Street, Dor., Public way, from 144 Harvard Street to approximately 1,000 feet southeast of 91 Talbot Avenue at the M.B.T.A. Railroad.

D. I.I I. Italii oaa.	
1 - 19	14
	2
	4
	3
	02124
2 - 164, 43 - 93	14
	2
	4
	3/7
	02124
21 - 41	14
	7
	4
	3
	02124
95 - 159	14
	10
	4
	7
	02124

Bernardo O'Higgins Circle, Bri., at the junction of Kilsyth Road and Lanark Road.

Bernice Street, Dor., Private way, from 65 Ashland Street to southerly.

*Berry Street, Dor., Private way, from 47 Redfield Street to southeasterly.

Bertram Street, Bri., Public way, from 210 North Harvard Street to 9 Travis Street.

Bertson Avenue, W.R., Public way, from opposite 180 Dent Street to 632 La Grange Street.

Odd 20

```
Even 6 02132 Even 20 12 6 6 6 02132
```

Berwick Street, W.R., Public way, from 382 Baker Street to Barnes Street.

Beryl Street, W.R., Public way, from 38 Aldrich Street to 317 Cornell Street.

Bethune Way, Rox., Public way, from Eustis Street between 1010 Harriosn Avenue and opposite 36 Dearborn Street to opposite 93 Zeigler Street.

Beverly Street, B.P., Public way, from Causeway Street between Haverhill Street and Medford Street to opposite 45 North Washington Street.

Bexley Road, W.R., Public way, from 122 Florence Street to 4164 Washington Street.

Bickford Avenue, Rox., Public way, from 107 Heath Street to 36 Wensley Street.

7

9

4

northeasterly.

9

```
Street
                                          WdPrec Dist PWD Zip
                                                                   Street
 4
 10
 8
 10
 02115
*Biosquare Drive, B.P., Private way, from
 East Concord Street at the rear of 710 Albany
 Street to Frontage Road (Southbound side).
 1
 2
 5
 02118
*Birch Road, W.R., Private way, from Dana
 Road at the rear and opposite of 241 Cottage
 Road to 165 Grove Street.
 20
 15
 6
 6
 02132
Birch Street, W.R., Public way, from 166
 Durnell Avenue to 760 South Street.
 20
 2
 5
 6
 02131
Birchcroft Road, H.P., Public way, from 40
 Blake Street to approximately 150 feet
 northwest of 38 Pinewood Street.
 18
 6
 5
 8
 02126
Birchland Avenue, W.R., Public way, from 77
 Cass Street to 39 Johnson Street.
 16
 6
 6
 02132
Birchland Terrace, W.R., Public way, from 45
 Birchland Avenue to approximately 155 feet
 northwesterly.
 20
 16
 6
 6
 02132
Birchwood Street, W.R., Public way, from 351
 Grove Street to 5268 Washington Street.
```

```
02132
*Bird Place, W.R., Private way, from 1931
 Centre Street to northwesterly.
 20
 12
 6
 6
 02132
Bird Street, Dor., Public way, from 21
Hancock Street to 160 Magnolia Street.
     1 - 53
                                         13
                                          5
                                          7
                                          3
                                      02125
     2 - 102, 61 - 103
                                         15
                                          1
                                          3
                                          3
                                      02125
     109 - 137, 110 - 138
                                         13
                                          4
                                          7
                                          3
                                      02125
Birmingham Parkway, Bri.
Note; see Leo M. Birmingham Parkway.
*Biscoe Place, Chsn., Private way, from 56
 Russell Street to southwesterly.
 6
 1
 1
 02129
Bishop Street, W.R., Public way, from 15
Everett Street to 6 Newbern Street.
 19
 6
 6
 02130
Bishop Joe L. Smith Way, Dor., Public way,
 from between 74 and 91 Geneva Avenue to
 98 Washington Street.
 14
 3
 4
 3
 02121
*Bismarck Street, Dor., Private way, from
 755 Cummins Highway to approximately 142
 feet southwest of 80 Fairlawn Avenue.
 18
 21
 5
```

```
WdPrec Dist PWD Zip
                   Street
                                                                   Street
 8
 02126
Bismarck Street, W.R., Public way, from 173
Boylston Street to Porter Street.
 11
 6
 6
 6
 02130
Bispham Street, Dor., Public way, from 60
 Gibson Street to 112 Park Street.
 16
 1
 3
 7
 02122
Blaban Place, Chsn., Private way, from 92
Pearl Street to northwesterly.
 5
 1
 1
 02129
Black Falcon Avenue, S.B., Private way, from
 1 Design Center Place to easterly.
 1
 2
 02210
*Blackfan Circle, Rox., Private way, from
 283 Longwood Avenue to approximately 373
 feet northeasterly.
 10
 8
 10
 02115
*Blackfan Street, Rox., Private way, from
 300 Longwood Avenue to southwesterly.
4
 10
 8
 10
 02115
Blackinton Street, E.B., Public way, from
between 1072 and 1088 Bennington Street at
 Ashley Street to opposite 202 Leyden Street.
 13
```

Blackstone Street, B.P., Public way, from 151

Hanover Street to North Street near and

```
opposite Clinton Street.
 6
 1
 02109
Blackwell Street, Dor., Public way, from near
 4 Bowman Street to 321 Neponset Avenue.
 16
 10
 3
 7
 02122
Blackwood Street, B.P., Public way, from 158
 St. Botolph Street to approximately 266 feet
 southeasterly at the M.B.T.A. Railroad.
 5
 7
 1
 02115
Blagden Street, B.P., Public way, from 90
Exeter Street to 1 Huntington Avenue.
 2
 2
 10
 02116
Blaine Street, Bri., Public way, from 120
 Braintree Street to approximately 405 feet
 southwesterly.
 22
 2
 9
 4
 02134
Blake Street, Dor., H.P., Public way, from 146
 Greenfield Road to 811 River Street.
     1 - 47
                                          18
                                           5
                                           5
                                           8
                                      02126
     2 - 150, 49 - 153
                                          18
                                           6
                                           5
                                           8
                                      02126
Blakemore Street, W.R., Public way, from
 opposite 225 Florence Street to 435 Hyde
 Park Avenue.
     From Florence Street to the M.B.T.A.
     Railroad, Odd.
                                          19
                                          13
                                           5
```

```
Street
     From Florence Street to the M.B.T.A.
     Railroad, Even.
                                        10
                                         5
                                         2
                                     02131
     From Hyde Park Avenue
                                  to
                                       the
     M.B.T.A. Railroad, Odd.
                                        19
                                        12
                                         6
                                         2
                                     02131
     From Hyde Park Avenue
                                       the
     M.B.T.A. Railroad, Even.
                                        18
                                         7
                                         5
                                         2
                                     02131
Blakeville Street, Dor., Public way, from 150
Bowdoin Street to 58 Olney Street.
 02121
Blanchard Street, Rox., Public way, from 64
```

Bartlett Street to 40 Norfolk Street.

Blanche Street, Dor., Public way, from opposite 55 Everdean Street to 116 Victory Road.

Blandford Street Steps, B.P., Public way, from near 700 Beacon Street at the bridge crossing over the Massachusetts Turnpike to Blandford Street (Now Discontinued).

Blanvon Road, W.R., Public way, from 299 Hyde Park Avenue to approximately 208 feet northwesterly at the M.B.T.A. Railroad.

Odd Even

```
2
02130
```

Blenford Road, Bri., Public way, from 125 Colborne Road at 24 Melton Road to the rear of 28 Priscilla Road.

```
28 - 52
                                       21
                                       11
                                        9
                                        4
                                   02135
33 - 41
                                       21
                                       13
                                        9
                                        4
                                   02135
```

Bloomfield Street, Dor., Public way, from 451 Geneva Avenue to 50 Greenbrier Street.

Bloomington Street, Dor., Public way, from 32 Tolman Street to 985 William T. Morrissey Boulevard.

Blossom Court, B.P., Public way, from Blossom Street between Emerson Place and William Cardinal O'Connell Way to approximately 270 feet northeasterly.

Blossom Street, B.P., Public way, from opposite 236 Cambridge Street to near 275 Charles Street.

Bluefield Terrace, Dor., Public way, from 75 Gladeside Avenue to 34 Ridgeview Avenue.

Street	WdPrec	Dist PWD Zip	Street	Wd	Prec Dist PWD Zip
				453 - 577	12
					7 7
					3/10 02121
Blue Hill Avenue, Dor., Rox., W.R.,	Public			478 - 658	14 3
way, from 409 Dudley Street to 530 Street at Mattapan Square.					4 3/10
Note; the bridge crossing over the M. Railroad, near Woodhaven Street, is un	B.T.A. der the			660 - 680	02121 14
care, control and custody of the MassDe Franklin Park side.				000 000	6 4
Frankini Fark Sige.	7				3
	3/10			682 - 760	02121 14
1 - 65, 35 - 130	02121 8				7 4
	7 7				3 02121
	3/10 02119			762 - 788	14 7
2 - 34	8 5				4 3
	7 3/10			783 - 939, 798 - 870	02124 14
(7. 24)	02119			763 - 939, 796 - 870	9
67 - 249	12 4				4 7
	7 3/10			890 - 966	02124 14
134 - 218, 230 - 292	02119 13				10 4
	1 7				7 02124
	3/10 02119			947 - 1141	14 11
253 - 279	12 6				4 7
	7			0/0 1120	02124
201 245	3/10 02119			968 - 1138	14 12
281 - 345	12 6 7				4 7
	3/10			1140 - 1170	02124 14
294 - 310	02121 13				13 4
	1 7				7 02124
	3/10 02121			1143 - 1175	14 14
312 - 428	14 1				4 7
	4 3/10			1177 - 1305	02124 14
	02121			11// - 1303	14
347 - 451	12 2 7				4 7
	3/10			1178 - 1246	02126 14
430 - 476	02121 14				5 4
	1 4				7 02126
	3/10 02121			1248 - 1282	14 14
					4

Prec Dist PWD Zip

Blue Ledge Terrace, W.R., Private way, from Blue Ledge Drive to southeasterly.

Bodwell Street, Dor., Public way, from 92

Bird Street to 410 Columbia Road.

```
3
3
02125
```

Bogandale Road, W.R., Public way, from 2160 Centre Street to approximately 785 feet southeasterly.

Bolster Street, Rox., Public way, from opposite 28 Mozart Street to 10 Wyman Street.

*Bolton Place, Chsn., Private way, from 133 High Street to northeasterly.

Bolton Street, S.B., Public way, from 47 Dorchester Street to opposite 100 West Second Street at A Street.

Note; the portion of Bolton Street, from a point approximately 325 southeast of opposite 100 West Second Street at A Street to a point approximately 127 feet northwest of opposite 135 B Street, has been discontinued as a public way.

Bonad Road, Dedham, W.R., Private way, from Lower East Street (in the Town of Dedham) to a point near the rear of 5341 Washington Street (in the City of Boston).

Bonad Road, W.R., Public way, from 443 Weld Street to the Boston and Brookline Boundary Line.

Bonair Street, W.R., Public way, from 51 Dwinell Street to 741 Veterans of Foreign Wars Parkway.

***Bond Drive,** S.B., Private way, from Courthouse Way to Marina Park Drive.

Bond Street, B.P., Public way, from near 1 Hanson Street to 2A Milford Street.

Border Street, E.B., Public way, from 5 Condor Street to 60 Sumner Street.

Boston Street, Dor., S.B., Public way, from 716 Columbia Road at Edward Everett Square to opposite 598 Dorchester Avenue at Andrew Square.

1 - 45 7

Prec Dist PWD Zip

```
5
                                  02127
2 - 174, 79 - 215
                                        7
                                        8
                                        2
                                        3
                                   02125
176 - 274, 221 - 273
                                        7
                                        9
                                        2
                                        3
                                  02125
```

Boston Fish Pier, S.B., Private way, from 212 Northern Avenue to northeasterly.

University Bridge, from 785 Commonwealth Avenue (in the City of Boston) to Memorial Drive (in the City of Cambridge.

Note; this bridge, is under the care, control and custody of the D.C.R.

Boston Wharf Road, S.B., Public way, from Seaport Boulevard to approximately 300 feet southwest of 381 Congress Street at West Service Road.

Bostonia Avenue, Bri., Public way, from 54 Breck Avenue to approximately 285 feet southeast of 12 Regal Street.

*Boswell Lane, Chsn., Private way, from 146 Bunker Hill Street to Concord Avenue.

Bosworth Street, B.P., from 45 Province Street to 100 Tremont Street. Public way, from 100 Tremont Street to Chapman Place.

*Private way, from Chapman Place to 45 Province Street.

Bothwell Road, Bri., Public way, from 237 Faneuil Street to 19 Hobson Street.

Boulevard Terrace, Bri., Public way, from opposite 196 Allston Street to 1462 Commonwealth Avenue.

Bourne Street, W.R., Public way, from Neponset Avenue opposite 628 Canterbury Street to 89 Walk Hill Street.

1 - 21. 2 - 216 25 - 215

Bournedale Road, W.R., Public way, from Northbourne Road opposite 40 Bourne Street to opposite 259 Wachusett Street.

Bourneside Street, Dor., Public way, from 114 Melville Avenue to 228 Park Street.

> 1 - 31. 2 - 40

Boutwell Street, Dor., Public way, from 215 Neponset Avenue to 142 Train Street.

```
3
02119
```

Bowker Street, B.P., Public way, from opposite 24 New Chardon Street to Sudbury Street.

Bowman Street, Dor., Public way, from 12 Blackwell Street to 35 Chickatawbut Street.

Boxford Terrace, W.R., Public way, from 235 Park Street to approximately 230 feet southwesterly.

Boyd Street, Dor., Public way, from 106 Dakota Street to 101 Westville Street.

Boyden Street, Dor., Public way, from 68 Callender Street to 71 Woodrow Avenue.

Boyle Street, Chsn., Public way, from 29 Cordis Street to 52 Pleasant Street.

Boyle Way, S.B.

Note; see Mary Boyle Way.

***Boylston Place,** B.P., Private way, from 124 Boylston Street to southeasterly.

Boylston Place, W.R., Public way, from 156 Boylston Street to approximately 254 feet northeasterly.

Wd

*Boylston Square, B.P., Private way, from 32 Boylston Street to opposite 660 Washington Street

Boylston Street, B.P., Rox., Public way, from 200 Brookline Avenue near Park Drive to opposoite 636 Washington Street.

Note; from Dalton Street to the southwesterly line of Massachusetts Avenue, is under the care, control and custody of the MassDOT.

Note; from Hemenway Street and Ipswich Street to Ipswich Street at 1241 Boylston Street opposite Park Drive, is under the care, control and custody of the D.C.R.

Note; from a point approximately 240 feet northeast of Brookline Avenue to Brookline Avenue, is under the care, control and custody of the D.C.R.

Street	WdPrec D	Dist PWD Zip	Street	Wd	Prec Dist PWD Zip
891 - 999	1 02116 5				6 2 02130
	9 8 1			Boynton Street, W.R., Public wa McBride Street to 136 South Stre	ly, from 103 et.
998 - 1130	02115 4 6 8			11 10 6	
1005 - 1113	1 02115 5			2 02130 Brackett Street, Bri., Public	way from
	10 8 1			opposite 357 Faneuil Street Washington Street.	et to 583
1115 - 1361	02115 5 2 8			22 7 9	
1134 - 1154	8 1 02215 4			4 02135 Bradbury Street, Bri., Public w	vay, from 81
1131 1131	7 8 1			Franklin Street to 52 Mansfield S Odd	22 2
1240 - 1352	02215 5 2			F	9 4 02134 22
1365 - 1399	8 1 02215 21			Even	1 8 4
	1 8 1			Braddock Park, B.P., Public Carleton Street to 437 Columbus	02134 way, from Avenue
1385 - 1400	02215 21 1			4 3	
	8 1 02215			2 1 02116	
Boylston Street, W.R., Public of Centre Street to 3161 Washington 1 - 27	way, from 456 on Street.			Bradeen Street, W.R., Public way Washington Street to approxima southeasterly.	
1-2/	3 6 2			19 11	
2 - 56A	02130 19 1			5 2 02131	
31 - 107, 58 - 106	6 2 02130 19			Bradeen Street Footway, W.R., from 60 Bradeen Street to Brooks	
51 - 107, 50 - 100	4 6 2			19 11 5 2	
119 - 219	02130 11 6			02131 Bradfield Avenue, W.R., Public 1540 Centre Street to 963 South S	
120 - 220	6 2 02130 11			20 7	
	4			6	

```
2
02131
```

*Bradford Circle, W.R., Private way, from between 979 and 987 South Street to approximately 175 feet northerly.

Bradford Road, Dor., Private way, from 150 River Street to the rear of 168 River Street.

Bradford Street, B.P., Public way, from 254 Shawmut Avenue to opposite 50 Waltham Street.

Bradlee Court, H.P., Public way, from 81 Bradlee Street to approximately 240 feet northeasterly.

Bradlee Lane, H.P., Public way, from 61 Bradlee Street to approximately 235 feet northeasterly.

Bradlee Park, H.P., Public way, from 49 Bradlee Street to approximately 235 feet northeasterly.

Bradlee Street, Dor., Public way, from 39 School Street to between 389 and 407 Washington Street at Algonquin Square.

 Bradlee Street, H.P., Public way, from Meacham Street at 138 Bradlee Street near American Legion Highway to 54 Safford Street.

Bradshaw Street, Dor., Public way, from 56 Esmond Street to opposite 128 Glenway Street.

Bradston Street, Rox., from opposite 99 Atkinson Street to the junction of 850 Massachusetts Avenue and 70 Southampton Street.

Note; this street, is under the care, control and custody of the MassDOT.

***Bradstreet Avenue,** W.R., Private way, from 65 Mt. Hope Street to southwesterly.

Bradwood Street, W.R., Public way, from 316 Belgrade Avenue to opposite 64 Colberg Avenue.

Braeburn Road, H.P., Public way, from 75 Myopia Road to approximately 140 feet

southwest of Chestnut Street. Braemore Road, Bri., Public way, from 14 Road to opposite Chiswick Commonwealth Avenue. Odd Even Braewood Street, H.P., Public way, from 58 Austin Street to 38 Braeburn Road. Bragdon Street, Rox., Public way, from 114 Amory Street to 3003 Washington Street. Brahms Street, W.R., from 4597 Washington Street to northwest of 41 Nikisch Avenue. Public way, from 4597 Washington Street to 41 Nikisch Avenue. *Private way, from 41 Nikisch Avenue to northwesterly. Brainard Street, H.P., Public way, from opposite 61 Cleveland Street to 253 Reservation Road. Brainerd Road, Bri., Public way, from 227 Harvard Avenue to 244 Kelton Street. 1 - 75, 2 - 12

```
Wd
      42 - 132, 83 - 123
                                          21
                                            8
                                            9
                                            8
                                       02134
Braintree Street, Bri., Public way, from 95
 Everett Street to 20 Franklin Street.
 22
 2
 9
 4
 02134
Branch Street, B.P., Public way, from 17
 Charles Street to 2 Spruce Street.
 5
 3
 8
 1
 02108
Branchfield Street, Dor., Public way, from
 Butler Street at the M.B.T.A. Railroad to 24
 Medway Street.
 17
 13
 3
 7
 02124
*Brandywyne Drive, E.B., Private way, from
 864 Saratoga Street to 910 Saratoga Street.
 13
 1
 9
 02128
Brannon-Harris Way, B.P., Private way, from
 589 Shawmut Avenue to northwesterly.
 Note; this way, is under the care, control and
 custody of the B.H.A.
 9
 3
 02118
Branton Street, Dor., Public way, from 586
 Gallivan Boulevard to 134 Minot Street.
 16
 9
 3
 02122
Brattle Way, B.P., Public way, from 65
 Cambridge Street to 40 Hawkins Street.
 Note; this way, is a public footway.
 3
 6
```

```
02114
```

Braves Field Way, B.P., Private way, from Babcock Street at the rear of 1001 Commonwealth Avenue to 8 Harry Agganis Way.

Bray Street, Rox., Public way, from 1900 Columbus Avenue to 3025 Washington Street.

Brayton Road, Bri., Public way, from 119 Kenrick Street to the Boston and Newton Boundary Line.

Breck Avenue, Bri., Public way, from opposite 60 Brayton Road to 610 Washington Street.

1 - 151, 32 - 154 2 - 26

Breed Square, E.B., at the junction of Bennington Street, Breed Street and Saratoga Street.

Breed Street, E.B., Public way, from 1010 Bennington Street to 176 Gladstone Street.

Bremen Street, E.B., Public way, from Curtis Street to between 230 and 239 Sumner Street. 1 - 161. 2 - 86

```
02128
100 - 162
                                       4
                                       1
                                       9
                                  02128
165 - 311, 172 - 312
                                       1
                                       5
                                       1
                                       9
                                  02128
319 - 545, 320 - 550
                                      10
                                       1
                                       9
                                  02128
551 - 659, 552 - 664
                                       1
                                      11
                                       1
                                       9
                                  02128
```

Bremen Terrace, W.R., Public way, from 50 Orchardhill Road to approximately 180 feet northeasterly.

Brent Street, Dor., Public way, from opposite 28 Melbourne Street to 660 Washington Street.

1 - 49, 2 - 4664 - 82, 65 - 101

Brenton Street, Dor., Public way, from 172 Glenway Street to opposite 124 Greenwood Street.

Brentwood Street, Bri., Public way, from 231 Everett Street to 116 Franklin Street.

Brewer Street, W.R., Public way, from 20 Burroughs Street to 21 Eliot Street.

Wd

```
8
02130
*Brewery Lane, Rox., Private way, from
Alliance Way to Amory Street.
4
6
2
02119
```

Brewster Street, S.B., Public way, from 526 East Eighth Street to 501 East Seventh Street.

2 2 02127

Briarcliff Terrace, Dor., Public way, from 9 Gladeside Avenue to opposite 7 Ridgeview Avenue.

Brier Road, W.R., Public way, from 200 La Grange Street to between 140 and 185 St. Theresa Avenue.

> Odd 20 5 6 6 02132 Even 20 10 6 6 02132

*Briggs Place, B.P., Private way, from 242 Shawmut Avenue to southeasterly.

2 1 02118

Brigham Circle, Rox.

Note; see Francis G. Hanlon Square.

Brigham Street, E.B., Public way, from Ruth Street at the rear of 210 Marginal Street to 177 Webster Street.

Brighton Avenue, Bri., Public way, from 460 Cambridge Street to 1103 Commonwealth Avenue.

1 - 59, 2 - 80	21
	3
	9
	4
	02134
61 - 261	21
	4
	9
	4
	02134
84 - 188	21
	5
	9
	02124
190 - 264	02134 21
190 - 264	
	6
	4
	02134
	02134

Brighton Square, Bri., at the junction of Academy Hill Road and Chestnut Hill Avenue.

Note; also know as George A. Wilson Square.

Brighton Street, Chsn., from 89 Cambridge Street to Maffa Way.

Public way, from 89 Cambridge Street to Perkins Street and after an interval, from a point approximately 310 feet southeast of Caldwell Street to Maffa Way.

*Private way, from Perkins Street to approximately 292 feet northerly.

1

Brimmer Street, B.P., Public way, from 84 Beacon Street to 112 Pinckney Street.

Brinsley Street, Dor., Public way, from 151 Columbia Road to 142 Washington Street.

Brinton Street, Rox., from 2856 Washington Street to approximately 165 feet southeast of Codman Park.

Public way, from 2856 Washington Street to approximately 75 feet southeast of Codman Park.

*Private way, from a point approximately 75 feet southeast of Codman Park to approximately 90 feet southeasterly.

Broad Street, B.P., Public way, from the John F. Fitzgerald Expressway Surface Road to 113 State Street.

to Bucct.	
1 - 77	3
	6
	1
	1
	02109
2 - 70	3
	6
	1
	1
	02109
72 - 112, 79 - 149	3
	6
	1
	1
	02110

*Broadlawn Park, W.R., Private way, from a point approximately 620 feet south of the Boston and Newton Boundary Line to the Boston and Newton Boundary Line.

Broadway, B.P., S.B., Public way, from 8 Piedmont Street to opposite 78 Charles Street South and after an interval, from Albany Street across the Fort Point Channel to Dorchester Avenue at West Broadway.

Brock Street, Bri., Public way, from 94 Oakland Street to 487 Washington Street.

 Brockton Street, Dor., from 770 Cummins Highway to northeasterly.

Public way, from 770 Cummins Highway to approximately 206 feet northeast of Messinger Street.

Private way, from the end of the public way to northeasterly.

```
1 - 37, 6 - 38

18

21

5

7

02126

41 - 47, 42 - 52

18

3

5

7

02126
```

Bromfield Street, B.P., Public way, from 102 Tremont Street to 369 Washington Street.

Bromley Street, Rox., Public way, from 31 Heath Street to 38 New Heath Street.

Bronx Road, W.R., Public way, from opposite 51 Birchland Avenue to 2253 Centre Street.

```
1 - 29 20
5
6
2
02132
2 - 48, 23 - 51 20
16
6
2
02132
```

Brook Avenue, Dor., Public way, from 493 Dudley Street to 571 Dudley Street.

```
1 - 61, 2 - 62
                                        5
                                        7
                                        3
                                   02119
63 - 87
                                       13
                                        1
                                        7
                                        3
                                   02125
64 - 136, 89 - 135
                                       13
                                        2
                                        7
                                   02125
```

Wd

```
*Brook Street, W.R., Private way, from 76 Mt. Hope Street to approximately 797 feet northeasterly.
```

Brookdale Street, W.R., Public way, from 193 Florence Street to opposite 156 Sycamore Street.

Brook Farm Road, W.R., Public way, from near 585 Baker Street to 330 Corey Street.

Brookfield Street, W.R., Public way, from 830 South Street to 49 South Fairview Street.

Brookford Street, Dor., Rox., Public way, from 188 Blue Hill Avenue to 77 Howard Avenue.

Brookledge Street, Rox., Public way, from near and opposite 118 Elm Hill Avenue to 268 Humboldt Avenue.

Brookley Road, W.R., Public way, from 297 Forest Hills Street to between and opposite 3521 and 3553 Washington Street.

Brookline Avenue, B.P., Rox., Public way, from 645 Beacon Street and 540 Commonwealth Avenue at Kenmore Square to the Boston and Brookline Boundary Line.

Note; from a point approximately 300 feet northeast of Park Drive to a point approximately 180 feet southwest of Riverway (this the portion of Brookline Avenue that goes across Park Drive), is under the care, control and custody of the D.C.R.

Note; the bridge and its approaches over the Massachusetts Turnpike between Lansdowne Street and Newbury Street, are under the care, control and custody of the MassDOT.

Brook Marshall Road, Rox., Public way, from Melnea Cass Boulevard to Raynor Circle.

Note; the portion of Brook Marshall Road at Melnea Cass Boulevard has pedestrian access only.

Brooks Street, Bri., Public way, from 307 Faneuil Street to near 460 North Beacon Street.

Note; the portion of Brooks Street, from near 460 North Beacon Street to the Massachusetts Turnpike, is under the care, control and custody of the D.C.R.

1 - 71, 2 - 58	22
	11
	9
	4
	02135
62 - 144, 87 - 147	22
	7
	9
	4
	02135

Brooks Street, E.B., Public way, from 282 Bremen Street to between 97 and 121 Condor Street

eet.	
1 - 69, 2 - 70	1
	5
	1
	9
	02128
71 - 113, 74 - 112	1
	6
	1
	9
	02128
116 - 200, 141 - 155	1
,	7
	1
	9
	02128
125 - 139	1
	9
	1
	9
	02128
157 - 231, 202 - 246	1
10, 201, 202 210	8
	1
	9
	02128
	02120

Brooksdale Road, Bri., Public way, from 228 Parsons Street to 17 Ranelegh Road.

Brookside Avenue, W.R., from opposite 186 Boylston Street to southwesterly.

Public way, from opposite 186 Boylston Street to 157 Green Street.

*Private way, from 157 Green Street to southwesterly.

Brookstone Street, W.R., Private way, from 3968 Washington Street to southeasterly.

Brookvale Street, Dor., Public way, from 2092 Dorchester Avenue to between 21 and 37 Hutchinson Street.

Brookview Street, Dor., Public way, from 1059 Blue Hill Avenue to between 436 and 468 Harvard Street.

Brookway Footpath, W.R., Public way, from Brookway Terrace to 335 Hyde Park Avenue.

Brookway Road, W.R., from Brookway Terrace near 173 Brookway Road to 3904 Washington Street.

Public way, from Brookway Terrace near 173 Brookway Road to a point approximately 95 feet southwest of Aldwin Road.

*Private way, from 3904 Washington Street to approximately 95 feet southwest of Aldwin Road.

Brookway Terrace, W.R., Public way, from Brookway Footpath to 173 Brookway Road.

Brown Avenue, W.R., Public way, from near 229 Florence Street at Ridge Street to 292 Poplar Street.

```
19
10
5
2
02131
```

*Brown Terrace, W.R., Private way, from 11 Seaverns Avenue to southwesterly.

Brown Way, Dor.

Note; see Louis D. Brown Way.

Browning Avenue, Dor., Public way, from between 37 and 45 Bernard Street to 116 Wales Street.

Odd	14
	7
	4
	3
	02124
Even	14
	2
	4
	3
	02124

Brownson Terrace, W.R., Public way, from 16 Allandale Street to approximately 500 feet southerly and northwesterly.

Bruce Street, Dor., Public way, from 324 Ashmont Street to 61 Wrentham Street.

Brucewood Street, W.R., Public way, from 10 Rickerhill Road to 530 Veterans of Wars Parkway.

1 - 27	20
	19
	6
	6
	02132
2 - 76, 31 - 75	20
	20
	6
	6
	02132

Brunswick Street, Dor., Rox., Public way, from 244 Columbia Road to approximately 316 feet northwesterly and after an interval, from between 43 and 61 Normandy Street to

approximately 270 feet northwest of 575 Warren Street.

```
1 - 67, 20 - 68

2

7

3/10

02121

77 - 211, 78 - 210

14

3/10

02121
```

Brush Hill Terrace, H.P., from between 232 and 256 Dana Avenue to the Boston and Milton Boundary Line.

Public way, from between 232 and 256 Dana Avenue to 128 Neponset Avenue.

*Private way, from 128 Neponset Avenue to the Boston and Milton Boundary Line.

*Brushwood Circle, H.P., Private way, from 965 Metropolitan Avenue to approximately 305 feet southwesterly.

Bryant Road, W.R., Public way, from 139 Stimson Street to approximately 270 feet northeasterly.

Bryon Road, Newton, W.R., Private way, from between 200 and 300 La Grange Street to between 200 and 300 La Grange Street, with a branch extending southwesterly.

Note; the portion of Bryon Road, from between 200 and 300 La Grange Street to between 200 and 300 La Grange Street, is within the City of Newton and the portion of Bryon Road, from 62 Bryon Road extending southwesterly, is within the City of Boston.

Buchanan Road, W.R., Public way, from 1369 Centre Street to 25 Morey Road.

```
6
6
02131
```

Buckingham Street, H.P., Public way, from 161 Neponset Valley Parkway to 104 Readville Street.

*Buckley Avenue, Rox., Private way, from 2 Johnson Avenue to northeasterly and southwesterly.

Bucknam Street, Rox., Public way, from 90 Fisher Avenue to 11 Lawn Street.

*Buick Street, B.P., Private way, from 881 Commonwealth Avenue to approximately 471 feet northeasterly.

Bulfinch Place, B.P., Public way, from 15 New Chardon Street to opposite 15 Sudbury Street. **Note**; this street, is a public footway only.

Bullard Street, Dor., Public way, from 52 Bowdoin Avenue to opposite 105 Bowdoin Street.

*Bullock Street, S.B., Private way, from Butler Street to D Street.

*Bumstead Court, B.P., Private way, from opposite 2 Boylston Street to northwesterly.

*Bungalow Road, W.R., Private way, from opposite 25 Camp Road to near 85 Overlook Road.

Bunker Street, H.P., Private way, from Neponset Valley Parkway near 1724 River Street to southeast of Manila Avenue.

Odd 18
19
5
8
02136
Even 18
20
5
8
02136

Bunker Hill Court, Chsn., Public way, from between 314 and 322 Bunker Hill Street to approximately 163 feet southwesterly.

Bunker Hill Street, Chsn., Public way, from Lowney Way to opposite 525 Main Street at Medford Street.

327 - 452, 370 - 460	2
	7
	1
	1
	02129
332 - 366	2
	6
	1
	1
	02129

Bunker Hill Industrial Park, Chsn., Public way, from 420 Rutherford Avenue to approximately 1,825 feet southwesterly and northwesterly.

Burard Street, W.R., Public way, from opposite 152 Dent Street to 580 La Grange Street.

Burbank Street, Rox., Public way, from Edgerly Road between Norway Street and Westland Avenue to 64 Hemenway Street.

1 - 41	4
	5
	7
	10
	02115
2 - 82	4
	7
	8
	10
	02115
49 - 75	4
	6
	8
	10
	02115

Burgess Street, Dor., Public way, from 630 Dudley Street to 37 Leyland Street.

Burgoyne Street, Dor., Public way, from 365 Ashmont Street to 104 Beaumont Street.

Burke Street, Rox., Public way, from between 716 and 748 Columbus Avenue to 1011 Tremont Street.

Burke Street, S.B.

Note; see Reverend Richard A. Burke Street.

Burke's Court, E.B., Private way, from 84 Everett Street to northeasterly.

Burley Street, W.R., Public way, from 76 Dale Street to 355 Metropolitan Avenue.

Burlington Avenue, B.P., Public way, from 121 Brookline Avenue to approximately 506 feet northwesterly.

Burmah Street, Dor., Public way, from 95 Edgewater Drive to approximately 341 feet northwesterly.

Burnett Street, W.R., from 3553 Washington Street to 3585 Washington Street.

Public way, from 3553 Washington Street to 3585 Washington Street.

*Private way, from 59 Burnett Street to southwesterly.

Burney Street, Rox., from 1502 Tremont Street to southwesterly.

Public way, from between 59 and 73 Delle Avenue to 1502 Tremont Street.

Private way, from 56 Delle Avenue to southwesterly.

Burroughs Street, W.R., Public way, from 697

Centre Street to 100 Pond Street.

Odd	19 5
	6 2
Even	02130 19
	8 6
	02130
Burrwood Road, W.R., Gretter Road to 18 More	
20 6	
6	
02131 Burt Street, Dor., Pub	olic way from 101
Ashmont Street to 800 W Odd	
	9
_	7 02124
Even	17 11 4
	7 02124
*Burton Avenue, Rox., I	
Copeland Street to south	
12 4	
7 10	
02119 Burton Street, Bri., fro	om 725 Washington
Street to northeasterly. Public way, from 725 V approximately 225 feet	
Street. Private way, from the end northeasterly.	of the public way to
22 13	
9 4	
02135 Burwell Road, W.R., Pt	ublic way from 108
Church Street to 115 The	
20 19	
6	
02132 Bushnell Street, Dor., Pu	ablic way from 1894
Dorchester Avenue to 25 1 - 83, 2 - 82	
	3

Wd

84 - 100, 85 - 99 16

Business Street, H.P., Public way, from 1318 River Street opposite Gordon Avenue to 1502 River Street opposite Hillis Road.

er street opposite rinns reduc.	
1 - 35, 2 - 40	18
	18
	5
	8
	02136
39 - 133, 44 - 136	18
	19
	5
	8
	02136

*Business Terrace, H.P., Private way, from 68 Business Street to southeasterly.

Bussey Street, W.R.

Note; now see Flora Way.

Buswell Street, B.P., Public way, from 64 Mountfort Street at 15 Arundel Street to 74 St. Mary's Street (in the Town of Brookline).

viary's Sueet (iii the Town	of brookline).
1 - 17, 2 - 24	21
	2
	8
	1
	02215
21 - 55, 32 - 52	21
	1
	8
	1
	02215

***Butland Court,** S.B., Private way, from 141 O Street to westerly.

*Butler Row, B.P., Private way, from Butler Square to 100 State Street.

Butler Square, B.P., Public way, from Butler Row to 55 Chatham Street.

Butler Street, Dor., Public way, from opposite 98 Richmond Street to the Butler Street Walkway and from the Butler Street Walkway to 46 Ventura Street.

*Butler Street, S.B., Private way, from Cypher Street between D Street and E Street to Fargo Street between D Street and E Street.

Butler Street Walkway, Dor., Public way, from 68 Butler Street across the M.B.T.A. Railroad to Branchfield Street.

*Buttonwood Court, Dor., Private way, from 45 Buttonwood Street to northeasterly.

Buttonwood Street, Dor., Public way, from 10 Crescent Avenue to 19 Locust Street.

1 - 51, 7 - 50 13 72 - 162, 87 - 161 7

Bynner Street, Rox., W.R., Public way, from 20 Creighton Street to 218 Jamaicaway.

Street	WdPrec	Dist PWD Zip	Street	Wd	Prec Dist PWD Zip
	10			8	
	02130			1	
Byrd Avenue, W.R., Public way, 1	from 79			02108	
Neponset Avenue to opposite 22	Starbird			Byron Street, E.B., Public way,	, from 138
Avenue.				Coleridge Street to near 121	William F.
				McClellan Highway.	
18				41 - 114, 45 - 205	1
7					11
5					1
2					9
02131					02128
				140 - 210	1
*Byron Street, B.P., Private way,	from 70				12
Brimmer Street to 16 River Street.					1
					9
5					02128
-					

C Street, S.B., Public way, from 54 Old Colony Avenue to 51 West Seventh Street and after an interval, from 230 West Broadway to New Cypher Street.

6
2
2
5
02127
6
1
2
5
02127

Cabot Street, Rox., Public way, from 1004 Tremont Street near 110 Hammond Street to approximately 163 feet southwesterly and after an interval, from opposite 83 Ruggles Street to Whittier Street.

oct to William Street.	
1 - 195, 84 - 154	9
	4
	7
	10
	02120
2 - 76	9
	3
	7
	10
	02120
156 - 266, 197 - 291	9
	5
	7
	10
	02120

Caddy Road, Dor., Public way, from 17 Monson Street to between 46 and 58 Sanford Street.

*Cahners Place, B.P., Private way, from 219 Columbus Avenue to opposite 35 Stanhope Street.

Calder Street, W.R., Public way, from 24 American Legion Highway to 829 Blue Hill Avenue.

Caldwell Street, Chsn., Public way, from Maffa Way to 71 Perkins Street.

Caledonian Avenue, W.R., from 1440 Veterans of Foreign Wars Parkway to southeast of 3 Laurie Avenue.

Public way, from 1440 Veterans of Foreign Wars Parkway to 3 Laurie Avenue.

*Private way, from 3 Laurie Avenue to southeasterly.

Call Street, W.R., Public way, from 142 Carolina Avenue opposite Williams Street to near 116 McBride Street.

Callahan Tunnel, B.P., E.B., from Cross Street to Porter Street.

Note; this tunnel, is under the care, control and custody of the MassDOT.

Callender Street, Dor., Public way, from 1000 Blue Hill Avenue to Tucker Street.

Caltha Road, Bri., Public way, from opposite 25 Undine Road to approximately 350 feet southerly.

Calumet Street, Rox., Public way, from 260 Parker Hill Avenue to 724 Huntington Avenue opposite 1643 Tremont Street.

1 - 131, 2 - 136 10 3 8 10 02120 133 - 213, 140 - 234 10 5

*Calvin Place, S.B., Private way, from 44 Stillings Street to 47 Thomson Street.

Calvin Road, W.R., Public way, from 84 Louder's Lane to 93 Westchester Road.

Cambria Street, Rox., Public way, from 1044 Boylston Street at 134 Massachusetts Avenue to beneath the Dalton Street Bridge.

Cambridge Street, B.P., Public way, from Somerset Street and Sudbury Street to 100 West Cedar Street at Charles Circle.

t count stroot at charles choic.	
1 - 135, 155 - 191, 218	3
	6
	1
	1
	02114
141 - 151, 199 - 363	3
	5
	8
	1
	02114
222 - 342	5
	4
	8
	1
	02114
350 - 362	5
	5
	1
	1
	02114

Cambridge Street, Bri., Public way, from the Boston and Cambridge Boundary Line to 288 Washington Street.

Note; the portion of Cambridge Street, from Lincoln Street to Soldiers Field Road, is under the care, control and custody of the MassDOT.

1 - 295, 2 - 330 22

303 - 491	4 02134 22 2 9
334 - 450	4 02134 21 4 9
460 - 616, 501 - 667	4 02134 21 6 9
624 - 630	4 02134 21 9
632 - 780	4 02134 21 9
697 - 717	4 02135 22 6 9
731 - 779	02135 22 3 9
	4 02135

Cambridge Street, Chsn., Public way, from Maffa Way at Sullivan Square near 572 Rutherford Avenue to the Boston and Somerville Boundary Line.

*Cambridge Street Avenue, B.P., Private way from 309 Cambridge Street to Charles Street at Charles Circle.

*Cambridge Terrace, Bri., Private way, from 542 Cambridge Street to 12 Imrie Road.

Camden Street, B.P., Public way, from 561 Shawmut Avenue to approximately 398 feet northwest of 627 Columbus Avenue at the M.B.T.A. Railroad.

```
1 - 239, 2 - 138
                                        3
                                        7
                                        1
                                   02118
140 - 240
                                        9
                                        4
                                   02118
```

*Camelia Road, H.P., Private way, from 25 Birchcroft Road to Trelawney Street between Blake Street and Laurel Avenue.

Camelot Court, Bri., Public way, from 79 Gordon Street to 110 Warren Street.

Cameron Street, Dor., Public way, from 141 Hancock Street to approximately 165 feet southwest of Tovar Street.

*Camp Road, W.R., Private way, from near and opposite 221 Cottage Road to near 25 Spring Road at the rear and opposite 71 Stimson Street.

*Canaan Street, Dor., Private way, from 102 Livermore Street to southeast of 182 Savannah Street.

Canal Street, B.P., Public way, from 125

Causeway Street to New Chardon Street.

*Candor Place, W.R., Private way, from 305 Chestnut Avenue to northwesterly.

Canterbury Lane, W.R., Public way, from Canterbury Street to Morton Street.

Canterbury Street, W.R., Public way, from opposite 500 Morton Street to 1 Grew Avenue opposite 363 Poplar Street.

Capen Place, Dor., Public way, from 31 Capen Street to approximately 185 southwesterly.

Capen Street, Dor., Public way, from opposite 253 Norfolk Street to 12 Wilmington Avenue.

THORIOR BUCCE to 12 Williams	ton rivenue.
1 - 121, 60 - 118	17
	10
	4
	7
	02124
2 - 50	17
	7
	4
	7
	02124
120 - 158, 123 - 157	17
	12
	3
	7
	02124

Capital Street, W.R., from 488 Baker Street to between 952 and 1100 Veterans of Foreign Wars Parkway.

Public way, from 488 Baker Street to approximately 342 feet southwesterly.

*Private way, from the end of the public way to between 952 and 1100 Veterans of Foreign Wars Parkway.

Capstan Way, S.B., Private way, from Fid Kennedy Avenue to South Jetty.

Note; this way, is not for public use.

Cardington Street, Rox., Public way, from 5 Cobden Street to approximately 218 feet northeasterly at Fenner Street.

Carleton Street, B.P., Private way, 43 Braddock Park to 34 Yarmouth Street.

Note; this street, is under the care, control and custody of the M.B.T.A.

Carlford Road, W.R., Public way, from 311 Hyde Park Avenue to approximately 210 feet northwesterly at the M.B.T.A. Railroad.

Wd

Carlisle Street, Rox., Public way, from 504 Warren Street to approximately 406 feet northeasterly.

Carlos Street, Dor., Public way, from 156 Callender Street to opposite 146 Woodrow Avenue.

Carlotta Street, Dor., Public way, from 355 Centre Street to approximately 221 feet southeasterly.

Carlson Circle, W.R., Public way, from opposite 174 Church Street to opposite 350 Weld Street.

Carlson Road, H.P., Public way, from the Boston and Milton Boundary Line to approximately 75 feet southwesterly.

Carmel Street, Rox., Public way, from near 73 Delle Avenue to 1528 Tremont Street.

Carolina Avenue to southeasterly.

*Carolina Place, W.R., Private way, from 111

```
WdPrec Dist PWD Zip Street
                   Street
 8
 10
 02120
Carmela Lane, Dor., Public way, from 54
 Bailey Street to 14 Burt Street.
 11
 4
 7
 02124
Carmen Street, Dor., Public way, from 48
 Norwell Street to 25 Vassar Street.
 2
 4
 3
 02121
*Carney Court, Chsn., Private way, from
 Medford Street between Monument Street
 and Polk Street to O'Reilly Way between
 Monument Street and Polk Street.
 Note; this court, passes through a Housing
 Development.
 4
 1
 1
 02129
Carol Avenue, Bri., Public way, from Allston
 Street between Melvin Avenue and Summit
 Avenue to 1526 Commonwealth Avenue.
 21
 10
 9
 4
 02146
Carol Circle, W.R., Public way, from 4959
 Washington Street to approximately 460 feet
 northwesterly.
 20
 10
 6
 6
 02132
Carolina Avenue, W.R., Public way, from Call
 Street at Everett Street and Williams Street to
 62 South Street.
      1 - 137
                                         11
                                          9
                                          6
```

2 - 142

```
11
 9
 6
 02130
*Carolina Square, W.R., Private way, from 7
 Carolina Avenue to southeasterly.
 11
 9
 6
 2
 02130
Carpenter Street, S.B., Public way, from 10
 General William H. Devine Way to 15 Preble
 Street.
 6
 2
 5
 02127
Carroll Street, W.R., Public way, from 293
 Vermont Street to 886 Veterans of Foreign
 Wars Parkway.
 20
 17
 6
 02132
Carrolton Road, W.R., Public way, from 30
 Schiller Road to the Boston and Dedham
 Boundary Line.
 20
 15
 6
 6
 02132
Carruth Street, Dor., Public way, from 235
 Ashmont Street to 410 Gallivan Boulevard.
     1 - 41, 2 - 40
                                         16
                                          8
                                          3
                                          7
                                      02124
     43 - 81, 46 - 84
                                         16
                                         11
                                          3
                                          7
                                      02124
Carson Street, Dor., Public way, from 44
 Crescent Avenue to Sydney Street between
 Crescent Avenue and Moseley Street.
 13
 7
 3
```

Carter Street, Chsn., Public way, from 108 Cambridge Street to opposite 40 Roland Street.

Carver Street, B.P., Public way, from 162 Boylston Street to approximately 100 feet southerly.

*Cary Place, Chsn., Private way, from 127 High Street to northeasterly and southeasterly.

Cary Street, W.R., Private way, from Forest Hills Avenue to 16 Yale Terrace.

Caryll Street, Dor., Public way, from opposite 53 Maryknoll Street to 1087 Morton Street.

Casey Highway, W.R.

Note; see Monsignor William J. Casey Highway.

Caspar Street, W.R., Public way, from 30 Addington Road to 790 Veterans of Foreign Wars Parkway.

Caspian Way, Dor., Public way, from 176 Savin Hill Avenue to approximately 56 feet northeast of 20 Rockmere Street at Savin Hill Park.

Cass Street, W.R., from 2205 Centre Street to 92 Spring Street.

Wd

Public way, from 2205 Centre Street to 20 Powell Street.

*Private way, from opposite 20 Powell Street to 92 Spring Street.

1 - 93 20 2 - 110, 95 - 111 20

Cassnet Street, Dor., Public way, from 52 Dickens Street to approximately 160 feet northerly.

Castle Court, B.P., Public way, from East Berkeley Street between Shawmut Avenue and Tremont Street to Emerald Court.

*Castle Court, E.B., Private way, from 166 Everett Street to southeasterly.

Castlegate Road, Dor., Public way, from 490 Blue Hill Avenue to opposite 190 Normandy Street at 53 Washington Street.

Castle Rock Street, Dor., Public way, from 10 Caspian Way to 9 Grampian Way.

Castleton Street, W.R., Public way, from 234 Jamaicaway to 351 South Huntington Avenue.

Cataumet Street, W.R., from 215 Pond Street at 5 Arborway to approximately 460 feet northeasterly.

Public way, from 215 Pond Street at 5 Arborway to approximately 270 feet northeasterly.

*Private way, from the end of the public way to approximately 190 feet northeasterly.

Catawba Street, Rox., Public way, from Charlame Street to 10 Laurel Street.

*Catbird Court, W.R., Private way, from West Main Street to West Main Street.

*Catenaccia Way, W.R., Private way, from opposite and near 113 Morton Street to northwesterly.

Cathedral Square, B.P., at the junction of Union Park Street and Washington Street.

Catherine Street, W.R., Public way, from 133 Bourne Street to opposite 70 Florian Street.

12 6

02131

Caton Street, H.P., Public way, from 144 Hollingsworth Street to 645 River Street.

Causeway Street, B.P., Public way, from 164 Prince Street to 150 Staniford Street at Lomasney Way.

1 - 141

Cawfield Street, Dor., Public way, from opposite 10 Eastman Street to opposite 23 Elder Street.

Cazenove Street, B.P., Public way, from 77 Chandler Street to approximately 275 feet northwesterly at the M.B.T.A. Railroad.

Cedar Avenue, Dor., Private way, from 126 Bowdoin Avenue at 303 Geneva Avenue to 120 Olney Street.

*Cedar Park, Rox., Private way, from 114 Cedar Street to 40 Highland Park Street. **Note**; there is a branch to Cedar Park, from 3 Cedar Park to northwesterly.

```
WdPrec Dist PWD Zip Street
                   Street
 11
 1
 10
 02119
Cedar Place, Dor., Public way, from 61 Bird
 Street and 69 Monadnock Street to the
 M.B.T.A. Railroad.
      Odd
                                         13
                                          5
                                          7
                                          3
                                     02125
     Even
                                         15
                                          1
                                          7
                                          3
                                     02125
*Cedar Road, W.R., Private way, from 51
 Chestnut Road to opposite 119 Dana Road.
 15
 6
 6
 02132
Cedar Square, Rox., Private way, from
 between and opposite 7 and 21 Juniper Street
 to opposite 45 Thornton Street.
 5
 7
 10
 02119
Cedar Street, Chsn., Public way, from 6
 Bartlett Street to 27 High Street.
 2
 3
 1
 1
 02129
Cedar Street, Dor., Public way, from opposite
 197 Manchester Street to 101 River Street.
 17
 14
 3
 7
 02126
Cedar Street, Rox., Public way, from 100
 Terrace Street to 2665 Washington Street.
     1 - 69, 2 - 26
                                          5
                                          7
                                         10
                                      02119
```

28 - 102, 71 - 95

```
Wd
     99 - 177, 104 - 178
                                         11
                                         1
                                         7
                                        10
                                     02119
*Cedarcrest Circle, W.R., Private way, from
 opposite
           22 Cedarcrest Road
 approximately 540 feet southwesterly.
 20
 3
 6
 6
 02132
*Cedarcrest Lane, W.R., Private way, from
 41 Cedarcrest Road to West Boundary Road.
 20
 3
 6
 6
 02132
*Cedarcrest Road, W.R., Private way, from
 West Boundary Road to 82 Woodley Avenue.
 20
 3
 6
 6
 02132
*Cedarcrest Terrace, W.R., Private way,
 from 70 Cedarcrest Road to approximately
 240 feet southwesterly.
 20
 3
 6
 6
 02132
Cedar Grove Street, Dor., Public way, from 1
 Hill Top Street at Hallet-Davis Street to 23
 Whitridge Street.
 16
 12
 3
 02124
Cedar Lane Way, B.P., Public way, from 59
 Chestnut Street to approximately 170 feet
 northwest of 115 Pinckney Street.
    Note; from 115 Pinckney Street to
 approximately 170 feet northwesterly, is a
public footway only.
 5
 5
 8
 02108
```

Cedarwood Road, W.R., Public way, from 19 Hillcroft Road to 10 Moss Hill Road.

Cedric Street, Rox., Public way, from opposite 63 Langdon Street to opposite 60 Magazine Street.

,,,,,,,,,,,,,,,,,,,,,,,,,,,,,,,,,,,,,,,	
Odd	8
	5
	7
	10
	02119
Even	8
	6
	7
	10
	02119

Cedrus Avenue, W.R., Public way, from 174 Walworth Street to approximately 628 feet southeast of Washington Street.

20
9
5
6
02131
18
10
5
6
02131

*Cefalo Road, W.R., Private way, from 1689 Centre Street to approximately 423 feet northwesterly.

Celia Road, W.R., Public way, from 200 Bellevue Street to approximately 210 feet northeasterly.

*Cemetery Lane, Dor., Private way, from 984 Washington Street to the Dorchester South Cemetery.

Cemetery Road, W.R., Public way, from opposite 297 Forest Hills Street to Morton Street (southeast of the Forest Hills Rotary).

Cenacle Road, Bri., Public way, from 185 Lake Street to 31 Willoughby Street.

Centervale Park, Dor., Public way, from 31 Bourneside Street to between 5 and 13 Upland Avenue.

Centola Street, Bri., Public way, from 60A Leo M. Birmingham Parkway to approximately 150 feet easterly.

Central Avenue, Dor., Public way, from 70 River Street to the Boston and Milton Boundary Line.

Central Avenue, H.P., Public way, from 655 Metropolitan Avenue and 71 Westminster Street to 1185 River Street.

1 - 17, 2 - 18 19 - 89, 20 - 90 94 - 150, 97 - 117

Central Square, E.B., at the junction of Bennington Street, Border Street, Liverpool Street, Meridian Street, Porter Street and Saratoga Street.

Note; this square, is also called, William C. Kelly Square.

121 - 149

Central Street, B.P., Public way, from Atlantic Avenue (the remaining portion of Atlantic Avenue, at it's original location, before it was relocated, in "1971") between Milk Street and State Street to 36 Broad Street.

Central Wharf, B.P., Private way, from 248 Atlantic Avenue to Boston Harbor.

Centre Avenue, Dor., Public way, from 197 Centre Street to 1683 Dorchester Avenue.

Centre Court, Dor., Public way, from 386 Centre Street to approximately 220 feet northerly.

*Centre Lane, W.R., Private way, from 2330 Centre Street to approximately 379 feet southeasterly.

*Centre Place, Dor., Private way, from 218 Centre Street to northwesterly.

*Centre Place, Rox., Private way, from 61 Centre Street to northwesterly.

Centre Street, Dor., Public way, from 411 Adams Street to opposite 607 Washington Street at Codman Square and to opposite 369 Talbot Avenue at Codman Square.

1 - 91, 2 - 170	17
	6
	4
	7
	02124
107 - 249, 192 - 260	16
	3
	3
	7
	02124
265 - 321, 272 - 356	16
	4
	3
	7
	02122
339 - 399, 364 - 404	16
	5
	3
	7
	02122

Centre Street, Rox., W.R., Public way, from 50 John Eliot Square opposite 205 Roxbury Street to Columbus Avenue at Heath Street and after an interval, from 1542 Columbus Avenue to the Boston and Dedham Boundary Line

Note; the portion of Centre Street, from the Arborway to the Veterans of Foreign Wars Parkway, is under the care, control and custody of the D.C.R.

Street	WdPrec Dist PWD Zij	p Street	Wd	Prec Dist PWD Zip
315 - 339	10 6			6 132
324 - 360, 341 - 399	6 2 02130 10		1886 - 1954, 1891 - 1965	20 12 6 6
321 300, 311 377	9 6 2		1964 - 2084	132 20 14
364 - 456	02130 19 1			6 6 132
	6 2 02130		1977 - 2257, 2088 - 2384	20 5 6
401 - 515, 462 - 502	19 3 6 2		2261 - 2423	6 132 20
512 - 534	02130 19 4		02	16 6 6 132
	6 2 02130		2388 - 2680, 2425 - 2679	20 5 6
535 - 697, 542 - 620	19 5 6		02	6 132
622 - 670, 674 - 754	2 02130 19 6		*Centre Street Terrace, Rox., Private was from opposite 137 Centre Street to Marcella Street.	
701 - 881	6 2 02130 19 8		11 1 7 10 02119	
762 - 880, 887 - 895	6 2 02130 19 9		Centre Terrace, W.R., Public way, from 2. Centre Street to approximately 604 southeasterly.	
902 - 1198, 911 - 1161	6 2 02130 19 2		5 6 6 02132	
1171 - 1449, 1509 - 1633	6 2 02130 20 6		Cerdan Avenue, W.R., Public way, from Weld Street to approximately 170 southwest of 2 Peak Hill Road.	îeet
1200 - 1518, 1453 - 1507	6 6 02131 20 1		6 6 6 02131	
1520 - 1736, 1651 - 1735	5 6 02131 20		Cerina Road, W.R., Public way, from Elamartine Street to between 9 and Oakdale Street.	
, - · · · · ·	7 6 6		19 6 6	
1741 - 1889, 1744 - 1884	02132 20 18 6		2 02130	

```
Ceylon Street, Dor., Public way, from near
 126 Bird Street to 310 Columbia Road.
      1 - 31, 2 - 32
                                          13
                                           4
                                           7
                                           3
                                      02125
      33 - 105, 34 - 106
                                          14
                                           1
                                           4
                                           3
                                       02125
Chamberlain Street, Dor., Public way, from
```

25 Algonquin Street to 30 Harvard Street.

Chamblet Street, Dor., Public way, from 38 Hartford Street to opposite 90 Magnolia Street.

Champlain Circle, Dor., Public way, from opposite 21 School Street to approximately 150 feet southeasterly.

Champney Place, B.P., Private way, from 43 Anderson Street to westerly.

Champney Street, Bri., Public way, from 431 Faneuil Street to 28 Justin Road.

Chandler Street, B.P., Public way, from 312 Columbus Avenue to approximately 400 feet northeast of Berkeley Street.

```
1 - 87, 2 - 98
                                         5
                                         1
                                         2
                                         1
                                    02116
101 - 139, 100 - 152
                                         4
                                         1
```

*Channel Street, S.B., Private way, from Harbor Street to approximately 247 feet northwesterly.

*Channel Center Street, S.B., Private way, from Binford Street to Iron Street.

Chapel Place, B.P., Private way, from 165 Friend Street to northeasterly.

Chapel Road, H.P., Public way, from 64 Farrar Avenue to opposite 125 Safford Street.

Chapin Avenue, W.R., from opposite 458 La Grange Street to 20 Mt. Vernon Street. Public way, from 20 Mt. Vernon Street to Preston Road.

*Private way, from opposite 458 La Grange Street to Preston Road.

Chapman Place, B.P., Public way, from Bosworth Street to 52 School Street.

Chappie Street, Chsn., Public way, from 385 Bunker Hill Street to 478 Medford Street.

Charbonnier Street, Chsn., Public way, from 436 Main Street to 472 Main Street.

Charlame Place, Rox., Public way, from opposite 140 Charlame Street to approximately 172 feet southwesterly.

Charlame Street, Rox., Public way, from 12 Catawba Street to opposite 27 Laurel Street.

Charlemont Street, Dor., Public way, from near 51 Delmont Street to 113 Minot Street.

Charles Circle, B.P., at the junction of Cambridge Street, Charles Street, Embankment Road and the Longfellow Bridge.

Note; this circle, is under the care, control and custody of the D.C.R.

*Charles Road, Dor., Private way, from 183 Norfolk Street to northwesterly.

Charles Street, B.P., Public way, from opposite 200 Boylston Street to Leverett Circle.

Note; from a point approximately 30 feet south of the southerly line of Silver Place to Leverett Circle, is under the care, control and custody of the D.C.R.

Wd

Charles Street, Chsn., Public way, from opposite 411 Bunker Hill Street to between and opposite 472 and 504 Main Street.

Charles Street, Dor., Public way, from 1461 Dorchester Avenue to 462 Geneva Avenue.

Charles Street, H.P., Public way, from 18 Roxana Street to Town Street.

Charles Street Footway, Dor., Public way, from 23 Charles Street to 7 Toledo Terrace. **Note;** this footway, goes around the Grover

Cleveland School.

*Charles Street Place, Chsn., Private way, from 461 Main Street to approximately 280 feet northeasterly.

Charlesbank Road, B.P., from 170 Charles Street to David G. Mugar Way.

Note; this is a park road, is under the care, control and custody of the D.C.R.

From Charles Street to the Longfellow Bridge.

3
5
8
1
02114
From the Longfellow Bridge to Embankment Road.
5
8
1
02114
02114

Charles Ernest Andrews Footbridge, E.B., Public way, from 158 Wordsworth Street to 175 Wordsworth Street.

Charlesgate, B.P., Rox., the portion of the Parkway, southwest of Massachusetts Avenue, from the Charles River to the Back Bay Fens.

Note; this is a park road, is under the care, control and custody of the D.C.R.

Charlesgate East, B.P., Rox., from 1111 Boylston Street to near 30 Ipswich Street and after an interval, from near 425 Newbury Street to Charlesgate.

Note; this is a park road, is under the care, control and custody of the D.C.R.

Charlesgate West, B.P., Rox., from James J. Storrow Memorial Drive at Charlesgate to near 523 Newbury Street.

Note; this is a park road, is under the care, control and custody of the D.C.R.

5 10 8 10 02215

Charles Park Road, W.R., Public way, from 99 Rivermoor Street at Gardner Street to 1249 Veterans of Foreign Wars Parkway.

Wd

Charles River Avenue, Chsn., Public way, from near 75 Constitution Road to approximately 375 feet southeasterly.

Charles River Dam, B.P., Cambridge, from Charles Street at Leverett Circle (in the City of Boaton) to Land Boulevard (in the City of Cambridge).

Note; this dam, is under the care, control and custody of the D.C.R.

*Charles River Square, B.P., Private way, from Embankment Road between 32 Embankment Road and 141 Revere Street to approximately 200 feet easterly.

Note; there is a branch to Charles River Square, from 16 Charles River Square to between 117 and 141 Revere Street.

Charlesview Street, Bri., Public way, from 110 Bigelow Street to between 54 and 120 Newton Street.

Odd 22
11
9
4
02135
Even 22
13
9
4

Charlotte Street, Dor., Public way, from 706 Blue Hill Avenue to opposite 50 Bradshaw

02135

14

Street.

Prec Dist PWD Zip

```
02121
Charme Avenue, W.R., Public way, from 61
Neponset Avenue to opposite 60 Starbird
 Avenue.
 18
 7
 5
 6
 02131
Charter Street, B.P., Public way, from 556
 Commercial Street to 392 Hanover Street.
     1 - 23, 2 - 24
                                         1
                                     02113
     23 - 115, 26 - 114
                                         3
                                         2
                                         1
                                     02113
Chase Street, Dor., Public way, from opposite
226 East Cottage Street to 17 Willis Street.
     Odd
                                         13
                                         6
                                         3
                                         3
                                     02125
     Even
                                         9
                                         2
                                         3
                                     02125
Chatham Row, B.P., Public way, from
between 55 and 61 Chatham Street to 148
 State Street.
 3
 6
 1
 1
Chatham Street, B.P., Public way, from 8
 Commercial Street to 21 Merchants Row.
 6
 1
 1
Chaucer Street, E.B., Public way, from 28
 Moore Street to William F. McClellan
Highway.
 11
 1
 02128
```

```
Chauncy Street, B.P., Public way, from 50
 Essex Street to 55 Summer Street.
 3
 8
 2
 1
 02111
*Cheever Court, E.B., Private way, from 357
 Sumner Street to southwesterly.
 1
 1
 9
 02128
Chellman Street, W.R., Public way, from 56
 Addington Road to 760 Veterans of Foreign
 Wars Parkway.
 20
 17
 6
 6
 02132
Chelmsford Street, Dor., Public way, from
 722 Adams Street to opposite 19 Charlemont
 Street.
 16
 9
 3
 7
 02122
Chelsea Court, E.B., Private way, from 154
 Chelsea Street to northwesterly.
 5
 1
 9
 02128
Chelsea Street, Chsn., Public way, from New
 Rutherford Avenue at City Square to Terminal
 Street.
     1 - 97. 2 - 102
                                           1
                                           1
                                      02129
     104 - 108
                                           2
                                           3
                                           1
                                           1
                                      02129
     109 - 193, 112 - 192
                                           2
                                           2
                                           1
                                      02129
Chelsea Street, E.B., Public way, from 50
```

Maverick Square to the Chelsea Street

Bridge.

 Prec Dist PWD Zip

```
        Chester
        Street, Bri., Public way, from 35 Ashford
        Street to 1177 Commonwealth Avenue.

        1 - 83, 2 - 50
        21

        3
        9

        4
        02134

        62 - 110, 89 - 103
        21

        4
        9

        4
        02134
```

Chesterfield Street, H.P., Public way, from Neponset Valley Parkway between Buckingham Street and Milton Street to 91 Vallaro Road.

18
20
5
8
02136
18
19
5
8
02136

Chesterton Street, Rox., Public way, from Allerton Street between Gerard Street and Pompeii Street to 911 Massachusetts Avenue.

Chestnut Avenue, Rox., W.R., Public way, from 278 Centre Street at Wyman Place to 58 Green Street.

1 - 77, 2 - 74	10
	7
	6
	2
	02130
80 - 260, 165 - 269	19
	4
	6
	2
	02130
81 - 107	10
	9
	6
	2
	02130
111 - 161	19
	1
	6
	2
	02130
268 - 312, 271 - 311	19
, ,	6
	6
	2
	02130
	02130

Chestnut Place, Bri., Private way, from 48 Winship Street to southeasterly.

*Chestnut Place, W.R., Private way, from 221 Chestnut Avenue to westerly.

*Chestnut Road, W.R., Private way, from 48 Linden Road to Oak Road between Cottage Road and Pond Road.

Chestnut Square, W.R., from 202 Chestnut Avenue to 226 Chestnut Avenue.

Public way, from 202 Chestnut Avenue to approximately 283 feet southwest of 5 Glenvale Terrace.

*Private way, from the end of the public way to 226 Chestnut Avenue.

Chestnut Street, B.P., Public way, from David G. Mugar Way to 21 Walnut Street.

Chestnut Street, Chsn., Public way, from Lowney Way at 28 Adams Street to 7 Monument Square.

1 - 21, 2 - 20 2
1
1
1
02129
22 - 72, 25 - 73
2
3
1
1
02129

Chestnut Street, H.P., Public way, from 40 Austin Street to 62 Braeburn Road.

Chestnut Street, W.R., from 203 Perkins Street to the Boston and Brookline Boundary Line.

Note; this is a park road, under the care, control and custody of the D.C.R.

tror una custour or the B.C.It.	
Odd	19
	3
	6
	2
	02130
Even	10
	9
	6
	2
	02130

*Chestnut Terrace, W.R., Private way, from 235 Lamartine Street to northwesterly.

Chestnut Hill Avenue, Bri., Public way, from 360 Washington Street to the Boston and Brookline Boundary Line.

1 - 31, 2 - 56	22
	3 9
	4
	02135
35	22
	9
	9
	4
	02135
41 - 81, 66 - 184	21
	13
	9
	4
	02135
83 - 225	22
	9
	9
	4
	02135
190 - 210	21
	15
	9
	4
	02135
229 - 348	21
	16
	9
	4
	02135

230 - 340	21
	16
	9
	4
	02135
350 - 374	21
	15
	9
	4
	02146
351 - 381	21
	16
	9
	4
	02146
392 - 402	21
	14
	9
	4
	02146
	021.0

Chestnut Hill Driveway, Bri., from Beacon Street, going around the Chestnut Hill Reservoir to 1950 Commonwealth Avenue.

Note; this is a park road, under the care, control and custody of the D.C.R.

Cheverus Road, Dor., Public way, from near 1709 Dorchester Avenue to approximately 378 feet southwesterly.

*Chickamauga Park, Rox., Private way, from 153 Highland Street to approximately 180 feet northwesterly.

Chickatawbut Street, Dor., Public way, from 40 Glide Street to 361 Neponset Avenue.

1 - 47, 2 - 30	16
	10
	3
	7
	02122
32 - 82 1/2, 49 - 81	16
	9
	3
	7
	02122

Chilcott Place, W.R., Public way, from 3160 Washington Street to approximately 477 feet southeasterly.

Child Street, H.P., Public way, from 12 Chestnut Street to 215 Reservation Road.

Child Street, W.R., Public way, from 89 Call Street to 90 South Street.

*Children's Way, Rox., Private way, from 43 Binney Street to Shattuck Street.

Chilton Road, W.R., from 678 Veterans of Foreign Wars Parkway to 625 Weld Street. Public way, from Maple Street between Avalon Road and Corey Street to 625 Weld Street.

*Private way, from Maple Street between Avalon Road and Corey Street to 678 Veterans of Foreign Wars Parkway.

Chipman Street, Dor., Public way, from 68 Norfolk Street to opposite 62 Torrey Street.

*Chisholm Lane, W.R., Private way, from 35 Chisholm Road to 30 Highfield Road.

Chisholm Road, W.R., Public way, from 15 Cornell Street to opposite 438 Poplar Street.

Chisholm Terrace, W.R., Public way, from 31 Chisholm Road to approximately 143 feet northwesterly.

Wd

Chiswick Road, Bri., Public way, from opposite 122 Englewood Avenue to approximately 94 feet northwest of Chiswick Terrace.

Chiswick Terrace, Bri., Public way, from 197 Chiswick Road to 45 Portina Road.

Chittick Road, H.P., Public way, from 842 Truman Parkway to approximately 435 feet southeast of 96 Washington Street.

6 - 40, 15 - 49

18

18

5

8

02136

68 - 138, 71 - 139

18

17

5

8

02136

Chmielinski Square, S.B.

Note; see Reverend John M. Chmielinski Square.

Choice Way, Rox., Public way, from Ruggles Street to Whittier Street.

Chopin Plaza, Rox., Public way, at the junction of Huntington Avenue and Massachusetts Avenue.

Note; in front of Symphony Hall.

Christopher Street, Dor., from 1534 Dorchester Avenue to northeast of 12 Sturtevant Street.

Public way, from 1534 Dorchester Avenue to approximately 286 feet northeasterly and after an interval, from opposite 309 Adams Street to 11 Sturtevant Street.

Private way, from 12 Sturtevant Street to northeasterly.

*Christy Lane, H.P., Private way, from 110 Turtle Pond Parkway northwesterly.

*Church Avenue, S.B., Private way, from 357 West Broadway to southwesterly.

*Church Court, Chsn., Private way, from 109 Warren Street to northeasterly.

Church Green, B.P., at the junction of Bedford Street, Lincoln Street and Summer Street.

Church Street, B.P., Public way, from opposite 27 Columbus Avenue to 351 Tremont Street.

Church Street, Dor., Public way, from Adams Street at 339 Bowdoin Street at Eaton Square to 23 East Street.

Church Street, H.P., from 1557 River Street to 66 Sunnyside Street.

Public way, from 1557 River Street to 48 Hillis Road.

*Private way, from 63 Hillis Road to 66 Sunnyside Street.

Church Street, W.R., Public way, from opposite 1646 Centre Street to the Boston and Brookline Boundary Line.

1 - 61 2 - 50 84 - 220, 95 - 229

Churchill Road, W.R., Public way, from 64 St. Theresa Avenue to approximately 444 feet northeasterly.

Ciao Footway, E.B.

Note; see Reverend Anthony Ciao Footway.

*Circuit Avenue, H.P., Private way, from Commonwealth Road to Ruskin Road.

Circuit Square, Rox., Private way, from 34 Circuit Street to opposite 47A Circuit Street.

Circuit Street, Rox., Public way, from 39 Walnut Avenue to opposite 2591 Washington Street.

City Square, Chsn., bounded by Chelsea Street, Harvard Street, Main Street, New Rutherford Avenue and Park Street.

City Hall Avenue, B.P., Public way, from Court Square (at the rear of 45 School Street at Pie Alley) to 31 School Street.

*City Point Court, S.B., Private way, from near 881 East First Street to southerly.

 *City View Road, Bri., Private way, from opposite 269 Summit Avenue to approximately 298 feet southwesterly.

Clancy Road, Dor., Public way, from 14 Pleasant Hill Avenue to 935 Washington Street

Clapp Street, Dor., Public way, from 221 Boston Street to 1200 Massachusetts Avenue.

Odd 7
8
2
3
02125
Even 7
9
2
3
02125

Clare Avenue, H.P., W.R., Public way, from opposite 969 Canterbury Street at Navarre Street to opposite 21 Collins Street.

Claremont Park, B.P., Public way, from Claremont Street to 535 Columbus Avenue.

Claremont Street, B.P., Private way, from Private Alley No. 536 to 29 Wellington Street.

Note; this street, is under the care, control and custody of the M.B.TA..

Clarence Street, Rox., Public way, from 436 Dudley Street to 113 George Street.

```
8
5
7
3
02119
```

*Clarendon Park, W.R., Private way, from 178 Metropolitan Avenue to 77 Whitford Street.

Clarendon Square, B.P., at the junction of Clarendon Street and Columbus Avenue.

Clarendon Street, B.P., Public way, from James J. Storrow Memorial Drive to 557 Tremont Street.

Note; the portion of Clarendon Street, from 180 Beacon Street to James J. Storrow Memorial Drive, is under the care, control and custody of the D.C.R.

1 - 79	5
	2
	1 02116
2 - 80	4
2 - 60	1
	2
	1
	02116
125 - 209, 130 - 208	4
	2
	2
	1
	02116
211 - 285	5
	6
	8
	02116
212 - 280	
212 - 280	5 7
	8
	1
	02116
	02110

Claridge Terrace, Dor., Public way, from 17 Wentworth Street to approximately 199 northwesterly.

Clark Street, B.P., Public way, from near 300 Commercial Street to 391 Hanover Street.

Clarken Court, Chsn., Public way, from 314A Bunker Hill Street to approximately 155 feet southwesterly.

Clarkson Street, Dor., Public way, from 80 Barry Street to opposite 27 Hendry Street.

1 - 21, 2 - 20	15
	4
	3
	3
	02125
25 - 85, 28 - 88	15
	3
	3
	3
	02125
87 - 195, 90 - 116	15
	2
	4
	3
	02125

Clarkwood Street, Dor., Public way, from 1268 Blue Hill Avenue to 495 Norfolk Street.

Claron Street, W.R., Public way, from 531 Beech Street to opposite 32 Hautevale Street.

Claxton Street, W.R., Public way, from Brookway Road between Aldwin Road and Elven Road to 3936 Washington Street.

```
Odd 19
11
5
2
02131
Even 19
6
2
02131
```

```
*Clay Street, H.P., Private way, from 56
 Harvard Avenue to 1188 Hyde Park Avenue.
 18
 13
 5
 8
 02136
Claybourne Street, Dor., Public way, from 11
 Bowdoin Street to Park Street between
 Greenbrier Street and Washington Street.
      1 - 105, 34 - 60
                                          1
                                          4
                                          3
                                     02124
     2 - 22
                                         15
                                          5
                                          4
                                          3
                                     02124
      74 - 110
                                         17
                                          3
                                          4
                                          3
                                     02124
Claymont Terrace, Dor., Public way, from
 145 Neponset Avenue to 21 Queen Street.
 16
 5
 3
 7
 02122
Claymoss Road, Bri., Public way, from 1619
 Commonwealth Avenue to opposite 23
 Monastery Road.
     1 - 27
                                         21
                                         10
                                          9
                                          4
                                     02135
     2 - 86, 31 - 91
                                         21
                                         11
                                          9
                                          4
                                     02135
Clayton Place, Dor., Private way, from 54
 Clayton Street to southeasterly.
                                         15
     1 - 3
                                          6
                                          3
                                          3
                                     02122
     2
                                         15
                                          8
                                          3
                                          3
                                     02122
Clayton Street, Dor., Public way, from 67
```

Greenwich Street to 51 Park Street.

1 - 39, 2 - 48

```
Wd
                                           3
                                           3
                                      02122
     41 - 89, 50 - 90
                                         15
                                           8
                                           3
                                          3
                                      02122
     91 - 131, 92 - 132
                                          16
                                          2
                                          3
                                           3
                                      02122
Clearwater Drive, Dor., Public way, from
 opposite 77 Maryknoll Street to 1111 Morton
 Street.
 17
 14
 3
 7
 02126
Clearway Street, Rox., from Belvidere Street
 to 200 Massachusetts Avenue.
Public way, from 200 Massachusetts Avenue to
 Dalton Street.
*Private way, from Dalton Street to Belvidere
 Street.
 4
 6
 8
 10
 02115
Cleary Square, H.P., at the junction of Hyde
 Park Avenue and River Street.
 18
 12/18
 5
 8
 02136
*Cleaves Street, W.R., Private way, from
 2037 Columbus Avenue to 4 School Street
 Place.
 11
 5
 10
 02119
Clematis Street, Dor., Public way, from 291
 Centre Street to opposite 29 Whitten Street.
 16
 4
 3
 02122
Clement Avenue, W.R., from 152 Park Street
 to 641 West Roxbury Parkway.
Public way, from 152 Park Street to 73
```

Anawan Avenue.

```
*Private way, from 74 Anawan Avenue to 641
 West Roxbury Parkway.
 20
 11
 6
 6
 02132
Clementine Park, Dor., Public way, from near
 168 Centre Stree to opposite 3 Dayton Street.
 17
 6
 4
 02124
Clermont Street, Dor., Public way, from 51
 Bailey Street to opposite 38 Fuller Street.
 11
 4
 7
 02124
Cleveland Circle, Bri., at the junction of
 Beacon Street, Chestnut Hill Avenue and
 Sutherland Road.
 2.1
 16
 9
 4
 02146
*Cleveland Park, Rox., Private way, from 4
Cleveland Street to southeasterly.
 12
 1
 7
 10
 02119
Cleveland Place, B.P., Public way, from 16
Margaret Street to 17 Snow Hill Street.
 3
 1
 1
 02113
Cleveland Street, H.P., Public way, from 37
 Brainard Street to 1385 River Street.
 18
 12
 5
 8
 02136
Cleveland Street, Rox., Public way, from 28
 Moreland Street to 37 Winthrop Street.
 12
```

```
10
 02119
Clevemont Avenue, Bri., Public way, from 19
 Everett Street to approximately 202 feet
 southeasterly.
 22
 2
 9
 4
 02134
Cliffmont Street, W.R., from between 1002
and 1022 Canterbury Street to 60 Grew
 Avenue.
Public way, from between 1002 and 1022
 Canterbury Street to approximately 1,183 feet
```

```
southwesterly,
*Private way, from the end of the public way
 to 60 Grew Avenue.
 18
 9
 5
 8
 02131
Clifford Street, H.P., Public way, from 223
 Neponset Valley Parkway to approximately
 250 feet southwest of 59 Millstone Road.
 18
 20
 5
 8
 02136
Clifford Street, Rox., Public way, from 165
 Blue Hill Avenue to 300 Warren Street.
 12
 4
 7
 10
 02119
Clifton Street, Dor., Rox., Public way, from 51
 Shirley Street to 71 Clifton Street at
 Batchelder Street and from a point
 approximately 350 feet east and south of 71
 Clifton Street at Batchelder Street to opposite
 675 Dudley Street at the Uphams Corner
 M.B.T.A. Railroad Station.
     1 - 15, 21 - 121, 38 - 100
                                           8
                                           5
                                           7
                                           3
                                       02119
     2 - 36, 17 - 19
                                           8
                                           6
                                           3
                                       02119
Cliftondale Street, W.R., Public way, from 35
 Kittredge Street to 24 Rosecliff Street.
```

*Clinton Place, Chsn., Private way, from near 83 Cambridge Street to 40 Perkins Street.

Note; vehicular access from 40 Perkins Street only.

Clinton Street, B.P., Public way, from the John F. Fitzgerald Expressway to opposite 20 North Street.

Odd 3
6
1
1
02109
Even 3
1
1
1
1
02109

Clipper Ship Lane, E.B., Public way, from Monsignor Albert A. Jacobbe Road to opposite 156 Sumner Street.

Clive Street, W.R., Public way, from 47 Boylston Street to opposite 69 Spring Park Avenue.

Clover Street, Dor., Public way, from 756 Gallivan Boulevard to 24 Minot Street.

Cobden Street, Rox., Public way, from 291 Walnut Avenue to opposite 2989 Washington Street.

Cocoanut Grove Lane, B.P., Private way, from opposite 18 Piedmont Street to Shawmut Street.

Wd

Codman Park, Rox., Public way, from 11 Brinton Street to approximately 61 feet southwest of 15 Townsend Street.

Codman Square, Dor., at the junction of Centre Street, Norfolk Street, Talbot Avenue and Washington Street.

Codman Street, Dor., Public way, from 88 Gallivan Boulevard to Nevada Street between and opposite Driscoll Drive and Fendale Avenue.

Codman Hill Avenue, Dor., Public way, from opposite 165 Milton Avenue to 905 Washington Street.

Coffey Street, Dor., Public way, from 283A Neponset Avenue to 14 Newhall Street.

Cohasset Street, W.R., Public way, from 73 Albano Street to 27 Corinth Street.

Colberg Avenue, W.R., Public way, from 234 Belgrade Avenue to between 684 and 700 West Roxbury Parkway.

Colbert Street, W.R., Public way, from 1680 Centre Street to 87 Guernsey Street.

Colborne Path, Bri., Public way, from 68 Colborne Road to 111 Nottinghill Road.

Colborne Road, Bri., Public way, from 52 Blenford Road to 1677 Commonwealth Avenue.

Colburn Street, Rox., Private way, from 872 Huntington Avenue to approximately 125 feet southeasterly and from 40 South Huntington Avenue to approximately 168 feet northeasterly.

Colby Road, W.R., Public way, from 1453 Centre Street to 160 Weld Street.

1 - 21, 22 - 26 20 2 - 20 20

Colchester Street, H.P., Public way, from 237 Neponset Valley Parkway to approximately 240 feet southwest of 67 Millstone Road.

Colebrook Street, S.B., Public way, from 151 H Street to approximately 223 feet westerly.

Coleman Street, Dor., Public way, from 118 Hamilton Street to 12 Hendry Street.

1 - 19, 2 - 20 23 - 99, 24 - 96

Coleridge Street, E.B., from 1 Short Street to approximately 200 feet northeast of 186 Wordsworth Street.

Coleus Park, Dor., Public way, from opposite 119 Intervale Street to 99 Lawrence Avenue.

Colgate Road, W.R., Public way, from 3969 Washington Street to approximately 461 feet northwesterly at the M.B.T.A. Railroad.

Collins Street, H.P., Public way, from 870 Hyde Park Avenue to approximately 330 feet northeast of 115 Bradlee Street.

Colliston Road, Bri., Public way, from 78 Kilsyth Road to 27 Lanark Road.

Colonel Michael J. McDonough Way, S.B.,

Private way, from General Lawrence J. Logan Way between Monsignor Dennis F. O'Callaghan Way and Old Colony Avenue to Old Colony Avenue between General William H. Devine Way and General Lawrence J. Logan Way.

Note: this street, passes through a Housing Development.

Colonial Avenue, Dor., Public way, from New England Avenue between Mallard Avenue and Southern Avenue to 287 Talbot Avenue.

Colorado Street, Dor., from 654 Cummins Highway to 90 Mattapan Street.

Public way, from 90 Mattapan Street to 55 Monterey Avenue and after an interval, from 88 Messinger Street to approximately 480 feet southwesterly.

*Private way, from 56 Monterey Avenue to near 83 Messinger Street and from a point approximately 480 feet southwest of 88 Messinger Street to 654 Cummins Highway.

```
1 - 157, 20 - 158 18 3
7
7
7
02126
161 - 273, 162 - 274 18
21
5
7
02126
```

Columbia Road, Dor., S.B., Public way, from 612 Blue Hill Avenue to Marine Park at Farragut Road and William J. Day Boulevard.

Wd

Note; from Edward Everett Square (the junction of Boston Street, Columbia Road, East Cottage Street and Massachusetts Avenue) to Old Colony Avenue, is under the care, control and custody of the MassDOT.

e, control and custody of the MassDOT.			
1 - 15, 2 - 164	14		
	3		
	4 3		
	02121		
21 - 111	14		
	6		
	4		
	3 02121		
115 - 163	14		
	4		
	4		
	3 02121		
165 - 295, 166 - 310	14		
103 253, 100 510	1		
	4		
	3		
217 400 220 400	02121		
317 - 499, 320 - 490	15 1		
	3		
	3		
	02125		
500 - 588, 505 - 589	13		
	5 7		
	3		
	02125		
592 - 700, 595 - 701	7		
	10		
	7 3		
	02125		
703 - 801, 708 - 800	7		
	9		
	9 2 3		
	02125		
802 - 898			
	8		
	7 8 2 3		
	02125		
809 - 875	13		
007 075	7		
	3		
	3		
900 - 916	02125		
900 - 916	7 8		
	8 2		
	3		
000 1100 000 1007	02127		
928 - 1180, 939 - 1297	7		
	7 2 5		
	5		
	02127		

1188 - 1238 7 6 02	1 116
\mathbf{h}	
2 5	4 2
02127 1240 - 1326 7	2 1
	116
5 02127	1 2
1299 - 1519, 1328 - 1478 7	1 116
2 5	4 3
02127 1482 - 1518 7	2
	116 4
5 02127	4 7
1522 - 1812, 1523 - 1849 7 1 02	1 118
2 5 5	9 2
02127 1824 - 1890, 1851 - 1889 6	7 1
	118 9
5 02127	3 7
Columbia Square, Dor., at the junction of	10 118
Columbia Road, Dudley Street and Stoughton Street. 630 - 734, 631 - 731	9 4
7/13	7 10
733 - 841 736 - 834	118 9
3 02125	4 7
Columbia Street, H.P., Private way, from opposite 980 American Legion Highway to	10 120
104 Navarre Street. 1167 - 1499, 1206 - 1430	11 1
18 8	7 10
5 8 1432 - 1500	120 11
02136	1 7
	10 120
southeasterly. 1501 - 1573, 1502 - 1572	11 1
15	7 10
3 3 1574 - 1850	119 11
02125	2 7
	10 119
Melnea Cass Boulevard and after an interval, from Malcolm X Boulevard at Tremont Street	11 4
to 377 Walnut Avenue. 1 - 187, 2 - 262 5	6 10
$\frac{1}{2}$	119

Prec Dist PWD Zip

Wd

Commercial Wharf East, B.P., Private way, from 104 Atlantic Avenue to southeasterly.

Commercial Wharf West, B.P., Private way, from 79 Atlantic Avenue to 145 Commercial Street.

*Commodore Terrace, H.P., Private way, from 20 Perkins Avenue to approximately 170 feet southwesterly.

Commodore Winslow Square, Rox., at the junction of Dudley Street and Warren Street.

9/12 1/5 1 10 02119

Common Street, Chsn., Public way, from 14 Adams Street to 37 Winthrop Street.

1 02129

2

02135 Comet Place, B.P., Public way, from 137 Northampton Street to opposite 537 Shawmut

Avenue.

3 2

1

9 9

4

Commercial Court, B.P., Private way, from 488 Commercial Street to southwesterly.

Commercial Street, B.P., Public way, from near 164 Prince Street to Cross Street and after an interval, from Clinton Street to 160 State Street.

Note: the portion of Commercial Street, from Clinton Street to 160 State Street, is under the care, control and custody of the B.P.D.A.

Commonwealth Avenue, B.P., Bri., Rox., Public way, from between 11 and 15 Arlington Street to the Boston and Newton Boundary Line.

Note; the portion of Commonwealth Avenue, from Charlesgate East to Charlesgate West, is under the care, control and custody of the D.C.R.

Note; the bridge crossing over the Muddy River, is under the care, control and custody of the MassDOT.

Note; the portion of Commonwealth Avenue, from Essex Street to approximately 403 feet northwesterly, is under the care, control and custody of the MassDOT.

Note; the portion of Commonwealth Avenue, from between 11 and 15 Arlington Street to Kenmore Street, is part of, the Boston Park Road System.

iu System.	
1 - 89, 2 - 90	5
	6
	8
	1
	02116
91 - 193, 92 - 192	5
,	
	7 8
	1
	02116
194 - 280, 195 - 277	5
•	8
	8
	1
	02116
281 - 387, 282 - 366	5
	9
	8
	1
	02116
370 - 390, 425 - 661	5
	10
	8
	1/4
	02215
389 - 419	5
	9
	8
	1
202 506	02115
392 - 596	5
	10
	8

612 - 728, 671 - 1005	1/4 02159 21 2 8
732 - 1054, Town of Brookline.	4 02215 21 2 8
1007 - 1123	4 02215 21 3 9
1056 - 1122	4 02215 21 3 9
1124 - 1222	4 02215 21 3 9
1125 - 1197	4 02134 21 3 9
1201 - 1269, 1226 - 1322	4 02215 21 5 9
1277 - 1400	4 02134 21 7 9
1330 - 1386	4 02134 21 8 9
1396 - 1400	4 02134 21 9 9
1401 - 1427	4 02134 21 7 9
1402 - 1504	4 02135 21 9
1429 - 1597	4 02135 21 9
	4 02135

Street	WdPrec Dist PWD Zi	p Street	Wd	Prec Dist PWD Zip
1516 - 1576, 1607 - 1619	21 10		4 02146	
	9 4 02135		Como Road, H.P., Public way, from 11 I Avenue to 137 Readville Street.	Ernest
1578 - 1700	21 12		18 20	
	9 4 02135		5 8	
1625 - 1725	21 11		02136 *Concord Avenue, Chsn., Private way,	- Curana
	9 4 02135		Jefferson Avenue at the rear of 9 Tr Street to southeast of 3 Lexington Street.	enton
1706 - 1782, 1729 - 1799	21 13		2 4	
	9 4 02135		1 1	
1784 - 1860, 1807 - 1857	21 15		02129 Concord Place, B.P., Private way, f	rom 4
	9 4 02135		Concord Square to 109 Worcester Street. Note; there is a branch to Concord Place the rear of 4 Concord Square to Private	e, from
1863 - 1965, 1866 - 2200	21 16		No. 517 (at the rear of 42 Concord Square	
	9 4 02135		7 02118 Concord Square, B.P., Public way, fron	1 510
1995 - 2025	22 9		Columbus Avenue to 719 Tremont Street	
	9 4 02135		4 4 7	
2029 - 2299	22 8 9		1 02118	
	4 02135		Concord Street, Chsn., Public way, from Bunker Hill Street to 29 Monument Squa	
Commonwealth Court, Bri., Public v 1488 Commonwealth Aven	ue to		2 4	
approximately 128 feet southeasterly 21			1 1 22120	
9 9			O2129 Condor Street, E.B., Public way, from	
4 02135			Border Street to near and opposite 317 Eagle Street at Lexington Square. 1 - 187, 2 - 172	Last 1
Commonwealth Road, H.P., Priv from near 980 American Legion Hi 121 Ruskin Road.				8 1 9
18			174 - 334, 193 - 331	02128 1
8 5 8 02136				9 1 9
Commonwealth Terrace, Bri., Pul from opposite 208 Allston Street			Congress Street, B.P., S.B., Public way,	
Commonwealth Avenue.	W 17/7		295 Northern Avenue to 50 Sudbury Stre Note ; the portion of Congress Street, Boston Wharf Road to Northern Aven	from
21 9 9			under the care, control and custody o M.P.A.	f the
•			1	3 6

3

northwesterly.

Conrad Street, Dor., Public way, from 33

Sumner Street to approximately 226 feet

Prec Dist PWD Zip

3 2

Constitution Wharf, B.P., Private way, from

409 Commercial Street to northeasterly.

```
Street
                                         WdPrec Dist PWD Zip Street
 02109
Convent Path, E.B., Public way, from 51
 Breed Street to 136 Gladstone Street.
 13
 1
 9
 02128
Converse Street, Bri., Public way, from 195
 Parsons Street to approximately 312 feet
 northeasterly.
 22
 11
 02135
Conway Street, W.R., Public way, from 23
 Fairview Street to 805 South Street.
 20
 4
 5
 6
 02131
Cook Street, Chsn., Public way, from 259
 Bunker Hill Street to 330 Medford Street.
 2
 5
*Cook Street Court, Chsn., Private way, from
 20 Cook Street to northwest of Sheafe Street.
 5
 1
 02129
Cookson Terrace, Dor., from 98 Babson Street
 to 10 Dania Street.
Public way, from 98 Babson Street to 27
 Merola Park.
*Private way, from 26 Merola Park to 10
 Dania Street.
 18
 4
 4
 7
 02126
```

*Coolidge Avenue, B.P., Private way, from

120 Cambridge Street to southeasterly and

from 34 Temple Street to northeasterly.

6

```
1
 02114
Coolidge Place, S.B., Private way, from 112
 Bolton Street to 217 West Second Street.
 1
 2
 02127
Coolidge Road, Bri., Public way, from 41
 Mansfield Street to 283 North Harvard Street.
     1 - 73, 2 - 54
                                           1
                                           9
                                           4
                                      02134
     62 - 70
                                           9
                                           4
                                      02134
Cooper Street, B.P., Public way, from 45
 North Washington Street to 110 Salem Street.
 3
 4
 1
 02113
Copeland Park, Rox., Public way, from 59
 Copeland Street to approximately 126 feet
 southeasterly.
 12
 4
 7
 10
 02119
*Copeland Place, Rox., Private way, from 69
 Copeland Street to southeasterly.
 12
 4
 10
 02119
Copeland Street, Rox., Public way, from 75
 Moreland Street to 260 Warren Street at
 Waverly Street.
     Odd
                                          12
                                          4
                                          7
                                         10
                                      02119
     Even
                                          12
                                          1
                                          7
                                         10
                                      02119
```

Copenger Street, Rox., Public way, from 27

Parker Hill Avenue to approximately 195 feet

WdPrec Dist PWD Zip Street Street southwesterly. 10 8 8 10 02120 Copley Square, B.P., at the junction of Street, Dartmouth Street, Boylston Huntington Avenue, St. James Avenue and Trinity Place. 2 2 1 02116 Copley Street, Rox., W.R., Public way, from opposite 158 School Street to approximately 138 feet northeast of Atherton Street. 11 4 6 02119 Coppens Square, Dor. Note; see Reverend Francis X. Coppens Square. *Coppersmith Way, E.B., Private way, from 71 Border Street to 62 Liverpool Street. 4 1 9 02128 Copp's Hill Terrace, B.P., Public way, from 93 Charter Street to 536 Commercial Street. 3 2 1 02113 *Copp's Hill Terraces, B.P., Private way, bounded by Charter Street, Commercial Street, Copp's Hill Terrace and Jackson Avenue. 2

1

1

5

02113

Street to northwesterly.

Coral Place, Chsn., Private way, from 92 Pearl

02129 Corbet Street, Dor., Public way, from 926 Morton Street to 308 Norfolk Street. 10 4 02124 Corcilius Way, W.R. Note; see Teddy Corcilius Way. Corcoran Drive, H.P., Public way, from 29 New Bedford Street to approximately 235 feet southwesterly. 18 16 5 8 02136 Cordis Street, Chsn., Public way, from 34 High Street to 91 Warren Street. 2 3 1 1 02129 Cordis Street Avenue, Chsn., Public way, from 19 Cordis Street to 42 Pleasant Street. 2 3 1 1 Corey Road, Bri., Public way, from near 239 Kelton Street to the Boston and Brookline Boundary Line. 63 - 155, 64 - 158 21 12 9 4 02146 157 - 211, 160 - 212 21 10 9 4 02146 215 - 293, 216 - 294 21 8 9 4 02146 Corey Street, Chsn., Public way, from Medford Street between Decatur Street and Tufts Street to Moulton Street near and opposite 34 Vine Street. 2 2 1

*Cornauba Street, W.R., Private way, from

22 Brown Avenue to 23 Cornauba Street.

```
02129
Corey Street, W.R., Public way, from opposite
 117 Park Street to the Boston and Newton
 Boundary Line.
     1 - 201, 18 - 152
                                         18
                                         6
                                          6
                                     02132
     2 - 16
                                         20
                                         12
                                          6
                                          6
                                     02132
      154 - 240
                                        20
                                         12
                                          6
                                          6
                                     02132
     209 - 425
                                        20
                                         20
                                          6
                                          6
                                     02132
     244 - 424
                                        20
                                         17
                                          6
                                          6
                                     02132
Corey Terrace, W.R., Public way, from 136
 Corey Street to approximately 290 feet
 southwesterly.
 20
 18
 6
 6
 02132
Corinne Road, Bri., Public way, from 48
 Falkland Street to 9 Ranelegh Road.
 22
 11
 9
 4
 02135
Corinth Street, W.R., Public way, from 22
 Belgrade Avenue to 4249 Washington Street.
 20
 2
 5
 6
 02131
Corman Road, Dor., Public way, from 722
 Cummins Highway to 32 Hallowell Street.
 18
 21
```

```
10
 5
 6
 02131
Cornauba Street Extension, W.R., Public
 way, from 9 Cornauba Street to 278 Poplar
 Street.
 19
 10
 5
 6
 02131
Cornelia Street, Rox., Public way, from
 opposite 47 McGreevey Way to 43 Smith
 Street.
 10
 1
 8
 10
 02120
Cornell Street, W.R., Public way, from 84
 Colberg Avenue to 475 Poplar Street.
     1 - 221, 2 - 220
                                         18
                                         10
                                          5
                                          6
                                      02131
     222 - 358, 229 - 319
                                         20
                                          9
                                          5
                                          6
                                     02131
     321 - 389, 360 - 400
                                         20
                                          8
                                          5
                                          6
                                      02131
     395 - 401
                                         20
                                          2
                                          5
                                          6
                                      02131
Cornhill, B.P., Public way, from Franklin
 Avenue
                approximately
                                144
           to
 southeasterly.
 3
 6
 02108
Cornwall Street, W.R., Public way, from 364
 Amory Street to 3251 Washington Street.
 11
 6
 6
```

*Cottage Place, H.P., Private way, from 12

Winslow Street to southwesterly.

Street WdPrec Dist PWD Zip Street Corona Street, Dor., Public way, from 51 Bowdoin Street to opposite 378 Geneva Avenue. Coronado Road, H.P., Public way, from 24 Belnel Road to 9 Osceola Street. Cortes Street, B.P., Public way, from 145 Arlington Street to 119 Berkeley Street. Corwin Street, Dor., Public way, from 17 Arcadia Street to near 261 Westville Street. Odd Even *Costello Circle, S.B., Private way, from Crowley-Rogers Way to Crowley-Rogers Way. Costello Place, Dor. Note; see Reverend Robert M. Costello Place. *Cottage Court, Rox., Private way, from 17 Gayland Street to 30 Julian Street.

*Cottage Road, W.R., Private way, from 2444 Centre Street to 48 Spring Road. Cottage Street, E.B., Public way, from 118 Marginal Street to near 191 Porter Street. 1 - 81 2 - 86 85 - 183, 88 - 194 *Cottage Street, S.B., Private way, from 190 Old Colony Avenue to 169 West Ninth Street. Cotting Street, B.P., Public way, from Lomasney Way to approximately 225 feet northeasterly. Cotton Street, W.R., Public way, from 46 Fairview Street to 109 Walter Street. *Cottrell Street, Dor., Private way, from 84 Mt. Vernon Street to the State Highway location.

```
3
02125
```

Cotuit Street, W.R., Public way, from 416 Baker Street to Barnes Street between Berwick Street and Durant Street.

Coughlin Bypass Road, E.B.

Note; see Martin A. Coughlin Bypass Road.

Countryside Drive, Dor., Public way, from opposite 1082 Morton Street to approximately 435 feet southwesterly.

Court Square, B.P., Public way, from opposite 17 Court Street around the Old City Hall Annex Building to 40 Court Street.

Court Street, B.P., Public way, from 2 Tremont Street to 201 Washington Street.

Courthouse Way, S.B., Public way, from Liberty Drive to 12 Northern Avenue.

Courtland Road, Dor., Public way, from 544 Harvard Street to 619 Morton Street.

1 - 35 14
11
4
7
02126
2 - 30 14
4
7
02126

Courtney Road, W.R., from 90 Parklawn Road to southwest of 176 Russett Road.

Public way, from 90 Parklawn Road to 176 Russett Road at the Boston and Brookline Boundary Line.

*Private way, from 176 Russett Road to southwesterly.

Coventry Street, Rox., Public way, from 752 Columbus Avenue to 1031 Tremont Street.

Covington Street, S.B., Public way, from 1326 Columbia Road to 53 Thomas Park.



Cowan Avenue, W.R., Private way, from Amoret Road to High View Avenue.

Cowing Street, W.R., from 156 La Grange Street to 4797 Washington Street.

Public way, from 4797 Washington Street to 1 Franclaire Drive.

*Private way, from 1 Franclaire Drive to 156 La Grange Street.

Cowper Street, E.B., Public way, from near 116 Moore Street to approximately 200 feet northeast of 178 Wordsworth Street.

```
93 - 135, 94 - 136

11

1

9

02128

137 - 185, 138 - 186

1

12

1

9

02128
```

```
WdPrec Dist PWD Zip
                  Street
                                                                  Street
*Crab Alley, B.P., Private way, from 22
 Batterymarch Street at 4 Liberty Square to 53
 Broad Street.
 3
 6
 1
 1
 02109
*Craft Place, W.R., Private way, from 47
 Wenham Street to southeasterly.
 19
 7
 6
 10
 02130
*Craftsman Street, Bri., Private way, from
 229 Brighton Avenue to 460 Cambridge
 Street.
21
 4
 9
 4
 02134
*Craftson Way, Rox., Private way, from 70
Jamaicaway to 75 South Huntington Avenue.
 10
 8
 8
 10
02130
Cragmere Terrace, Dor., Public way, from 89
 Gladeside Avenue to 40 Ridgeview Avenue.
 18
4
 4
 02126
Crandall Street, W.R., Public way, from
 opposite 15 Augustus Avenue to opposite 29
Hillview Avenue.
 18
 9
 5
 6
 02131
Crane Street, H.P., Public way, from opposite
 86 Bradlee Street to approximately 280 feet
northeasterly.
 18
```

Cranmore Road, H.P., Public way, from 127

Needham Road to 1080 Truman Parkway.

```
18
 17
 5
 8
 02136
Cranston Street, W.R., Public way, from 5
 Sheridan Street to 53 Sheridan Street.
 19
 1
 6
 6
 02130
Crawford Street, Rox., Public way, from
 opposite 273 Walnut Avenue at Holworthy
 Street to 621 Warren Street.
     1 - 39, 2 - 38
                                          12
                                          2
                                           7
                                          10
                                      02121
     40 - 88, 41 - 77
                                         12
                                          9
                                          7
                                         10
                                      02120
     81 - 165, 90 - 166
                                         12
                                          8
                                          7
                                          10
                                      02121
Creek Square, B.P., Public way, from 54
 Blackstone Street to 10 Marshall Street.
 3
 6
 1
 02108
Crehore Road, W.R., Public way, from
 opposite 106 Leland Road to 260 West
 Roxbury Parkway.
 20
 6
 6
 6
 02167
Creighton Street, Rox., Public way, from 367
 Centre Street to 66 Day Street.
                                          10
     1 - 39, 2 - 20
                                           9
                                           6
                                           2
                                      02130
     24 - 60
                                          10
                                           8
                                           8
                                           2
                                      02130
     41 - 61
                                         10
                                          6
                                           6
```

Crescent Avenue, Dor., Public way, from 938 Dorchester Avenue to 202 Sydney Street.

Crescent Court, B.P., Private way, from 274 Friend Street to southwesterly.

6 1

*Crescent Street, Chsn., Private way, from near 56 Roland Street to the Boston and Somerville Boundary Line (at the rear of 135 Cambridge Street).

7 1 02129

1 02114

Crest Street, W.R., Public way, from 20 Kirk Street to approximately 208 feet southwest of 26 Whittemore Street.

Cresthill Road, Bri., Public way, from 190 Parsons Street to opposite 205 Parsons Street.

Creston Park, Rox., Public way, from opposite 11 Creston Street to approximately

144 feet northeasterly.

Creston Street, Dor., Rox., Public way, from 342 Blue Hill Avenue to 5 Normandy Street.

1 4 02121 *Crestview Road, W.R., Private way, from 60 Augustus Avenue to approximately 245 feet southeasterly.

Crestway Road, E.B., Public way, from 113 Faywood Avenue to 150 Waldemar Avenue.

Crestwood Park, Rox., Public way, from opposite 135 Townsend Street to opposite 171 Townsend Street.

Cricket Lane, W.R., Public way, from 2 Ledgewood Road to 3 Ledgewood Road.

Crispus Attucks Place, Rox., Public way, from opposite 2613 Washington Street near Juniper Terrace to opposite 2665 Washington.

Crockers Lane, W.R., Public way, from 9 Shaw Street to opposite 191 St. Theresa Avenue.

Crockett Avenue, Dor., Public way, from 565 Gallivan Boulevard to 51 Hill Top Street.

Croftland Avenue, Dor., Public way, from 48 Alicia Road to 892 Washington Street.

```
17
4
3
7
02124
```

Cromwell Road, H.P., from 463 Huntington Avenue to 17 Park Street.

Public way, from 463 Huntington Avenue to approximately 260 feet northwesterly.

Private way, from the end of the public way to 674 Metropolitan Avenue and after an interval, from 22 Laval Street to 17 Park Street.

```
1 - 35, 2 - 34 18
14
5
8
02136
36 - 68, 37 - 69 18
15
5
8
02136
```

*Crosby Square, W.R., Private way, from 64 Everett Street to the M.B.T.A. Railroad.

*Cross Road, W.R., Private way, from between 12 and 28 Bungalow Road to 65 Overland Road.

Cross Street, B.P., Public way, from 117 Atlantic Avenue to 45 North Washington Street at Cooper Street.

Cross Street, Chsn., Public way, from 20 Bartlett Street to 41 High Street.

2 3 1

02129

Cross Street, H.P., Public way, from 128 Readville Street to approximately 150 feet southeasterly.

Crossland Place, Bri., Private way, from 36 Winship Street to southeasterly.

Crossman Street, Dor., Public way, from 72 Babson Street to 243 West Selden Street.

Crosstown Avenue, Dedham, W.R., from opposite 2598 Centre Street to 216 Stimson Street.

Public way, from 216 Stimson Street to the Boston and Dedham Boundary Line then after an interval, from 141 Salman Street to Vogel Street.

*Private way, from the Boston and Dedham Boundary Line to 141 Salman Street and then after an interval, from Vogel Street to opposite 2598 Centre Street.

Crowell Street, Dor., Public way, from 97 Evans Street to 278 Norfolk Street.

*Crowley-Rogers Way, S.B., Private way, from B Street between Gold Street and Silver Street opposite West Fourth Street to opposite 221 D Street.

1 - 38 6 1 2 5 02127 40 - 70 6 2

Crown Path, Dor., Public way, from 75 Claybourne Street to 420 Washington Street.

Crown Street, H.P., Public way, from 45 Birchcroft Road to Trelawney Street between and opposite Laurel Avenue and Orchard Street.

*Crown Point Drive, H.P., Private way, from Margaretta Drive to Margaretta Drive.

*Croydon Street, Dor., Private way, from 255
Itasca Street to near 110 Livermore Street.

Crystal Place, Chsn., Private way, from 20 Mead Street to northwesterly.

2 6

Cufflin Street, Bri., Public way, from 135 Nonantum Street to 134 Tremont Street.

Culbert Street, Dor., Public way, from near 11 Woodhaven Street to approximately 369 feet northwesterly.

Cumberland Street, B.P., Public way, from 192 Huntington Avenue to approximately 266 feet southeast of 136 St. Botolph Street at the M.B.T.A. Railroad.

Cummings Road, Bri., Public way, from 1670 Commonwealth Avenue to 64 Corey Road.

*Cummings Street, Rox., Private way, from 160 Southampton Street to opposite 70 South Bay Avenue.

Cummins Highway, Dor., W.R., Public way, from opposite 530 River Street at Mattapan Square to 4228 Washington Street.

Cumston Place, B.P., Public way, from 7 Cumston Street to 460 Shawmut Avenue.

Cumston Street, B.P., Public way, from near 22 Rutland Street to opposite 78 West Concord Street.

Cunard Street, Rox., Public way, from 776 Columbus Avenue to 1053 Tremont Street.

Cunard Way, E.B., Public way, from opposite 27 Havre Street to London Street between Maverick Street and Sumner Street.

Cunningham Street, Dor., Public way, from 55 Hartford Street to 180 Howard Avenue.

1 - 21, 2 - 40 13 23 - 39 13

Curlew Street, W.R., Public way, from 116 Maplewood Street to approximately 350 feet southwesterly.

*Curley Street, W.R., Private way, from 596 American Legion Highway to 89 Paine Street.

*Currier Street, Dor., Private way, from 65 Itasca Street to Kennebec Street at the New Cavalry Cemetery.

Curtis Street, E.B., Public way, from 516 Bennington Street to 9 Chaucer Street and after an interval, from the northwesterly side of the William F. McClellan Highway to near 570 Chelsea Street.

Cushing Avenue, Dor., Public way, from opposite 572 Columbia Road to 45 Sawyer Avenue.

Cushman Road, Bri., from 38 Glencoe Street to southeast of 81 Dustin Street.

Public way, from 38 Glencoe Street to 82 Dustin Street.

*Private way, from 81 Dustin Street to southeasterly.

1 - 51, 2 - 68 22
6
9
4
02135
Southeast of Dustin Street. 21
6
9
4
02135

Custer Street, W.R., Public way, from 186 Arborway to 61 South Street.

1 - 53 19

Cygnet Street, Bri., Public way, from 50 Antwerp Street to 49 Litchfield Street.

Prec Dist PWD Zip

D Street, S.B., Public way, from 436 Dorchester Avenue to Northern Avenue and Seaport Boulevard.

Note; the portion of D Street, from Congress Street to Summer Street, is under the care, control and custody of the M.P.A.

rol and custody of the M.P.A.	
1 - 113, 2 - 94	7
	5
	5 2 5
	5
	02127
100 - 254, 119 - 197	6
,	2
	2
	5
	02127
199 - 309	6
	3
	2
	5
	02127
256 - 350, 317 - 349	6
230 330, 317 319	1
	2
	5
	02127
351 - 463, 352 - 464	6
331 - 403, 332 - 404	1
	2
	5
	02210
	02210

Dabney Street, Rox., Public way, from Fountain Street to 36 Regent Street.

Dacia Street, Rox., Public way, from 25 Brookford Street to 118 Quincy Street.

*Dacy Street, H.P., Private way, from 1441 Hyde Park Avenue to the M.B.T.A. Railroad.

*Dade Street, Rox., Private way, from 2131 Washington Street to 40 Williams Street.

*Dailey Way, Dor., Private way, from 872 Washington Street to approximately 148 feet northeasterly.

Dakota Street, Dor., Public way, from 427 Geneva Avenue to 378 Washington Street

eneva Avenue to 3/8 Washington Street.	
1 - 25, 2 - 18	,
1	
4	
3	
02124	
20 - 150	
5	
4	
3	
02124	
39 - 149 17	•
2	
4	
3	
02124	

*Dakota Terrace, Dor., Private way, from 101 Dakota Street to southeasterly.

Dale Street, H.P., W.R., Public way, from 427 Metropolitan Avenue to opposite 479 Poplar Street.

Odd 18
22
5
8
02131
Even 18
9
5
8
02131

Dale Street, Rox., Public way, from 301 Warren Street to opposite 2693 Washington Street.

1 - 9 2 - 48 17 - 101, 50 - 74

17 - 53, 20 - 52

Prec Dist PWD Zip

Street to D Street.

*Danby Street, S.B., Private way, from Butler

```
1
2
5
02210
```

Dane Street, W.R., Public way, from 32 Eliot Street to 35 Orchard Street.

Danforth Street, Rox., W.R., Public way, from 76 Boylston Street to 99 Wyman Street.

Dania Street, Dor., Public way, from 55 Cookson Terrace to 55 Faunce Road.

2 - 14 18 4 4 4 7 02126 15 - 51, 16 - 36 18 7 02126

Dania Terrace, Dor., Public way, from 39 Dania Street to approximately 110 feet northwesterly.

Daniel Court, H.P., Public way, from opposite 15 Dietz Road to approximately 180 feet southeasterly.

Daniel Webster Square, B.P., at the junction of High Street and Summer Street.

Danny Road, H.P., from 127 Readville Street to 50 Sanford Street.

Public way, from 7 Reynold Road to opposite 36 Vallaro Road.

*Private way, from 127 Readville Street to opposite 7 Reynold Road and after an interval, from 36 Vallaro Road to 50 Sanford Street.

Danube Street, Dor., Public way, from opposite 38 Brookford Street to 38 Dewey Street.

Danville Street, W.R., Public way, from 140 Bellevue Street to 53 Wren Street.

Darling Street, Rox., from opposite 41 Calumet Street at Pequot Street to opposite 125 Parker Hill Avenue.

Public way, from opposite 41 Calumet Street at Pequot Street to 141 Hillside Street.

*Private way, from 144 Hillside Street to opposite 125 Parker Hill Avenue.

Darlington Street, Dor., Public way, from opposite 100 Norfolk Street to opposite 91 Southern Avenue.

Dartmouth Place, B.P., Public way, from 65 Dartmouth Street to approximately 473 feet northeasterly.

```
2
1
02116
```

Dartmouth Street, B.P., Public way, from James J. Storrow Memorial Drive at Back Street to 607 Tremont Street.

Note; the portion of Dartmouth Street, from 234 Beacon Street to James J. Storrow Memorial Drive at Back Street, is under the care, control and custody of the D.C.R.

```
1 - 97, 2 - 90

4

2

1

02116

96 - 240, 103 - 249

4

2

2

1

02116

260 - 330, 261 - 321

5

7

8

1

02116
```

Davenport Street, Rox., Public way, from 702 Columbus Avenue to 971 Tremont Street.

Davern Avenue, Dor., Public way, from 530 Columbia Road to 28 Virginia Street.

David Road, W.R., Public way, from Mossbank Footway at the rear of 55 Louder's Lane to 186 Moss Hill Road.

David G. Mugar Way, B.P., from near 96 Beacon Street to 165 Mt. Vernon Street.

Note; this is a park road, under the care, control and custody of the D.C.R.

Note; David G. Mugar Way is a portion of Embankment Road.

David Ortiz Drive, B.P., Public way, from 65 Brookline Avenue to Maitland Street and

Overland Street.

Davidson Avenue, Dor., Public way, from 57 Richfield Street to approximately 160 feet southwesterly.

Davis Court, E.B., Private way, from 207 London Street to southeasterly.

Davis Street, Dor.

Note; see Hallet-Davis Street.

Davison Street, H.P., Public way, from 32 Arlington Street to 54 Fairmount Avenue.

Davitt Street, Dor., Public way, from 339 Savin Hill Avenue to approximately 247 feet northeasterly.

Dawes Street, Dor., Public way, from 211 East Cottage Street to 31 Willis Street.

*Dawes Terrace, Dor., Private way, from 7 Dawes Street to approximately 120 feet northwesterly.

```
3
02125
```

Dawson Street, Dor., Public way, from 48 Mallet Street to 92 Monsignor Patrick J. Lydon Way.

Day Boulevard, Dor., S.B.

Note; see William J. Day Boulevard.

Day Square, E.B., at the junction of Bennington Street, Chelsea Street and Prescott Street.

Day Street, Rox., Public way, from 397 Centre Street to 148 Minden Street.

cet to 1 to minach street.	
34 - 66	10
	6
	6
	10
	02130
49 - 89, 68 - 96	10
	8
	8
	10
	02130
97 - 137, 98 - 138	10
	9
	6
	10
	02130

Dayton Street, Dor., Public way, from 23 Nixon Street to approximately 222 feet southwesterly at the M.B.T.A. Railroad at Clementine Park.

Deacon Street, B.P., Public way, from 76 West Concord Street to 15 Worcester Street.

Deaconess Road, Rox., Public way, from opposite 454 Brookline Avenue to Pilgrim Road between Francis Street and Joslin Place.

Deady's Lane, S.B., Private way, from 397 K Street to westerly.

Dean Street, Dor., Public way, from 47 Howard Avenue to 28 Judson Street.

1 - 17	13
	2
	7
	3
	02125
2 - 40, 21 - 41	13
	1
	7
	3
	02125

*Dean Way, S.B., Private way, from 924 East Fourth Street to northerly.

Dearborn Square, Rox., at the junction of Albany Street, Dearborn Street and Mall Street.

Dearborn Street, Rox., Public way, from 256 Dudley Street to between 99 and 125 Eustis Street.

Odd 8
4
7
10
02119
Even 8
3
7
10
02119

Deblois Street, B.P., Public way, from Deacon Street to 480 Shawmut Avenue.

Decatur Street, E.B., Public way, from between 75 and 139 Border Street to opposite 79 Meridian Street near 90 Havre Street.

Deckard Street, Rox., Public way, from 112 Humboldt Avenue to 471 Warren Street.

Dedham Parkway, H.P., from the junction of Enneking Parkway and Turtle Pond Parkway to the Boston and Dedham Boundary Line.

Note: this is a park road, under the care, control and custody of the D.C.R.

Dedham Street, H.P., Public way, from 250 Reservation Road to approximately 1,320 feet southwesterly.

Deer Island, Boston Harbor.

Deer Street, Dor., Public way, from opposite 14 Roach Street to 17 Savin Hill Avenue.

Deerfield Street, B.P., Public way, from 541 Commonwealth Avenue to James J. Storrow Memorial Drive at Back Street.

Deering Road, Dor., W.R., Public way, from 1195 Blue Hill Avenue to West Main Street.

Wd

```
1 - 119, 2 - 90
                                       14
                                        4
                                        7
                                   02126
96 - 116
                                       14
                                        8
                                        4
                                        7
                                   02126
```

Deforest Street, H.P., W.R., Public way, from 566 Poplar Street to 295 West Street.

Degautier Way, Rox., Public way, from Eustis Street between Bethune Way and 1010 Harrison Avenue to near and opposite 69 Zeigler Street.

*Delano Court, W.R., Private way, from 5 Delano Park to northwesterly.

Delano Park, W.R., Public way, from 285 Poplar Street to between 74 and 90 Whitford Street.

*Delano Street, Dor., Private way, from 26 Levant Street to approximately 130 feet northwesterly.

*Delany Circle, Bri., Private way, from 12 Mt. Vernon Street to approximately 170 feet

```
southwesterly.
                                                                                    2
                                                                                    8
                                                                                    10
 22
 9
                                                                                    02120
 9
                                                                                   Dellmore Road, W.R., Public way, from 327
 4
                                                                                   Hyde Park Avenue to approximately 211 feet
 02135
                                                                                    northwesterly at the M.B.T.A. Railroad.
*Delaware Place, Bri., Private way, from
                                                                                    19
 between 8 and 22 Arlington Street to
                                                                                    12
 southwesterly.
                                                                                    6
                                                                                    2
 22
                                                                                    02130
 12
 9
                                                                                   Delmont Street, Dor., Public way, from 698
 4
                                                                                    Adams Street to 64 Charlemont Street.
 02135
                                                                                    16
Deldorf Street, W.R., Private way, from 1
                                                                                    9
 Fensmere Road to 130 Westmoor Road.
                                                                                    3
                                                                                    7
 20
                                                                                    02122
 3
 6
                                                                                   *Delnore Place, Dor., Private way, from 55
 6
                                                                                    Fremont Street to approximately 208 feet
 02132
                                                                                    southwesterly.
Delford Street, W.R., Public way, from
 between 37 and 51 Archdale Road to
                                                                                    18
 approximately 275 feet southwesterly.
                                                                                    1
                                                                                    4
 19
 11
                                                                                    02126
 5
                                                                                   *Delore Circle, W.R., Private way, from
 2
 02131
                                                                                    opposite 21 Seymour Street to approximately
                                                                                    152 feet northeasterly.
Delhi Street, Dor., Public way, from near and
 opposite 9 Crossman Street to approximately
                                                                                    19
 405 feet northeast of Wooddale Avenue.
                                                                                    10
                                                                                    5
 18
                                                                                    6
 2
                                                                                    02131
 4
 7
                                                                                   Delos Street, W.R., Private way, from near 59
 02126
                                                                                    Grove Street to southwesterly.
Dell Avenue, H.P., Public way, from 82
                                                                                    20
 Central Avenue to 1128 Hyde Park Avenue.
                                                                                    15
                                                                                    6
                                                                                    6
 13
                                                                                    02132
 5
                                                                                   Denby Road, Bri., Public way, from 433
 02136
                                                                                    Cambridge Street to opposite 40 Rugg Road.
*Dell Terrace, H.P., Private way, from 71
                                                                                    22
                                                                                    2
 Central Avenue to southeasterly.
                                                                                    9
 18
                                                                                    4
 13
                                                                                    02134
 5
 8
                                                                                  Dennis Street, Rox., Public way, from 457
 02136
                                                                                   Dudley Street to 25 Woodville Street.
Delle Avenue, Rox., Public way, from 739
                                                                                        1 - 13, 2 - 56
 Parker Street to approximately 72 feet
 northwest of 17 Carmel Street.
```

Prec Dist PWD Zip

Wd

```
02129
```

Dever Street, Dor., Public way, from 180 Bowdoin Street to approximately 219 feet northwesterly.

Devine Way, S.B.

Note; see General William H. Devine Way.

Devon Street, Dor., Rox., from 578 Warren Street to the M.B.T.A. Railroad.

Public way, from 578 Warren Street to 67 Vaughan Avenue.

Private way, from 67 Vaughan Avenue to the M.B.T.A. Railroad.

```
1 - 21, 2 - 22
                                       12
                                        2
                                        7
                                        3
                                   02121
25 - 177, 26 - 178
                                       14
                                        1
                                        4
                                        3
                                   02121
```

Devonshire Place, B.P., Private way, from opposite 56 Devonshire Street to 228 Washington Street.

Devonshire Street, B.P., Public way, from 31 State Street to 84 Summer Street.

1 - 135	3
	6
	1
	1
	02109
136 - 297	3
	6
	1
	1
	02110

Dewar Street, Dor., Public way, from 1188 Dorchester Avenue to approximately 380 feet southeast of 130 Auckland Street.

Dewey Square, B.P.

Note; see Admiral George Dewey Square.

Dewey Street, Dor., Rox., Public way, from 218 Blue Hill Avenue to 103 Howard Avenue.

*Dewey Terrace, Rox., Private way, from 10 Dewey Street to northeasterly.

Dewitt Drive, Rox., Public way, from opposite 712 Shawmut Avenue to opposite 808 Shawmut Avenue.

> 9 1 - 123, 2 - 126 4 7 10 02120 125 -149, 128 - 150 9 5 7 10 02120

De Wolf Street, Dor., Public way, from 22 Downer Avenue to 200 Hancock Street.

Dexter Row, Chsn., Public way, from 1 Church Court at Thompson Square to Green Street at 169 Main Street at Thompson Square.

2 3 02129

Dexter Street, Chsn., Public way, from 215 Alford Street to the Boston and Everett Boundary Line.

2 1

Dexter Street, S.B., Public way, from 559 Dorchester Avenue to opposite 7 Ellery Street.

Prec Dist PWD Zip

```
02127
Dickens Street, Dor., Public way, from 248
 Adams Street to near 77 Clayton Street.
 15
 8
 3
 3
 02122
Dickinson Road, Bri., Public way, from 492
 Washington Street to approximately 471 feet
 southwesterly.
 22
 10
 9
 4
 02135
Dietz Court, H.P., Public way, from 28 Dietz
 Road to approximately 170 feet southeasterly.
 18
 9
 5
 8
 02136
Dietz Road, H.P., Public way, from 16 Alwin
 Street to 137 Leighton Road opposite
 Eastmont Road.
 18
 19
 5
 8
 02136
Dighton Street, Bri., Public way, from 29
 Chestnut Hill Avenue and Eastburn Footway
 to 396 Washington Street.
      1 - 49, 32 - 50
                                         22
                                          9
                                          9
                                          4
                                     02135
     2 - 30
                                         22
                                          3
                                          9
                                          4
                                     02135
Dimock Street, Rox., Public way, from
 opposite 89 Amory
                        Street to
 Washington Street.
     1 - 65
                                         11
                                          2
                                         10
                                      02119
     2 - 86, 71 - 85
                                         11
                                          4
                                          6
```

```
Dingley Place, B.P., from 19 Fayette Street to
 33 Fayette Street.
Public way, from 33 Fayette Street to
 approximately 90 feet northwesterly.
*Private way, from the end of the public way
 to 19 Fayette Street.
 5
 1
 2
 02116
*District Avenue, Dor., Private way, from Jan
 Karski Way to Lucy Street.
 8
 2
 3
 02125
*Ditmus Court, B.P., Private way, from
 Kendall Street to Lenox Street.
 3
 1
 02118
Ditson Street, Dor., Public way, from 31
 Charles Street to 207 Westville Street.
 15
 8
 3
 3
 02122
Dix Street, Dor., Public way, from 377 Adams
 Street to 1616 Dorchester Avenue.
     Odd
                                          16
                                           5
                                           3
                                           7
                                      02122
     Even
                                          16
                                           4
                                           3
                                           7
                                      02122
Dixfield Street, S.B., Public way, from 36
 Covington Street to opposite 89 Old Harbor
 Street.
 4
 2
 02127
Dixwell Street, W.R., Public way, from 1991
 Columbus Avenue to 69 School Street.
 5
 6
```

```
2
02119
Oock
```

Dock Square, B.P., at the junction of Congress Street, Faneuil Hall Square and Union Street.

Dodge Road, H.P., Public way, from 33 Dietz Road to approximately 323 feet southwest of 51 Joan Road.

Dolphin Way, S.B., Private way, from Fid Kennedy Avenue to South Jetty.

Note; this way, is not for public use.

Don Street, Dor., Public way, from 170 Callender Street to 157 Woodrow Avenue.

Odd 14
10
4
7
02124
Even 14
7
02121
4
7
02124

Donald Road, Dor., Public way, from 985 Blue Hill Avenue to 368 Harvard Street.

Doncaster Street, W.R., Public way, from opposite 25 Dale Street to 289 Metropolitan Avenue.

Donegal Square, B.P., at the junction of 175 Endicott Street and 85 North Margin Street.

 Donna Terrace, H.P., Private way, from 1406 River Street to southeasterly.

Donnybrook Road, Bri., Public way, from 205 Faneuil Street to 53 Hobson Street.

Odd 22
11
9
4
02135
Even 22
10
9
4
02135

*Donovan Road, Bri.

Note; see Lieutenant Pamela Donovan Road.

Donwood Terrace, Dor., Public way, from 111 Gladeside Avenue to 62 Ridgeview Avenue.

Doone Avenue, Dor., from a point approximately 130 feet northwest of 49 Lorna Road to approximately 86 feet southeast of 14 Glenhill Road.

Public way, from 48 Lorna Road to approximately 86 feet southeast of 14 Glenhill Road.

*Private way, from 49 Lorna Road to approximately 130 feet northwesterly.

Dorchester Avenue, B.P., Dor., S.B., from Congress Street to the junction of Adams Street and Washington Street at Pierce Square.

Public way, from Congress Street to Summer Street and after an interval, from the southerly

Street	WdPrec	Dist PWD Zip	Street	Wd	Prec Dist PWD Zip
side of the Fort Point Channe junction of Adams Street ar Street at Pierce Square. Private way, from Summer southerly side of the Fort	nd Washington Street to the			1246 - 1444	3 3 02125 15 6
Bridge. 1 - 11	3 6 1 5 02205			1289 - 1441	3 3 02125 15 9
19 - 51	3 8 2 5 02127			1443 - 1473, 1446 - 1474	3 02122 15 8 3
55 - 263, 56 - 284	6 1 2 5 02127			1476 - 1620, 1477 - 1605	3/7 02122 16 1 3
265 - 489, 304 - 508	7 5 2 5 02127			1607 - 1698	7 02122 16 3 3
510 - 622, 525 - 581	7 6 2 5 02127			1622 - 1700	7 02122 16 4 3
601 - 825, 648 - 674	7 8 2 5 02127			1700 - 1899	7 02122 16 3 3
626 - 636	7 7 2 5 02127			1702 - 1756	7 02124 16 4 3
827 - 907	7 9 2 3 02125			1764 - 1892	7 02124 16 6 3 7
894 - 974, 911 - 969	13 7 3 3 02125			1894 - 2012	02124 16 8 3
971 - 1051, 978 - 1032	13 8 3 3 02125			1907 - 1959	7 02124 17 11 4
1034 - 1100, 1053 - 1099	13 9 3 3 02125			1961 - 2123	7 02124 17 4 3
1103 - 1285	15 4 3 3 02125			2014 - 2210	7 02124 16 11 3
1106 - 1246	15 6				7 02124

2131 - 2297, 2214 - 2286

Dorchester Square, Dor., at the junction of Adams Street, Bowdoin Street, Church Street and Winter Street.

Note; this is the Park Land, at these junctions.

Dorchester Street, S.B., Public way, from near and opposite 426 East First Street to the junction of Boston Street, Dorchester Avenue, Preble Street and Southampton Street at Andrew Square.

drew Square.	
1 - 117, 30 - 124	6
	4
	4 3 5
	5
	02127
2 - 20	
	5
	6 5 3 5
	5
	02127
126 - 172, 133 - 169	7
	4
	4 2 5
	5
	02127
171 - 351, 174 - 310	7
	5 2 5
	2
	02127
320 - 400, 363 - 405	7
	6 2 5
	2
	5
	02127

Doris Street, Dor., Public way, from 41 Auckland Street to 15 Treadway Road.

Dorr Street, Rox., Public way, from 68 Highland Street to opposite 64 Lambert Avenue.

Odd	11
	2
	10
	02119
Even	Ç
	5

Dorrance Street, Chsn., Public way, from 78 Arlington Avenue to near 635 Main Street at 1 Mystic Avenue.

Dorset Street, Dor., Public way, from 160 Boston Street to between 785 and 813 Dorchester Avenue.

Douglas Street, S.B., Public way, from 1430 Columbia Road to 455 East Eighth Street.

Douglass Court, B.P., Private way, from 147 Endicott Street to northeasterly.

*Douglass Park, Rox., Private way, from Columbus Avenue between Camden Street and Davenport Street to Tremont Street between Camden Street and Davenport Street.

Douglass Square, Rox.

Note; see Frederick Douglass Square.

***Dove Court,** Rox., Private way, from 5 Dove Street to southwesterly.

Dove Street, Rox., Public way, from 252 Blue Hill Avenue to 32 Dacia Street.

```
3
02125
```

Dow Road, W.R., Public way, from a point approximately 65 feet southeast of 9 Cutter Road to approximately 750 feet northwesterly.

Downer Avenue, Dor., Public way, from 129 Pleasant Street to 76 Sawyer Avenue.

sunt succe to 70 saw yet 7 tvenue.	
Odd	13
	9
	3
	3
	02125
Even	13
	6
	3
	3
	02125

*Downer Court, Dor., Private way, from 388 Bowdoin Street to northwesterly.

Downer Square, Dor., at the junction of Hancock Street and Pleasant Street.

Downey Court, Dor., Public way, from 95 Brook Avenue to approximately 175 feet southeasterly.

*Dr. Mary Moore Beatty Circle, Dor., Private way, from opposite 168 River Street to approximately 1,750 feet northwesterly.

Dr. Michael Gavin Way, S.B., Public way, from General Lawrence J. Logan Way near 391 Old Colony Avenue to Monsignor Dennis F. O'Callaghan Way.

Dracut Street, Dor., Public way, from 16 Bruce Street to 1872 Dorchester Avenue.

*Drake Place, E.B., Private way, from 98 Chelsea Street to Paris Place.

Note; there is a branch to Drake Place, from 4 Drake Place to northeasterly.

*Draper Road, H.P., Private way, from 302 Neponset Valley Parkway to Neponset River Reservation at the rear of 1233 Truman Parkway.

Draper Street, Dor., Public way, from near 34 Arcadia Street to 261 Bowdoin Street.

```
1 - 15, 2 - 16
                                       15
                                        8
                                        3
                                        3
                                   02122
20 - 36
                                       15
                                       5
                                        4
                                        3
                                   02122
21 - 73
                                       15
                                        9
                                        3
                                        3
                                   02122
38 - 154, 77 - 155
                                       15
                                        7
                                        3
                                        3
                                   02122
```

Draper's Lane, B.P., Private way, from Ivanhoe Street between 46 Upton Street and 111 West Dedham Street to southeasterly.

Dresden Street, W.R., Public way, from 55 Boylston Street to 78 Spring Park Avenue.

Dresser Street, S.B., Public way, from 11 Dorchester Street to E Street between 307 West First Street and 314 West Second Street.

Driftwood Road, W.R., Public way, from 20 Mossdale Road to 70 Mossdale Road.

Driscoll Drive, Dor., Public way, from Nevada Street at and opposite 130 Gallivan Boulevard to 919 Washington Street.

Drohan Square, Dor., at the junction of the two branches of Edison Green near Pond Street.

Dromey Street, Dor., from 36 Brookford Street to opposite 43 Judson Street.

Public way, from 36 Brookford Street to opposite 43 Judson Street.

*Private way, from opposite 19 Dromey Street (at the bend in Dromey Street) to southeasterly.

Druid Street, Dor., Public way, from 67 Gallivan Boulevard to 1110 Morton Street.

Wd

Drumlin Road, E.B., Public way, from opposite 101 Beachview Road at 63 Montmorenci Avenue to 165 Orient Avenue.

Drummond Street, Dor., Public way, from 51 Glenway Street to 32 McLellan Street.

Drury Road, H.P., Public way, from 45 Sunnyside Street to approximately 197 feet northwesterly.

Dry Dock Avenue, S.B., Private way, from Summer Street between and opposite Fargo Street and Pappas Way to approximately 3,580 feet easterly.

Dubois Street, Rox., Public way, from opposite 134 Hampden Street to Orchard Park Street.

*Dudley Place, Rox., Private way, from 46 Dudley Street to northeasterly.

Dudley Street, Dor., Rox., Public way, from 2 Centre Street at John Eliot Square to Guild

Row and after an interval		10
Washington Street to 594 Colur 1 - 109, 2 - 148	9	7 3
	5 7	02125
	10	Duke Street, Dor., Public way, from 36
	02119	Ormond Street to 61 Wellington Hill Street.
111 - 217	12	Odd 14
	1_	14 4
	7 10	$\dot{7}$
	02119	02126
150 - 256, 219 - 253	8	Even 14
	4	8 4
	7 10	7
	02119	02126
255 - 305, 258 - 306	8	Duke Street Footway, Dor., Public way, from
	3	37 Duke Street to approximately 100 feet
	7	northeasterly.
	10 02119	14
312 - 416, 317 - 409	8	14 14
,,	7	4
	7	7
	10 02119	02126
413 - 551, 420 - 498	8	Dumas Street, Dor., Public way, from 53
113 331, 120 130	5	Mascot Street to 50 Willowwood Street.
	7	
	3	14 13
500 - 516	02119 8	4
300 310	6	7
	7	02124
	3	Dunbar Avenue, Dor., Public way, from 711
522 - 552	02119 8	Washington Street to opposite 38 Wentworth
322 - 332	5	Тетгасе.
	7	17
	3	8
554 - 688	02119 8	4
334 - 088	5	7
	7	02124
	3	*Dunbarton Road, W.R., Private way, from
555 - 687	02125 13	12 Cheriton Road to approximately 539 feet
333 - 087	2	southeasterly.
	7	20
	3	20 3
600 700	02125	6
690 - 788	7 10	6
	7	02132
	3	Dunboy Street, Bri., Public way, from 183
601 701	02125	Bigelow Street to 351 Faneuil Street.
691 - 781	13 5	22
	7	7
	3	9
	02125	4
Dudley Terrace, Dor., Public v	way, from 728	02135
Dudley Street to approxima	tely 134 feet	*Duncan Place, Dor., Private way, from 15
northeasterly.		Duncan Street to southwesterly.

```
Street
                                          WdPrec Dist PWD Zip Street
 6
 3
 02122
Duncan Street, Dor., Public way, from 9
 Greenwich Street to 38 Leonard Street.
 15
 6
 3
 3
 02122
*Duncan Terrace, Dor., Private way, from 31
 Duncan Street to southwesterly.
 6
 3
 3
 02122
Duncklee Street, Bri., Public way, from 69
 Harriet Street to opposite 39 Madeline Street.
     Odd
                                         12
                                          9
                                          4
                                     02135
     Even
                                         22
                                         11
                                          9
                                          4
                                     02135
Dunford Street, Rox., Public way, from 19
 Cobden Street to Fenner Street.
 11
 3
 10
 02119
Dungarven Road, W.R., Public way, from 39
 Kenton Road to 74 Williams Street.
 11
 7
 6
 02130
Dunkeld Street, Dor., Public way, from 76
 Fayston Street to 191 Quincy Street.
 13
 1
 2
 3
 02121
Dunlap Street, Dor., Public way, from 527
 Washington Street to 85 Whitfield Street.
```

```
02124
Dunmore Street, Rox., Public way, from
 opposite 395 Dudley Street to 10 Magazine
 Street.
 7
 10
 02119
*Dunn Street, Dor., Private way, from 116
 Pleasant Street to southeasterly.
 15
 4
 3
 3
 02125
*Dunn's Terrace, Dor., Private way, from 36
 Minot Street to southeasterly.
 16
 10
 3
 7
 02122
*Dunning Way, W.R., Private way, from 465
 Arborway to southeasterly.
 11
 8
 6
 2
 02130
Dunreath Street, Rox., Public way, from 3
 Aspen Street to 230 Warren Street.
 12
 1
 7
 10
 02119
Dunstable Street, Chsn., Public way, from 280
 Main Street to 300 Main Street.
      1 - 47, 2 - 34
                                           2
                                           6
                                           1
                                      02129
      36 - 58, 49 - 59
                                           2
                                           1
                                      02129
Dunster Road, W.R., Public way, from 811
 Centre Street to 122 Pond Street.
 19
 8
 6
```

```
2
 02130
Dunwell Street, W.R., Public way, from 240
 Baker Street to 11 Heldun Street.
 5
 6
 6
 02132
Durant Street, W.R., Public way, from 428
 Baker Street to Barnes Street.
 17
 6
 6
 02132
Durham Street, B.P., Public way, from 116 St.
 Botolph Street to approximately 266 feet
 southeasterly at the M.B.T.A. Railroad.
 4
 5
 7
 1
 02115
Durland Street, Bri., Public way, from 30
 Hardwick Street to approximately 200 feet
 northeasterly.
 22
 7
 9
 4
 02135
Durnell Avenue, W.R., Public way, from 50
 Walworth Street to 4379 Washington Street.
     51 - 206, 61 - 145
                                          2.0
                                          2
                                           5
                                           6
                                      02131
      153 - 213
                                          20
                                           9
                                           5
                                           6
                                      02131
Dustin Street, Bri., Public way, from 677
 Cambridge Street to 116 North Beacon Street.
      Odd
                                          21
                                           6
                                           9
                                           4
                                      02135
     Even
                                          22
                                           6
```

```
Duval Street, Bri., Public way, from 62
 Antwerp Street to opposite 56 Waverly Street
 and opposite 64 South Waverly Street.
 5
 9
 4
 02135
Duxbury Road, Dor., Public way, from 224
 River Street to Riverdale Road.
 18
 1
 4
 02126
Dwight Street, B.P., Public way, from 225
 Shawmut Avenue to 520 Tremont Street.
 7
 2
 1
 02118
Dwinell Street, W.R., Public way, from 15
 Addington Road to 266 Corey Street.
 20
 17
 6
 6
 02132
Dyer Avenue, S.B., Private way from 324
 Athens Street to 291 West Third Street.
 3
 2
 02127
*Dyer Court, Dor., Private way, from 17
 Capen Street to southwesterly.
 17
 10
 4
 02124
Dyer Street, Dor., Public way, from 28 Capen
 Street to 47 Evans Street.
 Note; there is a branch to Dyer Street, from
 10 Dyer Street to Ufford Street (this is part of
 the Public way).
 17
 7
 4
 7
 02124
```

Street

Wd

```
E Street, S.B., Public way, from Fargo Street
 to 190 Old Colony Avenue.
      147 - 191, 152 - 192
                                             5
                                             2
                                             5
                                        02127
      193 - 221, 196 - 272
                                             6
                                             2
                                             2
                                             5
                                        02127
      223 - 361, 280 - 372
                                             6
                                             3
                                             2
                                             5
                                        02127
      363 - 449
                                             6
                                             4
                                             2
                                             5
                                        02127
      380 - 448
                                             6
                                             1
                                             2
                                             5
                                        02127
      450 - 582
                                             6
                                             1
                                             2
                                             5
                                        02210
      451 - 575
                                             6
                                             4
                                             2
                                             5
                                        02210
Eagle Square, E.B., at the junction of Chelsea
```

Eagle Square, E.B., at the junction of Chelsea Street and East Eagle Street.

Eagle Street, W.R., from 82 Maplewood Street to southwest of Willet Street.

Public way, from 82 Maplewood Street to Willet Street.

*Private way, from Willet Street to southwesterly.

Earhardt Road, W.R., Private way, from 60 Clarendon Park to southeasterly.

*Earl Street, S.B., Private way, from opposite 163 Old Colony Avenue to 141 West Ninth Street.

Earnshaw Street, W.R., Public way, from 32 Miami Avenue to approximately 187 feet southeasterly.

East Street, B.P., Public way, from between 695 and 711 Atlantic Avenue to between 60 and 86 South Street.

East Street, Dor., Public way, from 34 Adams Street to 1259 Dorchester Avenue.

***East Street Place,** B.P., Private way, from 9 East Street to southwesterly.

East Berkeley Street, B.P., Public way, from between 275 and 363 Albany Street to between 494 and 512 Tremont Street.

1 - 273 2 - 68 72 - 284 **East Boston Expressway,** E.B., from Porter Street near Havre Street to the William F. McClellan Highway at Chaucer Street.

Note; there is a branch to the East Boston Expressway, from the East Boston Expressway to the Logan International Airport.

Note; this expressway, is under the care, control and custody of the MassDOT.

East Boundary Road, H.P., W.R., from near and opposite 4635 Washington Street through the Stony Brook Reservation to Enneking Parkway.

Note; this is a park road, under the care, control and custody of the D.C.R.

Eastbourne Street, W.R., Public way, from 744 West Roxbury Parkway to approximately 477 feet northeast of 236 Beech Street.

East Broadway, S.B., Public way, from 100 Dorchester Street to 65 Farragut Road.

481 - 609, 490 - 600	6
	4
	2
	5
(04 750 (12 751	02127
604 - 752, 613 - 751	6
	5
	2 5
752 797 754 022	02127 6
753 - 787, 754 - 922	7
	2
	5
	02127
789 - 869	6
703 003	8
	2
	5
	02127
871 - 969, 928 - 970	6
	9
	2
	5
	02127

^{*}East Brookline Gardenz, B.P., Private way, from East Brookline Street between Harrison

Avenue and Washington Street to northeasterly.

Note; these gardenz, are under the care, control and custody of the B.H.A.

East Brookline Street, B.P., Public way, from 609 Albany Street to opposite 1525 Washington Street.

Odd 8
2
2
1
02118
Even 8
1
2
1
02118

Eastburn Footway, Bri., Public way, from 45 Dighton Street to 14 Eastburn Street.

Eastburn Place, Bri., Private way, from 32 Eastburn Street to 41 Mt. Vernon Street.

Note; there is a branch to Eastburn Place, from 6 Eastburn Place to northeasterly.

Eastburn Street, Bri., Public way, from 59 Mt. Vernon Street to 424 Washington Street.

Eastburn Terrace, Bri., Private way, from 24 Eastburn Street to southeasterly.

East Canton Street, B.P., Public way, from 595 Albany Street to 660 Harrison Avenue.

```
WdPrec Dist PWD Zip Street
                  Street
 02118
East Concord Street, B.P., from Biosquare
Drive to 1638 Washington Street.
Public way, from 1638 Washington Street to
 715 Albany Street.
*Private way, from opposite 715 Albany Street
 to Biosquare Drive.
 2
 1
 02118
East Cottage Street, Dor., Public way, from
 949 Dorchester Avenue to 554A Dudley
 Street.
     1 - 59, 2 - 40
                                          8
                                          5
                                          7
                                          3
                                     02125
     42 - 56
                                          8
                                          6
                                          7
                                          3
                                     02125
     62 - 98, 63 - 187
                                          7
                                         10
                                          7
                                          3
                                     02125
     104 - 238, 193 - 221
                                          9
                                          2
                                          3
                                     02125
     223 - 239
                                         13
                                          6
                                          3
                                          3
                                     02125
     247 - 279, 252 - 280
                                         13
                                          7
                                          3
                                          3
                                     02125
East Dedham Street, B.P., Public way, from
between 540 and 587 Albany Street to
 between 642 and 660 Harrison Avenue.
 1
 2
 02118
East Eagle Street, E.B., Public way, from 460
 Chelsea Street to 48 Putnam Street.
```

East Eighth Street, S.B., Public 1780 Columbia Road to 232 Street.	
224 - 288, 225 - 289	7 5 2
293 - 307	5 02127 7 6 2
294 - 374, 313 - 367	5 02127 7 4 2
376 - 500, 381 - 499	5 02127 7 3 2 5
501 - 643, 502 - 658	5 02127 7 2 2 5
660 - 788, 661 - 769	5 02127 7 1 2 5
	02127
Eastern Avenue, B.P., Public opposite 266 Commercial approximately 407 feet southeaste	Street to
opposite 266 Commercial approximately 407 feet southeaste 3 1 1 02109 East Fifth Street, S.B., Public wa Farragut Road to 64 G Street.	Street to orly.
opposite 266 Commercial approximately 407 feet southeaste 3 1 1 02109 East Fifth Street, S.B., Public wa	Street to only. by, from 121 7 3 2
opposite 266 Commercial approximately 407 feet southeaste 3 1 1 02109 East Fifth Street, S.B., Public wa Farragut Road to 64 G Street.	Street to orly. 29, from 121 7 3 2 5 02127 6 6 2
opposite 266 Commercial approximately 407 feet southeaste 3 1 1 02109 East Fifth Street, S.B., Public was Farragut Road to 64 G Street. 390 - 446, 391 - 477	Street to orly. 2y, from 121 7 3 2 5 02127 6 2 5 02127 6 8 2
opposite 266 Commercial approximately 407 feet southeaste 3 1 1 1 02109 East Fifth Street, S.B., Public wa Farragut Road to 64 G Street. 390 - 446, 391 - 477	Street to orly. 29, from 121 7 3 2 5 02127 6 2 5 02127 6 8

```
East First Street, S.B., Public way, from
                                                                                                                                  5
 Farragut Road to 370 West First Street.
                                                                                                                             02127
      464 - 598, 465 - 599
                                                                                      East India Row, B.P., Public way, from
                                           5
                                                                                       Atlantic Avenue between and opposite Broad
                                           2
                                                                                       Street and India Street to Milk Street opposite
                                           5
                                                                                       Old Atlantic Avenue.
                                      02127
      603 - 895, 620 - 936
                                           6
                                                                                       3
                                           7
                                                                                       6
                                           2
                                           5
                                                                                       1
                                                                                       02110
      From Farragut Road to P Street, Odd.
                                           9
                                                                                      Eastland Road, W.R., Public way, from 16
                                           2
                                                                                       Bourne Street to 114 Bourne Street.
                                      02127
                                                                                       19
      From Dorchester Street to West First
                                                                                       7
      Street.
                                                                                       6
                                                                                       2
                                           2
                                                                                       02130
                                           5
                                                                                      East Lenox Street, B.P., Rox., Public way,
                                       02127
                                                                                       from 21 Fellows Street to between 1854 and
East Fourth Street, S.B., Public way, from
                                                                                       1888 Washington Street.
 124 Dorchester Street to approximately 115
 feet east of I Street and after an interval, from
                                                                                       8
 a point approximately 269 feet west of K
                                                                                       3
 Street to 85 Farragut Road.
      463 - 491
                                                                                       10
                                           4
                                                                                       02118
                                           2
                                           5
                                                                                      *East Main Street, W.R., Private way, from
                                       02127
                                                                                       Austin Street to Kingbird Road.
      464 - 616
                                           6
                                           4
                                                                                       14
                                           2
                                                                                       9
                                           5
                                                                                       4
                                      02127
                                                                                       7
      493 - 595
                                           7
                                                                                       02124
                                           3
                                                                                      Eastman Street, Dor., Public way, from 664
                                           2
                                                                                       Columbia Road to 34 Elder Street.
                                           5
                                      02127
      601 - 727
                                           6
                                                                                       10
                                           6
                                           2
                                                                                       7
                                                                                       3
                                           5
                                                                                       02125
                                       02127
      622 - 728
                                           6
                                                                                      Eastmont Road, H.P., Public way, from 53
                                           5
                                                                                       Dietz Road to opposite 53 Leighton Road.
                                           2
                                           5
                                                                                       18
                                       02127
                                                                                       19
      729 - 763, 730 - 764
                                           6
                                                                                       5
                                           7
                                                                                       8
                                           2
                                           5
                                      02127
                                                                                      East Newton Street, B.P., from Biosquare
      765 - 853, 766 - 854
                                           6
                                                                                       Drive to 1562 Washington Street.
                                           8
                                                                                      Public way, from 1562 Washington Street to
                                           2
                                                                                       635 Albany Street.
                                           5
                                                                                      *Private way, from opposite 635 Albany Street
                                       02127
                                                                                       to Biosquare Drive.
      855 - 941, 858 - 940
                                           6
                                           9
                                                                                       8
                                           2
                                                                                       2
                                                                                       2
```

```
02118
```

East Ninth Street, S.B., Public way, from 254 Dorchester Street to Mercer Street between East Eighth Street and Reverend Richard A. Burke Street.

Easton Avenue, H.P., Public way, from 61 Dana Avenue to approximately 650 feet southwesterly.

Easton Street, Bri., Public way, from 91 Franklin Street to 263 North Harvard Street.

East Pier Drive, E.B., Private way, from Lewis Street to Piers Park Lane.

Note; this drive, is under the care, control and custody of the M.P.A.

East Second Street, S.B., Public way, from opposite 11 Dorchester Street to 23 M Street and after an interval, from 40 N Street to 27 Farragut Road.

East Seventh Street, S.B., Public way, from 1812 Columbia Road to 108 G Street.

399 - 455, 400 - 480	7
	7 3 2 5
	5
	02127
480 ½ - 620, 481 - 617	7
	2 2 5
	2
632 - 678	02127
032 - 0/8	6 6
	2
	5
	02127
633 - 809	7
	1
	2 5
680 - 776	02127 6
080 - 770	8
	2
	2 5
	02127
778 - 830	6
	9
	2 5
	02127

East Sixth Street, S.B., Public way, from Farragut Road near Columbia Road to 84 G Street.

East Springfield Street, B.P., Public way, from near 817 Harrison Avenue to 1718 Washington Street.

```
02118
```

***East Stoughton Street,** B.P., from between 700 and 710 Albany Street to Biosquare Drive.

East Third Street, S.B., Public way, from 58 Dorchester Street to 45 M Street and after an interval, from 56 N Street to 47 Farragut Road.

iu.	
401 - 441, 402 - 422	6
	4
	2
	1
	02127
428 - 612, 463 - 611	6
	5
	2
	1
	02127
613 - 807, 614 - 810	6
	7
	2
	1
	02127
816 - 860, 819 - 859	6
,	9
	2
	1
	02127

Eastwood Circuit, W.R., Public way, from 19 Laurie Avenue to opposite 68 Laurie Avenue.

Eastwood Court, W.R., Private way, from 23 Eastwood Circuit to southwesterly.

*Eastwood Place, W.R., Private way, from 47 Eastwood Circuit to approximately 212 feet southwesterly.

Eaton Square, Dor., at the junction of Adams Street, Bowdoin Street and Church Street.

Eatonia Street, Bri., from 316 North Harvard Street to opposite 27 West Sorrento Street. Public way, from of opposite 27 West Sorrento

Street to approximately 180 feet southwesterly.

Private way, from 316 North Harvard Street to northeasterly.

Eden Street, Chsn., Public way, from opposite 338 Main Street to 74 Russell Street.

Edgar Street, Rox., Public way, from opposite 20 Annunciation Road to 520 Parker Street.

Edgebrook Road, W.R., Public way, from 10 Bonad Road to 165 Russett Road.

Edge Hill Street, Rox., Public way, from 18 Gay Head Street to 62 Round Hill Street.

Edgemere Road, W.R., Public way, from 5140 Washington Street to approximately 90 feet southeast of 5 Willers Street.

1 - 95, 2 - 102 20 110 - 154 18

*Edgerly Place, B.P., Private way, from opposite 39 Winchester Street to southeasterly.

Edgerly Road, Rox., Public way, from 16 Haviland Street to opposite 14 Westland Avenue.

Note; there is a portion of the original Edgerly Road location remaining, from 49 Burbank Street to approximately 79 feet northeasterly, this portion is still a public way.

Edgewater Drive, Dor., H.P., from 540 River Street to 51 Mattakeeset Street.

Public way, from 540 River Street to 51 Mattakeeset Street.

Private way, from 51 Mattakeeset Street to southwesterly.

Edgeway Terrace, H.P., W.R., Public way, from 71 Dale Street to approximately 1,200 feet southwesterly.

Note; this terrace, is a public footway.

*Edgewood Park, Rox., Private way, from opposite 3 Edgewood Street to northeasterly.

Edgewood Street, Rox., Public way, from 213

Wd

Blue Hill Avenue to 344 Warren Street.
12 47
10 02119

Edinboro Street, B.P., Public way, from 72 Beach Street to between 83 and 105 Essex Street

Edison Green, Dor., Public way, from between 905 and 921 Dorchester Avenue to 10 Pond Street.

Odd 7
9
2
3
02125
Even 13
7
3
02125

Edith Street, H.P., Public way, from 122 Beacon Street to 854 Metropolitan Avenue.

Edna Road, Dor., Public way, from 63 Granite Avenue to approximately 350 feet northwesterly.

Edson Street, Dor., Public way, from opposite 53 Milton Avenue to 142 Norfolk Street.

Odd 17
7
4
7
02124
Even 17
8
4
7
02124
02124

Edson Street, H.P., Public way, from 28 Norton Street to approximately 179 feet southwest of 88 Chesterfield Street.

1 - 11, 6 - 18 18 19 5

3

15

5

8

6

3 7

9

2

11

02119

Egleston Street, W.R., Public way, from 200

Boylston Street to 100 School Street.

```
9
02128
```

Elder Street, Dor., Public way, from 682 Columbia Road to 8 Humphreys Street.

Eldon Street, Dor., Public way, from opposite 4 Rosseter Street to 198 Washington Street.

Eldon Street, W.R., Private way, from 15 Robken Road to Selwyn Street between Hazelmere Road and Robken Road.

Eldora Street, Rox., Public way, from 162 Hillside Street to 8 Sunset Street.

Eldridge Road, W.R., Public way, from 264 Hyde Park Avenue to opposite 70 Patten Street.

1 - 9, 2 - 68 19
7
6
2
02130
11 - 65 19
6
2
02130

Eleanor Street, Bri., Public way, from 614 Cambridge Street to opposite 58 Ridgemont Street.

Odd 21
9
9
4
02134
Even 21
6
9
4
02134

Electric Avenue, Bri., Public way, from Goodenough Street between Faneuil Street

and North Beacon Street to 225 Parsons Street.

Elene Street, Dor., from 19 Alabama Street to the New Cavalry Cemetery.

Public way, from 19 Alabama Street to opposite 3 Wabash Street.

*Private way, from opposite 3 Wabash Street to the New Calvary Cemetery.

Elgin Street, W.R., Public way, from 2069 Centre Street to approximately 140 feet northwest of Hillcrest Street at the M.B.T.A. Railroad.

Elinor Road, W.R., Private way, from 62 Grove Street to northeasterly.

Odd 20
3
6
6
02132
Even 20
5
5
6
02132

Eliot Place, B.P., Private way, from 71 Stuart Street to northeasterly.

***Eliot Place,** W.R., Private way, from 39 Eliot Street to northeasterly.

Eliot Square, Rox.

Note; see John Eliot Square.

Eliot Street, B.P., Public way, from 4 Columbus Avenue to Park Plaice.

Eliot Street, W.R., Public way, from 783 Centre Street to Pond Street between Burroughs Street and Dunster Road.

*Eliot Terrace, Rox., Private way, from 4 Centre Street to southeasterly.

Elizabeth Street, Dor., from 472 Norfolk Street to the M.B.T.A. Railroad.

Public way, from 472 Norfolk Street to 50 Astoria Street.

*Private way, from 50 Astoria Street to the M.B.T.A. Railroad.

Odd 18
2
4
7
02126
Even 14
5
4
7
02126

*Elkins Street, S.B., Private way, from 72 K Street to Summer Street between East First Street and Power House Street.

Elko Street, Bri., Public way, from 747 Cambridge Street to 10 Sparhawk Street.

Ellard Road, H.P., Public way, from between 64 and 76 Ayles Road to 253 Wood Avenue.

 *Ellerton Road, W.R., Private way, from 20 Cheriton Road to approximately 306 feet southwesterly at the Cemetery.

Wd

***Ellery Court,** S.B., Private way from 40 Ellery Street to northeasterly.

Ellery Street, S.B., from 25 Boston Street to approximately 153 feet north of 29 Dexter Street.

Public way, from 25 Boston Street to 29 Dexter Street.

*Private way, from 29 Dexter Street to approximately 153 feet northerly.

Ellet Street, Dor., Public way, from 144 Adams Street to approximately 95 feet northeasterly and after an interval, from a point approximately 91 feet southwest of 1345 Dorchester Avenue to 1345 Dorchester Avenue.

Ellington Street, Dor., Public way, from 624 Blue Hill Avenue to near 15 Greenwood Street.

1 - 61, 2 - 60 14 64 - 152, 65 - 143 14

Ellingwood Street, Rox., Public way, from 4 Estey Street to northwesterly.

```
Street
 8
 10
 02120
Ellis Street, H.P., Public way, from 24 Hillis
 Road to 1539 River Street.
 19
 5
 8
 02136
Ellis Street, Rox., Public way, from opposite
 41 Hawthorne Street to opposite 126
 Thornton Street.
 11
 2
 10
 02119
Ellison Avenue, Dor., Public way, from 101
 Gallivan Boulevard to 1162 Morton Street.
 17
 12
 3
 02126
Ellswood Street, W.R., Public way, from 440
 Baker Street to approximately 320 feet
 southwesterly.
 17
 6
 6
 02132
Ellsworth Street, Dor., Public way, from
 between 1326 and 1342 Dorchester Avenue to
 79 Freeport Street.
 15
 6
 3
 3
 02122
Ellwood Street, Chsn., from 20 Adams Street
 to 7 Putnam Street.
Public way, from 7 Putnam Street to
 approximately 214 feet northeasterly.
*Private way, from the end of the public way
 to 20 Adams Street.
 2
 1
 1
 02129
Elm Street, Chsn., Public way, from 69 High
```

Street to near 256 Medford Street.

1 - 39, 2 - 74

```
02129
      43 - 125, 76 - 130
                                            2
                                            4
                                            1
                                       02129
Elm Street, Dor., Public way, from 13 Everett
 Street to approximately 276 feet southwest of
 9 Ashland Street at the M.B.T.A. Railroad.
 16
 2
 3
 7
 02122
Elm Street, H.P., Public way, from 70
 Arlington Street to 67 West Street.
      Odd
                                           18
                                          15
                                            5
                                            8
                                       02136
      Even
                                          18
                                          14
                                            5
                                            8
                                       02136
Elm Street, W.R., Public way, from 105 Green
 Street to opposite 93 Sedgwick Street.
      1 - 73, 2 - 96
                                           19
                                            6
                                            6
                                            2
                                       02130
      83 - 95
                                          19
                                            9
                                            6
                                            2
                                       02130
Elmdale Street, Dor., Public way, from 416
 Adams Street to 72 King Street.
 16
 5
 3
 02122
Elmer Road, Dor., Public way, from 653
 Adams Street to 10 Carruth Street.
 16
 8
 3
 02124
Elm Hill Avenue, Rox., Public way, from 218
 Seaver Street to 545 Warren Street.
      1 - 81
                                           12
                                            9
                                            7
                                           10
                                       02121
```

Elmont Street, Dor., Public way, from 30 Vassar Street to 7 Waterlow Street.

41 Kenberma Road.

Elwyn Road, Dor., Public way, from 525 Park

Street to approximately 103 feet northwest of

```
WdPrec Dist PWD Zip Street
                  Street
 4
 3
 02124
Ely Road, Dor., Public way, from opposite 19
Frederika Street to Kenmare Road.
 11
 3
 7
 02124
Embankment Road, B.P., from 100 Beacon
 Street to 160 Charles Street.
  Note; this is a park road, under the care,
 control and custody of the D.C.R.
 Note; the portion of Embankment Road, from
 near 96 Beacon Street to 165 Mt. Vernon
 Street, was name changed to David G. Mugar
 Way.
 5
 5
 8
 1
 02114
Embassy Road, Bri., Public way, from 183
 Chestnut Hill Avenue to opposite 5 Chiswick
 Terrace.
 22
 9
 9
 4
 02135
Emelia Terrace, W.R., Public way, from
 opposite 103 Willow Street to approximately
250 feet southwesterly.
 20
 18
 6
 6
 02132
Emerald Court, B.P., Public way, from
 Shawmut Avenue between East Berkeley
 Street and Millicent Way to approximately
 350 feet northwesterly and northeasterly.
 1
 2
 1
 02118
Emerson Place, B.P., Private way, from
 Blossom Street to northerly.
```

Note; this place, is not for public use.

Emerson Street, S.B., Public way, from 22 Dorchester Street to 99 M Street. 1 - 117 2 - 212, 133 - 199 225 - 275, 234 - 324 281 - 323 *Emery Road, Bri., Private way, from 449 Cambridge Street to near 32 Rugg Road. Emmet Place, E.B., Private way, from 17 Everett Street to 37 Everett Street. *Emmet Street, H.P., Private way, from 30 Hale Street to northwesterly. Emmet Street, S.B., Public way, from 613 East Second Street to 524 East Third Street. Emmons Street, E.B., Public way, from 28 Chelsea Street to 75 Paris Street.

Prec Dist PWD Zip

Emmonsdale Road, W.R., Public way, from 34 Linnet Street to 81 Martin Street.

1 - 39, 2 - 66	20
	14
	6
	6
	02132
43 - 87, 66 - 86	20
	10
	6
	6
	02132

Empire Street, Bri., from 5 Hooker Street to approximately 271 feet northeast of North Harvard Street.

Public way, from near 510 Lincoln Street to approximately 271 feet northeast of North Harvard Street.

*Private way, from 5 Hooker Street to near 510 Lincoln Street.

Emrose Terrace, Dor., Public way, from 119 Magnolia Street to approximately 190 feet northwesterly.

***Endicott Court,** B.P., Private way, from 178 Endicott Street to southwesterly.

Endicott Street, B.P., Public way, from 283 Causeway Street to near 28 Cross Street.

1 - 67, 2 - 50 3 52 - 220, 73 - 225 3

***Endicott Terrace,** Dor., Private way, from 1653 Dorchester Avenue to northwesterly.

Enfield Street, W.R., Public way, from 90 Robinwood Avenue to 47 Spring Park Avenue.

Wd

Englewood Avenue, Bri., Public way, from 332 Chestnut Hill Avenue to the Boston and Brookline Boundary Line.

Note; addresses: 1 - 37, 2 - 36; are within the Town of Brookline.

Enneking Parkway, H.P., W.R., from 82 Gordon Avenue through the Stony Brook Reservation to Washington Street opposite 2 La Grange Street and also to opposite 4635 Washington Street at the West Roxbury Parkway.

Note; this is a park road, under the care, control and custody of the D.C.R.

Ennis Road, W.R., Public way, from 26 School Street to approximately 370 feet southwesterly.

11 5 7 2

Enterprise Street, Dor., Public way, from 195 Boston Street to 79 Clapp Street.

Epping Street, Dor., Public way, from 26 Norfolk Street to opposite 622 Washington Street.

```
7
02124
```

Eric Road, Bri., Public way, from 65 Adamson Street to 274 Lincoln Street.

Ericsson Street, Dor., Public way, from opposite 74 Lawley Street to 192 Walnut Street.

*Erie Place, W.R., Private way, from 70 School Street to southwesterly.

Erie Street, Dor., Public way, from near 40 Glenway Street to 181 Washington Street.

1 - 23	14
	4
	4
	3
	02121
2 - 14	14
	2
	4
	3
	02121
16 - 158, 29 - 89	14
	7
	4
	3
	02121
93 - 143	14
	3
	4
	3
	02121
	02121

Erie Street, H.P., Private way, from between and opposite 490 and 570 Truman Parkway to between and opposite 490 and 570 Truman Parkway.

Ernest Avenue, H.P., Public way, from 1900 River Street to 2 West Milton Street.

```
1 - 29, 2 - 30
18
20
5
```

```
8
02136
33 - 49, 34 - 50
18
19
5
8
02136
```

Ernst Street, Rox., Public way, from between 60 and 70 Bragdon Street to 61 West Walnut Park.

Errol Street, Dor., Private way, from 606 Harvard Street to 39 Westmore Road.

Eskridge Street, Dor., Private way, from 37 Maryknoll Street to northwest of 28 Freeland Street.

Esmond Street, Dor., Public way, from 750 Blue Hill Avenue to 183 Harvard Street.

Essex Street, B.P., Public way, from near 695 Atlantic Avenue to 622 Washington Street.

Essex Street, Chsn., Public way, from 358 Main Street to Rutherford Avenue between Baldwin Street and West School Street.

Estabrook Road, Rox., Public way, from Dewitt Drive between Ruggles Street and 759 Shawmut Avenue to 759 Shawmut Avenue.

```
Street
 5
 10
 02120
Estella Street, Dor., Public way, from between
 520 and 536 Harvard Street to 607 Morton
 Street.
 14
 11
 4
 7
 02126
*Estes Avenue, Dor., Private way, from 50
 Wilrose Street to northeasterly.
 1
 3
 3
 02121
Estey Street, Rox., Public way, from 170
 Fisher Avenue to 103 Lawn Street.
 10
 8
 8
 10
 02120
Esther Road, W.R., Public way, from 3
 Greaton Road to approximately 165 feet
 northeast of 25 Russett Road.
 7
 6
 6
 02132
```

Estrella Street, Rox., Public way, from 298 Centre Street to opposite 47 Priesing Street.

Ethel Street, W.R., from opposite 121 Augustus Avenue to southeasterly Public way, from opposite 121 Augustus Avenue to approximately 70 feet southeast of 20 Granada Avenue.

*Private way, from the end of the public way to southeasterly.

Etna Street, Bri., Public way, from 156 North Beacon Street to approximately 208 feet southwest of Elmira Street.

```
1 - 87, 2 - 88
                                        22
                                         6
                                         9
                                         4
                                    02135
93 - 107, 94 - 108
                                         3
                                         9
                                         4
                                    02135
```

Euclid Street, Dor., Public way, from 659 Washington Street to opposite 31 Withington Street.

Euclid Street, H.P., Private way, from 15 Poydras to Neponset River Reservation.

Eugene Circle, Rox., Private way, from between 251 and 283 Heath Street to northeasterly.

Eugenia Road, W.R., Public way, from 350 Beech Street to 181 Walworth Street.

Eulita Terrace, Bri., Public way, from 115 Union Street near 56 Chestnut Hill Avenue to opposite 56 Winship Street.

Eunice Street, Dor., Public way, from 170 Bowdoin Street to approximately 235 feet northwesterly.

Eustis Square, Rox.

Note; see Governor Eustis Square.

```
Eustis Street, Rox., Public way, from 24
Magazine Street to 2128 Washington Street.
     1 - 111, 2 - 100
                                            4
                                            7
                                           10
                                       02119
      116 - 306, 117 - 173
                                            8
                                            3
                                            7
                                           10
                                       02119
      185 - 305
                                            8
                                            7
                                            7
                                           10
                                       02119
```

Euston Path, Bri., Private way, from 38 Euston Road to 93 Nottinghill Road.

Euston Road, Bri., Public way, from 1695 Commonwealth Avenue to 108 Washington Street.

1 - 85, 2 - 100	21
	11
	9
	4
	02135
91 - 99	21
	10
	9
	4
	02135

Eutaw Street, E.B., Public way, from between 315 and 327 Border Street to 85 White Street.

Evandale Terrace, Dor., Public way, from 257 Savin Hill Avenue to approximately 285 feet northeasterly.

Evans Road, Bri., Public way, from 63 Corey Road to the Boston and Brookline Boundary Line.

Evans Street, Dor., Public way, from 83 Milton Avenue to 884 Morton Street.

1 - 67 17 7 4 4 7 7 02124 2 - 130, 71 - 137 10 4 7 02124

Evans Way, Rox., from near 230 Fenway to near 555 Huntington Avenue.

Note; this is a park road, under the care, control and custody of the Boston Parks and Recreation Department.

Evelyn Street, Dor., Public way, from 1282 Blue Hill Avenue to 529 Norfolk Street.

Odd	18
	2
	4
	7
	02126
Even	14
	14
	4
	7
	02126

Everdean Street, Dor., Public way, from 333 Freeport Street to 110 Victory Road.

Everett Avenue, Dor., Public way, from 26 Jerome Street to 75 Stoughton Street.

Odd 13
5
7
7
02125
Even 13
6
3
7
02125

*Everett Court, E.B., Private way, from 248 Everett Street to northeasterly.

***Everett Place,** E.B., Private way, from 240 Everett Street to northeasterly.

*Everett Square, Bri., Private way, from 38 Westford Street to northeasterly.

Everett Square, Dor.

Note; see Edward Everett Square.

Everett Square, H.P., at the junction Fairmount Avenue, Central Avenue and River Street.

Everett Street, Bri., Public way, from 31 North Beacon Street to 1200 Soldiers Field Road.

Note; there is a portion of Everett Street, from near 33 Everett Street, that runs parallel, with the other portion of Everett Street (the portion of Everett Street that goes over the Massachusetts Turnpike) and ends at Braintree Street. It is also the same situation on the northerly side of the Massachusetts Turnpike. This portion of Everett Street, also runs parallel, with the other portion of Everett Street (the portion of Everett Street that goes over the Massachusetts Turnpike) and goes from near 171 Everett Street to 214 Lincoln Street.

Note; the portion of Everett Street, from 1200 Soldiers Field Road to 293 Western Avenue, is under the care, control and custody of the D.C.R.

1 - 287, 140 - 286 22 2 - 128 22

From Soldiers Field Road to Western Avenue, Odd.

From Soldiers Field Road to Western Avenue, Even.

Everett Street, Dor., Public way, from opposite 10 Mill Street to opposite 17 Park Street.

Everett Street, E.B., Public way, from 17 Jeffries Street to 81 Orleans Street.

Everett Street, H.P., Public way, from 26 Central Avenue to 1220 Hyde Park Avenue.

Everett Street, W.R., Public way, from 142 Carolina Avenue and Williams Street to Elm opposite 102 Seaverns Avenue.

Evergreen Street, Rox., Public way, from 99 Day Street to 246 South Huntington Avenue.

Odd 10 Even 10 **Everton Street,** Dor., Public way, from 280 Geneva Avenue to 92 Olney Street.

*Ewer Street, S.B., Private way, from 24 Damrell Street to 135 West Ninth Street.

Exchange Place, B.P., Public way, from 50 Congress Street to Kilby Street between State Street and Water Street.

Exeter Plaza, B.P., at the junction of Boylston Street and Exeter Street.

Exeter Street, B.P., from Back Street between Dartmouth Street and Fairfield Street to 51 Huntington Avenue.

Wd

Prec Dist PWD Zip

Public way, from 282 Beacon Street to 51 Huntington Avenue.

*Private way, from Back Street between Dartmouth Street and Fairfield Street to 282 Beacon Street.

 $\mathbf{W}\mathbf{d}$

```
F Street, S.B., Public way, from 200 West
 Eighth Street to 361 West First Street.
      1-75
                                             5
                                             2
                                             5
                                       02127
      2-38
                                             6
                                             2
                                             2
                                             5
                                        02127
      46-184
                                             6
                                            3
                                             2
                                             5
                                        02127
      77-111
                                             7
                                             4
                                             2
                                             5
                                        02127
      115-221, 186-222
                                             6
                                             4
                                             2
                                             5
```

Fabyan Street, Dor., Public way, from 1029 Blue Hill Avenue to 400 Harvard Street.

*Factory Street, H.P., Private way, from 1351 Hyde Park Avenue to the M.B.T.A. Railroad.

Fairbanks Street, Bri., Public way, from 304 Faneuil Street to 533 Washington Street.

Fairbury Street, Rox., Public way, from 170 Blue Hill Avenue to opposite 38 Rand Street.

Fairfax Street, Dor., Public way, from 23 Beaumont Street to 34 Carruth Street.

 Fairfield Place, B.P., Private way, from 10 Harris Street to northeasterly.

Fairfield Street, B.P., from Back Street between Exeter Street and Gloucester Street to 795 Boylston Street.

Public way, from 332 Beacon Street to 795 Boylston Street.

*Private way, from Back Street between Exeter Street and Gloucester Street to 332 Beacon Street.

Fairland Street, Rox., Public way, from 66 Moreland Street to opposite 94 Mt. Pleasant Avenue.

1 - 15 2 - 3019 - 37

Fairlane Road, W.R., Public way, from 2473 Centre Street to 54 New Haven Street.

*Fairlawn Avenue, Dor., Private way, from opposite 15 Bismarck Street to 61 Greenfield Road.

Fairmount Avenue, H.P., Public way, from 1178 River Street at Everett Square to the Boston and Milton Boundary Line.

Street	WdPrec	Dist PWD Zip	Street	Wd	Prec Dist PWD Zip
1 - 169	18 18 5 8			4 4 7 02126	
2 - 116	18 18 13 5			*Falcon Lane, W.R., Private way, Deering Road to east of West Main Stre	
124 - 310, 173 - 311	8 12136 18 16 5 8			14 9 4 7 02124	
*Fairmount Court, H.P., Private way,	2136			Falcon Street, E.B., Public way, fro Border Street to between 6 and 24 G Street.	
between and below 99 and 165 Fairm Avenue to southeasterly and southwester From southeast of Fairmount Avenu	nount ly.			1 - 135, 2 - 136 137 - 207, 138 - 208	1 8 1 9 02128
From southwest of Fairmount Aven	2136 ue.18 18 5 8			Falkland Street, Bri., Public way, fr	9 1 9 02128
Fairmount Street, Dor., Public way, from Morton Street to 871 Washington Street. 1 - 93, 2 - 98	2136			Brooksdale Road to 187 Faneuil Street. 22 11	
97 - 209, 102 - 210	17 3 7 12124 17 12 3 7			9 4 02135 *Fall Road, W.R., Private way, from be and opposite 201 and 221 Cottage Roa Overlook Road.	
Fairview Avenue, H.P., Public way, River Street near Alvarado Avenue opp 75 Turtle Pond Parkway to the Fair	from			15 6 6 02132	
Cemetery. 18 19 5 8 02136				Faneuil Street, Bri., Public way, fro Market Street to 639 Washington St Oak Square. 1 - 93, 2 - 148	
Fairview Street, W.R., Public way, from Arnold Arboretum opposite 2 Mendum Sto 817 South Street.				95 - 205, 164 - 188	02135 22 11 9
20 4 5 6 02131				192 - 288, 211 - 413	4 02135 22 10 9
Fairway Street, Dor., Public way, from Blue Hill Avenue to opposite 885 Cum Highway.				294 - 406	4 02135 22 7

Prec Dist PWD Zip

```
415 - 431 22
13
9
4
02135
```

Faneuil Hall Marketplace, B.P., bounded by Chatham Street, Clinton Street, Commercial Street, Faneuil Hall Square and North Street.

Faneuil Hall Square, B.P., bounded by Chatham Street, Clinton Street, Congress Street, Dock Square, Faneuil Hall Marketplace and North Street.

*Fan Pier Boulevard, S.B., Private way, from Seaport Boulevard to Waterside Avenue.

Faraday Street, H.P., Public way, from 880 Truman Parkway to the Boston and Milton Boundary Line.

Fargo Street, S.B., Public way, from 437 D Street to Summer Street between D Street and Pappas Way.

1 - 69, 2 - 70 6
1
2
5
02210
73 - 149, 74 - 150
6
4
2
5
02210

Farmington Road, W.R., Public way, from 560 Veterans of Foreign Wars Parkway to opposite 100 Westover Street.

 Farnham Street, Rox., from 68 Hampden Street to 100 Magazine Street.

Public way, from 68 Hampden Street to near 73 Reading Street.

*Private way, from near and opposite 73 Reading Street to 100 Magazine Street.

> 1 - 63, 2 - 62 8 66 - 100, 67 - 111 8

Farnsworth Street, S.B., Private way, from 344 Congress Street to northeasterly.

Farquhar Street, W.R., Public way, from 1480 Centre Street to 893 South Street.

Farragut Road, S.B., Public way, from Columbia Road at East Sixth Street to opposite 940 East First Street.

*Farragut Street, W.R., Private way, from 460 Baker Street to approximately 440 feet southwesterly.

Farrar Avenue, H.P., Public way, from 83 Tacoma Street to 129 Wood Avenue.

Farrin Street, H.P., Public way, from 102 Chesterfield Street to approximately 254 feet southwesterly.

```
Street
                                          WdPrec Dist PWD Zip Street
 18
 20
 5
 8
 02136
Farrington Avenue, Bri., Public way, from 58
Harvard Avenue to 29 Linden Street.
 4
 9
 02134
Farwell Avenue, H.P., Public way, from 143
Milton Avenue to 54 Summit Street.
 18
 16
 5
 8
 02136
Father Anthony Songin Way, S.B., Public
 way, from 38 Boston Street to 635 Dorchester
 Avenue.
 8
 5
 02127
Father Francis J. Gilday Street, B.P., Public
 way, from 30 East Concord Street to 11 East
 Newton Street.
     1 - 87, 2 - 86
                                          3
                                          7
                                      02118
     89 - 123, 108 - 134
                                          8
                                          4
                                          7
                                      02118
*Faulkner Circle, Dor., Private way, from 21
 Faulkner Street to the M.B.T.A. Railroad.
 16
 1
 3
 7
 02122
Faulkner Street, Dor., Public way, from 1491
 Dorchester Avenue to near 24 Freeman Street.
 16
```

West Selden Street.

Faunce Road, Dor., Public way, from 48 Fremont Street to 2 Merola Park and 244

1 - 47	18 4 4
	7
20 - 60	02126 18
	2 4 7
53 - 55	02126 18
	1 4 7
	02126
Favre Street, Dor., Public way, fr Cummins Highway to approximately northeast of 19 Messinger Street.	277 feet
1 - 69, 2 - 70	18
	21 5 7
	02126
73 - 89, 74 - 90	18 3
	5
	7 02126
Fawndale Road, W.R., Public way, Stellman Road to 4062 Washington S	from 49 treet.
Odd	19
	13 5
	2
Even	02131 19
	11 5
	2
	02131
*Faxon Street, Rox., Private way, from Tremont Street to approximately northeasterly.	
10 2	
8 10	
O2120 Fay Street, B.P., Public way, from Berkeley Street to 409 Harrison Aven	
3	iuc.
7 2	
1 02118	
	rom 121
Fayette Street, B.P., Public way, f. Charles Street South to Margin between Arlington Street and Tremor	al Road
5 1	

```
Street
                                          WdPrec Dist PWD Zip Street
 02116
Favston Street, Dor., Rox., Public way, from
 310 Blue Hill Avenue to between 7 and 21
 Mascoma Street.
      Odd
                                          1
                                           4
                                          3
                                      02121
     Even
                                          13
                                          1
                                           7
                                           3
                                      02121
Faywood Avenue, E.B., Public way, from 29
 Orient Avenue to near 255 Orient Avenue.
 14
 1
 9
 02128
*Federal Court, B.P., Private way, from 115
 Federal Street to Milton Place.
 6
 1
 1
 02110
Federal Street, B.P., Public way, from 75 Milk
 Street to Summer Street near 265 Purchase
 Street.
 3
 6
 02110
Fellows Street, B.P., Rox., Public way, from
 10 Northampton to approximately 64 feet
 southwest of East Lenox.
 8
 3
 7
 1
 02119
*Fellsway Street, Dor., Private way, from 951
 Adams Street to 1 Milton Street.
 16
 11
 3
 7
```

*Fencourt Street, Rox., Private way, from

between 218 and 238 Hemenway Street to

between 393 and 407 Huntington Avenue.

```
Fendale Avenue, Dor., Public way, from
       opposite 8 Nevada Street to 913 Washington
       Street.
        17
       4
        3
        02124
      Fenelon Street, Dor., Public way, from
       opposite 14 Merrill Street to 163 Washington
       Street.
        14
       4
        4
        3
        02121
      Feneno Terrace, Bri., Public way, from 42
       Brainerd Road to the Boston and Brookline
        Boundary Line.
            Odd
                                               21
                                                 8
                                                 9
                                                 4
                                            02134
            Even
                                               21
                                                 5
                                                 9
                                                 4
                                            02134
      *Fenner Street, Rox., Private way, from 6
        Cardington Street to northwest of 6 Dunford
        Street.
        11
       3
        7
        10
        02119
      Fenno Street, Rox., Public way, from opposite
       69 Walnut Avenue to approximately 210 feet
       southeasterly.
        12
        1
        7
        3
       02119
      Fensmere Road, W.R., Public way, from
       Deldorf Street at the rear of 166 Woodley
        Avenue to opposite 35 Willers Street.
       20
       3
        6
        6
       02132
164
```

Fenton Street, Dor., Public way, from opposite 18 Clayton Street to 14 Duncan Street.

Fenway, Rox., from 1154 Boylston Street to near 274 Brookline Avenue.

Note; this is a park road, under the care, control and custory of the D.C.R.

2 - 114	4
	7
	8
	10
	02215
120 - 238	4
	9
	7
	10
	02215
274 - 450	4
	10
	8
	10
	02215

Fenwick Place, Rox., Public way, from 58 Circuit Street to approximately 120 feet westerly.

Fenwood Road, Rox., Public way, from Brookline Avenue between Francis Street and Riverway to 747 Huntington Avenue.

Fermoy Heights Avenue, W.R., Public way, from Franklin Hill Avenue to Franklin Hill Avenue.

Fern Street, Bri., Public way, from 116 Franklin Street to opposite 8 Holton Street.

 Fernald Terrace, Dor., Public way, from 394 Quincy Street to approximately 415 feet northeasterly.

Fernboro Street, Dor., Public way, from opposite 89 Intervale Street to 55 Lawrence Avenue.

Ferncroft Road, W.R., Public way, from 182 Corey Street to opposite 20 Kirk Street.

Ferndale Street, Dor., Public way, from 119 Norfolk Street to 124 Southern Avenue.

Fernwood Road, W.R., Public way, from 295 La Grange Street to 32 Landseer Street.

Ferrin Street, Chsn., Public way, from 108 Bunker Hill Street to approximately 445 feet southeasterly and after an interval, from a point approximately 140 feet northwest of Lowney Way to Lowney Way.

Ferrin Way, Chsn., Public way, from 75 Ferrin Street to Hickory Avenue at the rear of 86 Bunker Hill Street.

```
1
02129
```

Fessenden Street, Dor., Public way, from 1294 Blue Hill Avenue to 557 Norfolk Street.

```
2
4
7
02126
```

*Fidelis Way, Bri., Private way, from 1542 Commonwealth Avenue to 135 Washington Street.

```
Odd 21
9
9
4
02135
Even 21
10
9
4
02135
```

Fid Kennedy Avenue, S.B., Private way, from Dolphin Way to approximately 2,450 feet westerly.

Field's Corner, Dor., at the junction of Adams Street and Dorchester Avenue.

6/9 3/7

*Field's Court, Dor., Private way, from 65 Willow Court to northeasterly.

Fieldmont Street, H.P., Public way, from opposite 130 Bradlee Street to approximately 150 feet southeasterly.

*Field Sparrow Way, W.R., Private way, from West Main Street to West Main Street.

 Fifield Street, Dor., Public way, from 12 Church Street to 7 Winter Street.

Wd

Fifth Avenue, Chsn., Public way, from opposite 114 Sixteenth Street to 6 Thirteenth Street.

Fifth Street, Chsn., Public way, from 93 Chelsea Street to First Avenue.

*Filomena Road, W.R., Private way, from 19 Hayes Road to approximately 215 feet northeasterly.

*Finch Street, W.R., Private way, from Warbler Way to West Main Street.

First Avenue, Chsn., from Fifth Street to Sixteenth Street.

Public way, from Fifth Street to Thirteenth Street.

Private way, from Thirteenth Street to Sixteenth Street.

Firth Road, W.R., Public way, from opposite 137 Florence Street to 4140 Washington Street.

Wd

```
Street
                                          WdPrec Dist PWD Zip Street
 5
 02131
Fish Lane, S.B., Private way, from 535 East
 Third Street to southerly.
 5
 2
 5
 02127
Fisher Avenue, Rox., Public way, from 841
 Parker Street to 83 Parker Hill Avenue.
      1 - 229, 2 - 90
                                         10
                                          5
                                          8
                                         10
                                      02120
     94 - 166
                                         10
                                          6
                                          6
                                         10
                                      02120
      174 - 230
                                         10
                                          8
                                          8
                                         10
                                      02120
Fisher Road, W.R., Private way, from opposite
 111 Grove Street to northeasterly.
 20
 3
 6
 6
 02132
Fiske Terrace, Bri., Public way, from 18
 Brainerd Road to the Boston and Brookline
 Boundary Line.
 21
 5
 9
 4
 02134
Fiske's Wharf, B.P., Private way, from 455
 Commercial Street to northeasterly.
 2
 1
 1
 02109
Fitzgerald Expressway, B.P.
 Note; see John F. Fitzgerald Expressway.
Flagship Avenue, Chsn., Public way, from 197
 Eight Street to approximately 555 feet
```

southwesterly and southeasterly.

```
02129
*Flaherty Way, S.B., Private way, from 59 B
 Street to 200 D Street.
      14 - 74
                                           6
                                           1
                                           2
                                           5
                                       02127
      111 - 175
                                           6
                                           2
                                           5
                                       02127
Flavia Street, Dor., Public way, from 71
 Chickatawbut Street to 73 Oakton Avenue.
 16
 9
 3
 7
 02122
Fleet Street, B.P., Public way, from 252
 Commercial Street to 361 Hanover Street.
     1 - 7
                                           3
                                       02113
      2 - 32, 9 - 29
                                           3
                                       02113
     31 - 61, 34 - 66
                                           3
                                           1
                                           1
                                      02109
*Fleet Street, H.P., Private way, from 55
 Milton Street to 166 Readville Street.
 20
 5
 8
 02136
Fletcher Street, W.R., Public way, from 81
 Montclair Avenue to 909 South Street.
      1 - 129, 2 - 106
                                          20
                                           5
                                           2
                                       02131
      110 - 130
                                          20
                                           6
                                           6
                                           2
                                       02131
*Flint Place, S.B., Private way, from 124
 Marine Road to northerly.
```

Flint Street, Dor., Public way, from 434 Norfolk Street to approximately 416 feet southeasterly at the M.B.T.A. Railroad.

Flood Square, S.B., at the junction of East Broadway, Emerson Street and I Street.

Flora Way, W.R., Public way, from between 380 and 563 South Street to Walter Street between 1200 Centre Street and 2 Weld Street.

Note; this street, passes through the Arnold Arboretum.

Note; formerly Bussey Street.

*Floral Place, H.P., Private way, from 43 Williams Avenue to southwesterly.

Florence Street, W.R., from 415 Hyde Park Avenue to the M.B.T.A. Railroad and after an interval, from 179 Brown Avenue at 2 Blakemore Street to opposite 79 Poplar Street.

Public way, from 179 Brown Avenue at 2 Blakemore Street to opposite 79 Poplar Street.

*Private way, from 415 Hyde Park Avenue to the M.B.T.A. Railroad.

```
1 - 49, 2 - 52, 201 - 231
                                    19
                                    10
                                     5
                                     2
                                 02131
60 - 220, 63 - 195
                                    19
                                    13
                                     5
                                     2
                                02131
From Hyde Park Avenue
                               to
                                   the
M.B.T.A. Railroad.
                                    19
                                    12
                                     6
                                     2
                                02131
```

Wd

Florian Street, W.R., Public way, from 398 Hyde Park Avenue to 25 Southbourne Road.

Florian Way, W.R., Public way, from 37 Florian Street to approximately 300 feet southwesterly.

Florida Street, Dor., Public way, from 336 Ashmont Street to opposite 24 King Street.

```
1 - 39, 2 - 38 16

4

3

7

02124

40 - 134, 43 - 129 16

6

3

7
```

Floyd Street, Dor., Public way, from 986 Blue Hill Avenue to opposite 140 Callender Street.

```
1 - 51, 2 - 58 14
12
4
7
02124
55 - 109, 62 - 110 14
7
02124
```

Follen Street, B.P., Public way, from 86 St. Botolph Street to approximately 266 feet southeasterly at the M.B.T.A. Railroad.

Prec Dist PWD Zip

Forest Hills Square, W.R., at the junction of Morton Street and Washington Street.

Forest Hills Street, W.R., Public way, from near and opposite 113 Morton Street to 3320 Washington Street.

shington Street.	
1 - 31, 2 - 32	11
,	4
	11 5 7 2
	,
	02130
34 - 180, 81 - 245	11
	7
	ϵ
	ϵ
	02130
35 -79	11
33 17	
	6 7 2
	,
	02130
250 - 300, 255 - 399	11
	8
	9
	8 9 2
	02130
At Franklin Park, east side.	12
rit i rankim i ark, cast side.	
	7 7 2
	02130

Forest Hills Entrance Drive, W.R., from the junction of Forest Hills Street and Morton Street to the Jewish War Veterans Drive.

Note; this is a park road, under the care, control and custody of the Boston Parks and Recreation Department.

*Forestvale Road, H.P., Private way, from opposite 9 Lawton Street to 247 Neponset Valley Parkway.

Forsyth Park, Rox., from 114 Fenway to 175 Hemenway Street.

Note; this is a park road, under the care, control and custody of the Boston Parks and Recreation Department.

7/9 7/8

Forsyth Street, Rox., Public way, from 204 Hemenway Street to approximately 1,000 feet south of 416 Huntington Avenue.

Odd 4
9
7
10
02115
Even 4
8
7
10
02115

Forsyth Way, Rox., from Fenway at the rear of 465 Huntington Avenue to near 409 Huntington Avenue.

Note; this is a park road, under the care, control and custody of the Boston Parks and Recreation Department.

Fort Avenue, Rox., Public way, from opposite 111 Centre Street to 143 Highland Street.

Fort Avenue Terrace, Rox., Private way, from opposite 17 Fort Avenue to southwesterly.

Fossdale Road, Dor., Public way, from 30 Beaumont Street to opposite 40 Elmer Road.

Foster Court, B.P., Private way, from opposite 16 Foster Street to southeasterly.

Foster Street, B.P., Public way, from 47 Charter Street to 474 Commercial Street.

```
3
2
1
1
02109
```

Foster Street, Bri., Public way, from 2025 Commonwealth Avenue to opposite 83 Surrey Street.

CCI.	
1 - 125	22
	10
	9
	4
	02135
2 - 44	22
	3
	9
	4
	02135
50 - 134, 133 - 143	22
	9
	9
	4
	02135
147 - 319	22
	8
	9
	4
	02135

Foster Terrace, Bri., Private way, from 114 Foster Street to southeasterly.

Fottler Road, Dor., Public way, from 24 Hazleton Street to 80 Hiawatha Road.

14
8
4
7
02126
18
3
5
7
02126

Foundry Street, S.B., Public way, from Dorchester Avenue opposite Gillette Park to below West Fourth Street between Dorchester Avenue and the Fort Point Channel.

Fountain Place, B.P., Private way, from 424 Hanover Street to northwesterly.

```
1
1
1
02113
```

Fountain Street, Rox., Public way, from 19 Circuit Street to 38 Regent Street.

Wd

Fourth Avenue, Chsn., Public way, from Ninth Street to 149 Thirteenth Street.

*Fourth Street Place, S.B., Private way, from 531 East Fourth Street to southerly.

Fowle Street, W.R., Public way, from opposite 85 Rowe Street to approximately 202 feet southeasterly at the M.B.T.A. Railroad.

Fowler Street, Dor., Public way, from 21 Greenwood Street to 52 McLellan Street.

1 - 25, 2 - 102	14
	6
	4
	3
	02121
31 - 101	14
	2
	4
	3
	02121

Fox Street, Dor., Public way, from 53 Adams Street to 34 Mt. Ida Road.

Odd	15
	3 3 3
	3
	02122
Even	15
	g
	3
	3
	02122

*Fox Point Road, Dor., Private way, from 233 Savin Hill Avenue to 401 William T.

Prec Dist PWD Zip

Morrissey Boulevard.

Francesca Street, W.R., Public way, from 101 Keith Street to 351 Vermont Street.

Francis Street, Rox., Public way, from 733 Huntington Avenue to near 334 Riverway.

nungton Avenue to near 554	4 Kiveiway.
1 - 135, 106 - 120	4
	10
	8
	10
	02115
2 - 52	10
	3
	8
	10
	02115
54 - 94	10
	4
	8
	10
	02115

Francis B. Johnson Square, B.P., at the junction of Stuart Street and Tremont Street.

Francis G. Hanlon Square, Rox., at the junction of Francis Street, Huntington Avenue and Tremont Street.

4/10 3/10

Francis J. Mitchell Bridge, Dor., from near 159 Granite Avenue and crossing over the Neponset River to the Town of Milton.

Note; this bridge, is under the care, control and custody of the D.C.R.

*Francis J. Murray Way, S.B., Private way, from Henry Sterling Square to Dr. Michael Galvin Way and General Lawrence J. Logan Way.

Francis Parkman Drive, W.R., from the Jamaicaway opposite 200 Pond Street to opposite 329 Perkins Street.

Note; this is a park road, under the care, control and custody of the D.C.R.

*Franclaire Drive, W.R., Private way, from 79 Cowing Street to 111 Cowing Street.

Franconia Street, Dor., Public way, from 710 Adams Street to 60 Charlemont Street.

Frankfort Street, E.B., Public way, from 451 Bennington Street to approximately 335 feet southwesterly and after an interval, from a point approximately 255 feet northeast of Neptune Road to Neptune Road and after an interval, from near and opposite 156 Porter Street to 200 Maverick Street.

Note; the portion of Frankfort Street, from a point approximately 300 feet southwest of Neptune Road to Prescott Street, is under the care, control and custody of the MassDOT.

Franklin Avenue, B.P., Public way, from Cornhill to 17 Court Street.

after and interval, from 320 Lincoln Street to

22

9

223 North Harvard Street. 1 - 81, 2

```
WdPrec Dist PWD Zip
                                                                                                   Wd
                   Street
                                                                   Street
 02108
                                                                                         85 - 201, 204
Franklin Court, Dor., Private way, from 322
 Norfolk Avenue to northeasterly.
 9
 2
 7
 02125
                                                                                     2
Franklin Garden, Rox., Private way, from
                                                                                     6
 194 Humboldt Avenue to southeasterly.
                                                                                     1
                                                                                     1
 12
                                                                                     02129
 9
 7
 10
 02120
Franklin Hill Avenue, W.R., Public way, from
 between 86 and 156 American Legion
                                                                                     10
                                                                                     3
 Highway to Harvard Street between Blue Hill
 Avenue and Wilbert Road.
                                                                                     02122
 14
 9
 4
 02124
*Franklin Place, W.R., Private way, from
                                                                                     Dedham Street.
 3892 Washington Street at 6 Brookway Road
                                                                                     18
 to southeasterly.
                                                                                     19
                                                                                     5
 19
                                                                                     8
 7
                                                                                     02136
 6
 2
 02131
                                                                                     northeasterly.
Franklin Square, Bri., at the junction of Fern
 Street and Franklin Street.
                                                                                     18
 22
                                                                                     16
                                                                                     5
 2
 9
                                                                                     8
                                                                                     02136
 4
 02134
Franklin Street, B.P., Public way, from India
 Street at the John F. Fitzgerald Expressway
 Surface Road to opposite 369 Washington
                                                                                     10
                                                                                     4
 Street.
                                                                                     8
                                                                                     10
 3
                                                                                     02115
 6
 1
 02110
Franklin Street, Bri., Public way, from 375
                                                                                     16
 Cambridge Street to 4 Braintree Street and
                                                                                     12
```

```
4
                                      02134
                                         22
                                           1
                                           9
                                           4
                                      02134
Franklin Street, Chsn., Public way, from 132
 High Street to 301 Main Street.
*Franklin Street, Dor., Private way, from
 near 83 Walnut Street to 36 Water Street.
Franklin Street, H.P., from 20 Dedham Street
 to opposite 18 Sunnyside Street.
Public way, from opposite 18 Sunnyside Street
 to 24 Thompson Street.
*Private way, from 23 Thompson Street to 20
Franklin Terrace, H.P., Public way, from 46
 Warren Avenue to approximately 332 feet
Frawley Street, Rox., Public way, from 181
 Hillside Street to 804 Huntington Avenue.
*Frazer Street, Dor., Private way, from 5
 Marsh Street to 200 Milton Street.
 3
 02124
Frazer Street, H.P., Public way, from 13
```

Reddy Avenue to 311 Wood Avenue.

```
18
 15
 5
 8
 02136
Frederick Street, S.B., Public way, from 23
Lark Street to opposite 182 West Ninth Street.
 5
 2
 5
 02127
Frederick Douglass Square, Rox., at the
 junction of Cabot Street, Hammond Street
 and Tremont Street.
 3
 7
 10
 02120
Frederika Street, Dor., Public way, from 440
 Gallivan Boulevard to 280 Minot Street.
 16
 11
 3
 7
 02124
*Fredonia Street, Dor., Private way, from 79
 Westville Street to southeasterly.
 15
 5
 4
 3
 02124
Freeland Street, Dor., Public way, from 63
 Standard Street to approximately 151 feet
 northwest of Eskridge Street.
 18
 1
 4
 02126
Freeman Avenue, W.R., Public way, from
 opposite 171 Grove Street to 5135
 Washington Street.
 20
 3
 6
 6
 02132
Freeman Place, B.P., Private way, from 15
 Beacon Street to northwesterly.
 6
```

```
02108
Freeman Street, Dor., Public way, from 28
 Charles Street to near 33 Faulkner Street.
     1 - 7, 2
                                          15
                                           8
                                           3
                                           3
                                      02122
      18 - 24
                                          16
                                           1
                                           3
                                           3
                                      02122
Freeport Street, Dor., Public way, from 1246
 Dorchester Avenue to 730 William T.
 Morrissey Boulevard and after an interval,
 from opposite 944 William T. Morrissey
 Boulevard to 248 Neponset Avenue.
 Note; the portion of Freeport Street, from 650
 William T. Morrissey Boulevard to 730
 William T. Morrissey Boulevard, is under the
 care, control and custody of the D.C.R.
     1 - 159, 2 - 160
                                          15
                                           6
                                           3
                                           3
                                      02122
     162 - 508, 163 - 519
                                         16
                                          2
                                           3
                                         3/7
                                      02122
     516 - 626
                                         16
                                          10
                                          3
                                           7
                                      02122
     525 - 603
                                         16
                                           7
                                           3
                                           7
                                      02122
Freeport Way, Dor., Public way, from 50
 Freeport Street to approximately 440 feet
 northeasterly.
 15
 6
 3
 3
 02122
Fremont Street, Dor., Public way, from
 opposite 1525 Blue Hill Avenue to 401 River
 Street.
     1 - 69, 50 - 72
                                          18
                                           4
                                           4
                                           7
                                      02126
     2 - 18
                                         18
                                         21
                                           5
```

Frontenac Street, Dor., Public way, from 1158

Blue Hill Avenue to 137 Lucerne Street.

Fulton Place, B.P., Public way, from 149 North Street to approximately 78 feet southeasterly.

1 02109

21

1

8

1

Fulton Street, B.P., Public way, from Cross Street between Commercial Street and North Street to near 3 Lewis Street.

1 02109 Furnival Road, W.R., Public way, from opposite 24 Parkside Drive to 321 Pond Street.

Grange Street.

20 17 6

Street

Wd

G Street, S.B., Public way, from 1406 Columbia Road to opposite 402 East Third Street at

Wd	Prec
Gallups Island, Boston Harbor.	1
Galty Avenue, Dor., Public way, from 60 Mero Avenue to approximately 63 feet southeast of Barna Road.	
02124	
Gannett Street, Rox., Public way, from Gaston Street to opposite 18 Holborn Street.	22 12 67 10

Gage Street, B.P., Public way, from opposite 70 Northampton Street to Trask Street at the rear of 699 Massachusetts Avenue.

8
22

22 1

> 3 2 5

02127

02118

Dorchester Street. 1 - 41, 2 - 44

43 - 165, 46 - 166

Gainsborough Street, B.P., Rox., Public way, from 120 Hemenway Street to approximately 215 feet southeast of St. Botolph Street at the M.B.T.A. Railroad.

87 10

02122

02115

Gallivan Boulevard, Dor., from opposite 981 Morton Street to 415 Neponset Avenue near Neponset Circle.

Note; this boulevard, is under the care, control and custody of the MassDOT.

custody of the MassDO1.	
1 - 121, 2 - 80	17
,	12
	3
	7
	02124
84 - 306, 123 - 281	17
04 - 300, 123 - 201	4
	3
	7
200 407 210 500	02124
299 - 497, 310 - 500	16
	11
	3
	7
	02124
503 - 815	16
	12
	3
	7
	02124
512 - 710	16
	9
	3
	7
	02124
712 - 720	16
	9
	9
	7
	02122
726 - 816	16
	10
	3

02121

Garden Court Street, B.P., Public way, from 7
Fleet Street to 3 North Square.
Odd
3
1
1
02113

Even 02113 1 02113 1 1 1 02113

Garden Street, B.P., Public way, from 240 Cambridge Street to 63 Myrtle Street. 5 48

02114

*Garden Street Arch, B.P., Private way, from 19 Garden Street to westerly. 5 48

02114

Gardena Street, Bri., from 248 Market Street to southeast of 61 Dustin Street.

Public way, from 248 Market Street to 60 Dustin Street.

*Private way, from 61 Dustin Street to southeasterly.

1 - 99, 2 - 100 22 6 9 4 02135 Southeast of Dustin Street. 21 6 9 4 02135

Gardenside Street, W.R., Public way, from 152 Brown Avenue to opposite 80 Sherwood Street.

19 56

02131

Gardner Place, S.B., Private way, from 170 West Broadway to northeasterly.

6
12
5

Wd

Roxbury Street.

Street	WdPrec	Dist PWD Zip	Street	Wd	Prec Dist PWD	Zip
	57 10			General Lawrence J. Logan Way, S.B. way, from opposite 5 Major Mic	chael J.	
02119				O'Connor Way to near 391 Old Colony A		
Gay Head Street, Rox., Public way, from Centre Street to opposite 83 Minden Street	. 10				77 25	
	66 2			02127		
02130				General William H. Devine Way, S.B. way, from 622 Dorchester Avenue to 3		
Gayland Street, Rox., Public way, from op 14 Judson Street to 90 West Cottage Street				Colony Avenue. Odd	7	
02125	3				6 2	
					5	
Gaylord Street, Dor., Public way, from op 21 Chamberlain Street to 369 Wash Street.				Even	02127 7 7	
	14				2	
02124	3				5 02127	
02124						
*Gem Avenue, Bri., Private way, from Academy Hill Road to northwesterly.	n 109 22			Geneva Avenue, Dor., Rox., Public wa 476 Blue Hill Avenue to 213 Park Street. 1 - 111		
	99			1-111	3	
02135	4				4	
) al dam				3 02121	
Gene Street, Dor., Public way, from 48 E Street to opposite 29 Humphreys Street.	7 10			2 - 232	14	
7	3				4	
02125					3 02121	
				135 - 295	14	
					4	
					4 3	
General Casimir Pulaski Skyway, Dor.,					02121	
S.B., from its connection with the Jo Fitzgerald Expressway in the vicini				236 - 294	15	
Massachusetts Avenue and Southampton					2 4	
to its connection with the Sargent Willia					3	
Walsh Memorial Expressway at Neg Circle.	onset			200 204 205 420	02121	
Note; this skyway, is under the care, contr	ol and			300 - 394, 305 - 429	15 5	
custody of the MassDOT.					4	
General Casimir Pulaski Square, S.B.,					3 02122	
junction of Al Zwiercan Way and Boston S				414 - 490	15	
	78 25				8	
					3 3	
02127					02122	
General Heath Square, Rox., at the junct				433 - 489	17	
Heath Street, New Heath Street, Parker and Wensley Street.	Street 10				2 4	
and wensiey street.	76				3	
	10			401 521 402 526	02122	
02130				491 - 531, 492 - 536	16 1	
General Jozef Pilsudski Way, S.B., Publi					3	
from James O'Neill Street to Reverend R A. Burke Street.	ichard 7				7/3	
	62				02122	
02127	5			*Geneva Street, E.B., Private way, fr		
02127				Maverick Street to northeast of 168 Gove	e Street.	

Wd

Prec Dist PWD Zip

Э	u	e	•

19
n 21 Joyce
18
65
8
from 152
8
3
7
10
02119
8
5
7
10
02119
8

George R. Visconti Road, E.B., Public way, from near 184 Bremen Street to near 177 London Street.

Note; this road, runs parallel with the northerly side of the State Highway.

Note: the portion of George R. Visconti Road, from London Street to Paris Street, is under the care, control and custody of the MassDOT.

41 9

6

7

10

02119

02128

George A. Wilson Square, Bri., at the junction of Academy Hill Road and Chestnut Hill Avenue.

Note; also know as Brighton Square. 22

3/9 94

02135

1 Georges Island, Boston Harbor.

Georgetowne Drive, H.P., W.R., from opposite 50 Dedham Parkway to 23 Willers Street. Public way, from 23 Willers Street to

approximately 95 feet southeasterly.

*Private way, from the end of the public way to opposite 50 Dedham Parkway. 18 23 02136

Georgetowne Place, H.P., W.R., Private way, from near 681 Georgetowne Drive to 18 southwesterly. 23 02136

*Private way, from 326 Adams Street to Sturtevant Street between Christopher Street and	02130
Parkman Street. 1 - 79, 2 - 78 16 1 3	Gladeside Avenue, Dor., Public way, from 349 River Street to approximately 85 feet northeast of Donwood Terrace.
7	1 - 111, 2 - 18 18
02122 83 - 101, 84 - 100 16	4 7
2	02126
3 7	24 - 112
02122	$\frac{1}{4}$
*Gifford Place, S.B., Private way, from 16 Ward	7
Street to northeasterly. 7	02126
62 5	Gladeside Terrace, Dor., Public way, from near 68 Gladeside Avenue to approximately 152 feet
02127	westerly. 18
Gilday Street, B.P.	14
Note; see Father Francis J. Gilday Street.	02126
*Gillespie's Lane, Dor., Private way, from 500 River Street to the M.B.T.A. Railroad.	Gladstone Street, E.B., from 10 Walley Street to near and opposite 440 William F. McClellan
14 8	Highway. Public way, from 10 Walley Street to
02126	approximately 508 feet northwest of Breed
Gillette Park, S.B., Private way, from Dorchester	Street.
Avenue between the Fort Point Channel and	*Private way, from the end of the public way to near and opposite 440 William F. McClellan
West Second Street opposite Foundry Street to southeasterly. 6	Highway. 1
12	13 9
02127	02128
	Gleason Street, Dor., Public way, from opposite
Gilman Street, W.R., Public way, from 914 Canterbury Street to 73 Mt. Calvary Road. 18	15 Bradshaw Street to opposite 152 Harvard
75	Street. 14 24
02131	3
Gilmer Street, Dor., Public way, from 96	02121
Wellington Hill Street to 62 Westmore Road. 14 84	Glen Lane, W.R., from near and opposite 640 Blue Hill Avenue to 91 Glen Road. Note; this lane, is within Franklin Park, it is
7 02126	under the care, control and custody of the
Gilmore Bridge, Chsn., Cambridge.	Boston Parks and Recreation Department. 12
Note; see John F. Gilmore Bridge.	2
Gilmore Terrace, W.R., Public way, from 221	02130
Park Street to approximately 200 feet	Glen Road, W.R., Public way, from Glen Lane
southwesterly. 20	within Franklin Park to 3346 Washington Street.
6	7 62
02132	02130
Ginita Street, Dor., Public way, from 373 Centre	
Street to approximately 171 feet southeasterly.	Glen Street, Dor., Public way, from 34 Glendale Street to 19 Trull Street. 15
5 37	13
02122	02125
Glade Avenue, W.R., Public way, from 79 Glen Road to approximately 358 feet southwesterly.	Glenarm Street, Dor., Public way, from 408 Seaver Street to 139 Washington Street.
11	1 - 35, 26 - 34
7 62	6

1	Street	WdPrec	Dist PWD Zip	Street	Wd	Prec Dist PWD	Zip
2-22 14 4 4 60172 4 4 60172 4 4 60172 4 6 6 6 6 6 6 6 6 6 6 6 6 6 6 6 6 6 6 6		4			80 - 220, 85 - 215	20	
2-22 14							
4 Glenham Street, W.R. Public way, from 10	2 - 22						
Glenham Street, Rox. Public way, from 10	2 - 22				0.		
Openation					Clenham Street WR Public way	from	
OFForeign Wars Parkway at 543 Baker Street. 20		_					
Holborn Street to approximately 200 feet northeasterly.						et. 20	
12					6		
Glenhaven Road, W.R., Public way, from 2335 Centre Street to 18 Jayce Kilmer Road. 20 Centre Street, Dar., Public way, from 37 Date Centre Street, Dar., Public way, from 18 Centre Street, Dar., Public way, from 18 Centre Street, Dar., Public way, from 18 Centre Street to 486 Poplar Street 15 Centre Street, Dar., Public way, from 18 Centre Street to 486 Poplar Street Centre Street to 581 Marks Road Centre Street to 581 Marks Road Centre Street to 486 Poplar Street Centre Street to 486 Poplar Street Centre Street to 581 Marks Road Centre Street to 486 Poplar Street Centre Street to 581 Marks Road Centre Street to 486 Poplar Street Centre Street to 486 Poplar Street Centre Street Street Street Centre Street Street Centre Street Street Centre Street Street Centre Street						O	
Centre Street to 18 Joyce Kilmer Road 20	•				Clenhaven Road WR Public way from	2335	
Clenburnic Road, W.R. Public way, from opposite 7 Burnside Avenue to 35 Cerdan Avenue.	02121	10					
Option Pariside Avenue to 35 Cerdan Avenue. 60							
Clenhill Road, Dor., Public way, from 35						6	
Tiverton Road to approximately 375 feet southwest of 25 Doone Avenue. 18 Glencliff Road, W.R., Public way, from 37 Dale Street to 496 Poplar Street. 18 22 5 8 02131 Glencoe Street, Bri., Public way, from 182 North Beacon Street to approximately 175 feet westerly. 49 Glencoe Street, Bri., Public way, from 182 North Beacon Street to approximately 175 feet westerly. 49 Glencoe Street to all Elmira Street. 22 Glencoe Street to 181 Lake Street. 31 Glencoe Street to 61 Hancock Street. 15 Glencoe Street, Dor., Public way, from 78 Bird 4 Street to 61 Hancock Street. 15 Glendon Street, EB., Public way, from par 255 Condor Street to 280 East Eagle Street. 1 Glendon Street to 280 East Eagle Street. 1 Glendower Road, W.R., Public way, from 314 Kittredge Street to 485 Poplar Street. 18 Glendower Road, W.R., Public way, from 8 Glendonever Road, W.R., Public way, from 8 Glencoe Road, W.R., Public way, from 8 Glencoe Road, W.R., Public way, from 65 Glencoe Road, W.R., Publi							
Southwest of 25 Done Avenue. 18 14 14 15 14 15 15 16 16 16 16 16 16							
Clenchiff Road, W.R., Public way, from 37 Dale Street to 496 Poplar Street.	02121	6					
Street to 496 Poplar Street.							
S S 8 Glenley Terrace, Bri., Public way, from 60 Brayton Road to approximately 525 Seet westerly. 22 49					02126	7	
Social Street Social Stree	Street to 470 Foplar Street.						
Section Sect							
Beacon Street to approximately 175 feet southwest of 31 Elmira Street. 1 - 75, 2 - 76	02131						
Southwest of 31 Elmira Street. 1 - 75, 2 - 76 2							
Clenmont Road, Bri., Public way, from 143 Foster Street to 181 Lake Street. 1 - 23 22 1 - 23 22 1 - 23 22 1 - 23 22 1 - 23 22		175 feet			02135	4	
Glendor Road, Br., Public way, from 143 Foster Street to 181 Lake Street. 1 - 23		22				1.10	
1 - 23 22					Glenmont Road, Bri., Public Way, from Foster Street to 181 Lake Street	143	
79 - 91, 80 - 92 22 3 9 102135 9 102135 2 - 70, 27 - 69 22 22 3 64 62 - 70, 27 - 69 22 63 64 62 - 70, 27 - 69 62 - 70, 27 - 69 63 - 7 64 64 65 - 7 66 - 7 67 68 - 7 69 - 7							
Second Street to 280 East Eagle Street. 18 10 18 16 19 19 16 16 19 19 16 16		=					
Q2135 Q2125 Q2135 Q2125 Q2126 Q212	79 - 91, 80 - 92						
O2135 8 9 9 9 9 9 9 9 9 9							
Street to 61 Hancock Street. 15 02135 02135 02135 02135 02135 02135 02135 02135 02135 02135 02135 02135 02135 02135 02135 02135 02125 02126					2 - 70, 27 - 69		
Street to 61 Hancock Street. 15 02135		02135					
*Glenmore Street, Dor., Private way, from 18 Glendon Street, E.B., Public way, from near 255 Condor Street to 280 East Eagle Street. 91 92128 Glendower Road, W.R., Public way, from 314 Kittredge Street to 485 Poplar Street. 18 10 5 02131 Glenellen Road, W.R., Public way, from 8 Glenhaven Road to 185 Stimson Street. 1 - 55, 4 - 78 20 Glenellen Road, W.R., Public way, from 8 Glenhaven Road to 185 Stimson Street. 1 - 55, 4 - 78 16 6 02132 *Glenwale Street, Dor., Private way, from 18 Groveland Street, Dor., Private way, from 18 Groveland Street, Dor., Private way, from 18 Glenrose Road, Dor., Public way, from 519 Adams Street to 55 St. Marks Road. 16 43 7 62124 61 62132 *Glenside Avenue, W.R., Public way, from 65 Glen Road to approximately 355 feet southwesterly. 11 76 02130 Glenvale Terrace, W.R., Public way, from opposite 9 Chestnut Square to 239 Lamartine Street. 19 46 02132							
3	Street to 61 Hancock Street.				0.	2135	
Clendon Street, E.B., Public way, from near 255 Condor Street to 280 East Eagle Street.					*Glenmore Street, Dor., Private way, from	n 18	
Condor Street, E.B., Public way, from near 255 Condor Street to 280 East Eagle Street.	02125				Groveland Street to 5 Standard Street.		
October Street to 280 East Eagle Street.	Glendon Street, E.B., Public way, from	near 255					
O2128 Glenrose Road, Dor., Public way, from 519	Condor Street to 280 East Eagle Street.				02126	,	
O2128					Glenrose Road. Dor. Public way from	519	
Colorado N.R., Public way, from 314 10 10 10 10 10 10 10	02128					16	
Kittredge Street to 485 Poplar Street. 18 10 5 6 6 02131 Glenside Avenue, W.R., Public way, from 65 Glen Road to approximately 355 feet southwesterly. 11 76 Glenellen Road, W.R., Public way, from 8 Glenhaven Road to 185 Stimson Street. 1 - 55, 4 - 78 20 Glenvale Terrace, W.R., Public way, from opposite 9 Chestnut Square to 239 Lamartine Street. 19 6 6 7 6 7 6 7 6 7 6 7 7 6 7 7 7 7 7 7	Glendower Road, W.R., Public way, f	From 314					
Glenside Avenue, W.R., Public way, from 65 Glen Road to approximately 355 feet southwesterly. Glenellen Road, W.R., Public way, from 8 Glenhaven Road to 185 Stimson Street. 1 - 55, 4 - 78 20 Glenvale Terrace, W.R., Public way, from opposite 9 Chestnut Square to 239 Lamartine Street. 19 6 6 76 8 19 6 9 19 6 19		18			02124	/	
O2131 Glen Road to approximately 355 feet southwesterly.	5				Glenside Avenue WR Public way from	n 65	
Clenellen Road, W.R., Public way, from 8 O2130		Ü					
Glenellen Road, W.R., Public way, from 8 02130 Glenhaven Road to 185 Stimson Street. 20 1 - 55, 4 - 78 20 6 Opposite							
Glenellen Road, W.R., Public way, from 8 Glenhaven Road to 185 Stimson Street. 02130 1 - 55, 4 - 78 20 6 Opposite 9 Chestnut Square to 239 Lamartine Street. 19 6 Opposite 9 Chestnut Square to 239 Lamartine Street. 19 6 Opposite 9 Chestnut Square to 239 Lamartine Street. 20 10 Opposite 9 Chestnut Square to 239 Lamartine Street. 20 20 Opposite 9 Chestnut Square to 239 Lamartine Street. 20 20 Opposite 9 Chestnut Square to 239 Lamartine Street. 20							
1 - 55, 4 - 78 20 16 0 posite 9 Chestnut Square to 239 Lamartine Street. 19 6 02132 Glenvale Terrace, W.R., Public way, from opposite 9 Chestnut Square to 239 Lamartine Street. 20 46 22		from 8			02130	_	
16 opposite 9 Chestnut Square to 239 Lamartine 6 Street. 19 6 46 02132 2		20			Glenvale Terrace, W.R Public way	from	
6 02132 46 2	•	16			opposite 9 Chestnut Square to 239 Lama	rtine	
02132					Street.		
					02130		

Dorchester Street to 209 D Street and after an

Street	WdPrec	Dist PWD Zip	Street	Wd	Pred
Glenville Avenue , Bri., Public way, Allston Street to 179 Harvard Avenue. 1 - 33, 2 - 36	from 114 21			*Glines Avenue, W.R., Private way, fi School Street to southwesterly.	11
1 - 33, 2 - 30	5 9			02119	57 2
37 - 137, 38 - 132	4 02134 21 7 9			Gloria Road, W.R., Public way, from Centre Street to approximately 37 southeasterly.	
	4 02134			02132	2
*Glenville Terrace, Bri., Private way, Harvard Avenue to approximately				Gloucester Street, B.P., from Back Street Boylston Street. Public way, from 401 Beacon Street	
northeasterly.	21 59 4			Boylston Street. *Private way, from Back Street to 401	
02134	4			Street. 1 - 51	5
Glenway Street, Dor., Public way, fron 640 and 682 Blue Hill Avenue to opp Harvard Street.					8 8 1
1 - 127, 48 - 70	14 6 4			2 - 52	02115 5 9
2 - 44	3 02121 14				8 1 02115
	3 4 3 02121			Glover Court, S.B., Public way, from Woodward Street to approximately 18 southwesterly.	
74 - 194, 131 - 195	14 2 4			02127	62 5
Glenwood Avenue, H.P., Public way,				*Glover Place, Dor., Private way, from Church Street to northeasterly.	om 64 15 43
Washington Street to 858 Truman Par after an interval, from Glenwood Footway at the Neponset River Reser	Avenue rvation to			02122	3
approximately 150 feet northwest of Street at the M.B.T.A. Railroad. 1 - 115, 2 - 120	18 18 5			*Goddard Street, Bri., Private way, fr Seattle Street to approximately 12 southwesterly.	7 feet 22 19
	8 02136			02134	4
127 - 155, 132 - 148	18 17 5 8			Goethe Street, W.R., Public way, from Schiller Road to Boston and Dedham Bouline.	oundary 20
Glenwood Avenue Footway, H.P., Pu	02136			6 02132	15 6
from 54 Glenwood Avenue at the River Reservation to opposite 858 Parkway.	Neponset			Goff Street, H.P., from 5 Asheville Road Sherrin Street. Public way, from 141 Sherrin Street	
5	18 8			Lodgehill Road. *Private way, from 50 Lodgehill Road	
02136 Glide Street, Dor., Public way, from	99 Minot			Asheville Road.	18 22
Street to 51 Oakton Avenue.	16 93			5 02136	8
02122	7			Gold Street, S.B., Public way, from	n 137

Street	WdPrec	Dist PWD Zip	Street	Wd	Prec Dist PWD	Zip
interval, from 50 B Street to the Sout	h Boston				56	
Haul Road. 1 - 53, 2 - 50	6			02130	2	
	1 2			Goodridge Alley, B.P., Private way, from		
	5			Charter Street to northeasterly.	3 21	
151 - 239, 152 - 238	02127 6				1	
,	3			02113		
	2 5			Goodridge Court, B.P., Private way, fr Goodridge Alley to northwesterly.	rom 3	
241 297 244 297	02127			Goodings They to nothing sterry.	21	
241 - 287, 244 - 286	7 4			02113	1	
	2 5			Goodway Road, W.R., Public way, from	87	
	02127			Bourne Street to 99 Florian Street.	19	
*Goldfinch Court, W.R., Private w	av from			6	12 2	
West Main Street at Deering Road to W Street at Field Sparrow Way.				02130	-	
Street at Field Sparrow way.	84			*Goodwin Court, S.B., Private way, from		
02126	7			Ward Street at Preble Street to northeasterly.	7 62	
				02127	5	
*Goldsmith Place, W.R., Private way, Centre Street to southeasterly.	from 526 19			02127		
Canala Successor to sommensus.	46			Goodwin Place, B.P., Private way, from Revere Street to northerly.	73 5	
02130	2			,	48	
Goldsmith Street, W.R., Public way, f	From 828			02114	1	
Centre Street to between 47 and 60 S Street.				Gordon Avenue, H.P., from near 1319 Ri	ver	
1 - 13, 2 - 46	19 9 6			Street to northwesterly. Public way, from near 1319 River Street approximately 140 feet northwest of Hor Street.		
	2 02130			*Private way, from the end of the public way	v to	
45 - 51, 48 - 50	11			northwesterly.	18	
	9 6			5	12 8	
	2 02130			02136		
Goodale Road, Dor., Public way, from				*Gordon Place, Dor., Private way, from near		
1215 and 1243 Blue Hill Avenue				Leonard Street to northwesterly.	15 63	
Wellington Hill Street.	14 14			02122	3	
4	7			02122	127	
02126 Goodenough Street, Bri., Public way, 1	from 290			Gordon Street, Bri., Public way, from 14 Commonwealth Avenue to 58 North Bear Street.		
North Beacon Street to approximately southeast of 5 Barker Street.				1 - 47, 2 - 44	21	
1 - 43	22 11				9	
	9 4				134	
2 100 52 105	02135			48 - 98	21 7	
2 - 108, 53 - 105	22 12				9 4	
	9				134	
	4 02135			51 - 107	21	
Goodrich Road, W.R., Public way, f	From 579				9	
Centre Street to approximately a northwesterly.				02	4 135	

Gordon Street, W.R., Public way, from near and opposite 500 Amory Street to Elm Street at 2	9 02128
Everett Street. 19	Governor Eustis Square, Rox., at the junction of
02130	Eustis Street and Harrison Avenue. 8 47
Gore Street, Rox., Public way, from 716 Parker	02119
Street to 30 Terrace Street. 10 58 10 02120	Governor Shirley Square, Rox., at the junction of Dudley Street, Dunmore Street and Hampden Street.
Gorham Street, Bri., Public way, from opposite 42 Brainerd Road to 1284 Commonwealth Avenue. 21	02119
59 4 02134	*Grace Court, S.B., Private way, from 788 East Third Street to northerly. 6
	5
*Gould Street, Bri., Private way, from 99 Litchfield Street to Telford Street.	02127
1 - 10 22 2 9	Grace Street, Dor., Public way, from 18 Roslin Street to 15 Walton Street. 17 94
4 02135	02124
11 - 20 22 5 9 4	Grafton Street, Dor., Public way, from 22 Buttonwood Street to 908 Dorchester Avenue. 13 73 3
02135	02125
Gould Street, W.R., from 59 Belle Avenue to 276 Spring Street. Public way, from 276 Spring Street to approximately 152 feet southeast of Laurie Avenue.	*Graham Court, Dor., Private way, from Enterprise Street at the rear of 68 Willow Court to northwesterly. 7 82
*Private way, from the end of the public way to	02125
59 Belle Avenue. 20 16 6 02132	Graham Terrace, W.R., Public way, from 20 Maple Street to approximately 198 feet southwesterly. 20
Gouldville Terrace, Dor., Public way, from opposite 92 Brook Avenue to approximately 235 feet southwesterly.	6 02132
11 3	Grampian Way, Dor., Public way, from 144 Savin Hill Avenue to 184 Savin Hill Avenue. 13
O2125 Gove Street, E.B., Public way, from 89 Meridian	3 02125
Street to Reverend Anthony Ciao Footway and from Reverend Anthony Ciao Footway to approximately 80 feet southeast of Geneva Street.	Granada Avenue, W.R., Public way, from opposite 39 Ethel Street to 181 Metropolitan Avenue.
1 - 47, 2 - 66	5 02131
9 02128 51 - 63 1 3	Granada Park, W.R., Public way, from 46 School Street to approximately 438 feet southwesterly. 11 57
9	02119
67 - 199, 68 - 200 1 2 1	Granby Street, B.P., Public way, from Back Street to 675 Commonwealth Avenue.

Street	WdPrec	Dist PWD Zip	Street	Wd	Prec Dist PWD	Zip
Odd	5 10 8 1			*Grant Road, Dor., Private way, from Rosseter Street to southwesterly.	14 44	
Even	02215 21 2 8			02121 Grant Street, Dor., Public way, from 31 Cresc Avenue to 20 Harbor View Street.	13	
	1 02215			02125	73 3	
Grandview Street, W.R., Public way, 2 Beech Street to approximately 2 southwesterly.				*Grant's Court, Chsn., Private way, from North Mead Street to southeasterly.	2	
5 02131	6			02129	51	
Granfield Avenue, W.R., Public was Fawndale Road to opposite 4085 Was Street.	ashington 19 13			Grantley Street, H.P., Public way, from 1-Hyde Park Avenue to the Neponset Ri Reservation.		
5 02131	2			5 02136	2	
Granger Street, Dor., Public way, Clayton Street to opposite 31 Duncan S Odd				Granville Street, Dor., Public way, from oppo 472 Gallivan Boulevard to 80 Milton Street.		
	3 3			02124		
Even	02122 15 6			Grassmere Road, H.P., Public way, from Deforest Street to 60 Hallron Street.	73 18 22	
	3 3 02122			5 02136	8	
Granite Avenue, Dor., Public way, f Gallivan Boulevard to the Boston an Boundary Line.	rom 497			Gravel Lane, Chsn., Private way, from Harvard Square to 18 Main Street.	25 2 11 1	
Note; the portion of Granite Avenue Milton Street to the Boston and Boundary Line, is under the care, co- custody of the MassDOT.	Milton			02129 Gray Street, B.P., Public way, from 40 Berke Street to 35 Clarendon Street.		
1 - 165, 2 - 172	16 12 3			02116	12	
At the Neponset River.	7 02124 17			Grayfield Avenue, W.R., Public way, from Corey Street to opposite 182 Mt. Vernon Stre		
	13 3 7			12	66	
	02124			02132 Grayson Street, Dor., Public way, from betw		
*Grant Place, Dor., Private way, from Washington Street to northwesterly.	17 43			607 and 625 Gallivan Boulevard to 176 Mil Street.	16 12	
02124	7			3 02124	7	
*Grant Place, H.P., Private way, fre Hyde Park Avenue to Providence Street	. 18			Greaton Road, W.R., Public way, from 1 Centre Street to 528 Weld Street. 1 - 61, 2 - 60	721 20	
5 02136	13 8			02	7 6 6 132	

Street	WdPrec	Dist PWD Zip	Street	Wd	Prec
62 - 152, 63 - 149	20 19 6 6 02132			75 - 117, 92 - 114	3 02124 17 3 4
Green Street, Chsn., Public way, Bunker Hill Street to 169 Main Street 1 - 17				Greenbrook Road, H.P., Public way, fro Austin Street to 8 Chestnut Street.	3 02124 om 22 18 12
2 - 56	1 02129 2 3 1			5 02136 Greendale Road, Dor., Public way, fro Courtland Road to opposite 159 Wellingto Street and at the rear of 663 Morton Street.	2 om 22 on Hill
21 - 57	1 02129 2 5			4 02126 Greenfield Road, Dor., Public way, from	14 7 m 627
61 - 91, 64 - 98	1 02129 2 4 1			Cummins Highway at Weybosset Stre Greenfield Road Footway at and unde M.B.T.A. Railroad. 57 - 145	
Green Street, W.R., Public way, from Street to 3345 Washington Street. 1 - 141, 2 - 140	02129 640 Centre 19 6 6			62 - 86	8 02126 18 5 5
147 - 217	2 02130 11 7 6 2			92 - 210, 149 - 207	02126 18 6 5 8 02126
154 - 210	02130 11 6 6 2 02130			Greenfield Road Footway, Dor., Public from opposite 57 Greenfield Road to Hollingsworth Street. Note; this street, runs parallel, with the portion of Rector Road, as it exits, from the tracks of the M.B.T.A. Railroad	o 129 private under
Greenbaum Street, S.B., Public Dorchester Avenue opposite 1 West to opposite 71 Foundry Street.				Hollingsworth Street. 02126	18 44 8
02127	5			Greenhalge Street, Dor., Public way, from Columbia Road to 47 Roseclair Street.	m 764 7
Greenbrier Street, Dor., Public way, 23 Bowdoin Street to opposite 388 Pa 1 - 29, 2 - 28	rk Street. 15 5 4			02125 Greenheys Street, Dor., Public way, from Magnolia Street to opposite 21 Mascoma S	92 3 m 233
33 - 67	3 02124 17 1 4			1 02121 Green Hill Street, Dor., from 40 Mill Str	14 43
34 - 90	3 02124 17 2 4			easterly. Public way, from 40 Mill Street to 14 Bl Street.	

Dist PWD Zip

02113
m 18
19
66
2
m 638 ng 32 19 66 2

02130

02125

02125

Sirect	wui i et
Greenwood Square, H.P., at the junction Central Avenue, Greenwood Aven Metropolitan Avenue and Westminster Street	nue,
5 02136	8
Greenwood Street, Dor., Public way, fi opposite 15 Erie Street to 139 Harvard Street 1 - 23	
1 - 23	6 4 3
2 - 150, 25 - 149	121 14 2 4 3
02	121
Gretter Road, W.R., Public way, from 34 Mo Road to 237 Weld Street.	20
02131	66 6
*Grew Avenue, H.P., W.R., Private way, fi	rom
1084 Canterbury Street to southwest of Mansur Street.	51 18 95 8
02131	o
Grew Hill Road, W.R., Public way, from Alpheus Road to opposite 4 Jeffers Street.	18 22
5 02131	8
Greycliff Road, Bri., Public way, from 2 Commonwealth Avenue to 289 Foster Street.	22 89
02135	1
Greylock Road, Bri., Public way, from Allston Street to 43 Glenville Avenue.	80 21 79
02134	1
Greymere Road, Bri., Public way, from Washington Street to approximately 328 southwesterly.	
9 02135	1
Gridley Street, B.P., Public way, from 117 E. Street to 169 Purchase Street.	3 61 1
02110	1
Grieco Terrace, E.B. Note; see Anthony J. Grieco Terrace.	
*Griffin Court, Dor., Private way, from Clayton Street to approximately 80 southeasterly.	38 feet 15 63

02122	3
Griggs Place, Bri., Private way, from 47 A	llston
Street to Higgins Street. Odd	21
	6 9
	4 02134
Even	21
	9
	4 02134
Griggs Street , Bri., Public way, from 59 Bra Road to 1302 Commonwealth Avenue.	ainerd 21 59 4
02134	7
Grimes Street, S.B., Public way, from 184 Eighth Street to 179 West Seventh Street.	West 6 22 5
02127	3
Groom Street, Dor., Public way, from op 19 Hillsboro Street to 21 Humphreys Stree	
7 02125	3
Grotto Glen Road, Rox., from 49 Day Str northwesterly.	
Public way, from 49 Day Street to approxin 261 feet northwesterly.	nately
*Private way, from the end of the public v northwesterly.	vay to 10 88
02130	10
	51
*Grouse Street, W.R., Private way, fro Heron Street to 4895 Washington Street.	m 51 20 10
6 02132	6
Grove Place, B.P., Private way, from 17 Street to westerly.	Grove 5 48
02114	1
Grove Road, W.R., Private way, from 203 Street to 30 Overlook Road.	20
02132	56 6
Grove Square, B.P., Public way, from 108 N Street to approximately 58 feet southerly.	Myrtle 5 48 1
02114	210
Grove Street, B.P., Public way, from Cambridge Street to 109 Myrtle Street.	310 5 48

	Street wurtet	Distr w D Zip Street	vv u	riec Distr wD	Zդ
	1			20	
02114			7	66	
and opposite 23	V.R., Public way, from between 83 and 2403 Centre Street to the		02131		
	ham Boundary Line.		Guest Street, Bri., Public way, from		
1 - 381	20		Street to opposite 135 Market Street.	22	
	15 6			59 4	
	6		02135	4	
	02132				
2 - 56	20		Guild Row, Rox., Public way, from 6 Mai		
	5		Boulevard to opposite 2430 Washington		
	6			95 7	
	6		10	/	
(2, 202	02132		02119		
62 - 382	20				
	3 6		Guild Street, Rox., Public way, from 46 I		
	6		Avenue to opposite 2574 Washington Str		
	02132			57 10	
			02119	10	
*Grove Terrace	e, W.R., Private way, from 63				
Grove Street to			Guilford Street, Bri., Public way,		
	15		Pomeroy Street to 21 Saunders Street.	21	
6	6			69 4	
02132			02134	4	
Groveland Stre	eet, Dor., Public way, from				
opposite 233 N	Manchester Street to 139 River		Gurney Street, Rox., Public way, fro		
Street.			Parker Street to Station Street oppos		
Odd	17		Halleck Street and also to near 1427 Street.	remont	
	14		Note; this street, goes in two of	lifferent	
	3 7		directions, one to Station Street and		
	02126		Tremont Street.	9	
Even	18			47	
	1			10	
	4		02120		
	7		Gustin Street, S.B., Public way, from 2	220 Old	
	02126		Colony Avenue to approximately 1		
Grovenor Road	, W.R., Public way, from 615		northeasterly.		
Centre Street to			Note; there is a branch to Gustin Street		
	56		point approximately 32 feet southeast		
	2		Colony Avenue to approximately		
02130			southeasterly.	7 52	
Grover Avenue	, W.R., Private way, from 71			5	
Wyvern Street to			02127	3	
•	12			_	
6	2		Gwinnett Street, H.P., Public way, from		
02131			Marston Street to near 193 West Street.	18 22	
Guernsey Stree	et, W.R., Public way, from		5	8	
	Centre Street to 24 Colbert Street.		02136	· ·	

 $\mathbf{W}\mathbf{d}$

Prec Dist PWD Zip

Street

Wd

Street	WdPrec	Dist PWD Zip	Street	Wd	Prec Dist PWD	Zip
H Street, S.B., Public way, from 1482 Road to opposite 462 East First Street.	Columbia			Line.	2 71	
1 - 29, 2 - 56	6 5			02129	1	
41 - 71, 60 - 84	2 5 02127 6			Hadwin Way, W.R., Public way, from Harding Road to between 580 and 598 Hypark Avenue.		
	4 2				6	
	5 02127			02131		
94 - 138	6 6			Hagar Street, W.R., Public way, from 11 E Street to 16 Thomas Street.	19 86	
	2 5			02130	2	
95 - 209	02127 7			Halborn Street, Dor., Public way, from		
	3 2 5			Delhi Street to 181 West Selden Street.	19 24 7	
146 - 210	02127			02126		
140 - 210	7 2 2 5 02127			Hale Street, H.P., from 103 Gordon Avenue the Stony Brook Reservation.Public way, from 103 Gordon Avenue to Emistreet.		
*H Street Place, S.B., Private way, fi				*Private way, from Emmet Street to the Sto Brook Reservation.	18	
Street to westerly.	6 42			5 02136	12 8	
02127	5			Haley Street, Rox., Public way, from opposit	· 4	
Hackensack Circle, W.R., Public w opposite 69 Hackensack Road to appre 295 feet southeasterly.				Dennison Street to 160 Harrishof Street.	11 37 10	
293 feet southeasterry.	66			02119	10	
02167	6			Half Moon Place, B.P., Private way, from 2 Franklin Street to opposite 85 Wendell Street.	. 3	
Hackensack Court, W.R., Public way, Hackensack Road to approximately	350 feet			02110	61 1	
southeasterly.	20 66			02110	16	
02167	6			Half Moon Street, Dor., Public way, from Lingard Street to 65 Magnolia Street.	13 47	
Hackensack Road, W.R., Public way Crehore Road to the Boston and				02125	3	
Boundary Line.	20 66 6			Halford Road, W.R., Public way, from Church Street to 87 Theodore Parker Road.	88 20 19	
02167				6	6	
Hackensack Terrace, W.R., Public way Hackensack Road to approximately southerly.				02132 Halifax Street, W.R., Public way, from oppo 15 Pond View Avenue to 409 South Hunting Avenue.	ton 19	
02167	O				36 2	
Hadassah Way, B.P., Public way, f Boylston Street to opposite 10 Park Pla				02130		
02116	12			*Hall Place, S.B., Private way, from 645 E Fifth Street to southerly.	East 6 62	
	25 Dorlean			22425	5	
Hadley Street, Chsn., Public way, from Street to the Boston and Somerville				02127		

Neponset Valley Parkway to 16 Stanbro Street and after an interval, from 14 Parkson Street to approximately 240 feet southwest of 47

~				
	+	n	a	

Street to 146 South Street.

Hall Street, W.R., Public way, from 53 Boynton

WdPrec Dist PWD Zip S	Street
-----------------------	--------

Street to 146 South Street.	11
	10
6	2
02130	
Hallam Street, Dor., Public way, from	n opposite
26 Auckland Street to 1064 Dorchester	Avenue.
	13
9	33
02125	
02125	
Halleck Street, Rox., Public way, from	n Prantice
Street between Mindoro Street and Par	
to Station Street between Mindoro S	
Parker Street.	9
Tamer Succe.	47
	10
02120	
Hallet Street Dor Public way from	12 Minot
Hallet Street, Dor., Public way, from Street to approximately 214 feet south	
Hill Top Street at the Southeast Express	
1 - 35	sway. 16
1 55	9
	3
	7
	02122
2 - 30	16
	10
	3
	7
	02122
34 - 72, 37 - 151	16
	12
	3
	7
	02124
Hallet-Davis Street, Dor., from 1 Hill 7	Γop Street
to opposite 24 Marsh Street.	
Public way, from 1 Hill Top Street to 2	04 Milton
Street.	
*Private way, from opposite 24 Marsh	Street to
204 Milton Street.	16
	12
3	7
02124	
Halliday Street, W.R., Public way, from	n hetween
149 and 167 Bourne Street to between	
100 Neponset Avenue.	19
1	12
6	2
02131	
4	
*Halloway Street, Rox., Private w	
Alliance Way to Amory Street.	11
	46
02110	2
02119	
Hallowell Street, Dor., Public way,	from 744
Cummins Highway to approximately northeast of 2 Newcastle Street.	
Cummins Highway to approximately	166 feet

Street	WdPrec	Dist PWD Zip	Street	Wd	Prec Dist PWD	Zip
Millstone Road.	18				1	
5	20 8			59 - 77 and the State House.)2114 5	
02136	O			37 // and the state House.	3	
Hamlet Street, Dor., Public way, from 33	Belden				8 1	
Street to 622 Columbia Road.	7 10)2114	
7	3			Hancock Street, Chsn., Public way, from 61	Elm	
02125				Street to 77 Green Street.	2	
Hamlin Street, S.B., Public way, from					41 1	
Columbia Road to 467 East Eighth Street.	7 32			02129		
02127	5			Hancock Street, Dor., Public way, from Columbia Road to 1245 Dorchester Avenue		
Hammond Street, B.P., Rox., Public wa	v. from			1 - 21, 2 - 92	13	
Shawmut Avenue between Kendall Stre	eet and				5 7	
Windsor Street to 958 Tremont Street.	9 37				3	
	1			27 - 83)2125 15	
02120					1	
					3	
Hampden Street, B.P., Rox., Public way	, from				02125	
850 Albany Street to opposite 385 Street.	Dudley			85 - 319, 240 -296	15 4	
1 - 191, 2 - 182	8				3	
	3				3)2125	
	10			96 - 218	13	
199 209 102 207	02119				6 3	
188 - 208, 193 - 207	8 7				3	
	7)2125	
	10 02119			Hancock Street Stairs., Dor., Public way, 58 Downer Avenue to 134 Hancock Street.	13	
Hampstead Footway, W.R., Public way, f Hampstead Road to 185 South Street.	rom 15 11				63 3	
Trampstead Road to 183 South Street.	10			02125		
6 02130	2			Hanlon Square, Rox. Note; see Francis G. Hanlon Square.		
Hampstead Lane, W.R., Public way, fr				Hannon Street, Dor., Public way, from	854	
Hampstead Road to 56 Hampstead Road.	11 10			Morton Street to 368 Norfolk Street.	14	
6	2				54 7	
02130				02124		
Hampstead Road, W.R., Public way, from Arborway to approximately 173 feet not				Hano Street, Bri., Public way, from betwee		
of Hampstead Lane.	11			and 120 Braintree Street to 461 Camb	ridge 22	
6	10 2				29	
02130	2			02134	4	
Hancock Square, Chsn., at the junction o				Hanover Avenue, B.P., Public way, from	. 421	
Street, Main Street and Tibbett's Town W	ay. 2 61			Hanover Street to 372 North Street.	3	
02120	1				11 1	
02129				02109		
Hancock Street, B.P., Public way, fro Cambridge Street to 31 Mt. Vernon Street				Hanover Place, B.P., Private way, from		
1 - 57, 2 - 40	3			Hanover Street to northwesterly.	3 31	
	6 1			00110	1	
	1			02113		

Street	warrec	Dist PWD Zip	Street	wa	Prec Dist PW
Hanover Street, B.P., Public wa Street between North Street and				Drive.	13 33
to approximately 213 feet n Commercial Street.				02125	3
139 - 153, 140 - 158	3 6 1			*Harbor Shore Drive, S.B., Privat Northern Avenue to approximate	
	02108			northeasterly and southeasterly.	6 12
155 - 209, 160 - 196	3 3 1			02210	5
	1 02108			Harborview Lane, S.B., from Cong Northern Avenue.	
198 - 352, 211 - 357	3 3			Note; this lane, is under the care custody of the M.P.A.	6 12
	1 1 02113			02210	5
354 - 464, 361 - 445	3 1 1			Harbor View Street, Dor., Public w Dorchester Avenue to opposite Street.	
453 - 541, 466 - 500	02113 3			Odd	13 8 3
	2 1 1				3 02125
	02113			Even	13 7 3
Hansborough Street, Dor., Pt 1071 Blue Hill Avenue to 468 H					3 02125
4 02124 Hansford Street, Rox., Pub	7 lie way from			Harcourt Street, B.P., Public way, fi Huntington Avenue to approximat southeast of 38 St. Botolph St	ely 266 feet
opposite 150 Warren Street t 155 feet westerly.				M.B.T.A. Railroad.	4 22 1
02119	10			Harding Road, W.R., from 290) Cummins
Hanson Street, B.P., Public Shawmut Avenue to 540 Tremo				Highway to approximately 360 fe southeast of 10 Stella Road. Public way, from 290 Cummins Hig Stella Road.	
02118 Harbell Terrace, Dor., Public wa				*Private way, from 10 Stella approximately 360 feet north and so	
38 Leonard Street to approxi southwesterly.				7	18 56
02122	3			02131 Hardwick Street, Bri., Public way, fi	
Harbor Street, S.B., Private way Avenue to Northern Avenue.	f, from Dry Dock 6 12			80 Bigelow Street to 70 Dunboy Str	eet. 22 79 4
02210	1			Hardwick Terrace, Bri., Public w	
Harbor Crest Court, Dor., Pr Peninsula Place to Peninsula Pla				Hardwick Street to approximate northeasterly.	ly 110 feet 22 79 4
02125	3			02135	•
Harbor Point Boulevard, Do from 270 Mt. Vernon Street				Hardy Street, S.B., Public way, fr 724 East Eighth Street to 164 Marin	

Wd

Prec Dist PWD Zip

Street	WdPrec	Dist PWD Zip	Street	Wd	Prec Dis	t PWD Zip
2212	5			2 - 50	12	
02127					5 7	
Harlem Place, B.P., Private way, from Washington Street to northwesterly.	523				10	
washington street to northwesterry.	82			52 - 88	02119 12	
00111	1			32 - 86	2	
02111					7	
Harlem Street, Dor., Public way, from Glenway Street to 49 Greenwood Street.	106 14				10 02119	
Glenway Street to 49 Greenwood Street.	24			53 - 87	12	
02121	3				8 7	
02121					10	
Harleston Street, Rox., Public way, from Calumet Street to 220 Parker Hill Avenue.	163			00 164	02119	
Caramet Street to 220 I arket IIII Avenue.	58			90 - 164	12 2	
02120	10				7	
02120					10 02121	
Harley Street, Dor., Public way, from 58 R Street to 31 Welles Avenue.	oslin 17			166 - 208	12	
Substitution of Welles I Welles	94				8 7	
02124	7				10	
				210, 250	02121	
Harlow Street, Dor., Public way, from 15 For Street to approximately 220 feet northwee				210 - 250	12 9	
opposite 32 Howard Avenue.	13				7	
	27 3				10 02121	
02125	3			Hamist Street Dai Dublic was		
Harmon Street, Dor., Public way, from	731			Harriet Street, Bri., Public way Faneuil Street to 78 Parsons Street.		
Cummins Highway to 117 Greenfield Road	. 18			1 - 65, 2 - 82	22	
5	21 8				12 9	
02126	Ü				4	
Harmony Street, E.B., Public way, from	near			69 - 81	02135 22	
519 Bennington Street to opposite 2 H				07 - 01	11	
Street.	1 11				9	
1	9				4 02135	
02128				86 - 98, 87 - 99	22	
Harold Park, Rox., Public way, from 30 H					10 9	
Street to approximately 200 feet southeaster	1y. 12				4	
5	7				02135	
10 02119				*Harrington Avenue, Rox., Priva	•	
				between 47 and 59 Centre northwesterly.	Street to	
				normwesterry.	17	
Handle Street Day from Harald Dark	noor			02110	10	
Harold Street, Rox., from Harold Park Martin Luther King Jr. Boulevard to between				02119		
and 56 Seaver Street.	4			Harris Avenue, W.R., Public w Alveston Street to 726 Centre Stree		
Public way, from Harold Park near Martin L King Jr. Boulevard to opposite 46 Holla				Aiveston Succe to 720 Centre Succ	66	
Street and after an interval, from 100 Waum				02120	2	
Street to between 32 and 56 Seaver Street. Private way, from 46 Hollander Street to	0. 91			02130		
Waumbeck Street.				Harris Street, B.P., Public way Hanover Street to 346 North Street.		
1 - 49	12 3				11	
	3 7			02109	1	
^	10					
C	2119			Harris Way, B.P.		

	02118	
865 - 943, 874 - 960	8	
	3	
	7	
	10	
	02118	
962 - 996	8	
	3	
	7	
	10	
	02119	

Hartford Street, Dor., Public way, from opposite 77 Howard Avenue to 23 Wayland Street.

Hartford Court, Dor., Public way, from 62 Hartford Street to approximately 151 feet

southeasterly.

Street	WdPrec	Dist PWD Zip	Street	Wd	Prec Dist PWD Zip
1 - 67, 30 - 72	13				24
	4 7			02121	3
	3				
2 - 16	02125 13			Harvard Avenue, H.P., Public way, fr Hyde Park Avenue to 1213 River Street	
2 10	2			1 - 29, 2 - 30	18
	7				18 5
	3 02125				8
					02136
*Hartford Terrace, Dor., Private wa	ay, from 6			31 - 89, 32 - 96	18 13
Hartford Street to northeasterly.	13				5
	27 3				8
02125	3				02136
Hartland Street, Dor., Public way,	from 83			Harvard Bridge, from James J.	
Saxton Street to 98 Sydney Street.	110111 05			Memorial Drive (in the City of Bo	
Odd	13			Memorial Drive (in the City of Cambrid Note ; this bridge, is under the care, co	
	10 3			custody of the D.C.R.	5
	3				98
_	02125			02115	1
Even	13 8				2 40
	3			Harvard Park, Dor., Public way, Harvard Street to approximately	
	3			southeasterly.	17
	02125				14
Hartlawn Road, W.R., Public way,				02124	3
Baker Street to opposite 6 Constance I					
6	16 6			Harvard Place, B.P., Private way, for Washington Street to northwesterly.	rom 311 3
02132				washington street to northwesterry.	61
Hartley Terrace, Bri., Public way,	from 56				1
Ashford Street to opposite 24 Wadswo				02108	
4	21 94			*Harvard Place, Chsn., Private way,	from 20
4	94			Harvard Street to southwesterly.	2
02134					11 1
Hartwell Street, Rox., Public way,	from 36			02129	1
Georgia Street to 13 Schuyler Street.					
	77			*Harvard Place, H.P., Private way,	
02121	10			Harvard Avenue to northeasterly.	18 18
	f 204			5	8
Harvard Avenue, Bri., Public way, Cambridge Street to the Boston and				02136	
Boundary Line.				Harvard Square, Chsn., Public way,	
1 - 91, 2 - 94	21			Harvard Street to approximately 80 fee	
	4 9			and after an interval, from 25 Harvard Street.	Square to 2
	4			17 Harvard Street.	11
101 242 112 104	02134			02120	1
101 - 243, 112 - 194	21 5			02129	
	9			Harvard Street, B.P., Public way, from	
	4			136 and 150 Harrison Avenue to near 71 Street.	1 Hudson 3
202 - 230	02134 21				82
	3			02111	1
	9			02111	
	4 02134			Harvard Street, Chsn., Public way, from	
и на в				Square to 92 Main Street.	2 11
Harvard Avenue, Dor., Public way, Harvard Street to 285 Washington Street					• •
The first Super to 200 Washington Suc	17				

Street	WdPrec	Dist PWD Zip	Street	Wd	Prec Dist PWD	Zip
02129	1			021	7 26	
Harvard Street, Dor., Public way, fro Cummins Highway to 345 Washington St 1 - 139				Harvard Terrace, Bri., Public way, from Harvard Street to approximately 285 for	67	
	2 4				49 4	
	3 02124			02134		
2 - 112	17 1 4			,	to 22	
	3				19 4	
114 - 190, 141 - 167	02124 14			02134	•	
.,	2 4 3			Harvest Street, Dor., Public way, from 1 Boston Street to 825 Dorchester Avenue.		
	02124			Odd	7 8	
171 - 211, 192 - 248	14 7 4			001	2 3	
	3			Even 021	25 7	
215 227 210 222	02124				9	
215 - 337, 310 - 332	14 9				2 3	
	4			021	-	
341 - 537, 342 - 538	3/7 02124 14			Harvest Terrace, Dor., Public way, from Harvest Street to approximately 147 fe	eet	
	11 4			northeasterly.	7 82	
541 - 739, 556 - 654	7 02124 14			02125	3	
341 - 737, 330 - 034	8 4 7				22 59	
544 - 552	02126 14			02134	4	
	14 4 7 02126			*Harvey Steel Road, Bri., Private way, fro opposite 95 Everett Street (lower section) approximately 72 feet northwesterly.		
674 - 942	18				54	
	3 5			02134	4	
759 - 1145	7 02126 18			Harwood Street, Dor., Public way, from betwe 106 and 116 Lucerne Street to 9 Willowwo Street.	en od 14	
	7 5			4	12 7	
	7 02126			02124		
944 - 1060	18 21 5			Coolidge Road to 44 Hooker Street.	20 22 19	
	7				4	
Austin Farm, Boston State Hospital.	02126 14 11			02134 Haslet Street, W.R., Public way, from 14 Metca Street to 95 Roslindale Avenue.	alf 20	
	4 7				25	
Prendergast Camp.	02124 18			02131	6	
- rondorgase Camp.	21 5			Hastings Street, W.R., Public way, from betwe 4 and 28 Corey Street to 26 Montview Street.	en	

Street	WdPrec	Dist PWD Zip	Street	Wd	Prec Dist PWD	Zip
Odd	20 18 6 6			Haven Street, B.P., Public way, from Street between Cumston Street and Was Street to 446 Shawmut Avenue.		
Even	02132 20			02118	1	
	12 6 6 02132			Haverford Street, W.R., Public way, f Cornwall Street to 2 Germania Street.	11 61	
Hatch Street, S.B., Public way, from	625 East			02130	2	
Eighth Street to 78 Marine Road. 02127	7 22 5			Haverhill Street, B.P., Public way, from A "Rip" Valenti Way between Beverly St Canal Street to Causeway Street	reet and	
Hathaway Street, W.R., Public way,	from 15			Beverly Street and Canal Street. Odd	3	
Bardwell Street to 790 Centre Street.	19 96				4	
02130	2				1 02114	
Hatherly Road, Bri., Public way, from 149 and 163 Chestnut Hill Avenue to				Even	3 6	
21 Portina Road.	22 99				1 1 02114	
02135	4			Havey Street, W.R., Public way, from a 11 Alder Street to 139 Durnell Avenue.	opposite 20	
*Hathon Square, Chsn., Private way, Main Street to northeasterly.	2				25 6	
	11 1			02131		
02129 *Hatton Footway, Dor., Private way.	from 20			Haviland Street, Rox., Public way, f Hemenway Street to 151 Massachusetts		
Frost Avenue to northeasterly.	16 10			10	8	
3 02122	7			02115 Haviland Terrace, Rox., Private wa		
Haul Road, S.B. Note; see South Boston Haul Road.				Haviland Street between Massachusetts and Public Alley No. 909. Note; Haviland Terrace, is a 5 foot pass running parallel, with a portion of Publ	ageway,	
Hautevale Street, W.R., from 519 Popto northwesterly.	olar Street			No. 909.	4 68	
Public way, from 519 Poplar S approximately 209 feet northwest of Street.				02115	10	
*Private way, from the end of the publ northwesterly.	ic way to 18 11			Havre Street, E.B., Public way, from Bennington Street to 152 Sumner Street. 1 - 37, 2 - 38	1	
5 02131	6				3 1 9	
Havana Street, W.R., Public way, Beech Street to approximately northeasterly.	446 feet 20 95			42 - 164, 51 - 165	02128 1 4 1 9	
02131	6			171 200	02128	
Havelock Street, Dor., Public way, f Blue Hill Avenue to 640 Morton Street	. 14			171 - 309	1 5 1	
4	11 7				9 02128	
02124				174 - 290	1 6	

Street	WdPrec	Dist PWD Zip	Street	Wd	Prec Dist PWD	Zip
	1 9			02120	10	
Hawes Street, B.P., Public way, fro Congress Street to opposite 44 Kilby Street				Haydn Street, W.R., from 4581 Washing Street to northwest of 31 Nikisch Avenue. Public way, from 4581 Washington Street opposite 31 Nikisch Avenue.		
02109	1			*Private way, from 31 Nikisch Avenue northwesterly.	to 20	
Hawkins Street, B.P., Public way, from B Street to 25 New Chardon Street.	owker 3 61			02131	95 6	
02114	1			Hayes Road, W.R., Public way, from 140 Bi Street to 4357 Washington Street.	20	
*Hawley Place, B.P., Private way, from Street between Franklin Street and Milk to Hawley Street.				02131	25 6	
02110	61 1			Hayes-Joyce Way, S.B. Note; see Joyce-Hayes Way.		
Hawley Street, B.P., Public way, from 2 Street to approximately 124 feet southw and after an interval, from a point approxi 143 feet northeast of 40 Franklin Street Summer Street.	esterly mately to 32			Haymarket Square, B.P., at the junction Blackstone Street, New Chardon Street, New Washington Street and Sudbury Street. 02111		
02110	68 1			Haynes Street, E.B., Public way, from Marginal Street to 11 Orleans Street.	106 1 31	
Hawthorne Place, B.P., Private way, William Cardinal O'Connell Way near Bl Street to northeasterly. Note; not for public use.	ossom 3			02128 Hayward Place, B.P., Public way, from Harri Avenue Extension to 600 Washington Street.	9 son	
02114	58 1			_	82 1	
Hawthorne Street, Rox., Public way, fre Cedar Street to 174 Highland Street.	om 46 11 27 10			02111 Hazelmere Road, W.R., from 95 Knoll Stree Selwyn Street. Public way, from 95 Knoll Street		
02119				approximately 330 feet east of Robken Road. *Private way, from the end of the public way Selwyn Street.	/ to 20	
Hawthorne Street, W.R., from 37 Fl. Street to approximately 287 feet souther opposite 28 Heathcote Street.				02131	15 6	
Public way, from 37 Florence Street to op 28 Heathcote Street. *Private way, from opposite 28 Heathcote	-			Hazelwood Court, Rox., Public way, fr opposite 42 Hazelwood Street to approximat 144 feet northwesterly.		
to approximately 287 feet southeasterly.	19 10 6			Odd	12 5 7	
02131 *Hawthorne Terrace, W.R., Private way					10 119	
near 8 Ashland Terrace to 102 Hawthorne	Street.			Even	12 6 7	
10	56			02	10 119	
02131 Hayden Street, Rox., Public way, from Fisher Avenue to 225 Heath Street.				Hazelwood Street, Rox., Public way, from n 228 Townsend Street to 401 Warren Street. 10 - 52, 43 - 45	near 12	
risher Avenue to 225 Heath Street.	10 66			10 - 32, 43 - 43	6 7	

Street	WdPrec	Dist PWD Zip	Street	Wd	Prec	Dist PWD	Zip
	10 02119			Public way, from 83 Mariposa Street to Y Road at 201 Hebron Street.	uletide		
All odd numbers, (except 43 - 45).	12			*Private way, from Yuletide Road at 2011	Hebron		
	5			Street to approximately 200 feet north			
	7 10			Canaan Street and after an interval, from	a point		
	02119			approximately 180 feet southwest of Me	ssinger		
				Street to Currier Street.	10		
Hazleton Street, Dor., Public way, from Blue Hill Avenue to 652 Harvard Street.				1 - 79, 2 - 78	18 3		
Blue Hill Avenue to 632 Harvard Street.	14 84				5		
	7				7		
02126					02126		
***				82 - 184, 83 - 185	18 21		
*Head Place, B.P., Private way, from 6					5		
40 Boylston Street to between 178 a Tremont Street.	ind 182				7		
Tremont Street.	82				02126		
	1			192 - 284, 193 - 285	18		
02116					6 5		
Heath Square, Rox.					<i>7</i>		
Note; see General Heath Square.					02126		
Heath Street, Rox., Public way, from Co	dumbus			Heale Street Der Public way from 68	A dame		
Avenue between Centre Street and Nev				Hecla Street, Dor., Public way, from 68 Street to 1283 Dorchester Avenue.	Adams 15		
Street to 100 South Huntington Avenue.				Street to 1203 Borenester Tivenue.	43		
1 - 11	11				3		
	1			02122			
	7 10			Heldun Street, W.R., Public way, fro	om 75		
	02130			Gardner Street to approximately 5'			
2 - 12	11			northeast of Long Terrace.	20		
	4				56 6		
	6 10			02132	U		
	02130				. 1		
16 - 130, 17 - 65	10			Helen Street, Dor., Public way, from 59 E Street to 130B Talbot Avenue.	sernara 14		
	7			Succe to 150B failout Avenue.	24		
	6				3		
	10 02130			02124			
69 - 105	10			Helena Road, Dor., Public way, from 671	Adams		
	5			Street to opposite 26 Burgoyne Street.	16		
	8				87		
	10 02130			02122	7		
107 - 249, 136 - 212	10			02122			
107 219, 100 212	6			Hemenway Street, Rox., Public way, from			
	6			Boylston Street to between 409 an Huntington Avenue.	a 465		
	10			1 - 149, 70 - 110	4		
214 - 288, 249A - 287	02130 10				7		
214 - 200, 24711 - 207	8				8		
	8				10 02115		
	10			2 - 64	4		
	02130			2 0.	6		
Heathcote Street, W.R., from 220 Popla	ar Street				8		
to northeast of 78 Hawthorne Street.	. 07				10		
Public way, from 220 Poplar Street Hawthorne Street.	to 9/			114 - 198	02115 4		
Private way, from 78 Hawthorne St	treet to			117-170	8		
northeasterly.	19				7		
_	10				10		
5	6			151 252 204 246	02115		
02131				151 - 253, 204 - 246	4 9		
Hebron Street, Dor., H.P., from Currier 83 Mariposa Street.	Street to				7		

10	
10 02115	02127
*Hemenway Terrace, Rox., Private way, from 143 Hemenway Street to northwesterly. 4 78 10	Henshaw Street, Bri., Public way, from Cambridge Street between Elko Street and Washington Street to 386 Market Street. 22 39
02115	03135
Hemlock Road, W.R., Public way, from opposite 51 Caledonian Avenue to 41 Gould Street. 20 16 6 02132	*Henshaw Terrace, W.R., Private way, from 88 Corey Street to southwesterly. 20 18 6 6
Hemman Street, W.R., Public way, from near 25	02132
Highfield Road to 230 Kittredge Street. 18 10 5 02131	Herald Street, B.P., Public way, from near 217 Albany Street to 400 Tremont Street. 36 - 69, 40 - 70 3
Henchman Street, B.P., Public way, from 35	2
Charter Street to 450 Commercial Street. 3 21 1	87 - 157, 88 - 156 5 1
02113	2
*Henderson Avenue, S.B., Private way, from 496 East Sixth Street to northerly.	1 02118
62 5 02127	Herbert Street, Dor., Public way, from 536 Park Street to 39 West Tremlett Street. 17 34
*Henderson Road, Dor., Private way, from 780	02124
Adams Street to northeast of Ross Rd. 16 93 7	Herbert P. Shaughnessy Square, Rox., at the junction of Walnut Avenue and Warren Street. 12
02122	27
Hendry Street, Dor., Public way, from 348 Bowdoin Street to approximately 114 feet northwest of 3 Clarkson Street. 15 43 3	02119 Herbertson Road, W.R., Public way, from 19 Eldridge Road to 30 Northbourne Road. 19 12
02122	6 02130
Henley Street, Chsn., Public way, from near 27 Harvard Square to the junction of 30 Park Street and 34 Warren Street. 2	Hereford Street, B.P., from Back Street to 941 Boylston Street. Public way, from 433 Beacon Street to 941 Boylston Street.
02129	*Private way, from 448 Beacon Street to Back
*Henrici Street, Dor., Private way, from 59 West Selden Street to approximately 109 feet northwesterly.	Street. 5 98 1 02115
24 7	*Herman Street, Rox., Private way, from 29
02126	Circuit Street to opposite 57 Regent Street. 12
Henry Street, E.B., Public way, from 16 Maverick Square to 11 Paris Street. 1 31	02119
02128	*Heron Street, W.R., Private way, from 2 Eagle Street to 4907 Washington Street.
*Henry Sterling Square, S.B., Private way, from General Lawrence J. Logan Way to Monsignor Denis F. O'Callaghan Way. 7	6 02132

 $\mathbf{W}\mathbf{d}$

Prec Dist PWD Zip

Wd

Herrick Street, Bri., Public way, from opposite 50 Hichborn Street to 97 North Beacon Street.	02134
5 22 94	Higginson Circle, Rox., at the junction of Avenue Louis Pasteur, Fenway and Park Drive.
02135 Hesston Terrace, Dor., Public way, from 69 Pleasant Street to approximately 244 feet southwesterly.	4/21 1/10 10 02215
93 3 02125	*High Road, W.R., Private way, from 7 Cross Road to Fall Road opposite 19 Overlook Road.
*Hester Street, Bri., Private way, from 38 Beechcroft Street to 47 Turner Street. 22 10	15 66 02132
9 02135 *Hestia Park, Rox., Private way, from 67 Walnut Avenue to northwesterly. 12 37	High Street, B.P., Public way, from Atlantic Avenue opposite Rowe's Wharf to opposite 125 Summer Street. 3 61
02119	02110 High Street, Chsn., Public way, from 36
Hewes Street, Rox., Public way, from 120 Regent Street to opposite 24 Wakullah Street. 12 37	Monument Square to between 21 and 27 Walker Street. 17 - 53, 24 - 54 2 3
02119	1
Hewins Street, Dor., Public way, from 47 Columbia Road to opposite 58 Erie Street. 14 64 3	55 - 103A 02129 5 5
02121	1
Hewlett Street, W.R., Public way, from 1468 Centre Street to 6 Walter Street. 20 15 6	56 - 76 2 1 1
02131	02129 80 - 142, 105 - 143 2
Hiawatha Road, Dor., Public way, from opposite 1372 Blue Hill Avenue to 50 Fottler Road. 18 35 7	6
02126	02129
Hichborn Street, Bri., Public way, from 123 North Beacon Street to approximately 97 feet southeast of Arthur Street. 22 59 4	High Street, Dor., Public way, from 40 Church Street to 201 Hancock Street. 15 43 02122
02135	Higherest Road, W.R., Private way, from Blue
*Hickory Avenue, Chsn., Private way, from 85 Ferrin Street to southeast of Ferrin Way. 2 21	Ledge Drive to southeast of Blue Ledge Drive. 18 11 56
02129	02131
Higgins Street, Bri., from 23 Allston Street to 222 Brighton Avenue. Public way, from 23 Allston Street to 222 Brighton Avenue. Private way, from the end of the public way (near	Highcrest Terrace, W.R., Private way, from Highcrest Road to southeasterly. 18 11 5 6 02131
27 Higgins Street) to Griggs Place. 21	Highfield Road, W.R., Public way, from 92 Hemman Street to 215 Metropolitan Avenue 18

Hemman Street to 215 Metropolitan Avenue. 18

Street	WdPrec	Dist PWD Zip	Street	Wd	Prec Dist PWD	Zip
5	10 6			Public way, from 31 Fort Avenue to 38 High Park Avenue.	nland	
02131				*Private way, from 38 Highland Park Avenu		
*Highfield Terrace, W.R., Private way				14 Cedar Park.	11 17	
Highfield Road to approximately 1 northwesterly.	18			02119	10	
5	10 6			High Rock Way, Bri., Public way, fron	n 44	
02131	O			Gordon Street to 42 Imrie Road.		
Highgate Street, Bri., Public way, from				Odd	21 6	
334 and 372 Cambridge Street to 14 Fa Avenue.	arrington 21				9	
Titoliue.	49			0	4 2134	
02134	4			Even	21	
Highland Avenue, Rox., Public way,	from 5				7 9	
Alvah Kittredge Park to 26 Centre Street					4	
	57 10				2134	
02119	10			High View Avenue, W.R., from 4995 Washir Street to northwest of Cowan Avenue.		
Highland Street, H.P., Public way, fr Metropolitan Avenue to 36 Williams Avenue	enue.			Public way, from 4995 Washington Street approximately 565 feet northwesterly.		
1 - 9	18 17			*Private way, from the end of the public was northwest of Cowan Avenue.		
	5 8			Odd	20 10	
12 124 15 121	02136				6	
12 - 134, 15 - 131	18 16			0	6 2132	
	5 8			Even	20	
	02136				3 6	
Highland Street, Rox., Public way, fro	om near				6	
162 Centre Street to 48 John Eliot Squar	e. 9			*Hilary Street, Chsn., Private way, from	2132	
1 - 43, 2 - 70	5			Cedar Street to 29 Cross Street.	2	
	7 10				31 1	
	02119			02129	1	
59 - 307, 260 - 308	11 1			*Hilburn Place, W.R., Private way, from	320	
	7			Poplar Street to northeasterly.	19	
	10 02119			5	10 6	
72 - 254	11			02131	· ·	
	2 7			Hilburn Street, W.R., Public way, from	220	
	10			Metropolitan Avenue to 309 Poplar Street.	18 95	
	02119				6	
*Highland Terrace, Rox., Private way,				02131		
Highland Avenue to southwesterly.	9 57 10			Hildreth Street, Dor., Public way, from Wildwood Street to approximately 384	feet	
02119	10			southeasterly.	14 54	
Highland Park Avenue, Rox., Public w				02124	7	
87 Fort Avenue to opposite 17 Highla Street.	and Park 11			Hill Street, Chsn., Public way, from opposit	te 31	
	17 10			Cook Street to 27 Sackville Street.		
02119	10			Note; this street, is a dead end street a Sackville Street end.	t the 2	
Highland Park Street, Rox., from 14 Ce	dar Park				51	
to 31 Fort Avenue.						

Street	WdPrec	Dist PWD Zip	Street	Wd	Prec Dist PWD	Zip
02129	1			Hillsdale Street, Dor., Public way, from near 9 Adams Street to approximately 490 f	eet	
Hillcrest Street, W.R., Public way, from 30	Elgin			northwest of 5 Richview Street.	16 11	
Street to 39 Temple Street.	20 56			3	7	
	6			02124		
02132				*Hillside Avenue, W.R., Private way, from		
Hillcroft Road, W.R., from 925 Centre Str				Crandall Street and 29 Hillview Avenue to 2 Poplar Street.	221 18	
approximately 784 feet northwesterly southwesterly.	and				95	
Public way, from 925 Centre Street				02130	6	
approximately 706 feet northwesterly southwesterly.	and					
*Private way, from the end of the public v	vay to			*Hillside Avenue, W.R., Private way, from Wenham Street to southeasterly.	81 19	
approximately 78 feet southwesterly.	19				76	
	26 2			00100	2	
02130	_			02130		
				Hillside Street, Rox., Public way, from 7 Parker Street to 22 Parker Hill Avenue.	'89	
Hillis Road, H.P., Public way, from 1503 Street to approximately 220 feet southwest				1 - 67, 2 - 140	10	
Church Street.	18				5 8	
5	19 8				10	
02136	8			021		
				69 - 151	10	
Hillock Street, W.R., Public way, from	n 347				8	
Cornell Street to 105 Walworth Street. 2 - 34	20			021	10 20	
	9			144 - 210, 155 - 209	10	
	5 6				4 8	
	02131				10	
11 - 35	20 2			021	20	
	5			Hill Top Street, Dor., Public way, from 1		
	6 02131			Granite Avenue to Hallet Street at Hallet-Da Street at Hallet Square.	vis 16	
38 - 68, 43 - 67	20			-	12	
	8 5			3 02124	7	
	5 6			Hillview Avenue, W.R., Public way, from	26	
	02131			Crandall Street at Hillside Avenue to oppose		
Hillsboro Road, Dor., Public way, from				49 Whitford Street.	18	
Hazleton Street to opposite 145 Ormond Street 1 - 15, 2 - 16	reet. 14				95 6	
1 13,2 10	8			02131		
	4 7			Hilton Street, H.P., Public way, from 1	.12	
	02126			Arlington Street to 111 West Street.	18 14	
19 - 69, 20 - 70	14			5	8	
	14 4			02136		
	7			*Hilton Terrace, Rox., Private way, fr	om	
	02126			Walnut Avenue to northwesterly.	11	
*Hillsboro Street, Dor., Private way,	from				37 10	
Beckwith Street at 9 Harrow Stre approximately 156 feet northwest of 19 C				02119		
Street.	7			Hinckley Street, Dor., Public way, from oppos	site	
7	10 7				13 63	
7 02125	,				3	
				02125		

Street

Wd

Prec Dist PWD Zip

~		
*Hollis Place, Bri., Private way, from 38 All Street to southeasterly.	ston 21	
00104	69 4	
02134		
Holly Road, W.R., Public way, from 46 Je Street to approximately 330 feet southeasterly		
7	52	
02131		
Hollywood Road, W.R., Public way, f opposite 93 Willowdean Avenue to the Bo and Brookline Boundary Line at 208 Ch Street.	eston	
6 02132	6	
Holman Street, Bri., Public way, from Coolidge Road to opposite 5 Hooker Street.	38 22 19 4	
02134	4	
Holmes Alley, B.P., Private way, from 7 Sr	mith	
Court to northerly.	3	
	61	
02114	1	
	76	
Holmes Street, Bri., Private way, from Raymond Street to northeasterly.	76 22	
,,,-	29	
02134	4	
		
Holmfield Avenue, H.P., Public way, from River Street to the Neponset River Reservati		
5	58	
02126		
*Holston Street, Chsn., Private way, 1	from	
Cedar Street at the rear of 6 Bartlett Street		
opposite 34 Cross Street.	2 31	
	1	
02129		
Holton Street, Bri., Public way, from Franklin Street to 83 Litchfield Street.	100	
1 - 47, 2 - 48	22 2	
	9	
00	4	
49 - 121, 50 - 122	2134 22	
	2	
	9 4	
02	2135	
125 - 145, 128 - 146	22	
	5 9	
	4	

```
*Holtzer Street, Rox., Private way, from
 Alliance Way to Amory Street.
                                           46
                                           2
 02119
Holworthy Street, Rox., Public way, from 25
 Hollander Street to 165 Crawford Street and 286
 Walnut Avenue.
      1 - 55, 2 - 66
                                           12
                                            2
                                            7
                                           10
                                        02121
     65 - 85, 68 - 84
                                           12
                                            8
                                            7
                                           10
                                        02121
Holyoke Street, B.P., Public way, from Carleton
 Street to opposite 418 Columbus Avenue.
                                           32
                                           1
 02116
Homer Street, E.B., Public way, from 169 Byron
 Street to 107 Moore Street.
                                           11
                                           9
 02128
Homes Avenue, Dor., Public way, from 105
 Bowdoin Street to 87 Mt. Ida Road.
     1 - 67, 2 - 68
                                           15
                                            5
                                            4
                                            3
                                        02122
     70 - 156, 73 - 147
                                           15
                                            7
                                            3
                                            3
                                        02122
      149 - 159
                                           15
                                            9
                                            3
                                            3
                                        02122
Homestead Street, Rox., Public way, from 79
 Elm Hill Avenue to 360 Walnut Avenue.
      1 - 39, 2 - 38
                                           12
                                            8
                                            7
                                           10
                                        02121
     42 - 200, 43 - 99
                                           12
                                            9
                                            7
                                           10
                                        02121
      109 - 199
                                           12
                                            7
                                            7
                                           10
                                        02121
```

Wd

Wd

Street	Wdl
Homewood Road, W.R., Public way, from	60 St.
Theresa Avenue to approximately 35	1 feet
northeasterly.	20
	14
6	6
02132	
*Hood Park Drive, Chsn., Private way	
480 Rutherford Avenue to approximatel	y 753
feet southwesterly.	2
	71

71 02129

Hooker Street, Bri., Public way, from opposite 30 Royal Street to approximately 378 feet northeast of 40 North Harvard Street. 22 19 4

02134

Hooper Street, Dor., Public way, from 20 Melville Avenue to 25 Tremlett Street. 17 34

02124

*Hooten Court, E.B., Private way, from 171 Everett Street to southwesterly. 11 9

02128

Hopedale Street, Bri., Public way, from 326 North Harvard Street to approximately 120 feet northeast of Windom Street. 19 4

02134

Hopestill Street, Dor., Public way, from 24 Aspinwall Road to 17 Southern Avenue. 17 34

02124

Hopewell Road, H.P., Public way, from opposite 67 Belnel Road to 39 Osceola Street. 18 55 8

02126

*Hopkins Place, Dor., Private way, from 19 Faunce Road to southeasterly. 18 44 7

02126

Hopkins Road, W.R., Public way, from 456 Pond Street to the Boston and Brookline Boundary Line at St. Paul's Avenue (in the Town of Brookline). 19 26

2

02130

Hopkins Street, Dor., Public way, from 29 Corbet Street to 123 Evans Street. 17 10 Horace Street, E.B., from near 6 Harmony Street to northeast of 140 Wordsworth Street. Public way, from near 6 Harmony Street to opposite 150 Byron Street.

*Private way, from 140 Wordsworth Street to northeasterly.

> 1 - 97, 2 - 9811 1 9 02128 99 - 137, 100 - 140 1 12 1 9 02128

Horadan Way, Rox., Public way, from 649 Parker Street to 34 St. Alphonsus Street.

1 - 55, 2 - 56	10
	2
	8
	10
	02120
61 - 123, 62 - 110	10
	1
	8
	10
	02120

*Horan Way, Rox., Private way, from Bickford Street between Heath Street and Parker Street to opposite 19 Walden Street.

1 - 49	10
	7
	6
	2
	02130
2 - 60, 51 - 67	10
	6
	6
	2
	02130

*Horton Street, H.P., Private way, from 106 Gordon Avenue to the Stony Brook Reservation. 18

12 58

02136

Hosmer Street, Dor., Public way, from 1248 Blue Hill Avenue to 481 Norfolk Street.

Odd 14 14 4 02126 Even 14 5 4 7 02126

Houghton Street, Dor., Public way, from 4 Pope's Hill Street to opposite 50 Victory Road.

	Street	WdPrec	Dist PWD Zip	Street	Wd	Prec Dist PWD	Zip
5		16 37			Howell Street, Dor., Public way, from Boston Street to 749 Dorchester Avenue.	7	
02122						82 3	
Houston Stree	et, W.R., Public way, from of Avenue to 57 Montview Str				02125		
6 02132		12 6			Howes Street, Dor., Public way, from Dorchester Avenue to 8 Pleasant Street. Odd	969	
Howard Ave	enue, Dor., Public way 6 Dudley Street to oppos					7 3 3	
1 - 49, 2		13			Even 02	2125 13 8	
		7 3 02125			00	3 3 2125	
51 - 103		13 1 7 3			Howitt Road, W.R., Public way, from Bellevue Street to 140 St. Theresa Avenue. 1 - 79, 2 - 30		
78 - 130		02125 13 4			1 77,2 30	14 6 6	
		7 3 02125			32 - 64	2132 20 10	
105 - 19	9, 140 - 174	13 1 7 3			64 - 80	6 6 2132 20	
178 - 21	4	02125 13 4			04 - 80	5 6 6	
		7 3 02125			Howland Street, Rox., Public way, from Harold Street to 615 Warren Street.	2132 180	
	ace, Chsn., Private way, for southeasterly.	2			1 - 23, 2 - 24	12 2 7	
02129		51 1			02 25 - 99, 26 - 100	10 2121 12	
	e, Dor., Public way, from 5 proximately 205 feet northw				20 33, 20 100	9 7 10	
2 02125		73			102 - 128, 103 - 129	2121 12 8	
Howard Stre	et, Rox., Public way, fro to 134 Hampden Street.	8			02	7 10 2121	
02119		37 10			Hoyt Street, Dor., from 1246 Dorchester Ave to approximately 327 feet southeasterly.		
	Dor., Public way, fro et to Howe Terrace.	m 117 15 43			Public way, from 1246 Dorchester Avenuapproximately 327 feet southeasterly. *Private way, from the rear of 1246 Dorchester.		
02125		3			Avenue to approximately 46 feet southeaster		
	race, Dor., Private way. Iowe Street to southeasterly.	15			02125		
02125		43			Hubbard Street, W.R., Public way, from Chestnut Avenue to 207 Lamartine Street.	180 19	

	Street	WdPrec	Dist PWD Zip	Street	Wd	Prec Dist PWD	Zip
		46				7	
02130		2				10)2119	
	con Road, Dor., Public way, for 1 Avenue to approximately early.	396 feet 13			43 - 67	12 5 7 10	
3 02125		10 3			69 - 79)2119 12 2	
	treet, Rox., Public way, from ue to opposite 14 Dennis Stree					7 10 02119	
Odd		5 7 3			81 - 153A, 98 - 160	12 2 7	
Even		02119 8 7			155 - 209	10 02121 12 8	
		7 3 02119				7 10 02121	
	reet, B.P., Public way, from 6 pposite 249 Harrison Avenue.	3 82			162 - 224, 211 - 249	12 9 7	
02111		1				10 02121	
	Street, Rox., Public way, reet to 113 Regent Street.	9 57			226 - 294, 257 - 293	12 7 7 10	
02119		10				02121	
Commerc	et, B.P., Public way, from the street to 178 Salem Street. 3, 2 - 54	om 600 3 2 1			Humboldt Court, Rox., Public way, opposite 65 Humboldt Avenue to approxin 215 feet southeasterly and northeasterly. 02119		
58 - 8	80	02113 3 3 1 1			Humboldt Place, S.B., Private way, opposite 542 Dorchester Avenue southwesterly.	from to 7 62 5	
		02113			02127		
	t Court, B.P., Private way, froouthwesterly.	m 4 Hull 3 21 1			Humes Road, Dor., Public way, from Ashmont Street to 50 Nahant Avenue.	495 16 93 7	
02113					02122		
Wood Ave	k Way , H.P., Private way, funue to northeasterly.	rom 220 18 65 8			*Hummingbird Lane, W.R., Private way, West Main Street to northwest of Lark Driv		
02136					02124		
Seaver Str	Avenue, Rox., Public way, freet to 132 Walnut Avenue.	12 3			Humphreys Place, Dor., Public way, fro Humphreys Street to approximately 350 northwesterly.	feet 7 10	
38 - 9	90	7 10 02119 12			7 02125 Humphreys Street, Dor., Public way,		
		6			opposite 693 Dudley Street to 83 East Co Street.	ottage 7	

Street	WdPrec	Dist PWD Zip	Street	Wd	Prec Dist PWD	Zip
	10				10	
7	3				02115	
02125				690 - 782, 727 - 779	10 3	
Hunnewell Avenue, Bri., from 14 Ch					8	
Street to the Boston and Newton Bounda Public way, from 14 Champney Street					10	
Burton Street.	1 10 2)				02115 10	
*Private way, from 32 Burton Stree	t to the			783 - 929, 784 - 834	4	
Boston and Newton Boundary Line.	22				8	
0	13				10	
9 02135	4			836 - 926	02115 10	
	15			320	8	
Hunter Street, Chsn., Public way, from Bunker Hill Street to Vine Street					8	
Decatur Street and Moulton Street.	2				10 02115	
	21					
02129	1			Huntington Avenue, H.P., Public way, fro Collins Street to between 961 and 977		
				Street.	111,01	
*Hunter Street, W.R., Private way,				216 - 396, 219 - 387	18	
Florian Street to 370 Hyde Park Avenue	. 19 12				8 5	
6	2				10	
02131					02136	
Huntington Avenue, B.P., Rox., Pub	lic way,			404 - 500, 405 - 495	18 15	
from 230 Dartmouth Street to the Box					5	
Brookline Boundary Line.	4				10	
1 - 53, 2 - 144	2				02136	
	2			Huntington Road, Bri., Private way,		
	1			opposite 5 Glenley Terrace to the Bosto		
55 - 149	02116 4			Newton Bounday Line.	22 49	
	2				4	
	2			02135		
	1 02199			Huntoon Street, Dor., from 18 Medway Str	eet to	
150 - 242, 151 - 245	4			northeast of 40 Butler Street.	Davidon	
	5			Public way, from 18 Medway Street to 43 I Street.	Butter	
	7 1/10			*Private way, from 40 Butler Stree	et to	
	02115			northeasterly.	17	
244 - 370, 247 - 369	4				13	
	8 7			3 02124	7	
	10				20	
	02115			Hurd's Lane, Chsn., Public way, from Harvard Square to 58 Main Street.	n 39 2	
387 - 505, 406 - 576	4 9			Traivara Square to 30 Main Street.	11	
	7				1	
	10			02129		
511 721 594 624	02115 4			Hurlcroft Avenue, Dor., Public way, from		
511 - 721, 584 - 634	10			Dorchester Avenue to approximately 282 northwesterly.	2 teet 17	
	8			nordiwesterry.	43	
	10				7	
636 - 672	02115 10			02124		
	1			Huron Circle, Dor., Public way, from		
	8			Gallivan Boulevard to 372 Gallivan Boulev	ard. 16	
	10 02115			11	37	
682	10					
	2			02124		
	8					

Haron Path, Dor., Public way, from opposite 41 10	Street	WdPrec	Dist PWD Zip	Street	Wd	Prec Dist PWD	Zip
Color Colo	Huron Circle, running parallel wit M.B.T.A. Railroad to 27 Beale Street.	h the 16 11			2 - 36	02130 11 8	
Hutchings Street, Rox, Public way, from 99 Elm 12 1 - 107, 2 - 10 12 12 16 6 6 7 7 8 12 19 19 19 19 19 19 19		7				2	
10	Hill Avenue to 250 Harold Street.	12			303 - 335, 306 - 336	19 12 6	
9 7 7 02131 10 02121 Hutchinson Street, Dor., from 329 Gallivan Boulevard to approximately 139 feet southeast of 36 Brookvale Street. Public way, from 329 Gallivan Boulevard to 36 Brookvale Street to approximately 139 feet southeasterly. Private way, from 36 Brookvale Street to approximately 139 feet southeasterly. 16 97 - 749, 610 - 748 18 Brookvale Street. 8 8 8 8 9 9 - 749, 610 - 748 18 Brookvale Street. 8 9 8 9 9 7 - 749, 610 - 748 18 Brookvale Street. 8 18 9 9 7 - 749, 610 - 748 18 Brookvale Street. 8 18 9 9 7 - 749, 610 - 748 18 Brookvale Street. 8 18 9 9 7 - 749, 610 - 748 18 Brookvale Street. 9 10 2131 3 7 0 2131 3 7 0 8 9 9 9 9 9 9 9 9 9 9 9 9 9 9 9 9 9 9	100 127 112 124	7 10 02121			337 - 439, 338 - 410	02130 19 12	
Hutchinson Street, Dor., from 329 Gallivan Boulevard to approximately 139 feet southeast of 36 Brookvale Street. Public way, from 329 Gallivan Boulevard to 36 Brookvale Street. Public way, from 329 Gallivan Boulevard to 36 Brookvale Street. Piriuse way, from 36 Brookvale Street to approximately 139 feet southeasterly. 16 approximately 139 feet southeasterly. 17 3 02124 750 - 873, 752 - 872 18 3 02136 875 - 1103, 878 - 1104 18 18 19 110 - 1234, 1111 - 1265 18 8 8 02136 1110 - 1234, 1111 - 1265 18 13 5 8 8 102136 1110 - 1234, 1111 - 1265 18 15 15 18 17 18 18 19 19 19 19 17 17 1751 - 1939, 1784 - 1940 18 18 1751 - 1939, 1784 - 1940 18 Millstone Road. Note; the portion of Hyde Park Avenue, from Milton Street to Wolcott Square, is under the care, control and custody of the D.C.R. 1 - 299, 38 - 300 19 19	109 - 137, 112 - 134	9 7 10			416 - 604, 441 - 593	2 02131	
Public way, from 329 Gallivan Boulevard to 36 Brookvale Street. *Private way, from 36 Brookvale Street to approximately 139 feet southeasterly. 11 3 7 02124 *Too. 873, 752 - 872 8 02136 875 - 1103, 878 - 1104 18 18 18 18 18 18 18 18 18 18 18 18 18	Boulevard to approximately 139 feet so	allivan				5 2	
approximately 139 feet southeasterly. 16	Public way, from 329 Gallivan Boulevard Brookvale Street.				597 - 749, 610 - 748	18 8 5	
14 18 14 18 14 15 16 17 17 17 17 17 17 17	approximately 139 feet southeasterly.	16 11			750 - 873, 752 - 872	02131 18 8 5	
1110 - 1234, 1111 - 1265 18 13 13 15 18 13 15 18 102136 1236 - 1772, 1269 - 1743 18 18 18 18 18 18 18 1					875 - 1103, 878 - 1104	02136 18 14 5	
02136 1236 - 1772, 1269 - 1743 18 18 18 5 Hyde Park Avenue, H.P., W.R., Public way, from 3724 Washington Street at Tower Street to approximately 290 feet southwest of 25 Millstone Road. Note; the portion of Hyde Park Avenue, from Milton Street to Wolcott Square, is under the care, control and custody of the D.C.R. 1 - 299, 38 - 300 19 7					1110 - 1234, 1111 - 1265	02136 18 13	
Hyde Park Avenue, H.P., W.R., Public way, from 3724 Washington Street at Tower Street to approximately 290 feet southwest of 25 Millstone Road. Note; the portion of Hyde Park Avenue, from Milton Street to Wolcott Square, is under the care, control and custody of the D.C.R. 1 - 299, 38 - 300 19 7					1236 - 1772, 1269 - 1743	02136 18 18	
Milton Street to Wolcott Square, is under the care, control and custody of the D.C.R. 1 - 299, 38 - 300 19 7	3724 Washington Street at Tower Strapproximately 290 feet southwest Millstone Road.	reet to of 25			1751 - 1939, 1784 - 1940	8 02136 18 20	
· I	Milton Street to Wolcott Square, is uncare, control and custody of the D.C.R.	der the				8	

Street

Wd

1 - 69, 2 - 102

81 - 95

Street.

Norton Street

access only.

Ringer Playground.

17 - 49

1 - 7, 2 - 42

10 Norton Street to 15 Olney Street.

Street	WdPrec	Dist PWD Zip	Street	Wd	Prec
	24				5
02125	3			02210	
Iona Street, W.R., Public way, fr Street to 330 Belgrade Avenue.	om 106 Beech 20 85 6			Iroquois Street, Rox., Public w Calumet Street at Judge Street to at Waymount Street opposite between Hillside Street and Parket 1 - 79, 2 - 76	Sachem Street Wait Street
02131					5 8
Iowa Street, Dor., Public way, fro Street to 109 Westville Street.	15 54			80 - 88, 81 - 87	10 02120 10
02124	3				4 8
*Ipswich Place, E.B., Private v Everett Street to southwesterly.	vay, from 223				10 02120
02128	11 9			Irving Street, B.P., Public wa Cambridge Street to 45 Myrtle Str Odd	
					4 8 1
Ipswich Street, B.P., Rox., Pub 1091 Boylston Street to 1249 Boy 2 - 30	1ston Street. 5 10 8			Even	02114 3 6 1 1 02114
105 - 203, 134 - 160	10 02215 5 2 8 10 02215			Irving W. Adams Park, W.R., Poplar Street, South Street and Street.	
Irena Road, Dor., Public way, from and 1001 Adams Street to apprefect northwesterly.	m between 977			*Irwin Avenue, H.P., Private v Farrar Avenue to Ruskin Road.	way, from 55 18 85 8
3 02124	7			02136	0
Irene Lowney Lane, H.P., Public v Hyde Park Avenue to approxim northeasterly.	ately 145 feet			Irwin Avenue, Rox., Public way, the Hill Avenue to approximate northwesterly.	
Odd	18 13			02119	3
	5 8			Isabella Street, B.P., Public wa	av from 131
Even	02136 18 18			Arlington Street to 200 Columbus	
	5			02116	-
Irma Street, Dor., Public wa	8 02136 av. from 186			Island Street, Rox., Public was Massachusetts Avenue to Reading 1 - 63, 2 - 74	
Callender Street to 195 Woodrow A					3 7 10
02124	,			(5. 155. 54. 151	02119
*Iron Street, S.B., Private way, between Mt. Washington Way Street to Medallion Avenue.				65 - 155, 76 - 154	8 6 7 10 02119

Dist PWD Zip

Street	WdPrec Dist PWD Zip Street	Wd	Prec Dist PWD	Zip
Island View Place, Dor., Private wa	ay, from North	179 - 279, 180 - 280	18	
Point Drive to Peninsula Place.	13		21	
	33		5	
	5		7	
02125			02126	
Islington Street, Bri., Public way,	• •	*Ivanhoe Street, B.P., Private way, fro	m 46	
20 Armington Street to 254 Bright		Upton Street to 111 West Dedham Street.	9	
	69 4		14	
02134	4		1	
02134		02118		
Islington Terrace, Bri., Private	e way, from	Ivory Street, W.R., Public way, from 20	Dent	
opposite 26 Armington Street to no	ortheasterly.	Street to opposite 92 Temple Street.	20	
	21	Street to opposite 92 Temple Street.	13	
6	94	6	6	
		02132	•	
02134		02132		
Itasca Street, Dor., Public wa	v from 682	*Ivy Lane, Bri., Private way, from	North	
Cummins Highway to 78 Mattapar	•	Harvard Street to South Campus Drive.	22	
1 - 173, 2 - 174	18	1	19	
1 1/3,2 1/1	3		4	
	5	02134		
	7			
	02126			

Wd

Note: there is a branch to Jamaica Place, from 1

96

Jamaica Place to southwesterly.

3

6

2

	•	
*Jamaicaway Court, W.R., Private way, from between 434 and 476 Jamaicaway to opposite 31 Lakeville Road. 19 5 6		James J. Storrow Memorial Drive, B.P., from David G. Mugar Way to Soldiers Field Road near University Road. Note; this is a park road, under the care, control and custody of the D.C.R.
02130		5/21
*James Street, W.R., Private way, from between 427 and 495 Cummins Highway between Mt. Calvary Road and Pleasantview Street to		James O'Neill Street, S.B., Public way, from Columbia Road between Mercer Street and Old Colony Avenue to Patterson Way. 7 6 2
southwesterly. Note; this street, is an entrance to Oak Lawn		5
Cemetery. 18		02127
02131 8 5 2		Jamestown Terrace, Dor., Public way, from 27 Dania Street to approximately 130 feet southeasterly. 18 14 7
		02126
		Jan Karski Way, S.B., Public way, from Enterprise Street to Frontage Road at the Southeast Expressway.
		02125
		*Jarvis Place, Rox., Private way, from 106 George Street to northeasterly. 8 57
		02119
		*Jason Terrace, S.B., Private way, from 123 G Street to westerly. 7 3 2
		02127
		Jay Street, S.B., Public way, from 534 East Fifth Street to approximately 85 feet northerly. 6 6 2
		02127
		*Jeanne Drive, Dor., Private way, from 22 Beechwood Street to opposite 209 Geneva Avenue. 14
		02121
		Jeffers Street, W.R., Public way, from 25 Alpheus Road to 2 Bateman Street. 18
		5 02131
		*Jefferson Avenue, Chsn., Private way, from 3 Bartlett Street to 166 Bunker Hill Street. 2 4 1
		02129
		Jefferson Street, B.P., Public way, from 8 Fayette Street to opposite 350 Tremont Street at Charles Street South. 5

Wd

Prec Dist PWD Zip

02116

*Jeffrey Street, B.P., Private way, from opposite 79 East Canton Street to near 75 East Dedham Street.

1 2 1 02118

Jeffries Street, E.B., Public way, from 300

Marginal Street to 389 Maverick Street. 1 1 1 9

02128

Jenkins Street, S.B., Public way, from 326 Dorchester Street to 287 Old Colony Avenue. 7 6 2 5

02127

Jennett Avenue, W.R., Public way, from 533 La Grange Street to opposite 76 Potomac Street. 20 12 6

02132

*Jenton Way, B.P., Private way, from 55
Batterymarch Street to 274 Franklin Street. 3
6 1

02110

Jerome Street, Dor., Public way, from opposite 26 Everett Avenue to 26 Hancock Street.

Jersey Street, B.P., Public way, from opposite 65
Brookline Avenue to 95 Park Drive. 5
2 8
1

02215

Jerusalem Place, B.P., Private way, from 112
Salem Street to southwesterly. 3
4 1

02113

Jeshurun Street, W.R., from opposite 321 Grove Street to southeasterly.

Public way, from opposite 321 Grove Street to approximately 646 feet northeasterly.

*Private way, from the end of the public way to southeasterly.

20
3 6
6

Street	WdP
Charlestown) to its connection with Casimir Pulaski Skyway in the Massachusetts Avenue and Southan also with a connection north of Cauto David G. Mugar Way and anothe from the vicinity of City Square (in Cito the Tobin Bridge. Note; portions of the John F Expressway are surface roads, Chardon Street to High Street. Note; this expressway, is under the and custody of the MassDOT.	vicinity of npton Street, seway Street r connection Charlestown) 7. Fitzgerald from New
John F. Gilmore Bridge, from Aust the City of Boston) to Monsign Highway (in the City of Cambridge). Note; this bridge, is under the care, custody of the D.C.R.	or McGrath
02129	1

John F. Lindsay Square, B.P., at the junction of Causeway Street, Lomasney Way, Merrimac Street and Staniford Street 3 6 1

02114

John T. Marr Bridge, Dor., from 120 Savin Hill Avenue near Sydney Street to 126 Savin Hill Avenue near Hubbardston Road.

Note; this bridge, is under the care, control and custody of the MassDOT. 13 10 3 02125

Johnny Court, B.P., Public way, from 219 Harrison Avenue to Maple Place. 3 8 2 1

02111

Johnray Road, H.P., Private way, from 713 River Street to northwesterly. 18 5 5 8

02126

*Johnson Avenue, Rox., Private way, from opposite 8 Buckley Avenue to 306 Centre Street. 10 6

10 02130

Johnson Square, B.P.

Note; see Francis B. Johnson Square.

Johnson Street, W.R., Public way, from 67 Baker Street to 85 Baker Street.

Note; there is a branch to Johnson Street, from 56 Johnson Street to Miami Avenue. 20 16 6 02132

Johnson Terrace, Dor., Public way, from 40 Woodrow Avenue to approximately 186 feet southeasterly at the M.B.T.A. Railroad.

10 4 02124
Johnston Road, Dor., Public way, from 1089 Blue Hill Avenue to 492 Harvard Street. 14
4 02124 7
Johnswood Footway, W.R., Public way, from opposite 44 Johnswood Road at the rear of 144 Cummins Highway to 7 Sherwood Street. 19
5 02131
Johnswood Road, W.R., Public way, from 14 Prospect Avenue to 14 Prospect Avenue. 19
5 02131
Joiner Street, Chsn., Public way, from opposite 75 Constitution Road to 23 Park Street. 2
02129
Jones Avenue, Dor., Public way, from 27 Ballou Avenue to 16 Mascot Street.
1 - 31 14 10 4 7
2 - 54, 33 - 35 14 13 4 7
02124
Jones Avenue Footway, Dor., Public way, from 28 Ballou Avenue to 197 Norfolk Street. From Ballou Avenue to the M.B.T.A. Railroad. 14 13 4
From Norfolk Street to the M.B.T.A. Railroad. 17
7 02124
Jordan Road, Bri., Public way, from 249 Corey Road to the Boston and Brookline Boundary Line. 21 8 9 4
02146
*Joseph Court, Rox., Private way, from 6 Bickford Avenue to northwesterly. 10 66
02120

6 5

Joyce Road, H.P., Public way, from near 48

George Street to opposite 247 Wood Avenue. 18

02119

Justin Road, Bri., Public way, from 41 Atkins

Street to 30 Bigelow Street.

5.7

10

	Street	WdPrec	Dist PWD Zip	Street	Wd	Prec Dist PWD	Zip
9 02135		4					
*Justinian Way Litchfield Street to	, Bri., Private way, from Telford Street.	n 115					
1 - 10		22 2 9 4 02135					
11 - 20		22 5 9 4 02135					

```
Street
K Street, S.B., Public way, from 1612
Columbia Road to Power House Street.
      1 - 247, 2 - 246
                                            5
                                            2
                                            5
                                       02127
      258 - 308, 267 - 305
                                            6
                                            6
                                            2
                                            5
                                       02127
      311 - 383, 312 - 384
                                            2
                                            2
                                            5
                                       02127
      389 - 417, 390 - 410
                                            7
                                            2
                                            5
                                       02127
*K Street Place, S.B., Private way, from 210
 K Street to easterly.
 6
 5
 2
 5
 02127
```

*Kalada Park, Rox., Private way, from 30 Holborn Street to northeasterly.

Kane Street, Dor., Public way, from 51 Bellevue Street to 52 Stanley Street.

Kardon Road, H.P., Public way, from opposite 5 Dietz Road to approximately 300 feet southeasterly.

Karski Way, S.B.

Note; see Jan Karski Way.

Kavanaugh Way, Rox., Public way, from 9 Holborn Street to approximately 138 feet southwesterly.

Keane Road, W.R., Public way, from 335 Corey Street to opposite 670 Veterans of Foreign Wars Parkway.

Keany Square, B.P., at the junction of Causeway Street, Endicott Street and North Washington Street.

Kearsarge Avenue, Rox., Public way, from 90 Warren Street to 20 Winthrop Street.

Keegan St. Rox., Public way, from 121 Hampden Street to approximately 590 feet northwest of 10 Adams Street.

Keenan Road, Bri., Public way, from 265 Market Street to 32 Ryan Road.

Keith Street, W.R., Public way, from 447 Baker Street to 672 La Grange Street.

Kelly Square, E.B. Note; see William C. Kelly Square.

Kelley Court, Bri., Public way, from 474 Western Avenue to approximately 270 feet southeasterly.

```
02135
```

*Kelley Court, Chsn., Private way, from 10 Hill Street to 340 Medford Street.

Kelton Street, Bri., Public way, from 1426 Commonwealth Avenue to the Boston and Brookline Boundary Line.

141 - 165, 148 - 178

9

4

02134

184 - 264, 193 - 263

21

8

9

4

02134

*Kemble Place, S.B., Private way, from 11 P Street to westerly.

Kemble Street, Rox., Public way, from Gerard Street between Farnham Street and Norfolk Avenue to 100 Magazine Street.

66 - 110, 67 - 111 8
6
7
10
02119

Kemp Street, S.B., Public way, from 690 Dorchester Avenue to Monsignor Dennis F. O'Callaghan Way.

Odd 7
8
2
5
02127
Even 7
2
5
02127

Kempton Street, Rox., Private way, from 44 Fenwood Road to Mission Park Drive.

Kenberma Road, Dor., Public way, from 7 Elwyn Road to 443 Washington Street.

Kendall Street, B.P., Public way, from Shawmut Avenue between Hammond Street and Lenox Street to Lenox Street near Tremont Street.

Kenilworth Street, Rox., Public way, from 27 Dudley Street to 69 Dudley Street.

Kenmare Road, Dor., Public way, from 478 Gallivan Boulevard to 236 Minot Street.

Kenmore Square, B.P., at the junction of Beacon Street and Commonwealth Avenue.

Kenmore Street, B.P., Public way, from 496 Commonwealth Avenue to 545 Newbury Street

Kennebec Street, Dor., H.P., from near and opposite 59 Currier Street to 69 Mariposa Street.

Public way, from 69 Mariposa Street to 615 Cummins Highway.

*Private way, from 610 Cummins Highway to approximately 200 feet northeast of Canaan Street and after an interval, from a point approximately 548 feet southwest of Currier Street to near and opposite 59 Currier Street.

1 - 81, 2 - 80 18 3 5 7 02126

6 6

10

8

8

2

12 3

7

10

Jr. Boulevard.

Note; this street, for vehicular traffic only,

does not pass through to Martin Luther King

Prec Dist PWD Zip

Keswick Street, B.P., Public way, from 909

Beacon Street to opposite 18 Medfield Street.

```
Street
 21
 1
 8
 02215
Kevin Road, Dor., Public way, from 78
 Sumner Street to approximately 170 feet
 easterly.
 13
 6
 3
 3
 02125
Keyes Street Place, W.R., Private way, from
 near 26 Rossmore Road, running parallel with
 Meehan Street to northeasterly.
 11
 8
 6
 2
 02130
Keystone Street, W.R., Public way, from 43
 Fairlane Road to 36 Glenhaven Road.
      1 - 77, 2 - 78
                                          20
                                          16
                                          6
                                           6
```

```
1 - 77, 2 - 78 20
16
6
6
02132
82 - 138, 83 - 137 20
15
6
6
02132
```

Kiernan Road, W.R., from 25 Furbush Road to 785 Veterans of Foreign Wars Parkway. Public way, from 785 Veterans of Foreign Wars Parkway to approximately 270 feet northwest of 81 Brook Farm Road.

*Private way, from the end of the public way to 25 Furbush Road.

Kilby Place, B.P., Public way, from 44 Kilby Street to approximately 63 feet northeasterly.

Kilby Street, B.P., Public way, from near 100 Milk Street to 67 State Street.

```
Kilmarnock Street, B.P., Public way, from 148 Brookline Avenue to 151 Park Drive.

Odd 21

8
10
02215
Even 5
2
8
10
02215
```

 $\textbf{Kilmer Road,} \ W.R.$

Note; see Joyce Kilmer Road.

Kilsyth Road, Bri., Public way, from 16 Lanark Road to the Boston and Brookline Boundary Line.

71 - 115, 74 - 158 21
12
9
4
02146
123 - 161
21
14
9
4
02146

Kilsyth Terrace, Bri., Public way, from 143 Kilsyth Road to approximately 269 feet southwesterly.

Kimball Street, Dor., Public way, from 1358 Dorchester Avenue to 111 Freeport Street.

Kineo Street, Dor., Private way, from 197 Magnolia Street to 6 Mascoma Street.

King Square, Dor., at the junction of Adams Street and Neponset Avenue.

King Street, Dor., Public way, from between 1688 and 1712 Dorchester Avenue to 119 Neponset Avenue.

1 - 67, 2 - 60	16
	4
	3
	7
	02122
62 - 134, 71 - 173	16
	5
	3
	7
	02122

King Street, Rox., Public way, from 1 Malcolm X Boulevard to 227 Roxbury Street.

*Kingbird Road, W.R., Private way, from American Legion Highway to Sandpiper Lane.

Kingsboro Park, W.R., Public way, from 488 Centre Street to approximately 528 feet southeasterly.

Kingsdale Street, Dor., Public way, from between 9 and 37 Standish Street to 92 Wales Street.

1 - 29, 2 - 24 14 30 - 86, 31 - 89 14

Kingsland Road, W.R., Public way, from 96 Lasell Street to 840 Veterans of Foreign Wars Parkway.

Kingsley Street, Bri., Public way, from 222 North Harvard Street to 25 Travis Street.

 Kingston Street, B.P., Public way, from opposite 27 Edinboro Street to 79 Summer Street.

Kinross Road, Bri., Public way, from 1762 Commonwealth Avenue to 96 Sutherland Road

Kinsale Lane, H.P., Public way, from opposite 143 Milton Avenue to approximately 318 feet northeasterly.

Kirk Street, W.R., Public way, from opposite 70 Crest Street to 25 Montview Street.

Kirkwood Road, Bri., Public way, from 225 Chestnut Hill Avenue to 272 Foster Street.

Kittredge Court, W.R., Public way, from 196 Kittredge Street to approximately 220 feet southeasterly.

Kittredge Park, Rox.

Note; see Alvah Kittredge Park.

Kittredge Street, W.R., Public way, from 444 Beech Street to 4278 Washington Street.

*Kittredge Terrace, W.R., Private way, from 11 Kittredge Street to westerly.

Knapp Street, B.P., Public way, from 15 Beach Street to 18 Kneeland Street.

Note; there is a branch to Knapp Street, from 29 Knapp Street to 83 Harrison Avenue.

Kneeland Street, B.P., Public way, from 769 Atlantic Avenue to 702 Washington Street.

Knight Street, H.P., Private way, from opposite 37 Readville Street to near 1600 River Street.

Knoll Street, W.R., Public way, from 1420 Centre Street to 60 Walter Street.

20 4 5 6 02131 2 - 118, 57 - 95 20 1 5 6 02131 5 6 02131

*Knowles Street, Bri., Private way, from 4 Lake Street to southwesterly.

Knowlton Street, S.B., Public way, from 260 East Eighth Street to 25 Telegraph Street.

```
5
2
5
02127
```

Knox Street, B.P., Public way, from 20 Church Street to approximately 133 feet southwesterly.

Wd

Kosciuszko Circle, Dor., at the junction of Columbia Road, William J. Day Boulevard and William T. Morrissey Boulevard.

Kovey Court, H.P., Public way, from opposite 11 Kovey Road to approximately 145 feet northeasterly.

Kovey Road, H.P., Public way, from 29 Raldne Road to approximately 940 feet northeasterly and southeasterly.

*Kreson Terrace, Chsn., Private way, from 18 Park Street to northwesterly.

Kristin Court, H.P., Public way, from 6 Dodge Road to approximately 155 feet southwesterly.

Street	WdPrec	Dist PWD Zip	Street	Wd	Prec	Dist PWD	Zip
L Street, S.B., Public way, from 1662 Road to between 687 and 701 Eas				1 - 235, 2 - 198	20 10		
Street.	6				6		
20 - 88	6 7				6 02132		
	2			200 - 246	20		
	5				5		
35 - 81	02127 6				6 6		
56 01	5				02132		
	2			237 - 397, 250 - 396	20		
	5 02127				14 6		
83 - 131, 92 - 170	6				6		
	6				02132		
	2 5			409 - 439, 410 - 442	20 5		
	02127				6		
139 - 233	7				6		
	2			452 491 459 549	02132		
	2 5			453 - 481, 458 - 548	20 13		
	02127				6		
172 - 244, 237 - 251	7				6		
	1 2			497 642 554 622	02132 20		
	5			487 - 643, 554 - 632	12		
	02127				6		
Laban Pratt Road, Dor., Public way,	from 32				6		
Boutwell Street to 76 Westglow Street.	16			640 - 776, 651 - 913	02132 20		
	73			770, 031 713	17		
02122	7				6		
	6 105				6 02132		
La Fayette Avenue, B.P., Public way, Endicott Street to 138 Prince Street.	185 3			1100 - 1400	20		
Endicott Street to 130 1 finee Street.	41				17		
	1				6		
02113					6 02167		
La Fayette Mall, B.P., on the Boston running parallel with Tremont Street Boylston Street to Park Street.	eet, from 5			Lake Street, Bri., Public way, Commonwealth Avenue to 480	from 2193		
	38 1			Street. 1 - 219, 2 - 174	22		
02111	1				8		
Lafield Street, Dor., Public way, from 3	34 Centre				9		
Street to 41 Dix Street.	16				4 02135		
	43			180 - 260, 223 - 261	22		
02122	7				10 9		
*La Grange Place, Rox., Private w	av from				4 02135		
opposite 30 Blue Hill Avenue to northy				St. John's Seminary.	02133		
	87			2.000.000.0000.0000.0000.0000.0000.0000.0000	8		
	71				9		
02119					4 02135		
La Grange Street, B.P., Public way,				*Lake Shore Court, Bri., Private v	way, from 204		
Tremont Street to 681 Washington Stre	et. 3 82			Lake Shore Road to approximate			
	82 1			northwesterly.	22		
02116					89 4		
La Grange Street, W.R., Public way,	from near			02135	7		
4765 Washington Street to the Bo							

Newton Boundary Line.

Street	WdPrec	Dist
Lake Shore Road, Bri., from 150 Kenrick S to 138 Lake Street.	Street	
Public way, from 138 Lake Street approximately 1,245 feet southwesterly.	t to	
*Private way, from the end of the public way	ay to	
150 Kenrick Street.	22	
	89 4	
02135	•	
*Lake Shore Terrace, Bri., Private way,	from	
144 Lake Shore Road to approximately 260) feet	
southwesterly.	22	
	89 4	
02135	•	
*Lakeside Avenue, H.P., Private way, from	n 82	
Sprague Street to the Boston and Dec		
Boundary Line.	18	
-	20	
5 02136	8	
Lakeville Road, W.R., Public way, from	n 30	
Beaufort Road to opposite 572 Centre Stree		
	56	
02130	2	
Lamartine Place, W.R., Public way, from	266	
Lamartine Street to Lawndale Terrace.	19	
	66	
02120	2	
02130		
	0	
Lamartine Street, Rox., W.R., Public way, Heath Street opposite Bromley Stree		
approximately 700 feet southerly and then		
an intervale, from 270 Centre Street to 92 C		
Street.	10	
1 - 107, 2 - 206	10 7	
	7	
	2	
	2130	
112 - 252, 113 - 291	19	
	4 6	
	2	
	2130	
252 - 340, 297 - 339	19	
	6 6	
	2	
0	2130	

***Lamartine Terrace,** W.R., Private way, from 269 Lamartine Street to northwesterly. 19

02130

Lambert Avenue, Rox., Public way, from 73 Cedar Street to Kenilworth Street at 27 Dudley Street.
1 - 45, 2 - 90
55 - 73 510 02119 55 - 73 11 2 7 100 02110
02119
Lambert Street, Rox., Public way, from 36 Highland Street to 27 Lambert Avenue. 9 57 10
02119
Lamson Court, E.B., Public way, from 16 Lamson Street to approximately 180 feet northwesterly. 1 11 9
02128
Lamson Street, E.B., Public way, from 307 Maverick Street to opposite 199 Webster Street. 1 - 75, 2 - 26 1
9 02128 32 - 80 1 2 1 9 02128
Lanark Road, Bri., Public way, from 30 Kinross Road to the Boston and Brookline Boundary Line.
1 - 15, 2 - 14, in the Town of Brookline. 16 - 64, 19 - 85 21 12
80 - 84 21 14 9
4 02146 86 - 128, 97 - 127 21 13 9 4 02146
Lancaster Street, B.P., Public way, from 59 Causeway Street to near 107 Merrimac Street. 3 61
02114
Landing Street, E.B., Public way, from Border Street between Maverick Street and Sumner Street to Liverpool Street between Maverick Street and Sumner Street.

Street	WdPrec	Dist PWD Zip	Street	Wd	Prec Dist PWD	Zip
	41 9			02135	4	
02128				Lansdowne Street, B.P., Public way, from	62	
Landor Road, Dor., Public way, from 120	06 Blue			Brookline Avenue to 145 Ipswich Street.	5	
Hill Avenue to 15 Leston Street.	14			-	28	
	54 7			02215	10	
02126	,				•.	
Lands Court, B.P., Private way, from no	ear 227			Lantern Lane, W.R., Public way, from oppose 234 Weld Street to approximately 275 f		
North Street to southeasterly.	3			northeasterly.	20	
	11				66	
02113	1			02131	6	
	110					
Landseer Street, W.R., Public way, from Bellevue Street to 2048 Centre Street.	om 119 20			Larch Place, W.R., Public way, from 375 H Park Avenue to approximately 185 f		
Benevic Succe to 20 to Centre Succe.	14			northwesterly at the M.B.T.A. Railroad.	19	
6	6				12	
02132				6 02131	2	
Landseer Terrace, W.R., Public way, fro						
Landseer Street to approximately 13 southwesterly.	3 feet 20			Larch Street, Bri., Public way, from 79 Kenr Street to 19 South Crescent Circuit.	ick	
Southwesterry.	14			1 - 17	22	
6	6				10	
02132					9 4	
Lane Park, Bri., Public way, from 249				02	135	
Street to 257 Foster Street.	22 89			2 - 82, 19 - 75	22	
	4				4 9	
02135					4	
*Lanesville Terrace, W.R., Private way	, from			02	135	
opposite 22 Arboretum Road to				Larchmont Street, Dor., Public way, from	90	
Washington Street.	19			Greenbrier Street to 62 Waldeck Street.		
	76 2			Odd	17	
02131	2				4	
					3	
*Langdon Place, B.P., Private way				Even 023	124 17	
opposite 220 North Street to southeasterly	7. 3 11			Even	3	
	1				4	
02113				000	3	
Langdon Street, Rox., Public way, from o					124	
457 Dudley Street to 173 Norfolk Avenue				Laredo Street, Dor., Public way, from 1 Devon Street to 120 Stanwood Street.	107 14	
1 - 43, 2 - 68	8 5			Devoil Street to 120 Stallwood Street.	14	
	7				3	
	3			02121		
45 - 85, 70 - 86	02119 8			*Lark Drive, W.R., Private way, fr	om	
15 65, 76 66	6			Hummingbird Lane to approximately 156 f		
	7			westerly.	14	
	3 02119				94 7	
Tarafaul Ball D. B.H. C.				02124	•	
Langford Park , Rox., Public way, fr Copeland Street to approximately 20				Lark Street, S.B., Public way, from 210 (Old	
southeasterly.	12			Colony Avenue to near 10 Frederick Street a	and	
	47			after an interval, from 179 West Eighth Stree		
02119	10			184 West Ninth Street.	7 52	
	LD 1				5	
Langley Road, Bri., Public way, from 14 Avenue to 530 Washington Street.	Breck 22			02127		
Trende to 550 Washington Street.	79					
				ı		

WdPrec Dist PWD Zip Street

Street

Wd

Prec Dist PWD Zip

between 200 and 214 Market Street to

Street	WdPrec	Dist PWD Zip	Street	Wd	Prec Dist PWD	Zip
southeasterly.	22 69			Public way, from 30 Magnolia Street to nea Alexander Street.	r 31	
02135	4			*Private way, from near 26 Alexander Street the M.B.T.A. Railroad.	et to	
Lawrence Street, B.P., Public way,	from 62			Odd	13	
Berkeley Street to 87 Dartmouth Street.					4	
1 - 27, 2 - 26	5 1				7 3	
	2			02	2125	
	1			Even	13	
28 50 20 40	02116				2 7	
28 - 50, 29 - 49	4 1				3	
	2			02	2125	
	1			*Ledge Way, W.R., Private way, from 1	Rlue	
	02116			Ledge Road to East Boundary Road.	18	
Lawrence Street, Chsn., Public way, from					11	
Street to West School Street and interval, from 26 Austin Street to 2				5	6	
Street.	2			02131		
	11			Ledgebrook Road, Dor., Public way, from Meadowbank Avenue to 296 River Street.		
02129	1			Meadowbank Avenue to 296 River Street.	18 14	
					7	
*Lawson Place, E.B., Private way, fi	rom 305			02126		
Princeton Street to southeasterly.	1 10			Ledgedale Road, W.R., Public way, from	80	
1	9			Buchanan Road to 127 Weld Street.	20	
02128					66 6	
Lawton Street, H.P., Public way, from	opposite			02131	O	
17 Colchester Street to approximately				Ledge Hill Road, W.R., from 250 Spring St	treet	
southeasterly.	18			to Walnut Street.	irect	
5	20 8			Public way, from 250 Spring Street to opposit	e 95	
02136	O			Laurie Avenue.		
Lawton Terrace, H.P., Public way,	from 24			*Private way, from 95 Laurie Avenue to Wa		
Lawton Street to approximately 2				Street.	20 16	
northeasterly.	18			6	6	
5	20 8			02132		
02136	o			Ledgewood Road, W.R., Public way, from	361	
Leahaven Road, Dor., Public way,	from 22			Corey Street to opposite 47 Cricket Lanen.	20	
Meadowbank Avenue to between 260				6	20 6	
River Street.	18			02132	·	
	14 7			Lee Street, W.R., Public way, from 95 Card	olina	
02126	,			Avenue to 96 McBride Street.	11	
Leamington Road, Bri., Public way, fro	om 1725				96	
Commonwealth Avenue to 21 Wa				02130	2	
Road.	C				675	
1 - 9	21			Lee Hill Road, W.R., Public way, from South Street at 4155 Washington Stree		
	11 9			approximately 269 feet northwesterly.	- ••	
	4			Odd	19	
2 52 11 67	02135				11 5	
2 - 52, 11 - 67	21 13				2	
	9				2131	
	4			Even	20	
	02135				2 5	
Lebanon Street, Dor., from 30 Magnol	ia Street				2	
to the M.B.T.A. Railroad.				02	2131	

1 272 120 274 22
1 - 273, 130 - 274
near 530 Western Avenue. Note; this is a park road, under the care, control and custody of the D.C.R.
Leo M. Birmingham Parkway, Bri., from North Beacon Street at 1850 Soldiers Field Road to
3 02124
Lenoxdale Avenue, Dor., Public way, from 525 Gallivan Boulevard to Hill Top Street between Granite Avenue and Myrtlebank Avenue. 16
02118
Lenox Street, B.P., Public way, from near 892 Tremont Street to 1855 Washington Street. 9 37
02127
Columbia Road between Farragut Road and P Street to northerly. 6 92
*Lennon Court, S.B., Private way, from
86 2
Lennoco Road, W.R., Public way, from 74 Orchardhill Road to approximately 232 feet northeasterly.
95 6
Leniston Street, W.R., Public way, from 328 Beech Street to 165 Walworth Street at 266 Cornell Street.
02126
*Lena Terrace, Dor., Private way, from a point approximately 155 feet southeast of 90 Lorna Road to northwest of 85 West Selden Street. 18

Odd

Even

Odd

Even

Morton Street to 14 Woolson Street.

Lewis Wharf, B.P., Private way, from 28 Atlantic Avenue to southeasterly.

Street	WdPrec	Dist PWD Zip	Street	Wd	Prec Di	ist PWD	Zip
	11				9		
02110	1			135 - 317, 198 - 306	02128		
Lewiston Street, H.P., Public way, from 18 Frazer Street to 125 Safford Street.	opposite			150 517,150 500	9 1 9		
1 - 39, 2 - 38	18 8				02128		
	5 8 02136			Leyden Street, E.B., Public way, from Bennington Street to 115 Boardman Street	et. 1 13		
42 - 108, 43 - 109	18 15			1 02128	9		
	5 8 02136			Leyland Street, Dor., Public way, from I Street to 11 East Cottage Street.	8 57		
*Lexington Avenue, Chsn., Private v				02125	3		
126 Bunker Hill Street to 7 Concord Av	venue. 2			Libbey Street, W.R., Public way, from c	nnosito		
02129	1			14 Keith Street to 261 Vermont Street.	20 17		
*Lexington Avenue, E.B., Private way Lexington Street to southeasterly.	, from 37			6 02132	6		
	71 9			*Liberty Drive, S.B., Private way			
02128	,			Courthouse Way to Marina Park Drive.	6 12		
Lexington Avenue, H.P., Public way, River Street to 89 Westminster Street.	18			02210	5		
5 02136	15 8			Liberty Mall, B.P., from opposite 24 Street (the Massachusetts State House) Shaw Monument, passing thru the Common to the La Fayette Mall.) at the		
*Lexington Place, E.B., Private way, Lexington Street to southeasterly.	from 53 1 71			02108	38 1		
	9			Liberty Place, S.B., Public way, from 77	7 Proble		
02128 Lexington Square, E.B., at the junction				Street to approximately 130 feet southeas			
Eagle Street, Lexington Street, Shelby S	Street. 1 91 9			02127	25		
02128					·: C		
Lexington Street, Chsn., Public w opposite 113 Bunker Hill Street Monument Square and 2 Tremont Street	to 15			Liberty Square, B.P., at the junct Batterymarch Street, Kilby Street and Street.			
00100	1			02109	1		
02129 Lexington Street, E.B., from 265 Bord to 325 East Eagle Street. Public way, from 325 East Eagle Street Meridian Street.				*Lieutenant Pamela Donovan Road Private way, from opposite 170 Was Street to approximately 260 feet northeas	hington		
*Private way, from 300 Meridian Stre	et to 265			11	94		
Border Street. 1 - 17	1 6			02135			
	1						
	9 02128				_		
2 - 194, 19 - 131	1 7 1			Life Street, Bri., from 155 North Beacon to approximately 272 feet northeast of 7 Street.			

Public way, from 77 Guest Street to 155 North Beacon Street. *Private way, from 77 Guest Street to approximately 272 feet northeasterly. 22 59 4	Lincoln Street, Bri., Public way, from 259 Cambridge Street to opposite 83 Leo M. Birmingham Parkway. 1 - 203, 2 - 130 22 5 9
02135 Lila Road, W.R., Public way, from 19 Calvin Road to 73 Whitcomb Avenue. 19 26 2	02135 140 - 360, 205 - 359 22 2 9 4
02130	02134
*Lilac Terrace, W.R., Private way, from 115 Kittredge Street to approximately 204 feet northwesterly. 18 10 5	Lincoln Street, Dor., Public way, from 265 Adams Street to 1492 Dorchester Avenue. 16 13 7 02122
02131	Lincoln Street, H.P., Public way, from near 85
Lillian Street, E.B., Public way, from 144 Bayswater Street to 101 St. Andrew Road. 1 12 1 9	Harvard Street to 1093 River Street. 18 13 5 02136
02128	Lincoln Triangle, B.P., at the junction of
Lillie Way, W.R., Private way, from 307 Veterans of Foreign Wars Parkway to northwesterly. 20	Columbus Avenue and Eliot Street. 5 12 1 02116
6 02167	Linda Lane, Dor., Private way, from 366 Savin
*Lilly Street, S.B., Private way, from 191 Tudor Street to 182 West Seventh Street. 6 32 5	Hill Avenue to southwesterly. 13 10 3 02125
02127	Lindall Court, B.P., Private way, from 83 Phillips Street to northerly.
Lime Street, B.P., Public way, from near 50 Brimmer Street to 44 River Street. 5 58	02114 48 1
02108	*Lindall Place, B.P., Private way, from 326
*Lincoln Place, Bri., Private way, from 74 Lincoln Street to northeasterly. 22 59	Cambridge Street to southerly. 5 48 1 02114
02135	Lindall Street, W.R., Public way, from 44
Lincoln Place, Chsn., Private way, from 25 Elm Street to northeasterly. 2 51 02129	Cummins Highway to opposite 48 Murray Hill Road. 19 13 5 02131
	*Linden Avenue, H.P., Private way, from
Lincoln Plaza, B.P., at the junction of Essex Street, Lincoln Street and Tufts Street. 3 82 1	opposite 19 Tileston Street to southwesterly. 18 55 8
02111	02126
Lincoln Street, B.P., Public way, from Kneeland Street between Albany Street and Utica Street to 125 Summer Street at Church Green. 3 82 1 02111	*Linden Court, Dor., Private way, from 14 Linden Street to southwesterly. 15 63 02122
V&111	

Wd

Street

Centre Street to Dana Road near Walnut Road.

02132

Avenue.

1 - 61, 2 - 62

71 - 109, 72 - 110

Freeport Street to 48 Juliette Street.

From Adams Street to Juliette Street.

502 East Fourth Street to 9 Thomas Park.

Note; see John F. Lindsay Square.

Greenbrier Street to 70 Waldeck Street.

Hartford Street to opposite 52 Magnolia Street.

Bellevue Street to 287 La Grange Street.

5

3

1 - 19, 2 - 20

25 - 75, 26 - 74

02127

02124

02125

02127

Lindsay Square, B.P.

Prec Dist PWD Zip

	warree Biser was any server	***************************************
Litchfield Street, Bri., Public way, from bet 106 and 130 Lincoln Street to 408 We Avenue.		*Lochdale Road, W.R., Private way, from 3933 Washington Street to approximately 421 feet northwesterly at the M.B.T.A. Railroad. Odd 19
02135		7 6
Lithgow Street, Dor., Public way, from Wainwright Street to 630 Washington Street 1 - 35, 2 - 64		Even 02131 Even 19 11 5
0	02124	02131
43 - 61	16 3 3 7)2124	Lochland Road, H.P., Public way, from 136 Milton Avenue to 24 Summit Street. 18 16 5 02136
Littledale Street, W.R., Public way, from Dale Street to approximately 315 northeasterly.		Lochstead Avenue, W.R., Public way, from 515 Centre Street to 414 Jamaicaway. Odd 19 3 6
02131		2
Livermore Street, Dor., from 568 Cum Highway to Hebron Street between Co Street and Messinger Street. Public way, from 568 Cummins Highwa approximately 100 feet northeast of Stonecrest Road.	urrier	Even 02130 5 6 2 02130
*Private way, from the end of the public w Hebron Street between Currier Street Messinger Street.		*Locke Place, S.B., Private way, from 592 East Fourth Street to northerly.
1 - 25, 2 - 38	18	42 5
	3	02127
27 - 135, 42 - 124	5 7 02126 18 21 5	*Locksley Street, W.R., Private way, from 6 Parley Vale to 87 Robinwood Avenue. 19 56 2 02130
	7	
Liverpool Street, E.B., Public way, from Ce Square near 154 Meridian Street to 90 Su Street.		Lockwood Street, H.P., Public way, from 375 Huntington Avenue to 612 Metropolitan Avenue. 18 85
	41	02136
02128	9	
02128 Livingstone Street, Dor., Public way, from Blue Hill Avenue to 125 Lucerne Street. Odd	1138 14 13 4 7 22124 14	Locust Street, Dor., Public way, from 808 Dorchester Avenue to approximately 200 feet east of 135 Buttonwood Street and after an interval, from Von Hillern Street to approximately 195 feet easterly at the M.B.T.A. Railroad. 7 82 02125
	12 4 7 02124	Locust Street, H.P., Private way, from 51 Blake Street to 48 Tileston Street. Odd 18 5 5 8 02126

Street	WdPrec	Dist PWD Zip	Street	Wd	Prec Dist PWD	Zip
Even	18				56	
	6 5			02132	6	
	8 02126			Long Wharf, B.P., Private way, from Atlantic Avenue to southeasterly.	n 200 3	
Lodgehill Road, H.P., Public way, from Beechmont Street to 267 West Street.	18 22			02110	11 1	
5 02136	8			Longfellow Bridge, from Charles Street City of Boston) to Main Street (in the		
Logan Street, Rox., Public way, from Lambert Avenue to 33 Thornton Street.	9			Cambridge). Note; this bridge, is under the care, contri	ol and	
02119	57 10			custody of the D.C.R.	3 58 1	
Logan Way, S.B.				02114		
Note; see General Lawrence J. Logan Way Lomasney Way, B.P., Public way,				Longfellow Place, B.P., Private way, fro Staniford Street to northwesterly.		
Causeway Street at 150 Staniford Street t 65 Martha Road.	o near			Note; this street, is not for public use.	3 58 1	
	58 1			02114		
02114				Longfellow Street, Dor., Public way, fro Draper Street to 74 Topliff Street.	om 50 15	
Lombard Place, B.P., Private way, fro Prince Street to 4 Thacher Street.	m 84 3 41				73 3	
	1			02122		
02113 Lombard Street, Dor., Public way, fro	m 22			Longmeadow Street, Dor., Public way, near 28 Batchelder Street to 38 Clifton Str	eet.	
Bushnell Street to 13 Carruth Street.	16 83			Odd	8 5 7	
02124	7				3 02119	
London Court, E.B., Private way, from	1 193			Even	8	
London Street to southeasterly.	1 61				6 7 3	
02128	9				02119	
London Street, E.B., Public way, fro Bennington Street to 120 Sumner Street. 44 - 160, 45 - 161	m 73			Longwood Avenue, Rox., Public way, opposite 46 St. Alphonsus Street to the land Brookline Boundary Line.		
44 - 100, 43 - 101	4 1			130 - 144, 135 - 139	10 1	
	9 02128				8 10	
165 - 235, 166 - 216	1 6			153 - 349, 156 - 350	02115	
	1 9				10 8	
	02128				10	
Long Avenue, Bri., Public way, from ne Allston Street to 1315 Commonwealth Ave				350 - 386, 351 - 385	02115 4 10	
7	21 94				8 10	
02134				Langdala Street Day Dulling C	02115	
Long Island, Boston Harbor.	1			Lonsdale Street, Dor., Public way, from Adams Street to 1758 Dorchester Avenue.	11 331	
Long Island Head, Boston Harbor.	1			Odd	16	
Long Terrace, W.R., Private way, fro Heldun Street to southeasterly.	m 17 20				6 3	

Street	WdPrec	Dist PWD Zip	Street	Wd	Prec Dist PWD Zip
Even	7 02124 16			Lorraine Terrace, Bri., Private way, opposite 162 Kelton Street to southwester	·ly. 21 99
	4 3			02134	4
	7 02124			Lothian Road, Bri., Public way, from Chiswick Road to 163 Strathmore Road.	m 146 21
Lorenzo Street, Dor., Public way, Walnut Street to opposite 11 Woodwort	h Street.			9	15 4
10	16 37			02135 Lothrop Street, Bri., Public way, from 4	16 I eo
02122				M. Birmingham Parkway to 15 Ports	
Lorette Street, W.R., from 2081 Centre the M.B.T.A. Railroad. Public way, from 2081 Centre Street to				02135	59 4
15 Hillcrest Street.	opposite			Lotus Avenue, W.R., Private way, from 3.	3 Lotus
*Private way, from 15 Hillcrest Stre M.B.T.A. Railroad.	et to the 20			Street to northeasterly.	11 86
	56 6			02130	2
02132				*Lotus Street, W.R., Private way, fro.	m 319
*Loring Place, H.P., Private way, Loring Street to northwesterly.	18			Forest Hills Street to northwest of Avenue.	
5	18 8				86 2
02136				02130	
Loring Street, H.P., Public way, from 47 Tyler Street to 55 Williams Avenue. Odd	18 18 5			Louder's Lane, W.R., from 1011 Centre S northwesterly. Public way, from 1011 Centre Str approximately 100 feet northwest of Road.	eet to
Even	8 02136 18 17			*Private way, from the end of the public northwesterly.	way to 19 26
	5 8			02130	2
	02136			*Louis Terrace, Dor., Private way, fro	om 382
Loring Street, S.B., Public way, from Eighth Street to 173 West Seventh Street	et. 6			Ashmont Street to northwesterly.	16 63
	22 5			02124	7
02127				Louisburg Square, B.P., Private way	, from
Lorna Road, Dor., Public way, from 94 Street to approximately 750 feet sour	thwest of			opposite 88 Mt. Vernon Street to oppo Pinckney Street.	5
Lena Terrace.	18 14 7			02108	3 8 1
02126	/			Louis D. Brown Way, Dor., Public way, f	rom 10
Lorne Street, W.R., Public way, f Harvard Street to approximately northwest of Wilson Street.				Corona Street to 66 Westville Street.	15 54 3
	94 7			02124	
02124	,			Louis Prang Street, Rox., Public way, from Fenway to 499 Huntington Avenue.	om 230
Lorraine Street, W.R., Public way, Colberg Avenue to 30 Iona Street.	from 103 20			Odd	4 9
Coloring Production 30 Iona Street.	85				7
02131	6				10 02115

Street	WdPrec	Dist PWD Zip	Street	Wd	Prec Dist PWD	Zip
Even	4 10			Lubec Street, E.B., Public way, from 128 Street to near 191 Porter Street.	3 Gove 1 21	
	8 10				9	
	02115			02128		
Lourdes Avenue, W.R., Public way, fr Forest Hills Street to 159 Forest Hills Str	reet. 11			Lucerne Street, Dor., Public way, from Morton Street to 53 Stratton Street.		
	76 2			1 - 127, 34 - 132	14 12	
02130	_				4	
Lovejoy Wharf, B.P., from opposition Causeway Street to the D.C.R. Lock Charles River. Note; this Street, is under the care, con	s at the			2 - 30	7 02124 14 10 4	
custody of the D.C.R.	3				7	
	41 1			122 101 129 102	02124	
02114				133 - 191, 138 - 192	14 13	
Lovell Street, E.B., Public way, from approximately 300 feet southwest of					4 7	
Road to approximately 100 feet north Neptune Road.	neast of				02124	
Neptune Road.	10			*Lucy Street, Dor., Private way, from I		
1 02128	9			Avenue to Enterprise Street.	7 82	
	4				3	
Lovell's Island, Boston Harbor.	1			02125		
Lovis Street, S.B., Public way, from oppogold Street to opposite 197 West Fifth S				Ludlow Street, Chsn., Public way, from 1 Street to near 25 Mead Street.	6 Eden 2 61	
02127	5				1	
02127				02129		
Lowell Court, B.P., Private way, from Ta Street to southeasterly.	mworth 3 82			Lyall Street, W.R., Public way, from 58 Farm Road to 47 Vermont Street.	Brook 20 17	
00116	1			6	6	
02116				02132		
*Lowland Place, E.B., Private way, fr Everett Street to southwesterly.	1 11			*Lyall Terrace, W.R., Private way, from 9 Street to southwesterly.	2 Lyall 20 17	
02128	9			6 02132	6	
Lowney Lane, H.P., Note; see Irene Lowney Lane.				Lydon Way, Dor. Note; see Monsignor Patrick J. Lydon Wa	V	
,				Lyford Street, Dor., Public way, from on 180 Stratton Street to opposite 112 Wo	pposite	
Lowney Way, Chsn., Public way, from 1	Bunker			Avenue.	14 10	
Hill Street to 15 Chestnut Street. Note; the portion of Lowney Way, f	rom the			4 02124	7	
junction of Adams Street and Mt. Vernoto 15 Chestnut Street, is under the care, and custody of the MassDOT.				Lynde Street, B.P., Public way, from Cambridge Street to approximately 13 northerly.		
	1			Odd	3	
02129					6 1	
Loyola Circle, W.R., Public way, from					1	
Grange Street to approximately 53 southeasterly.	20 feet			Even	02114	
•	10			2.0	5	
6 02132	6				8	

Street Wd	Prec Dist PWD Zip	Street	Wd	Prec Dist PWD	Zip
1			southwesterly.	21	
02114	•		9	13 4	
Lynde Street, Chsn., Public way, from Arrow Street to New Rutherford Avenue between			02135	4	
Austin Street and Rutherford Avenue.			Lynn Street, B.P., Public way, from 51 C	ooper	
11			Street to 34 Thacher Street.	3	
1				41	
02129				1	
Lyndeboro Place, B.P., Private way, from			02113		
Charles Street South to northeasterly. 12 02116			*Lynnville Terrace, Dor., Private way, opposite 202 Washington Street to the M.I Railroad.		
Lyndeboro Street, Chsn., Public way, from opposite 14 Essex Street to opposite 11			02121	3	
Middlesex Street. 2			Lyon Street, Dor., Public way, from 80 A Street to 1287 Dorchester Avenue.	dams	
02129			Odd	15	
02129				4	
Lyndhurst Street, Dor., Public way, from				3	
opposite 29 Allston Street to 554 Washington				3	
Street. 17				02122	
64			Even	15 9	
7				3	
02124				3	
Lyne Road, Bri., Public way, from opposite 95 Union Street to approximately 271 feet				02122	

Madison	Park	Cor	urt, Rox.,	Private w	vay, from
Dewitt	Drive	to	Shawmu	t Avenue	between

Street	WdPrec	Dist PWD Zip	Street	Wd	Prec Dist PWD	Zip
30 - 188, 43 - 187	13 4			021	5 27	
190 - 270, 191 - 275	7 3 02125 14 1 4 3			Malbert Road, Bri., from 461 Washington Str to approximately 114 feet southwest of 11 Eg Way. Public way, from 461 Washington Street opposite 11 Egan Way.	eet gan	
Mahler Road, W.R., Public way, from Washington Street to approximately 44 northwesterly at the M.B.T.A. Railroad 5 02131	3947			9 02135 Malcolm Road, W.R., Public way, from Whitcomb Avenue to 143 Whitcomb Avenue.	10 4 76	
Mahoney Square, B.P., at the juncti				02130	2	
Atlantic Avenue and Fleet Street. 02113	3 11 1			Malcolm X Boulevard, Rox., Public way, fr 1350 Tremont Street to 2387 Washington Stre		
Maida Terrace, H.P., Public way, from 968 Street to approximately 200 feet southwes	terly.			10 02120	1	
15	18 58			Malden Street, B.P., Public way, from 5	519	
02136				Albany Street to 618 Harrison Avenue Wareham Street.	at 8 12	
Main Street, Chsn., Public way, from Square to the Boston and Somerville Bo Line. 1 - 229, 2 - 258				02118 Malia Terrace, Bri., Public way, from 3 Reservoir Road to the Boston and New Boundary Line.	330	
233 - 399, 264 - 398	1 1 02129 2 6			9 02167 Mallard Avenue, Dor., Public way, from n		
401 - 663, 402 - 626	1 1 02129 2 7			145 Millet Street near Talbot Avenue to 18 N England Avenue.	ew 17 54 7	
Mail 160 A DD D15	1 1 02129			Mallet Street, Dor., Public way, from 555 Ada Street to 50 Florida Street.	ms 16 63 7	
Maitland Street, B.P., Public way, from no opposite 806 Beacon Street to Overland S David Ortiz Drive.				02124 Mallon Road, Dor., Public way, from Bowdoin Avenue to 91 Rosseter Street.	14	
02215	01				44 3	
Major Michael J. O'Connor Way, S.B., way, from 636 Dorchester Avenue to op 10 Kemp Street. Odd						
Even	2 5 02127 7 7 2			02126 Malvern Street, Bri., Public way, from oppose 74 Ashford Street to 1 Brighton Avenue Commonwealth Avenue. 1 - 53, 2 - 24		

Street	WdPrec	Dist PWD Zip	Street	Wd	Prec Dist PWD	Zip
30 - 54	9 4 02134 21			*Mann Street, W.R., Private way, from Running Brook Road to 5080 Washing Street.		
	4 9			02132	6	
Malverna Road, W.R., Public v	4 02134 vay from 18			Manning Street, W.R., Public way, from Gilman Street to 27 Mt. Calvary Road.	18	
Ethel Street to 149 Metropolitan A				02131	75 2	
5 02131	6			Manor Street, Dor., Public way, from	24	
Mamelon Circle, Dor., Public w River Street to 397 River Street.	ray, from 383			Rosselerin Road to 42 Westglow Street.	16 73 7	
	44 7			02122	,	
02126 Manchester Street, Dor., Public				Mansen Court, H.P., Public way, from 10 Ko Road to approximately 185 feet northwester!	y.	
opposite 44 Standard Street to 71 7 1 - 233, 2 - 198				19	18 58	
	14 3			02136		
	7 02126			Mansfield Street, Bri., Public way, from Easton Street to near 350 Lincoln Street.		
236 - 256, 237 - 257	18			1 - 41, 2 - 48	22	
	4 7				9 4	
	02126			45 - 57, 52 - 58	2134 22 1 9 4 2134	
Manila Avenue, H.P., from near 11 to opposite 70 Chesterfield Street.	Bunker Street			*Mansur Street, H.P., W.R., Private way, f near 115 Grew Avenue to 340 Metropol	rom litan	
Public way, from opposite 70 Ches to 24 Norton Street.				Avenue.	18 95 8	
Private way, from opposite 24 No near 11 Bunker Street.				02131	5 20	
Odd	18 20 5			Manthorne Road, W.R., Public way, from 1 Centre Street to 530 Veterans of Foreign V Parkway.		
	8 02136			1 - 83	20 7	
Even	18 19 5			02	6 6 2132	
	8 02136			2 - 112	20 18	
Manion Road, H.P., Public way, fr Street to 140 Westminster Street.	om 65 Safford 18 85 8			02 85 - 171	6 6 2132 20	
02136	O				19 6	
Manley Street, Dor., Public way, 10 Newkirk Street to 34 Victory Ro				116 - 260, 179 - 259	6 2132 20 20	
02122	,			02	6 6 2132	

Street	WdPrec	Dist PWD Zip	Street	Wd	Prec Dist PWD	Zip
Manton Terrace, Bri., Public way, fr Brainerd Road to the Boston and Bra Boundary Line.				Maple Street, W.R., Public way, Centre Street to 307 Corey Street. 1 - 159, 2 - 142	from 1829 20	
<u> </u>	59 4				18 6	
02134	4				6	
Mapes Street, Dor., Public way, from opportunity Park Street to approximately 410 southeasterly.				150 - 260, 163 - 259	02132 20 20 6 6	
02122	/				02132	
Maple Court, Rox., Private way, from o 77 Maple Street to southeasterly.	pposite 12 77 10			Maple Street Footway, W.R., Public 245 Maple Street to 630 Veterans Wars Parkway.		
02121				02132	Ü	
Maple Lane, W.R., Private way, from 23 Street to northeasterly. 6 02132	Maple 20 18 6			*Maple Terrace, W.R., Private way Maple Street to approximately northeasterly.		
Maple Place, B.P., from 29 Oak Street to a	near 16			6 02132	6	
Pine Street. Public way, from near 16 Pine Street to 9 . Court.	Johnny			*Maple Leaf Drive, H.P., Private wa Turtle Pond Parkway to approximate		
*Private way, from 9 Johnny Court to 2 Street.	29 Oak 3			southwesterly.	18 19	
	82 1			5 02136	8	
02111	-			Mapleton Street, Bri., Public way, fro		
*Maple Place, W.R., Private way, fre Seaverns Avenue to southwesterly.	om 21 19 66			294 and 310 Market Street to 4-Street.	22 39	
02130	2			02135	4	
*Maple Road, W.R., Private way, from Centre Street to 9 Dana Road.	n 2484 20			Maplewood Street, W.R., Public way St. Theresa Avenue to 4873 Washingt		
6	15 6			10	66	
02132	O			02132		
Maple Street, H.P., Public way, from 122: Street to Walnut Street below Fair Avenue.				Marbury Terrace, Rox., Public way Amory Street to approximately northwesterly at the M.B.T.A. Railrox	341 feet	
5 02136	8			02130	2	
Maple Street, Rox., Public way, from o	pposite			Marcella Street, Rox., Public way, fro 153 Centre Street to 2849 Washington		
59 Georgia Street to 236 Seaver Street. 1 - 21	12 2			1 - 71, 2 - 44	11 2 7	
	7 10 02121			75 - 147, 80 - 144	10 02119 11	
2 - 120, 23 - 121	12 7 7			75 177,00 191	1 7 10	
	10 02121				02119	
	02121			March Avenue, W.R., Public way Bellevue Street to 143 Park Street.	y, from 30 20	

Bellevue Street to 143 Park Street.

Street

Street to approximately 335 feet northerly.

88 Prince Street to 8 Sheafe Street.

Georgetowne Drive to southeasterly.

Arlington Street to 249 Harrison Avenue.

March Avenue to southeasterly.

Avenue to southeasterly.

02132

02132

02132

02126

4

02124

02113

02136

02136

02111

Street

Park Avenue.

southwesterly.

02	12	8
----	----	---

Marion Street, E.B., Public way, from between 220 and 236 Bremen Street to 417 Meridian Street.
1 - 25, 2 - 30
1
6
02128
27 - 111, 34 - 114
1
6
02128
113 - 189, 116 - 188
6
1
02128
191 - 255, 192 - 258
5 1
6
02128
Marion Street, H.P., Private way, from 8 Ernest Avenue to the Boston and Dedham Boundary Line. 18 20 6 8

*Marion Street, W.R., Private way, from Florence Street to near 19 Harrison Street.	200 19
	13
5	2
02131	

Mariposa	Street,	H.P.,	Public	way,	from	94
Blake Stre	eet to 114	4 Wood	d Avenu	e.		18
						65
						8

02126

02136

Mark Street, Rox., Public way, from 124 Day Street to approximately 204 feet southeasterly.

		10
9		6
10		
02130		

Market Square, Bri., at the junction of Market Street and Washington Street. 22 39 4

02135

Market Street, B.P., Public way, from 48 Canal Street to near 155 Friend Street. 3 61

Market Street, Bri., Public way, from 19 M. Birmingham Parkway to 365 Wash Street.	
124 - 170	22 5 9
125 - 359	4 02135 22 12 9 4
190 - 274	02135 22 6 9
276 - 422, 363 - 439	02135 22 3 9 4 02135
Marksdale Street, Rox., Public way, fr Harrishof Street to 171 Townsend Street.	rom 91 12 27 10
Marlborough Street, B.P., Rox., Public from 6 Arlington Street to 10 Charlesgate 1 - 99, 2 - 100	East.
101 - 199, 102 - 198	5 6 8 1 02116 5 7 8
200 - 324, 201 - 325	02116 5 8 8
334 - 470, 335 - 469	02116 5 9 8 1/10 02115
Marlin Road, W.R., from 360 Corey St	
Seymour Road. Public way, from 360 Corey Streapproximately 333 feet southwesterly. Private way, from the end of the public Seymour Road. 6 02132	
*Marlin Way, Dor., Private way, from 20 Street to 21 Orchardfield Street.	Fenton 15 63 3

Street	WdPrec	Dist PWD Zip	Street	
*Marlou Terrace, W.R., Private way, from Lamartine Street to northwesterly.	19 66			Martha Road Street at Lev
02130	2			02114
Marlowe Street, Dor., Public way, from 239 Street to 12 Vinson Street.	Park 16 13			*Martha W from 35 Edg feet southeas
02124	,			00110
Marmion Street, W.R., Public way, from Cornwall Street to 8 Germania Street.	m 33 11 66 2			02119 Martin Stree Grange Stree
02130	2			6
Marotta Way, S.B. Note; see Orton-Marotta Way.				02132
Marr Bridge, Dor. Note; see John T. Marr Bridge.				
Marsh Lane, B.P., Public way, from Square to 35 Union Street.	Creek 3 61 1			Martin A. C Chelsea Stree Note; this i
02108	I			una custoay
Marsh Street, Dor., Public way, from Gallivan Boulevard to Hallet-Davis Street.	16 16 12 7			02128 *Martin Lut Baker Street
*Marshall Block, Chsn., Private way, fro Chappie Street to northwesterly.	om 50 2 71			Parkway (in Road (in the Cemetery. 6 02132
02129	•			Martin Lutl
Marshall Place, Chsn., Private way, fro Chappie Street to northwesterly.	m 40 2 71 1			Public way, 2805 Washin 1 - 167
Marshall Street, B.P., Public way, from	149			
Hanover Street to 41 Union Street.	3 61 1			169 - 30
02108	1			
Marshall Street, W.R., Private way, fro Spring Street to northwesterly.	m 97 20 56 6			*Martinwood
02132	-			
Marshfield Street, Dor., Rox., Public way 28 Clifton Street to 279 Norfolk Avenue.	7, from 8 6 7 3			02130

7 3

18 22

8

02119

02136

*Marston Street, H.P., Private way, from 175

Austin Street to the M.B.T.A. Railroad.

Grew Avenue to southwesterly.

Street	WdPrec	Dist PWD Zip	Street	Wd	Prec Dist PWD	Zip
	95 8			Mason Street, B.P., Public way, from Av Street near Tremont Street to 30 West Street.	ery 3	
02131	0			Street hear Tremont Street to 30 West Street.	82	
Mary Boyle Way, S.B., Public w	av from				1	
General Jozef Pilsudski Way to Jos				02111		
Street.	7			Mason Street, H.P., Public way, from 1484 H		
	62 5			Park Avenue to the Neponset River Reservation	on. 18	
02127				18	58	
Maryknoll Street, Dor., Public way, Manchester Street to between 1061 Morton Street.				02136		
Odd	18					
	1 4					
	7					
Even	02126 17					
Even	14					
	3					
	7 02126					
Maryknoll Terrace, Dor., Public way						
Maryknoll Street to approximately				Massachusetts Avenue, B.P., Dor., Rox., Pul- way, from between 704 and 716 Columbia Ro	olic	
northwesterly.	18			at Edward Everett Square to Harvard Bridge		
	14 7			the Charles River.		
02126	,			Note; the portion of Massachusetts Aven from Boylston Street to Newbury Street,		
Maryland Street, Dor., Public way, fro Bay Street to between 77 and 87 S	m near 34 Savin Hill			under the care, control and custody of MassDOT.	the	
Avenue.	1.5			1 - 61, 2 - 128	5 9	
Odd	15 6				8	
	3				/10	
	3 02125			83 - 127	5	
Even	13				10	
	10			1	8 /10	
	3 3			02		
	02125			134 - 152, 135 - 199	4	
Mascoma Street, Dor., Public way,	from 76				6 8	
Lawrence Avenue to 209 Quincy Stree					/10	
2 - 20, 15 - 21	14 1			02 156 - 284, 201 - 221	115 4	
	4			130 204, 201 221	5	
	3 02121			1	7	
5 - 9	13			02	/10 115	
	1			225 - 295	4	
	7 3				7 8	
	02121			1	/10	
Mascot Street, Dor., Public way, from	n opposite			200 278		
15 Mountain Avenue to 339 Norfolk St	treet. 14			290 - 378	4 5	
4	13 7				7	
02124	•			1 02	/10 115	
*Mason Court, Chsn., Private way,	from 62			299 - 367	4	
Sullivan Street to southeasterly.	2				8	
,	51			1	7 /10	
02129	1			02		
V212/						

Street	WdPrec Dist PW	D Zip Street	Wd	Prec Dist PWD Zip
390 - 400	9			64
	2 7		02124	7
	1/10		Mather Street, Dor., Public way, from	a 20 Allston
391 - 635	02115 9		Street to 1635 Dorchester Avenue.	1 29 Aliston
331 050	3		1 - 11, 2 - 36	16 3
	7 1/10			3
402 (20	02115			7 02124
402 - 630	9 2		15 - 59, 38 - 60	17
	7 1/10			6 4
	02118			7 02124
648 - 840, 649 - 841	8 2		Madamar Band Dan Bakii ama	
	2		Matignon Road, Dor., Public way Manor Street to 131 Train Street.	16
	1/10 02118			73 7
842 - 1086, 851 - 1085	8		02122	,
	6 7		Mattakeeset Street, H.P., Public	
	1/3/10 02118		between 99 and 123 Edgewater D River Street.	rive to 644
1087 - 1097	7		Odd	18
	9 2			5 5
	3			8
1088 - 1180	02118 7		Even	02126 18
	8			4 4
	2 3			8
1101 1200 1182 1210	02125 7			02126
1101 - 1309, 1182 - 1310	9		Mattapan Square, Dor., at the junct Hill Avenue, Cummins Highway	
	2 3		Street.	18
	02125		1/4/21	
Massachusetts Turnpike, B.P., Bri.,			4/5	
75 Kneeland Street to the Boston and Boundary Line and after an interval,			7/8 02126	
Boston and Brookline Boundary Li			Mattapan Street, Dor., Public way	y, from 205
Boston and Newton Boundary Line. Note; this turnpike, is under the car	re, control		Almont Street to 1387 Blue Hill Ave	nue. 18 35
and custody of the MassDOT.				7
Massasoit Street, H.P., Public way, River Street to the Neponset River Res			02126	
-	18		*Matthew Street, Dor., Private	
5	58		opposite 278 Norfolk Street to northe	easterly. 17 74
02126			02124	7
Matchett Street, Bri., from 20 Bellam	y Street to			. from 200
687 Washington Street. Public way, from 687 Washington St	reet to 95		Matthews Street, B.P., Public way Congress Street to between 100 and	
Perthshire Road.			Street.	3 61
*Private way, from 95 Perthshire Ro Bellamy Street.	oad to 20 22		00110	1
-	13		02110	
9 02135	4			
*Mather Court, Dor., Private way,	from 56		Maurice J. Tobin Bridge, Chsn., Cl Chelsea Street near Henley Street (in	
Mather Court, Dor., Private way, Mather Street to opposite 42 Sharp Str			Boston) over the Mystic River to F	ourth Street
			(in the City of Chelsea).	2

Street	warrec	Dist PWD Zip	Street	wa	Pred
	21 1			02119	10
02129	1				
Maverick Square, E.B., Public wa between 127 and 147 Maverick S between 190 and 202 Sumner Street.	Street to 1 31			Mayfield Street, Dor., Public way, Bakersfield Street to 1011 Dorchester A 1 - 41, 2 - 40	Avenue. 13 8 3
02128	9				3 02125
Maverick Street, E.B., Public wa opposite 40 New Street to approxima feet southeast of 2 Jeffries Street. 1 - 25, 2 - 118				64 - 80, 65 - 81	13 6 3 3
1 20,2 110	4				02125
41 - 177, 140 - 180	1 9 02128 1			Mayhew Street, Dor., Public way, 1 Boston Street to 70 Roseclair Street.	from 230 7 92 3
177,140 100	3			02125	3
101 205 104 207	1 9 02128			Maynard Street, W.R., Public way, from Street to 402 Poplar Street.	n 40 Dale 18 95
181 - 305, 184 - 306	1 2				8
	1			02131	
307 - 409, 312 - 410	9 02128 1 1			*Maywood Park, Rox., Private way, Maywood Street to northeasterly.	12 47
	1 9			02119	10
	02128			Maywood Street, Rox., Public way,	from 249
Maxfield Street, W.R., Public way, Bellevue Street to 333 La Grange Street				Blue Hill Avenue to 368 Warren Street. Odd	12 6
6 02132	6				7 10 02119
Maxwell Street, Dor., Public way, Milton Avenue to 60 Nelson Street.	17 10			Even	12 4 7
7 02124	7				10 02119
May Street, W.R., Public way, from 91 Street to opposite 257 Pond Street.	7 Centre 19 26 2			*Maywood Terrace, Rox., Private way Maywood Street to southwesterly.	y, from 13 12 67
02130	2			02119	10
Maybrook Street, Dor., Public way, f Glenway Street to 83 Greenwood Street				McArdle Bridge, E.B., Chelsea. Note; see Andrew P. McArdle Bridge.	
02121	3			McBride Street, W.R., Public way, South Street to opposite 3520 W	
Maybury Street, Rox., Public way, Holborn Street to 35 Quincy Street.	from 22 12 67 3			Street. 1 - 129	11 10 6
02121	5				2 02130
Mayfair Street, Rox., Public way, from 45 Elmore Street to near 165 Martin King Jr. Boulevard. Note; the portion of Mayfair Street a Luther King Jr. Boulevard, is a set of sta	n Luther at Martin			2 - 128	11 9 6 2 02130
	37				

WdPrec Dist PWD Zip Street

 $\mathbf{W}\mathbf{d}$

Prec Dist PWD Zip

Street

Street	WdPrec	Dist PWD Zip	Street	Wd	Prec Dist PWD	Zip
130 - 174, 130 - 175	11 8 6			*McKenna Terrace, W.R., Private way, 1 1940 Centre Street to the M.B.T.A. Railroad.		
	2 02130			6 02132	6	
McClellan Highway, E.B. Note; see William F. McClellan Highway	ay.			McKinley Square, B.P., Public square, the c space around the Custom House between	open 1 74	
McCormick Square, E.B., at the jurn Jeffries Street, Sumner Street and Street.				Central Street and 175 State Street.	3 61 1	
	11 9			02109	200	
02128	220			McKone Street, Dor., Public way, from Neponset Avenue to 961 William T. Morri Boulevard.		
McCraw Street, W.R., Public way, f Belgrade Avenue to approximately northerly at the M.B.T.A. Railroad.				3 02122	10 10 7	
02131	6			McLellan Street, Dor., Public way, from Blue Hill Avenue to 27 Bradshaw Street.	682	
McCraw Street Footway, W.R., Pub from opposite 87 Guernsey Street to 2 Street.				Odd	14 7 4	
Sirect.	85 6			02	3 2121	
02131	Ü			Even	14 6	
*McDonald Avenue, Bri., Private way, Everett Street to opposite 15 Speedway				02	4 3 2121	
1	94			McManus Court, Chsn., Private way, from		
02134				St. Martin Street to northwesterly.	2 71	
*McDonough Court, H.P., Private way Readville Street to northwesterly.	18			02129	1	
5 02136	20 8			*McNulty Court, Chsn., Private way, from Medford Street to O'Reilly Way betw Monument Street and Tufts Street.	veen 2	
McDonough Way, S.B. Note; see Colonel Michael J. McDonou	gh Way.			02129	21 1	
McGovern Footbridge, Dor. Note; see Reverend James L. M Footbridge.	IcGovern			*Meacham Street, H.P., Private way, f American Legion Highway near Clare Avo	enue	
McGreevey Way, Rox., Public way, Parker Street to approximately 2 northwest of 21A Cornelia Street.				to southeast of 130 Bradlee Street.	18 85 8	
Odd	10 1			02136	0.6	
	8 10 02120			*Mead Street, Bri., Private way, from Raymond Street to northeasterly.	22 29	
Even	10 2			02134	4	
McKay Place, E.B., Public way, fi	8 10 02120			Mead Street, Chsn., Public way, from Bunker Hill Street to opposite 364 Main Stre Note; there is a portion of Mead Street, between Bunker Hill Street and Russell Street, that	eet. weet	
Maverick Street to approximately northeasterly.	126 feet 1			stairway. 1 - 39, 2 - 58	2	
02128	21 9				6 1 1	

Street	WdPrec	Dist PWD Zip	Street	Wd	Prec Dist PWD Zip
41 - 61	2				1
	5 1			152 - 266	02129 2
	1 02129				4 1
Mead Street Court, Chsn., Private wa					1
opposite 25 Mead Street to northwesterly	·. 2			270 - 420	02129 2
	61 1				5 1
02129					1 02129
Meadow Road, H.P., Public way, from Neponset Valley Parkway to approximately				283 - 565, 424 - 566	2
1,800 feet southwesterly.	18 20				7 1
5	8				1 02129
02136 Meadowbank Avenue, Dor., from 24	n Divor			Medway Street, Dor., Public way, fr	
Street to southwesterly.				Adams Street to 6 Ventura Street.	17 13
Public way, from 240 River St approximately 27 feet southwest				3	7
Ledgebrook Road.				02124	
*Private way, from the end of the public southwesterly.	way to 18			*Meehan Place, W.R., Private way, 1 Green Street to southwesterly.	from 173 11
	14 7			Green Street to southwesterry.	76
02126	,			02130	2
Meadowview Road, H.P., Public way,				Meehan Street, W.R., Public way,	
Stanbro Street to approximately 2 southwest of 75 Millstone Road.	18			Rossmore Road to Williams Street at the 3492 Washington Street.	he rear of 11
5	20 8				86 2
02136				02130	2
Mechanic Street, B.P., Private way, fr Hanover Street to southeasterly.	om 221 3			Melba Way, H.P., Public way, from 98 Street to 52 Tacoma Street.	
	31			Street to 32 Tacoma Street.	18 85
02113	1			02136	8
Medallion Avenue, S.B., Public way, fr				Melbourne Street, Dor., Public way, 1	from 147
Street to West First Street between A St B Street.	6			Centre Street to 112 Welles Avenue.	16 33
	12 5			02124	7
02210				02124 Melcher Street, S.B., Public way, from	onnosite
Medfield Street, B.P., Public way, from 4 Drive to 134 St. Mary's Street.	52 Park 21			319 A Street to 253 Summer Street.	6
Bire to 13 i St. Mary 5 Succes.	18				12 5
02215	10			02210	
Medford Street, B.P., Public way, fr				Mellen Street, Dor., Public way, from 11 Montague Street to 32 Ocean Street.	11
Causeway Street to 92 North Washington	Street.				94 7
	11			02124	,
02114				*Mellish Road, Dor., Private way, fr	om 1044
Medford Street, Chsn., Public way Chelsea Street between Thirteenth Str				Adams Street to southeasterly. North side.	16
Vine Street to 525 Main Street and r					11 3
Bunker Hill Street. 1 - 281, 2 - 146	2				7
	2 1			South side.	02124 17
	•				13

Melnea Cass Boulevard, B.P., Rox., Public way, from Columbus Avenue near St. Cyprian's Place to 811 Massachusetts Avenue.

At Massachusette Avenue.

10 02119

2

From Albany Street to Massachusetts Avenue. 8 3

7 10 02120

From Albany Street to Washington Street. 8

7 10 02120

From Columbus Avenue to Washington Street. 9

Melrose Street, B.P., Public way, from 138
Arlington Street to 99 Broadway. 5
12

02116

Melton Road, Bri., Public way, from opposite 48
Blenford Road and 4 Nottinghill Road to 57
Wallingford Road. 21
13
9

02135

Melville Avenue, Dor., Public way, from 1607

Dorchester Avenue to 510 Washington Street.

1 - 107/	17
	6
	4
	7
	02124
2 - 114	17
	3
	4
	7
	02124
115 - 131	16
	3
	3 3
	7
	02124
118 - 128	16
	1
	3
	7
	02124

Melville Lane, Dor., Public way, from 1 Melville Avenue to approximately 167 feet southeasterly. 17

and State Street.

Street	WdPrec	Dist PWD Zip	Street	Wd	Prec	Dist PWD	Zip
	11				9		
02110	1			230 - 300, 235 - 271	02128 1		
*Mercedes View Street, W.R., Private way, Beechland Circle to Beram Avenue.					6 1 9		
Beechiand Circle to Beram Avenue.	18 11				02128		
5 02131	6			273 - 375, 306 - 408	1 7		
Mercer Street, H.P., Public way, from Tileston Street to approximately 214 northeasterly.	feet 18 55			379 - 501, 412 - 480	1 9 02128 1 8		
02126	8				1 9		
Mercer Street, S.B., Public way, from Colu Road between James O'Neill Street and Harbor Street to 172 Dorchester Street. 1 - 85				Merlin Street, Dor., Public way, Athelwold Street to 537 Park Street.	02128 from 8 17 14		
	2			02124	3		
2 - 52	5)2127 7 4			Merola Park, Dor., Public way, from op Cookson Terrace to 31 Crossman Street	. 18 24		
	2 5			02126	7		
68 - 134, 89 - 133)2127 7 6 2 5)2127			Merriam Street, W.R., Public way, Brookside Avenue to 5 Minton Street. Note; there is a branch to Merriam Str 16 Merriam Street to approximately northwesterly.	eet, from		
Merchants Row, B.P., Public way, from Cha	atham			02130			
Street to between 84 and 92 State Street. 1 - 35, 2 - 54	3 6 1 1			Merrill Street, Dor., Public way, from Street to 22 Glenarm Street. Odd	14 4 4 3		
37 - 45	3 1 1 1 02109			Even	02121 14 6 4 3 02121		
Mercier Avenue, Dor., Public way, from Alicia Road to 1989 Dorchester Avenue.	m 76 17 43 7			Merrimac Street, B.P., Public wa opposite 150 Staniford Street to 50 Street.	y, from		
Meredith Street, W.R., Public way,	from			02114	1		
opposite 93 Clement Avenue to 55 Ke Street.				Merritt Street, W.R., Private way, Custer Street to southeasterly.	11 96		
02132				02130	2		
Meridian Street, E.B., Public way, from Andrew P. McArdle Bridge to between 12 144 Maverick Street near 46 Maverick Squ 1 - 167, 2 - 156	7 and			*Merton Place, Rox., Private way, 1 Centre Street to northwesterly.	From 137 11 17 10		
	1			02119			

Meshaka	Street.	, W.R.,	from	5316	Washington
Street to	the E	Boston	and I	Dedham	Boundary
Line.					

Public way, from 5316 Washington Street to approximately 322 feet southeasterly, northeasterly and southwesterly.

*Private way, from the end of the public way to the Boston and Dedham Boundary Line. 20 15 6 02132

Messinger Street, Dor., from 41 Livermore Street to 67 Woodhaven Street.

Public way, from 38 Brockton Street to 158 Colorado Street.

*Private way, from 67 Woodhaven Street to 37 Brockton Street and after an interval, from 159 Colorado Street to 146 Alabama Street and after an interval, from 83 Hebron Street to 41 Livermore Street.

Odd	18
	3
	5
	7
	02126
Even	18
	21
	5
	7
	02126

Metcalf Street, W.R., Public way, from 94
Durnell Avenue to 66 Penfield Street. 20
25
6

02131

Metropolitan Avenue, H.P., W.R., from a point approximately 425 feet northwest of 4407 Washington Street to 121 Pierce Street and after an interval, from 490 Truman Parkway to the Boston and Milton Boundary Line.

Public Way, from a point approximately 425 feet northwest of 4407 Washington Street to 121 Pierce Street and after an interval, from a point approximately 138 feet southeast of 490 Truman Parkway to 3 Edith Street and after an interval, from opposite 110 Beacon Street to the Boston and Milton Boundary Line.

*Private way, from 490 Truman Parkway to approximately 138 feet southeasterly and after an interval, from 4 Edith Street to 110 Beacon Street.

oct.	
1 - 23, 2 - 26	20
	9
	5
	6
	02131
34 - 112, 39 - 265	18
	10
	5

116 - 434, 273 - 431	6/8 02131 18 9 5
439 - 631	6/8 02131 18 14
442 - 640	5 8 02136 18 8
641 - 769, 646 - 768	5 8 02136 18 15 5
840 - 982, 841 - 983	8 02136 18 16 5
Metropolitan Circle, H.P., Public way, from Metropolitan Avenue to approximately 1 northeasterly.	8 02136 om 230 63 feet 18
02131 Meyer Court, W.R., Public way, from 43	
Street to approximately 140 feet southwes	sterly. 19 66
Meyer Street, W.R., Public way, from 6 Park Street to approximately 220 feet not of opposite 34 Catherine Street.	Organ rthwest 19 12 6
Miami Avenue, W.R., from 43 Cass Street Johnson Street. Public way, from 43 Cass Street to approxi 95 feet southwest of Earnshaw Street.	
*Private way, from the end of the public 64 Johnson Street.	20 16
6 02132 *Miami Terrace, W.R., Private way, fr	
Miami Avenue to Powell Street. 6 02132	20 16 6
Michael Road, Bri., Public way, from o the rear of 21 Rushmore Street to approximate 210 feet northwesterly.	

	Street WdPre	ec Dist PWD Zip	Street	Wd	Prec Dist PWD	Zip
02135	4			02126	7	
Michaelangelo St	reet, B.P., Public way, from 48 to approximately 124 feet 3 21			Miles Street, Rox., Public way, from between and 92 Bragdon Street to 89 West Walnut Par		
02113	1			10 02119		
	e, Dor., Public way, from 21 o opposite 102 Erie Street.			Milford Street, B.P., Public way, from Shawmut Avenue to 532 Tremont Street. 02118	3 72 1	
Even	02121 14 6 4 3 02121			Milk Street, B.P., Public way, from 70 East In Row to 310 Washington Street. 1 - 23	3 6 1 1	
Dorchester Avenu	S.B., Public way, from 480 to 339 Dorchester Street. 7 52 5			2 - 22	2109 3 6 1 1	
02127				02	2108	
	, Chsn., Public way, from 25 to 398 Main Street.			Mill Street, Dor., Public way, from 317 Free Street to 96 Victory Road.	port 16 23 7	
	1			02122	,	
Even	1 02129 2 6 1 1			*Millburn Place, B.P., Private way, from R Street between East Lenox Street and Newco Street to northwesterly.		
	, Dor., Public way, from 393 4 Theodore Street.			*Miller Park, Rox., Private way, from Dudley Street to southwesterly.	8 57	
	4 7			02119	3	
Even	02124 14 5 4 7 02124			Millet Street, Dor., Public way, from 96 Hard Street to 79 Southern Avenue. 1 - 55, 2 - 54	vard 17 1 4 3	
	Oor., Public way, from opposite 15 Savin Hill Avenue. 13 10 3			64 - 100, 65 - 99	1124 17 3 4 7	
Midvale Road, Corey Street to 11 6 02132	W.R., Public way, from 177 6 Maple Street. 20 18 6			104 - 152, 107 - 153	17 5 4 7	
Mildred Avenue,	Dor., Public way, from 26 566 Norfolk Street. 18 24			Millicent Way, B.P., Public way, from Berkeley Street between Castle Court Village Court to opposite 136 Shawmut Aver	and	

Street	WdPrec	Dist PWD Zip	Street	Wd	Prec Dist PWD	Zip
Note; this way, is a public footway only.	5				61	
	12 1			02110	1	
02118	1			02110		
Millmont Street, Rox., Public way, fro Highland Street to opposite 46 Lambert Av	venue. 95					
10 02119	7			Milton Street, Dor., Public way, from nea Hallet-Davis Street to approximately 80 southwest of 4 Rangeley Street at the M.B	feet	
Mills Street, Rox., Public way, from 25	Dale			Railroad near Fellsway Street. 1 - 111, 2 - 110	16	
Street to 14 Rockland Street.	12			1 - 111, 2 - 110	11	
	37 10				3 7	
02119				0	2124	
Millstone Road, H.P., from opposit Meadowview Road to 66 Prescott Street.	e 42			113 - 209, 114 - 192	16 12	
Public way, from opposite 42 Meadowview to 1916 Hyde Park Avenue.				0	3 7 2124	
*Private way, from 1916 Hyde Park Aver 66 Prescott Street.						
5	18 20 8			Milton Street, H.P., Public way, from 1725 I Park Avenue to Sprague Street at West M Street.		
02136				Note; the portion of Milton Street, from Hyde Park Avenue to the Neponset V		
Milton Avenue, Dor., Public way, fro Gallivan Boulevard to near 8 Woodrow Av 1 - 83, 2 - 50				Parkway, is under the care, control and cus of the D.C.R.	-	
1 - 65, 2 - 50	7			55-59	18 20	
	3 7				3	
	02124			0	8 2136	
64 - 86	17 8				18	
	3				19 3	
	7 02124				8	
85 - 125, 90 - 118	17			0	2136 18	
	10				18	
	4 7				3 8	
	02124			0	2136	
120 - 196	17 4			*Milton Terrace, H.P., Private way, from	. 44	
	3			Milton Avenue to approximately 345		
	7 02124			southeasterly.	18	
127 - 187	17			3	16 8	
	12 4			02136		
	7			Milwood Street, Dor., Public way, from		
	02124			Gallivan Boulevard to between 42 and Milton Street.	l 64 16	
Milton Avenue, H.P., from the Neponset Ri	iver to			winton succe.	11	
southeast of Prospect Street. Public way, from 53 Beacon Street to r Prospect Street.	near 8			3 02124	7	
Private way, from the Neponset River				*Milwood Terrace, Dor., Private way, from	n 64	
Pleasant Street and from near 8 Prospect to southeasterly.	Street 18			Milton Street to 36 Milwood Street.	16	
to southeasterry.	16			3	11 7	
5	8			02124	,	
02136				Mina Way, Bri., Public way, from opposite	715	
*Milton Place, B.P., Private way, from F Court to opposite 160 Federal Street.	ederal 3			Washington Street to approximately 222 southwesterly.		

Street	WdPrec	Dist PWD Zip	Street	Wd	Prec Dist PWD
	49 4			Street to opposite 243 Lamartine Street.	11
02135	4				66 2
Minden Street, Rox., Public way, from 3	4 Day			02130	
Street to near 33 Walden Street.	10 66			Mishawum Street, Chsn., Public way, f opposite 525 Main Street to between 547	
	2			572 Rutherford Avenue.	2
02130					71 1
Mindoro Street, Rox., Public way, from P. Street between Halleck Street and the M.				02129	
Railroad to Station Street between H	alleck			Mission Street, Rox., Public way, from	782
Street and the M.B.T.A. Railroad.	9 47			Huntington Avenue to 16 Stockwell Street. Odd	10
02120	10				3 8
02120					10
Miner Street, B.P., Public way, from 843 E Street to approximately 311 feet southeast the M.B.T.A. Railroad.				Even 02	2115 10 4
Odd	21				8
	1 8 1			02	10 2115
	02215			Mission Park Drive, Rox., Private way, f	
Even	21 2			opposite 830 Huntington Avenue to opposit St. Albans Road.	e 24 10
	8 1				48
	02215			02115	10
*Minnie Court, S.B., Private way, from	108 I			Mitchell Street, S.B., Public way, from 232	Old
Street to easterly.	6			Colony Avenue to 217 West Ninth Street.	7 52
	62 5				5
02127				02127	
*Minot Park, Dor., Private way, from 245	Minot			Mitchell Bridge, Dor. Note; see Francis J. Mitchell Bridge.	
Street to northwesterly.	16 83			Mohawk Street, S.B., Public way, from	32
	7			General William H. Devine Way to opposit	e 26
02124				Preble Street.	7 62
Minot Street, Dor., Public way, from 40 C Street to 397 Neponset Avenue.	arruth			02127	5
1 - 45, 2 - 42	16				
	10 3			*Moloney Street, W.R., Private way, from Moville Street to Webster Street betw	
	7 02122			Moville Street and Spring Street.	20
49 - 207, 50 - 206	16				56 6
	9			02132	
	7			Monadnock Street, Dor., Public way, f opposite 52 Bird Street to 725 Dudley Street	
209 - 303	02122 16			opposite 32 Bita Street to 723 Dualey Street	57
	8			02125	3
	7			Monastery Path, Bri., Public way, from	55
220 - 304	02124 16			Warren Street to approximately 874	feet
	11			southwesterly.	21 99
	3 7			02135	4
	02124				71
Minton Street, W.R., Public way, fro Brookside Avenue to 324 Amory Street				Monastery Road, Bri., Public way, from Colborne Road to 160 Washington Street.	21
after an interval, from opposite 288 A					11

Zip

Street	WdPrec	Dist PWD Zip	Street	Wd	Prec
9 02135	4			Monsignor Reynolds Court, B.P., Priv from Monsignor Reynolds W	vate way, Vay to
Monks Street, S.B., Public way, from Seventh Street to 695 East Sixth Street.	6			southwesterly. Note; this way, is under the care, co custody of the B.H.A.	ntrol and
02127	82 5				12 1
02127				02118	
Monmouth Square, E.B., at the jurn Brooks Street, Monmouth Street an Street.				Monsignor Reynolds Way, B.P., Pub from 595 Harrison Avenue to oppos Washington Street.	
02128	9			02118	1
Monmouth Street, E.B., Public way, and Brooks Street at 53 White Street Meridian Street. Odd	to 379 1 7 1 9			Monsignor William J. Casey Highwa from Arborway to the Forest Hills Rota Morton Street. Note; this highway, is under the care and custody of the D.C.R. 11/19 8/10	ary at 113
Even	02128 1			5/6	2
Lven	8			02130	
	1 9 02128			Monson Street, Dor., Public way, Sturbridge Street to 20 Temple Street.	17 14
Monponset Street, H.P., Public way, a River Street to the Neponset River Rese				3 02126	7
5	18 58			Montague Street, Dor., Public way, Ashmont Street to 19 Roslin Street.	17
02126					94 7
Monsignor Albert A. Jacobbe Road, E	B from			02124	
a point approximately 175 feet nort Clipper Ship Lane to approximately southeast of Clipper Ship Lane. Public way, from Clipper Ship approximately 173 feet southeasterly.	hwest of 173 feet			Montana Street, Rox., Public way, Cheney Street to 76 Georgia Street.	from 71 12 27 10
*Private way, from Clipper Ship approximately 175 feet northwesterly.				Montcalm Avenue, Bri., Public way, Dustin Street to 62 Glencoe Street.	
02128	9			02125	4
	/ C.D			02135	
Monsignor Dennis F. O'Callaghan W Public way, from near 28 General Lav Logan Way to near 391 Old Colony Avo	wrence J. enue. 7 72			Montclair Avenue, W.R., Public way, fr Centre Street to 20 Colby Road. 1 - 81, 2 - 152	20 6
02127	5				6 6
Monsignor John J. O'Donnell Square	Dor., at				02131
the junction of Freeport Street and Avenue.				83 - 151	20 1 5
3	7				6 02131
02122 Monsignor Patrick J. Lydon Way, Do	r., Public			Montebello Road, W.R., Public way,	from 46
way, from 581 Adams Street to 1848 D Avenue.	orchester 16			Brookside Avenue to 475 Walnut Avenu 1 - 31, 2 - 30	11
	63 7				6 6
02124	/				2

Dist PWD Zip

Street	WdPrec	Dist PWD Zip	Street	Wd	Prec Dist PWD Zip)
32 - 112, 35 - 113	11 5			Montview Street, W.R., Public way, free Corey Street to 137 Mt. Vernon Street.	om 152	
	7			1 - 89, 30 - 94	20	
	2				12	
	02130				6 6	
Montello Street, Dor., Public way,					02132	
Arcadia Street to between 3 and 32 l	Robinson 15			2 - 26	20	
Street.	93				18	
	3				6 6	
02122					02132	
Monterey Avenue, Dor., from opp Almont Street to southwest of 119				Monument Avenue, Chsn., Public way, f Main Street to 43 Monument Square.	rom 71	
Street. Public way, from 5 Orlando Street to op	posito 67			1 - 11, 2 - 13	2	
Savannah Avenue.	posite o/				1	
*Private way, from opposite 45 Almont	Street to				1	
10 Orlando Street and after an interval					02129	
Savannah Avenue to southwest of 119				15 - 67, 18 - 60	2	
Street.	18 35				3 1	
	33 7				1	
02126					02129	
Montfern Avenue, Bri., Public way, f	From 340			Monument Court, Chsn., Public way, f	rom 50	
Faneuil Street to 569 Washington Street				Winthrop Street to approximately 2:		
	79			southwesterly.	2	
02135	4				31	
				02129	1	
Montgomery Park , B.P., bounded by D Street, Montgomery Street, Tremont S				Monument Court, S.B., Private way, from	n 160 H	
West Canton Street.	4			Street to easterly.	7	
	12				27	
02116	1			02127	5	
Montgomery Square, B.P., at the jun	nction of			Monument Square, Chsn., Public way,	at and	
Clarendon Street, Montgomery Str	eet and			around the Bunker Hill Monument Groun	nds.	
Tremont Street.	4 12			1 - 14, 31 - 50	2 3	
	12				3 1	
02116	•				1	
Montgomery Street, B.P., Public way,	from 539			17. 20. 14. 20.	02129	
Tremont Street to 155 West Canton Stre				15 - 29, 16 - 28	2 4	
	12				1	
02116	1				1	
					02129	
Montmorenci Avenue, E.B., Public w Beachview Road at Drumlin Road to 22				Monument Square, W.R., at the junc		
Avenue.	23 Offent 1			Centre Street and South Street.	19	
	14			8/9	62	
1	9			0,9	02	
02128				02130		
Montrose Street, Rox., Public way,				Monument Street, Chsn., Public way, fr	om 170	
Moreland Street to 216 Warren Street.	12 17			Medford Street to 21 Monument Square.	2	
	10				41 1	
02119				02129	Ī	
Montvale Street, W.R., Public way,	from 85				Dunhar	
Colberg Avenue to approximately	210 feet			Moody Street, Dor., Public way, from 9 Avenue to 14 Torrey Street.	Dunbar 17	
northwest of 11 Iona Street.	20				84	
	85 6			00104	7	
02131	U			02124		

Street	warrec	Dist PWD Zip	Street	wa	Prec
Moon Street, B.P., Public way, from 29 Street to 1 North Square.	Fleet			Morrell Street, W.R., from 23 Belle Avenue 226 Spring Street.	to
Succe to 1 North Square.	11 1			Public way, from 23 Belle Avenue to 111 Lau Avenue.	ırie
02113				*Private way, from 116 Laurie Avenue to 2	226
Moore Street, E.B., Public way, from 94 C Street to near 119 William F. McC	Clellan			Spring Street.	20 16 6
Highway.	1 11			02132	0
1 02128	9				13 63
*Moore Street, Rox., Private way, from op 70 South Bay Avenue to opposite Southampton Street.					3
Southampton Succe.	22 1			Morris Street, E.B., Public way, from 2 Marion Street to 167 Putnam Street.	218 1
02118	v ett.				51 9
Mora Street, Dor., Public way, from 110 Mayer Avenue to 839 Washington Street.	17			02128	
4 02124	10 7				35 20 45
Moraine Street, W.R., Public way, from Centre Street at 435 South Huntington A				02131	6
to 350 Jamaicaway.	19 36 2			Morrissey Boulevard, Dor. Note; see William T. Morrissey Boulevard.	
02130	-			Morrow Road, Bri., Public way, from oppos	site
Moreland Street, Dor., Rox., Public way 25 Brook Avenue to 136 Warren Street.	•				22 69 4
1 - 73, 2 - 64	12 1			02135	
75 - 103	7 10 02119 12			Morse Street, Dor., Public way, from Rong Street between Brinsley Street and the M.B.T. Railroad to 156 Washington Street.	
	4 7 10			02121	3
68 - 128, 107 - 133	02119 8			Morton Place, E.B., Private way, from Saratoga Street to northeasterly.	1 61
	7 7 3/10				9
130 - 146, 135 - 145	02119 8			*Morton Place, Rox., Private way, from 14	30
130 - 140, 133 - 143	5 7				10 58
	10 02119			02120	10
Morey Road, W.R., Public way, from 53 V Road to 183 Weld Street.	20 66				3 31
02131	6			02113	1
Morley Street, Rox., Public way, fro Highland Street to approximately 239 northwesterly.				Morton Street, Dor., W.R., Public way, from 4 Arborway to 1085 Washington Street. Note; the portion of Morton Street, from For Hills Street to Gallivan Boulevard, is under to care, control and custody of the MassDOT. 1 - 141, 2 - 156	est
02119				,	8

Street	WdPrec	Dist PWD Zip	Street	Wd	Prec Dist PWD	Zip
	7			From Canterbury Street to Cemetery R		
149 - 421	02130 19			westerly side only.	19 11	
	7				5	
	6 7			02	7 2131	
164 454	02130			*Morton Village Drive, Dor., Private way, f	rom	
164 - 454	12 7			opposite 900 Morton Street to the M.B.		
	7 7			Railroad	18 24	
	02130				7	
429 - 593	14 8			02126		
	4			Moseley Street, Dor., Public way, from Crescent Avenue to approximately 50		
	7 02124			southeast of Sydney Street at the State High	vay.	
462 - 652, 595 - 619	14			7	13 33	
	11 4					
	7 02126			02125	50.4	
623 - 705, 660 - 704	14			Mosgrove Avenue, W.R., Public way, from South Street to 4025 Washington Street.	594 19	
	14 4				11	
	7			5 02131	6	
709 - 855, 760 - 864	02126 14			Mossbank Footway, W.R., Public way, from	n 73	
· · · · · · · · · · · · · · · · · · ·	5			Louder's Lane to opposite 169 Moss Hill Ro		
	4 7			2	62	
712 - 864	02126 14			02130		
/12 - 804	13			Mossdale Road, W.R., Public way, from oppo	osite	
	4 7			200 Moss Hill Road to 247 Moss Hill Road.	19	
	02126				26 2	
869 - 915	18 2			02130		
	4 7			Moss Hill Road, W.R., Public way, from oppo		
	02126			363 Pond Street at 85 May Street to 400 F Street at 2 Woodland Road.	ond 19	
870 - 970	17 10				26 2	
	4			02130	2	
	7 02126			Mother Julia Road, Dor., Public way, 1		
939 - 1069	18			opposite 30 Avondale Street to 2223 Dorche Avenue.	ester 17	
	1 4				13	
	7 02126			3 02124	7	
972 - 1184	17			Moulton Street, Chsn., Public way, from Bu	nker	
	12 3			Hill Street between Hunter Street and	Vine	
	7			Street to Moulton Way.	2 21	
1071 - 1229	02126 17			02129	1	
	14					
	3 7			*Moulton Way, Chsn., Private way, from Decatur Street to Moulton Street.	2	
1188 - 1232	02126 17				21	
1100 1202	13			02129	1	
	3 7			Moultrie Street, Dor., Public way, from	12	
	02126			Allston Street to 592 Washington Street.	17	
					64	

Street	WdPrec	Dist PWD Zip	Street	Wd	Prec Dist PWD	Zip
02124	7			Mt. Bowdoin Terrace, Dor., Public way, from Eldon Street to 19 Mallon Road.	29 14	
	C			Eldon Succe to 19 Manon Road.	44	
Mountain Avenue, Dor., Public way, opposite 156 Ballou Avenue to 160 Wo Avenue.				02121	3	
1110111101	13			Mt. Calvary Road, W.R., Public way, from		
4 02124	7			Canterbury Street to 366 Cummins Highway.	75	
Mountfair Terrace, H.P., Public way, fro Truman Parkway to approximately 28				02131	2	
southeasterly.	18			Mt. Cushing Terrace, Dor., Public way, from		
5	18 8			Cushing Avenue to 40 Upham Avenue.	13 63	
02136					3	
Mountfort Street, B.P., Public way, fro				02125		
Beacon Street to opposite 37 St. Mary's S the Boston and Brookline Boundary Line.	treet at			Mt. Everett Street, Dor., Public way, from Hamilton Street to 327 Quincy Street.	30 15	
1 - 121, 2 - 100	21			Transmon Succe to 327 Quincy Succe.	13	
	2 8			02125	3	
	1				642	
112 - 120	02215 21			Mt. Hood Road, Bri., Public way, from 1 Commonwealth Avenue to 96 Corey Road.	21	
112 - 120	1			9	12	
	8 1			02146	4	
	02215			Mt. Hope Street, W.R., Public way, from	454	
Moville Street, W.R., Public way, from	m 203			Hyde Park Avenue to approximately 550	feet	
Spring Street to Webster Street.	20			southwest of 836 Canterbury Street at Mt. H Cemetery.	ope 18	
	56 6				75	
02132				02131	2	
Mozart Street, Rox., Public way, from Centre Street to 109 Lamartine Street.	m 322			Mt. Ida Road, Dor., Public way, from	281	
1 - 81	10 9			Bowdoin Street to 43 Robinson Street. 1 - 79	15	
	6				7	
	2				3 3	
2 - 96	02130 10				122	
	7			2 - 34	15	
	6 2				3	
85 - 95	02130			02	3 122	
83 - 93	19 4			36 - 42, 83 - 115	15	
	6 2				9	
	02130			02	3	
Mt. Ash Road, H.P., Public way, fro	om 61			At Ronan Park.	122 15	
Cleveland Street to approximately 45	5 feet				9	
northeasterly.	18 12				3 3	
5	8			02	122	
02136	_			Mt. Pleasant Avenue, Rox., Public way, fi	rom	
Mt. Bowdoin Green, Dor., Public way opposite 8 Bowdoin Avenue to oppos				251 Dudley Street to 409 Dudley Street. 1 - 89	8	
Bowdoin Avenue.					4	
Note; the green space, within the Laying Bowdoin Avenue.	Out of 14				7 10	
20 maoin Frontae.	44				119	
02121	2			2 - 76	8 3	
					-	

Mullins Way, B.P.

Note; see William E. Mullins Way.	•	Murphy Footway, Bri.
Mulvey Street, Dor., Public way, from	onnosite	Note; see Reverend James J. Murphy Footway.
90 Mattapan Street to 641 Walk Hill Stre		*Murray Avenue, Rox., Private way, from 95 Blue Hill Avenue to northwesterly. 12
02126	7	47
Mulvey Terrace, Rox., Private way,	from 91	02119
Marcella Street to northeasterly.	11 17 10	Murray Court, E.B., from 31 Orleans Street to southeasterly. Public way, from 31 Orleans Street to
02119		approximately 232 feet southeasterly.
Munroe Street, Rox., Public way, f Humboldt Avenue to opposite 215 Avenue.		Private way, from the end of the public way to southeasterly.
1 - 90	12 2	02128
	7	Murray Way, S.B.
	10 02119	Note; see Francis J. Murray Way.
65 - 97	12	Murray Hill Road, W.R., Public way, from 98
	5 7	Florence Street to 4174 Washington Street. 19
	10 02119	5 02131
92 - 116	12	
	8 7	Museum Road, Rox., Public way, from 230 Fenway to 465 Huntington Avenue.
	10	97 10
99 - 115	02119 12	02115
77 - 113	3	Museum Square, Rox., at the junction of Forsyth
	7 10	Way, Hemenway Street, Huntington Avenue and
	02119	Parker Street. 4
*Munson Street, B.P., Private way, fr	com 820	10
Beacon to approximately 147 feet souther		02115
2	21	Music Hall Place, B.P., Private way, from 15 Winter Street to northeasterly.
2	81	winter street to northeasterry. 61
02215		02108
Murdock Street, Bri., Public way, fr		
Cambridge Street to opposite 145 North Street.	Beacon	Myles Standish Road, W.R., Public way, from 222 La Grange Street to St. Theresa Avenue
1 - 15, 2 - 68	22	between Brier Road and John Alden Road. 20
	3 9	56
	4	02132
17 - 157, 72 - 156	02135 22	Myopia Road, H.P., Public way, from 102 Austin
17 137,72 130	6	Street to 252 West Street. 18
	9 4	5 8
	02135	02136
*Murdock Terrace, Bri., Private wa	y from	Myrick Street, Bri., Public way, from 53 Coolidge Road to 121 Franklin Street. 22
opposite 68 Murdock Street to southeast		Coolinge Road to 121 Plankini Street. 22
	69	02124
02135	4	02134
Murphy Court, B.P., Private way, fr	om 328	Myrtle Street, B.P., Public way, from 57
Commercial Street to 351 North Street.	3	Hancock Street to 86 Revere Street.
	11 1	1 - 45
02113		

Street	WdPrec	Dist PWD Zip	Street	Wd	Prec Dist PWD	Zip
	1			Somerville Boundary Line.	2	
	1				71	
	2114				1	
2 - 92	5			02129		
	3			*** CI D: C	26	
	8			*Mystic Place, Chsn., Private way, from		
	l 2114			Cook Street to northwesterly.	2	
	2114				51	
49	3 5			02129	1	
	8			02129		
	1			Mystic Street, B.P., Public way, from 1	478	
(2114			Washington Street to 1514 Washington Street	t. 8	
57 - 135, 98 - 136	5				12	
2, 155, 70 150	4				1	
	8			02118		
	1			Mystic Street, Chsn., Public way, from	223	
(2114			Bunker Hill Street to opposite 281 Medi		
Myntle Street W.D. Dublic way from	655			Street.		
Myrtle Street, W.R., Public way, from Centre Street to 28 Pond Street.	19			Odd	2	
Centre Street to 28 I ond Street.	56				4	
	2				1	
02130	-				1	
					129	
Myrtlebank Avenue, Dor., Public way, from				Even	2	
Gallivan Boulevard to Hill Top Street bet					5	
Lenoxdale Avenue and Rockne Avenue.	16				l 1	
2	12 7			0.2	1 20	
3 02124	/			02	129	
UZ12T				Mystic River Bridge, Chsn., Chelsea.		
Mystic Avenue, Chsn., Public way, from Street at Dorrance Street to the Boston				Note; see Maurice J. Tobin Bridge.		

N Street, S.B., Public way, from 1764 Columbia Road to near 815 East Second Street. 39 - 75, 40 - 76	; ;	Nashua Street, B.P., from Charles Street at Leverett Circle to Lomasney Way. Note; this street, is under the care, control and custody of the D.C.R. 3 58
80 - 160, 85 - 163 02127		02114
80 - 100, 83 - 103 8 2 5 02127		Nason Place, Chsn., Private way, from 66 Tremont Street to northeasterly and southeasterly. 2 21
168 - 226, 179 - 225 7 1		02129
5 02127	!	Nassau Street, B.P., Public way, from Ash Street to opposite 200 Harrison Avenue. 3 82
Nahant Avenue, Dor., Public way, from 656 Adams Street to 27 Newhall Street. 16		02111
93 7 02122		National Street, S.B., Public way, from 469 East Fourth Street opposite 124 Dorchester Street to
Nancia Street, E.B., Public way, from 127 St.		26 Thomas Park. 7
Andrew Road to 174 Bayswater Street. 12		02127
1 02128		*Navarre Place, H.P., Private way, from 83 Navarre Street to northwesterly. 18
*Nantasket Avenue, Bri., Private way, from between 27 and 39 Union Street to 198 Washington Street.		85 8 02136
Odd 22 3 9 4 02135)) -	Navarre Street, H.P., W.R., from opposite 965 Canterbury Street at 2 Clare Avenue to Meacham Street. Public way, from opposite 965 Canterbury Street at 2 Clare Avenue to approximately 580 feet
Even 21 11 9 4 02135) k	southwest of 39 Ramsdell Avenue. *Private way, from the end of the public way to Meacham. 1 - 82 18
Napier Park, Dor., Public way, from 422 Savin Hill Avenue to approximately 200 feet southeasterly. 13 3 02125	i i	8 5 8 02131 83 - 150 18 8 5
Naples Road, Bri., Public way, from 1066		8
Commonwealth Avenue to the Boston and Brookline Boundary Line. 21 39 4 02146		Navillus Terrace, Dor., Public way, from 411 Bowdoin Street and 6 Winter Street to approximately 241 feet southeasterly. 15 43
Narragansett Street, Dor., Public way, from 30		02122
Chickatawbut Street to 45 Minot Street. Odd 16 9 3 7 02122		*Nay Street, E.B., Private way, from 477 Meridian Street to approximately 528 feet southeasterly. 1 81
Even 16	5	02128
3 7 02122	7	Nazing Court, Rox., Private way, from opposite 106 Maple Street to northwesterly. 12

Street	WdPrec	Dist PWD Zip	Street	Wd	Prec Dist PWD
	77				7
02121	3			53 - 161, 64 - 172	02122
	0 D1			33 - 101, 04 - 172	16 5
Nazing Street, Rox., Public way, from 54 Hill Avenue to 108 Maple Street.	9 Blue 12				3
	77				7 02122
02121	3			163 - 263, 174 - 262	16
	C1				7 3
Neal Court, Chsn., Private way, from Street to southeasterly.	Snort 2				7
,	71			264 - 500, 265 - 429	02122
02129	1			204 - 300, 203 - 429	16 10
Nearen Row, Chsn., Public way, from or	magita				3
85 Ferrin Street to 12 Tremont Street.	2				7 02122
	41			457 - 499	16
02129	1				12 3
					7
*Necco Court, S.B., Private way, from Street to approximately 280 feet northy					02122
Necco Street.	6			Neponset Avenue, H.P., from 28 E	
	12 5			Terrace to opposite 763 Truman Parkw Public way, from opposite 763 Truman	
02210	3			to approximately 589 feet southea	st of 160
*Necco Street, S.B., Private way, fro				Summit Street and 6 Washington Street Private way, from the end of the public Brush Hill Terrace.	
Melcher Street to approximately 340 southwest of Necco Court.) feet 6			3 - 47, 4 - 42	18
	12				18
02210	5				5 8
	C			54 100 55 110	02136
Needham Road, H.P., Public way, Wakefield Avenue and 168 Washington St				54 - 128, 55 - 119	18 17
Cranmore Road and Garfield Avenue	at the				5
Boston and Milton Boundary Line.	18 17				8 02136
5	8			N A A WD DIF	
02136 Neillian Crescent, W.R., Public way, fro	m 331			Neponset Avenue, W.R., Public v Bourne Street opposite 628 Canterbur 410 Hyde Park Avenue.	
Pond Street to 411 Pond Street.	19			Odd	18
	26 2				7 5
02131					2
Nelson Street, Dor., Public way, from				Even	02131 19
Norfolk Street at 2 Corbet Street to oppos Selden Street.				Even	12
Seiden Street.	17 10				6
4	7				2 02131
02124				***	6 76
Neponset Avenue, Dor., Public way, fro Adams Street at Parkman Street to the and Quincy Boundary Line (within the Ne	Boston			*Neponset Court, W.R., Private way Neponset Avenue to northeasterly.	7, from 76 19 12 2
River). Note; the portion of Neponset Avenue Gallivan Boulevard at Neponset Circle				02131	
Boston and Quincy Boundary Line (with Neponset River), is under the care, controustody of the D.C.R.	nin the rol and			Neponset Field Lane, H.P., Public of Poydras Street between Belnel I Tchapitoulas Street to approximately southeasterly.	Road and
1 - 45, 2 - 58	16 2			Southedstorry.	55
	3			02126	8
				02126	

Zip

	Street	WdP
River Street to linterval, from 182 Boston and Milton		er an to the
and custody of the		18
1 - 301, 34 - 7	0, 170 - 300	20
2 - 50		8 02136 18 19 5
94 - 190	,	8 02136 18 19 5 8
		02136
Neptune Circle, 1 Horace Street to 17	E.B., Public way, fro Horace Street.	m 11 1
1 02128		9
	B., Public way, from op to approximately 100	
1 02128		9
Saratoga Street to Frankfort Street an	.B., Public way, from the M.B.T.A. Railro d from the M.B.T.A. Ra tet to Logan Interna	ad at ilroad itional
1 02128		10 9
	Private way, from be agwood Avenue to nea	r 210 4
8 02215		10 10
Riverway and 110 and Brookline Bou	s under the care, contro	Boston ol and 4
8 02146		10 10
	Oor., Public way, from 130 Gallivan Boulevar	d. 17 43
02124		7
	Public way, from 25 V	

Street to approximately 428 feet southwesterly.

21

```
02135
*Nevins Hill Way, Bri., Private way, from 25
 Fidelis Way to approximately 639 feet
 northeasterly.
                                           21
                                           99
                                           4
 02135
New Street, E.B., Public way, from 1 Maverick
 Street to 20 Sumner Street.
                                           41
                                           9
 02128
Newacre Road, H.P., Public way, from 112
Garfield Avenue to 48 Washington Street.
                                           17
 5
                                           8
 02136
New Bedford Street, H.P., from 131 Beacon
Street to the Boston and Milton Boundary Line
 and after an interval, from the Boston and
 Milton Boundary Line to opposite 975
 Metropolitan Avenue.
Public way, from 131 Beacon Street to
approximately 550 feet southeasterly.
*Private way, from end of public way to the
 Boston and Milton Boundary Line and after an
 interval, from the Boston and Milton Boundary
 Line to opposite 975 Metropolitan Avenue.
                                           16
 5
                                           8
 02136
Newbern Street, W.R., Public way, from 140
 Carolina Avenue to 36 Elm Street.
                                           19
                                           46
                                           2
 02130
Newburg Street, W.R., Public way, from 172
Belgrade Avenue to 724 West Roxbury Parkway.
     1 - 49, 2 - 52
                                           20
                                            2
                                            6
                                       02131
     60 - 168, 61 - 171
                                           20
                                            8
                                            5
                                            6
                                       02131
Newbury Street, B.P., Rox., Public way, from 15
 Arlington Street to Charlesgate East and after an
 interval, from 20 Charlesgate West to opposite 1
 Brookline Avenue.
     1 - 107, 2 - 106
                                            5
                                            6
                                            8
                                        02116
     108 - 198, 109 - 199
                                            5
                                            7
                                            8
                                            1
                                        02116
```

Street	WdPrec	Dist PWD Zip	Street	Wd	Prec Dist PWD	Zip
200 - 282, 201 - 279	5 8 8 1			Public way, from 14 Addington Road Furbush Road and after an interval, from a approximately 260 feet northeast of 9 Grange Street to 911 La Grange Street.	point	
281 - 361, 284 - 370	02116 5 9 8			*Private way, from 10 Furbush Road to a approximately 260 feet northeast of 9 Grange Street.		
371 - 649, 374 - 560	1 02115 5 10			6 02132 *Newhall Place, Dor., Private way, fro	6 m 64	
	8 1/10 02115			Nahant Avenue to northwesterly.	16 93 7	
Newcastle Court, B.P., Private way,				02122		
Columbus Avenue to northwesterly.	9 37 1			Newhall Street, Dor., Public way, from Ashmont Street to 80 Pierce Avenue.		
02118				Odd	16 9	
Newcastle Road, Bri., Public way, Faneuil Street to 35 Hobson Street.					3 7	
Faneuii Street to 35 Hobson Street.	22 10				02122	
9 02135	4			Even	16 10	
	from 52				3	
Newcastle Street, Dor., Private way, Hallowell Street to 160 Savannah Aver					7 02122	
5 02126	7			New Haven Street, W.R., Public way, from Northdale Road to 215 Stimson Street.	om 70 20 15	
New Chardon Street, B.P., Public way Cambridge Street to North Washingto the John F. Fitzgerald Expresswa	n Street at			6 02132	6	
Road.	3 61 1			New Heath Street, Rox., Public way, from Centre Street to Columbus Avenue be Cedar Street and Heath Street and after interval, from 166 Terrace Street to Parker	tween ter an	
	C			at General Heath Square.		
Newcomb Street, B.P., Public w Harrison Avenue between East Lenox Thorndike Street to 1904 Washington S	Street and			1 - 29, 2 - 28	11 1 7	
	1				10 02130	
02118				31 - 65	10 5	
Newcroft Circle, Dor., Public way, from 296 River Street to opposite 308 River					8	
270 Kiver Succe to opposite 300 Kiver	44				10 02130	
02126	7			32 - 66	10	
New Cypher Street, S.B., Public wa	v from E				7 6	
Street between Fargo Street and V Street to the South Boston Haul Road.					10 02130	
03137	12 5			Newhill Place, S.B., Public way, from 60. Third Street to approximately 150 feet sou		
02127	2				65	
New England Avenue, Dor., Public v 129 Norfolk Street at Woodrow Aver Talbot Avenue.				02127	25	
-2000-1-1-0-0-0-0-0-0-0-0-0-0-0-0-0-0-0-	54			Newkirk Street, Dor., Public way, fro	m 30	
02124	7			Newkirk Street, Doi., Public way, Ito Neponset Avenue to approximately 64		
	aton Pood			northeast of 21 Manley Street.	16	
Newfield Street, W.R., from 14 Addin to 911 La Grange Street.	дюн коаа				23	

Prec Dist PWD Zip

2 4 3

7 4 3

3

Street

WdPrec Dist PWD Zip Street

02122 Newland Place, B.P., Private way, from Newland Street between 32 Rutland Street and opposite 104 West Concord Street to Private Alley No. 707 between 80 Rutland Street and 157 West

> 9 27 1

02118

Concord Street.

Newland Street, B.P., from 1 San Juan Street to 105 West Springfield Street.

Public way, from 1 San Juan Street to 27 Rutland Street and after an interval, from 104 West Concord Street to 105 West Springfield Street.

Private way, from 32 Rutland Street to opposite

104 West Concord Street.

1 - 77, 2 - 80	9
	1
	2
	1
	02118
79 - 115, 82 - 116	9
	2
	7
	1
	02118

*Newman Place, Rox., Private way, from 349 Dudley Street to southwesterly. 8 77 10

02119

Newmarket Square, Rox., Public way, from Massachusetts Avenue to Southampton Street.

Note; there is a branch to Newmarket Square, from a point approximately 800 feet northeast of 1024 Massachusetts Avenue and from a point approximately 416 feet southwest of 225 Southampton Street to Theodore A. Glynn Way.

> 86 71

02118

New Park Avenue, W.R., Public way, from 163 Beech Street to 674 West Roxbury Parkway. 20 85 6

02131

Newport Street, Dor., Public way, from 53 Crescent Avenue to opposite 47 Harbor View Street. 13

73 3

02125

New Rutherford Avenue, Chsn., Public way, from North Washington Street near City Square to Rutherford Avenue near West School Street.

2 1/6 11

Street	WdPrec	Dist PWD Zip	Street	Wd	Prec Dist PWD
02130	2				3 02119
Nixon Street, Dor., Public way, from 185 Centre Street to 36 Mather Street.	opposite			80 - 278, 127 - 279	8 6
Odd	17 6				7 3
	4			280 - 284, 281 - 283	02119 8
_	7 02124				6 7
Even	16 3				3 02125
	3 7			285 - 351	7 10
	02124				7 3
*Noah Street, H.P., Private way, from 86 Roanoke Road to 83 Wood Avenue.	opposite 18			286 - 352	02125 7
	65 8			200 - 332	9 2
02126					3
*Noble Court, E.B., Private way, from Summer Street to southwesterly.	om 369			*N CH C A D D	02125
Summer Succe to Southwesterry.	11			*Norfolk Court, Dor., Private way, Norfolk Street to northwesterly.	18
02128	9				24 7
Nonantum Road, Bri., from Brooks Street near North Beacon Street to the Boston and Newton		02126	1410 DI		
Boundary Line. Note; this is a park road, is under t				Norfolk Street, Dor., Public way, from Hill Avenue to 605 Washington Street	•
control and custody of the D.C.R.	22 79			1 - 137	17 5
02135	4				4 7
Nonantum Street, Bri., Public way,	from 2			2 - 144	02124 17
Tremont Street and 618 Washington Stre Boston and Newton Boundary Line.					8 4
Boston and Newton Boundary Eme.	49 4				7 02124
02135	7			139 - 317, 146 - 250	17 7
Nonquit Street, Dor., Public way, fr Dudley Street to approximately 30					4 7
southwesterly.	13 57			260 - 320	02124 17
02125	3			200 - 320	10 4
Norcross Place, S.B., Public way, from 6	516 East				7
Eighth Street to approximately 12 northerly.	25 feet 7			337 - 393	02124 14
,	22 5				13 4
02127					7 02124
Norfolk Avenue, Dor., Rox., Public way, East Cottage Street to opposite 121 H Street.				342 - 472, 401 - 481	14 5 4
1 - 73, 2 - 76	8				7 02124
	7 3			480 - 612, 529 - 601	18 2
77 - 123	02119 8				4 7
	5 7			487 - 523	02126 14
	,			13. 325	14

Zip

Street	WdPrec	Dist PWD Zip	Street	Wd	Prec Dist PWI) Zip
	4			1 - 27, 2 - 56	3	
	7			,	6	
620 - 628)2126 18				1 1	
020 020	3				02109	
	5			31 - 173	3	
(7)2126				1 1	
					1	
Norfolk Street, Rox., Public way, from opp 25 Highland Street to 19 Lambert Avenue.	9			60 - 174	02109 3	
· ·	57			00 - 174	3	
02119	3				1	
					02109	
*Norfolk Terrace, Rox., Private way, from				175 - 369, 200 - 382	3	
Norfolk Street to approximately 200 northwesterly at the M.B.T.A. Railroad.	feet 17				1	
	74				1 1	
02124	7				02113	
				176 - 192	3 3	
Normandy Street, Dor., from 26 Columbia to 35 Washington Street and after an interpretation of the street and after an interpretation.					1	
from opposite 41 Geneva Avenue to					1	
Lawrence Avenue.	14				02113	
1 - 187, 2 - 184	14			*Northam Park, Dor., Private way, fro		
	4			Dorchester Avenue to approximately		
(3)2121			northwesterly.	16 33	
190 - 280, 191 - 279	14				7	
	3			02124		
	4			Northampton Street, B.P., Rox., Publ		
()2121			from near 817 Albany Street to approx 275 feet northwest of 599 Columbus Ave		
Norris Road, H.P., Public way, from	921			1 - 27	8	
Metropolitan Avenue to approximately 39					2 2	
southwesterly.	18 16				10	
5	8			2 20	02119	
02136				2 - 28	8 3	
North Avenue, Dor., Public way, from 32 F					7	
Ave to 527 Dudley Street.	8 57				10 02119	
	3			29 - 125	8	
02119					2	
North Square, B.P., at the junction of Ga					2 10	
Court, Moon Street, North Street, Prince Stand Sun Court Street.	Street				02118	
1 - 3, 2 - 26	3			30 - 124	8 3	
	11				<i>7</i>	
02113	1				10	
3A - 37	3			130 - 400, 133 - 399	02118 9	
	31 1			150 .00, 155 577	3	
02113					7	
					10 02118	
				North Beacon Street, Bri., Public way, f		
				Cambridge Street to the Charles River.	10111 107	
				Note; the portion of North Beacon Stre		

North Street, B.P., Public way, from 350 Commercial Street to Congress Street and Union Street at Dock Square.

the D.C.R.

the Massachusetts Turnpike to the Charles


River, is under the care, control and custody of

Street	WdPrec	Dist PWD Zip	Street	Wd	Prec Dist PWD	Zip
1 - 31	22 2 9				eet 12	
2 - 116	4 02134 21				57 10	
	6 9 4			North Charlame Terrace, Rox., Public w from Charlame Street to approximately 120 f	eet	
37 - 215	02134 22 5				12 57 10	
120 - 212	9 4 02134 22			North Crescent Circuit, Bri., Public way, from 26 Breck Avenue to approximately 340 f		
120 - 212	6 9 4			southeast of Regal Street. Odd	22 4 9	
218 - 290, 219 - 431	02135 22 12			021 Even	4	
	9 4 02135				7 9 4	
296 - 460	22 11 9			Northdale Road, W.R., Public way, from 24		
North Bennet Court, B.P., Private wa	4 02135 v. from 34			Centre Street to 75 Gould Street. 1 - 135, 84 - 130	20	
North Bennet Street to southwesterly.	3 31 1			021		
02113				2 - 80	20 15 6	
North Bennet Place, B.P., Private wa North Bennet Street to southwesterly.	3 31			021	6 32	
02113 North Bennet Street, B.P., Public way,	from 332			,	eet 20	
Hanover Street to 167 Salem Street. 1 - 27, 2 - 48	3 3 1				16 6	
31 - 39	02113 3 2 1 1 02113			Northern Avenue, B.P., S.B., from 408 Atlan Avenue to Pier 4 Boulevard and after interval, from D Street to Tide Street. Public way, from 408 Atlantic Avenue to Pie Boulevard and after an interval, from D Street	an r 4	
Northbourne Road, W.R., Public way Bourne Street to 300 Hyde Park Avenu 1 - 67, 22 - 78	y, from 39			approximately 875 feet southeasterly. Private way, from a point approximately 875 f southeast of D Street to Tide Street. Note; the portion of Northern Avenue, from		
1-07, 22-70	12 6 2			Street to approximately 875 feet southeasterly under the care, control and custody of M.P.A.	, is the	
2 - 20	02130 19 7			1 - 17, 2 - 16	3 6 1 5	
	6 2 02130			022 24 - 370, 25 - 371	210 6 1	
				I	2	

Street	VdPrec	Dist PWD Zip	Street	Wd	Prec Dis	t PWD	Zip
02:	5 210			02129	1		
North Grove Street, B.P., Public way, from 2 Cambridge Street to Fruit Street.				North Munroe Terrace, Dor., Public 161 Neponset Avenue to 104 Train Stro Odd			
	1			Ouu	5		
02114					3 7		
*North Hanover Court, B.P., Private way, fr 226 Hanover Street to northwesterly.	om 3 31			Even	02122 16 7		
	1				3		
02113					7 02122		
North Harvard Street, Bri., Public way, fr 219 Cambridge Street to the Boston Cambridge Boundary Line within the Char River.	and			North Point Drive, Dor., Private v Harbor Point Boulevard to South Point	vay, from		
1 - 205, 2 - 372	22			02125	3		
	1 9 4 134			North Washington Street, B.P., Chs way, from New Chardon Street Rutherford Avenue near City Square.			
209 - 225	22 2 9			1 - 181, 2 - 146	3 4 1		
02	4 134				1		
231 - 371	22 1			150 - 180	02114 3 5		
02	9 4 134				8 1 02114		
North Hudson Street, B.P., Public way, from Hull Street to 54 Snow Hill Street.	3			201 - 221	3 2		
	21 1				1 1		
02113					02114		
North Margin Street, B.P., Public way, from Fayette Avenue and from near 175 Endie Street to 19 Stillman Street.				Northwood Street, E.B., Public way, Gladstone Street to 196 Leyden Street. 1 02128			
02113	1			Norton Street, Dor., Public way,	from 56		
North Margin Street Court, B.P., Private w from 95 North Margin Street to northeasterly.				Richfield Street to 34 Speedwell Street 1 - 67, 2 - 68			
02112	1				4 3		
02113 North Mead Street, Chsn., Public way, from Bunker Hill Street to 426 Medford Street.	325			69 - 89, 70 - 90	02125 15		
Odd	2 5 1				2 4 3 02122		
Even 02	1 129 2			92 - 120, 99 - 119	15 7 3		
02	1 1 1 20			Norton Street U.D. Dublic	3 02122 from 99		
	129			Norton Street, H.P., Public way, Readville Street to 1756 River Street.	110111 99		
North Mead Street Court, Chsn., Private w from 6 North Mead Street to northwesterly.	7ay, 2 71			1 - 21, 2 - 26	18 20 5		

Street	WdPrec	Dist PWD Zip	Street	Wd	Prec Dist PWD	Zip
22 47 29 47	8 02136			Nott Street, H.P., Private way, from opposite Fairmount Avenue to northeasterly.	18	
23 - 47, 28 - 46	18 19 5			5 02136	13 8	
	8 02136			Nottingham Path, Bri., Public way, from Learnington Road to 57 Nottinghill Road.	n 7	
Norway Park, H.P., Public way, from Street to 70 Warren Avenue.	1 69 Summit 18 16			Easterly side.	21 11 9	
5 02136	8				4 2135	
Norway Street, Rox., Public way, fropposite 36 Edgerly Road to 38				Westerly side.	21 13 9	
Street.	4 68 10			02	4 2135	
02115 Norwell Street, Dor., Public way, fr				Nottingham Street, Dor., Public way, from Bowdoin Avenue near Rosseter Street	t to	
215 Talbot Avenue to 219 Washingto 1 - 153, 2 - 154	on Street.			opposite 37 Bullard Street.	14 44 3	
	2 4 3			02121 Nottinghill Road, Bri., Public way, from		
167 - 227, 168 - 224	02121 17 1 4			junction of opposite 52 Blenford Road, Colborne Road and 17 Melton Road to junction of opposite 52 Blenford Road, Colborne Road and 17 Melton Road.	120 the 120	
233 - 275, 236 - 274	3 02124 17 3			1 - 59	21 13 9 4	
	4 7 02124			63 - 145, 2 - 104	2135 21 11	
289 - 309, 294 - 310	17 5 4			02	9 4 2135	
	7 02124			*Noyes Place, B.P., Private way, from 130 Sa Street to northwesterly.	alem	
Norwood Street, Dor., from Conle 1022 William T. Morrissey Boulevar Public way, from Conley Street to Tolman Street.	d.			02113	41	
Private way, from opposite 64 Tolm 1022 William T. Morrissey Boulevan				Nubian Square, Rox., at the junction of Du Street, Guild Row and Washington Street. 9/12	dley	
3 02122	7			1/5 10 02110	7	
Notre Dame Street, Rox., Public w Bragdon Street to 30 Dimock Street.	11 46			02119		
02119	10					

 $\mathbf{W}\mathbf{d}$



Note	e; see	Major	Mi

O'Higgins Circle, Bri.

Note; see Bernardo O'Higgins Circle.

*O'Leary Way, W.R., Private way, from Morton Street between Arborway and Forest Hills Street to northeasterly. 11 86

02135 Oak Street, B.P., Public way, from Tyler Street to 860 Washington Street. 82

Oak Square Avenue, Bri., Public way, from 324

79 4

Faneuil Street to 555 Washington Street.

Street	WdPrec	Dist PWD Zip	Street	Wd	Prec Dist PWD	Zip
02111	1			9 02135	4	
Oak Street, Chsn., Public way, from 383 Street to opposite 107 Russell Street.	2 61			Oakland Street, Bri., Public way, from oppo 251 Faneuil Street to 445 Washington Street.	22 10	
02129	1			9 02135	4	
Oak Street, H.P., Public way, from 1280 Park Avenue to near 74 Maple Street.	18 18			Oakland Street, Rox., Public way, from oppor 91 Thornton Street to 2691 Washington Street Odd	et. 9	
5 02136	8				5 7	
Oak Street West, B.P., Public way, from To Street at Shawmut Avenue to opposit Washington Street.	te 860 3 82			Even	10 2119 11 2 7	
02116	1			02	10 2119	
Oakcrest Road, H.P., Public way, from Ralston Road at 126 Taunton Avenue to 797 River Street at 4 Tileston Street.				Oakley Street, Dor., Public way, from Bowdoin Street to 359 Geneva Avenue.		
02126	8			02124	3	
Oakdale Street, W.R., Public way, from Lamartine Street to approximately 58 southwest of Lawndale Terrace.				Oakman Street, Dor., Public way, from near opposite 21 Taylor Street to 41 Walnut Street 3 02122		
02130	2			Oakmere Street, W.R., from 84 Northdale R	load	
*Oakdale Terrace, W.R., Private way, fr Oakdale Street to northwesterly.	om 19 19 66 2			to 320 Spring Street at 1436 Veterans of Fore Wars Parkway. Public way, from 320 Spring Street at 1 Veterans of Foreign Wars Parkway to oppose 55 Eastwood Circuit.	eign 436	
02130				*Private way, from 95 Eastwood Circuit to		
*Oak Hill Avenue, Dor., Private way, fro West Selden Street to approximately 11 northwesterly.				Northdale Road. 6 02132	20 16 6	
02126	7			Oakridge Street, Dor., Public way, from Gallivan Boulevard to 1130 Morton Street.	17	
Oakhurst Street, Dor., Public way, fro Boyden Street to opposite 6 Lyford Street.				3 02126	12 7	
4 02124	7			Oakton Avenue, Dor., Public way, from Adams Street to opposite 29 Plain Street.	676 16 93	
*Oakland Court, Dor., Private way, fro Cummins Highway to northwesterly.	m 926 18 21			02122	7	
5 02126	8			*Oakview Avenue, Rox., Private way, from Marcella Street to northeasterly.	127 11 17	
*Oakland Park, Rox., Private way, fr Oakland Street to southwesterly.	11			02119	10	
02119	27 10			Oakview Terrace, W.R., Public way, from Centre Street to approximately 488 southeast of 11 Belmore Terrace.	feet 19	
*Oakland Place, Bri., Private way, fro Oakland Street to northeasterly.	om 47 22 10			02130	16 2	
	10					

Street	WdPrec	Dist PWD Zip	Street	Wd	Prec Dist PWD	Zip
Oakville Avenue, Rox., Private way, from 6 James Street to northeasterly.	12 17			54 - 90	5 02127 6	
02119	10				2 2	
Oakwood Street, Dor., Public way, from Norfolk Street to 43 Torrey Street.	17 84 7			242 - 290, 279 - 289	5 02127 7 6	
02124	,				2 5	
*Oakwood Street, H.P., Private way, from Pinewood Street to 140 Wood Avenue.	n 15 18 65 8			291 - 515	02127 7 7 2	
02126	Ü				5 02127	
Ocean Street, Dor., Public way, from opp 121 Ashmont Street to 55 Welles Avenue.	osite 17 94 7			Old Colony Terrace, Dor., Public way, Savin Hill Avenue to near 285 Wi Morrissey Boulevard.		
02124				02125	3	
Ocean View Drive, Dor., Private way, Harbor Point Boulevard to South Point Driv	e. 13 33			Oldfields Road, Dor., Public way, fi Columbia Road to Normandy Street		
02125	5			Geneva Avenue and Stanwood Street. Note; the portion of Oldfields Road,	from No	
Ogden Street, Dor., Public way, from Fairmount Street and opposite 882 Washin Street to approximately 18 feet southeast of Wilmington Avenue.	gton			33 to No. 41 is impassable. This Stree pass through Street.		
02124	7			Old Harbor Street, S.B., Public way, fr		
Old Road, Dor., Public way, from 4 Gler Street to near 21 Columbia Road at Mich Avenue.				Columbia Road to 142 Dorchester Stree 02127 Old Ironsides Way, Chsn., Public w	42 5 ay, from	
02121	3			opposite 110 Medford Street to oppo	osite 170 2	
Old Atlantic Avenue, B.P., Public way, Milk Street to 237 State Street. Note; this is a remaining portion of Atl Avenue, at its original location, before Atl Avenue was relocated, in "1971".	antic			02129 Old Landing Way, Chsn., Public w opposite 74 Medford Street to 87 Street.		
02100	1			Sueet.	21	
02109 Old Colony Avenue, Dor., S.B., Public				02129	1	
from opposite 285 Dorchester Avenue to Vernon Street under Columbia Road. Note; the portion of Old Colony Avenue, fr point approximately 175 feet north of P Street to Mt. Vernon Street under Colu Road, is under the care, control and custod	Mt. om a reble mbia			Old Morton Street, Dor., Public way, fi Morton Street to 31 River Street. 3 02126	rom 1193 17 14 7	
the D.C.R. 1 - 267, 96 - 240	7 5 2 5 2127			Old Sleeper Street, S.B., Public was Northern Avenue to below Seaport Boul Note; this is a remaining portion of Street, at its original location, before Street was relocated in "2012".	levard. f Sleeper	
2 - 48	6 1 2			02210	5	

 $\mathbf{W}\mathbf{d}$

Street	warree Biser was any	***************************************
Old Trail Road, W.R., from Playstead the Seaver Street entrance to Franklin I	Park.	3 02121
Note; this is a park road, within Franthis road, is under the care, control and of the City of Boston Parks and F	d custody	Onslow Terrace, S.B., Private way, from 705 East Fifth Street to southerly.
Department.	12 77	82 5
	2	02127
02125		Opera Place, Rox., Public way, from 337 Huntington Avenue to 122 St. Stephen Street. 4
Oleander Street, Dor., Public way, Alexander Street to 72 Magnolia Street	. 13	87 10
	47 3	02115
02125	J	Ophir Street, W.R., Public way, from 98
Oliva Road, Bri., Public way, from 2		Brookside Avenue to 3283 Washington Street. 11
Street to 18 Ranelegh Road.	22 11	6
9	4	02130
02135		Orange Street, W.R., Public way, from 59 Walworth Street to 778 West Roxbury Parkway.
*Olive Street, Bri., Private way, from Street to approximately 263 feet norther		1 - 39, 2 - 40 20
10	22	5
10	94	6 02131
02135		72 - 196, 75 - 191
Oliver Street, B.P., Public way, from 440 Atlantic Avenue to Milk Street Batterymarch Street and Pearl Street Square.	between	9 5 6 02131
1 - 49	3	*Orchard Avenue, W.R., Private way, from
	6 1 1	between 1 Lennoco Road and 75 Orchardhill Road to approximately 178 feet southeasterly. 11 86
2 - 10	02110	2
2 - 10	6	02130
	1 1	Orchard Road, Bri., Public way, from 121 Corey Road to the Boston and Brookline Boundary
12 - 131	02109 3	Line. 21
12 - 131	6	9
	1	02146
	1 02110	*Orchard Street, H.P., Private way, from 49
Olmstead Street, W.R., Public way, Forest Hills Street to 44 Peter Parley R		Taunton Avenue to near 15 Trelawney Street. 18 65
	57	02126
02130	2	Orchard Street, W.R., Public way, from 891
Olney Street, Dor., Public way, f Bowdoin Street to 42 Rosseter Street.	rom 200	Centre Street to 122 Pond Street. Odd 19
1 - 63, 2 - 100	15	8
	2	$\frac{6}{2}$
	1 3	02130
	02121	Even 19
67 - 109	14	9
	1 4	2
	3	02130
111 122 112 122	02121	*Orchardale Street, Dor., Private way, from 58
111 - 133, 112 - 128	14 4	Westville Street to northwesterly. 15
	4	54

Street	WdPrec	Dist PWD Zip	Street	Wd	Prec Dist PWD	Zip
6 - 55, 66 - 90	6 1 2 5			Otis Street, B.P., Public way, from 64 Sun Street to 20 Winthrop Square at Winthrop opposite 220 Devonshire Street.		
114 - 139, 162 - 187	02127 6			02110	1	
	2 2 5 02127			Otisfield Street, Rox., Public way, from opp 360 Blue Hill Avenue to 29 Gaston Street. Odd	12	
Oscar Street, Rox., Public way, from 7. Street to Terrace Street between A Street and Gore Street.				0 Even	2 7 10 2121 12 6	
02120	10				7	
Osceola Street, H.P., Public way, from Street to approximately 80 feet souther Belnel Road at the Neponset River Research	ast of 137			Outlook Road, Dor., Public way, from 1 l		
5	18 58			Street and 52 Ormond Street to opposit Hillsboro Road.	e 48 14 14	
02126	2641			4 02126	7	
*Osgood Court, Rox., Private way, fr Washington Street to northwesterly.	om 2641 9 57 10			Overland Street, B.P., Public way, from Brookline Avenue to Maitland Street at E Ortiz Drive.		
				02215	1	
*Osprey Way, W.R., Private way, from Road to approximately 146 feet sou Sandpiper Lane.	theast of 14 94			*Overlook Road, W.R., Private way, from Cottage Road to 47 Stimson Street.	180 20 15	
02124	7			6	6	
Oswald Street, Rox., from 91 Calumet 152 Parker Hill Avenue. Public way, from 91 Calumet Street to 99 Street.				Owen Street, Dor., Public way, from 969 Mo Street to opposite 29 Tiverton Road.	orton 18 14	
Private way, from 108 Hillside Stree Parker Hill Avenue.	t to 152			02126	7	
1 - 13, 2 - 14	10 3 8 10			Owencroft Road, Dor., Public way, from Croftland Avenue to 252 Gallivan Boulevard	d. 17 43	
	02120			02124	7	
17 - Up, 18 - Up.	10 5 8 10			Oxford Place, B.P., Private way, from Harrison Avenue to opposite 24 Oxford Stre	et. 38	
	02120				21	
*Otis Place, B.P., Private way, from 49 Street to opposite 165 Mt. Vernon Stree	t. 5			02111 Oxford Street, B.P., Public way, from 58 B	each	
02108	58 1			Street to 73 Essex Street.	3 82 1	
*Otis Place, W.R., Private way,	from 15			02111		
Rosecliff Street to southwesterly.	18 10 6			Oyster Bay Road, Dor., Private way, from O View Drive to Ocean View Drive.	13 33	
02131	U			02125	3	

Street

Wd

Street between Adams Street, East Street and

12	P Street, S.B., Public way, from near 1836 Columbia Road to near 891 East First Street. 1 - 69 6	*Palermo Street, E.B., Private way, from Austin Avenue at the rear of 1181 Bennington Street to 2 Lawn Avenue.
Pacific Street, S.B., Public way, from 491 East Fourth Street to 14 Thomas Park. Odd Pacific Street, S.B., Public way, from 491 East Fourth Street to 14 Thomas Park. Odd Pacific Street, S.B., Public way, from 491 East Fourth Street to 14 Thomas Park. Odd Pacific Street, S.B., Public way, from 491 East Fourth Street to 14 Thomas Park. Odd Pacific Street, S.B., Public way, from 491 East Fourth Street to 14 Thomas Park. Odd Pacific Street, S.B., Public way, from 1127 Harrison Avenue to opposite 2235 Washington Street at 2 Warren Street. 8 O2119 Prama Gardens, Bri., Private way, from 224 Foster Street to approximately 225 feet southeasterly. 92 Packard Avenue, Dor., Public way, from near and opposite 81 Pleasant Hill Avenue to 70 St. Gregory Street. 43 O2124 Page Street, Dor., Public way, from 105 Glenway Street to 80 McLellan Street. 44 Page Street, Dor., Public way, from 105 Glenway Street to 80 McLellan Street. 45 O2127 Parago Road, W.R., Public way, from 105 Glenway Street to 3 and 18 Page Street to approximately 180 feet southeasterly. 64 Page Terrace, Dor., Private way, from between 2 and 18 Page Street to approximately 180 feet southeasterly. 64 Page Street, S.B., Private way, from between 2 and 18 Page Street to approximately 180 feet southeasterly. 64 O2127 Pages Court, S.B., Private way, from 255 Athens Street to southwesterly. 65 O2127 Pages Court, S.B., Private way, from near 688 Canterbury Street to 347 Walk Hill Street. 75 O2127 Paine Street, W.R., Public way, from near 688 Canterbury Street to 347 Walk Hill Street. 18 O2128 Pains Street to 17 Upland Avenue. 16 Paine Street, No., Public way, from near 27 Bournesside Street to 17 Upland Avenue. 16 Palace Road, Rox., Public way, from near 27 Bournesside Street to 17 Upland Avenue. 16 Palace Road, Rox., Public way, from near 27 Palace Road, Rox., Public way, from page 18 Parks Street to Dor, Public way, from Mintel Palace Road, Rox., Public way, from 280 Fernway to 177 Longwood Avenue. 40 O2128 Pari	5 02127	1 9
Pacific Street, S.B., Public way, from 491 East Fourth Street to 14 Thomas Park. Odd	9 2	Brown Avenue to 6 Rowe Street. 19
Fourth Street to 14 Thomas Park. Odd 7 7	02127	
Even	Fourth Street to 14 Thomas Park. Odd 7	Harrison Avenue to opposite 2235 Washington Street at 2 Warren Street. 8
Park Park Street to approximately 225 feet southeasterly. 225 feet southeasterly. 225 feet southeasterly. 226 feet southeasterly. 227 feet southeasterly. 228 feet southeasterly. 229 feet southeasterly. 230 feet southeasterly. 240 feet feet feet feet feet feet feet fee	2 5	10
Packard Avenue, Dor., Public way, from near and opposite 81 Pleasant Hill Avenue to 70 St. Gregory Street.	3 2 5	Foster Street to approximately 225 feet southeasterly. 22 99
Pappas Way, S.B., from 426 East First Street to 655 Summer Street.		
Custody of the M.P.A. 6 42	and opposite 81 Pleasant Hill Avenue to 70 St. Gregory Street. 17 43	655 Summer Street.
Street to 80 McLellan Street. 14		custody of the M.P.A.
*Page Terrace, Dor., Private way, from between 2 and 18 Page Street to approximately 180 feet southeasterly. 64 2 and 18 Page Street to approximately 180 feet southeasterly. 64 3 02121 *Paris Place, E.B., Private way, from 137 Paris Street to southeasterly 1 41 9 Page's Court, S.B., Private way, from 255 Athens Street to southwesterly. 6 32 5 02128 Paris Street, E.B., Public way, from 187 Bennington Street near 150 Putnam Street to George R. Visconti Road and after an interval, from near 97 Porter Street to 176 Sumner Street. 1 - 39, 2 - 40 1 - 39, 2 - 40 1 - 39, 2 - 40 1 - 39, 2 - 40 1 - 39, 2 - 40 1 - 39, 2 - 40 1 - 39, 2 - 40 1 - 39, 2 - 40 1 - 153, 42 - 150 1 - 9 1 - 153, 42 - 150 1 - 153, 42 - 150 1 - 153,	Street to 80 McLellan Street. 14 64 3	02127 Paragon Road, W.R., Public way, from 18
Page Iterrace, Dor., Private way, from between 2 and 18 Page Street to approximately 180 feet southeasterly.		
02121 Page's Court, S.B., Private way, from 255 Athens Street to southwesterly. 02127 Paine Street, W.R., Public way, from near 688 Canterbury Street to 347 Walk Hill Street. Paisey Park, Dor., Public way, from near 27 Bourneside Street to 17 Upland Avenue. 16 13 02124 Palace Road, Rox., Public way, from 280 Fenway to 177 Longwood Avenue. 4 1 8 10 8 10 02115 Paris Street, E.B., Public way, from 187 Bennington Street near 150 Putnam Street to George R. Visconti Road and after an interval, from near 97 Porter Street to 176 Sumner Street. 1 - 39, 2 - 40 1	2 and 18 Page Street to approximately 180 feet southeasterly.	02132 *Paris Place, E.B., Private way, from 137 Paris
Page's Court, S.B., Private way, from 255 Athens Street to southwesterly. 6 32 8 02127 9 02127 9 Paine Street, W.R., Public way, from near 688 1 - 39, 2 - 40 Canterbury Street to 347 Walk Hill Street. 18 02131 3 Paisley Park, Dor., Public way, from near 27 9 Bourneside Street to 17 Upland Avenue. 16 13 9 02124 161 - 337, 166 - 322 Palace Road, Rox., Public way, from 280 16 Fenway to 177 Longwood Avenue. 4 9 10 8 10 02115 Parish Street, Dor., Public way, from Winter		41
Bennington Street near 150 Putnam Street to George R. Visconti Road and after an interval, from near 97 Porter Street to 176 Summer Street. Paine Street, W.R., Public way, from near 688	Athens Street to southwesterly. 6	02128
Paine Street, W.R., Public way, from near 688 1 - 39, 2 - 40 1 Canterbury Street to 347 Walk Hill Street. 18 3 75 1 9 02131 02128 Paisley Park, Dor., Public way, from near 27 41 - 153, 42 - 150 1 Bourneside Street to 17 Upland Avenue. 16 1 13 9 7 02124 161 - 337, 166 - 322 1 Palace Road, Rox., Public way, from 280 5 Fenway to 177 Longwood Avenue. 4 9 10 02128 02115 Parish Street, Dor., Public way, from Winter	5	Bennington Street near 150 Putnam Street to George R. Visconti Road and after an interval,
02131 Paisley Park, Dor., Public way, from near 27 Bourneside Street to 17 Upland Avenue. 16 13 02124 Palace Road, Rox., Public way, from 280 Fenway to 177 Longwood Avenue. 4 8 10 02115 Parish Street, Dor., Public way, from Winter	Canterbury Street to 347 Walk Hill Street. 18 75	1 - 39, 2 - 40
Paisley Park, Dor., Public way, from near 27 Bourneside Street to 17 Upland Avenue. 16 13 9 7 02128 02124 161 - 337, 166 - 322 1 Palace Road, Rox., Public way, from 280 Fenway to 177 Longwood Avenue. 4 9 10 9 8 10 02128 Parish Street, Dor., Public way, from Winter		
02124 Palace Road, Rox., Public way, from 280 Fenway to 177 Longwood Avenue. 4 8 10 02128 Parish Street, Dor., Public way, from Winter	Bourneside Street to 17 Upland Avenue. 16	4 1 9
Palace Road, Rox., Public way, from Fenway to 177 Longwood Avenue. 280 5 8 10 02128 02115 Parish Street, Dor., Public way, from Winter		
8 02128 02115 Parish Street, Dor., Public way, from Winter	Fenway to 177 Longwood Avenue. 4	5 1
	8 10	

Street	WdPrec	Dist PWD Zip	Street	Wd	Prec Dist PWD	Zip
Church Street to approximately 208 southeasterly.	15			02130	6	
02122	43			Park Plaice, B.P., Public way, from Eliot S to 201 Stuart Street.	street 5 12	
				02116	1	
				Park Plaza, B.P., Public way, from 50 Arlin	oton	
Park Drive, B.P., Public way, from opposite	1209			Street to 1 Charles Street South Street.	5 12	
Boylston Street to between 100 and Mountfort Street.	120			02116	1	
Note; the portion of Park Drive, from Beacon Street to opposite 1209 Boylston St is under the care, control and custody o D.C.R.	reet,			Park Street, B.P., Public way, from near Beacon Street to 119 Tremont Street. 1 - 11, 2 - 8	3 6	
1 - 51	5 2				1	
	8			0.	1 2108	
0	1 2215			The Boston Common.	5 3	
161 - 169, 440 - 522	21				8	
	1 8			0	1 2111	
0	1 2215			Park Street, Chsn., Public way, from 10		
497 - 519	21			Square to 12 Common Street.	2	
	2 8				11 1	
0	1 2215			02129		
*Park Front Road, W.R., Private way, Peak Hill Road at 392 West Roxbury Parkw. Weld Street at 368 West Roxbury Parkway.	from ay to 20 66			Park Street, Dor., Public way, from 255 Free Street to approximately 55 feet southwest of Norwell Street at the M.B.T.A. Railroad. 1 - 101, 2 - 96		
02132	6			0.	7 2122	
Park Lane, S.B., from D Street to Harbor Lane.	view			98 - 198, 103 - 199	16 1	
Note; this lane, is under the care, control custody of the M.P.A.	6			0	3 7 2122	
	12 5			200 - 258, 201 - 265	16	
02210					1 3	
Park Lane, W.R., Public way, from Park Footway to 489 Walnut Avenue.	Lane 11 57				7 2124	
	2			293 - 297	17 2	
02130					3 7	
Park Lane Drive, W.R., Private way, from Baker Street to southwesterly.	502 20 17			272 - 428, 331 - 411	2124 17	
6 02132	2				3 3 7	
Park Lane Footway, W.R., Public way, from Park Lane to 28 Olmstead Street.	n 18 11 57 2			413 - 615	2124 17 1 3	
02130					7	
*Park Place, W.R., Private way, from 8 M Street to southwesterly.	19			494 - 616	2124 17 3	
	56				3	

Street	WdPrec	Dist PWD Zip	Street	Wd	Prec Dist PWD Zip
	7			601 - 619	10
	02124				1 8
Park Street, H.P., Public way, fr					10
Arlington Street to 41 Westminster Street	et. 18 14			(21, 765	02120
5	8			631 - 765	10 2
02136					8
Park Street, W.R., Public way, 1 Montview Street to 70 Robin Street.	from 60				10 02120
1 - 125, 2 - 120	20			698 - 890, 767 - 841	10
	12				5 8
	6 6				10
	02132			802 064 021 025	02120
133 - 259, 140 - 334	20 11			892 - 964, 921 - 925	10 7
	6				6
	6 02132				10 02130
267 - 329	20			Parker Hill Avenue, Rox., Public way,	
	14			Huntington Avenue to 813 Parker Stree	
	6 6			1 - 81	10 8
240 207 240 207	02132				8
340 - 396, 349 - 397	20 10				10
	6			2 - 126	02120 10
	6 02132				4
Park Street Place, B.P., Private way, fro					8 10
Street to northeasterly.	3			05 250 120 200	02120
	61 1			85 - 279, 130 - 280	10 5
02108	1				8
Park Terrace, W.R., Public way, from Street to approximately 195 feet northea					10 02120
	20			Parker Hill Terrace, Rox., Public way	
11	66			Parker Hill Avenue to approximately northwesterly.	1/4 feet 10
02132					56
Parker Street, Chsn., Public way, fi	rom 103			02120	10
Cambridge Street to near 64 Perkins Str				Parklawn Road, W.R., Public wa	ay from
	71 1			between 123 and 137 Church Stree	
02129				Veterans of Foreign Wars Parkway.	20 19
*Parker Street, H.P., Private way, from	opposite			6	6
46 Oakwood Street to 186 Wood Avenu	e. 18			02132	
	65 8			Parkman Drive, W.R.	
02136	O			Note; see Francis W. Parkman Drive.	
Parker Street, Rox., Public way, a Bickford Street to 450 Huntington Aven 419 - 579, 420 - 580				*Parkman Place, Dor., Private way, Parkman Street to northwesterly.	from 34 16 13
,	9			02122	7
	7 10				from 10
70 6 60 7	02115			Parkman Street, B.P., Public way, Blossom Street to North Grove Street.	from 18
586 - 692	9 4				58
	7			02114	1
	10 02120			Parkman Street, Dor., Public way, fi	rom 1590
	02120			Dorchester Avenue to 44 Sturtevant Str	

Street	WdPrec	Dist PWD Zip	Street	Wd	Prec Dist PWD	Zip
1 - 51, 2 - 54	16 1 3			*Parley Vale, W.R., Private way, from oppo	19	
65 - 81, 70 - 84	7 02122 16			02130	56 2	
	2 3 7 02122			Parmelee Street, B.P., Public way, from Massachusetts Avenue to 115 Northamp Street.		
*Parkside Drive, W.R., Private way,				02118	1	
Avon Street to approximately 180 feet of 11 Furnival Road.	19 26			Parmenter Street, B.P., Public way, from Hanover Street to 105 Salem Street.	266 3 31	
02130	6			02113	1	
Parkson Street, H.P., Public way, Clifford Street to opposite 1881 H	yde Park			*Parrott Street, H.P., Private way, from		
Avenue. 5	18 20 8			Austin Street to 52 Summer Street.	18 12 8	
02136				02136		
Parkton Road, W.R., Public way, Perkins Street to 89 Perkins Street.	from 79 10 96			Parsons Street, Bri., Public way, from 372 No. Beacon Street to 419 Washington Street. 1 - 65, 2 - 30	orth 22	
02130	2			1 - 05, 2 - 50	3 9	
Park Vale Avenue, Bri., Public way, Brighton Avenue to 15 Glenville Avenu				02 36 - 52	4 2135 22	
-	59 4			30 - 32	10 9	
02134	c 110			02	4:135	
Park View Street, Rox., Public way, Hutchings Street to 84 Seaver Street. Odd	112 12			56 - 146, 73 - 159	22 12	
	9 7			02	9 4	
Even	10 02121 12			154 - 278, 175 - 277	2135 22 11	
214	7 7				9 4	
	10 02121				135	
*Parkway, W.R., Private way,				*Partridge Place, Rox., Private way, from Dudley Street to southwesterly.	433 8 57	
American Legion Highway to southeas	terly. 14 94 7			02119	3	
02124	/			Partridge Street, W.R., Public way, from 64	l La	
Parkwood Terrace, W.R., Public way, Jamaicaway to 55 Parkton Road.	from 244 10 96			Grange Street to opposite 38 Maplewood Str	eet. 20 66	
02130	2			02132		
*Parley Avenue, W.R., Private way, Centre Street to opposite 68 Rockview				Pasadena Road, Dor., Public way, from 534 F Hill Avenue to 72 Columbia Road.	14 34	
02130	2			02121	3	
02.50				Patten Street, W.R., Public way, from 15 Box Street to 176 Hyde Park Avenue.	urne	

1 - 71, 2 - 80	Street	WdPrec	Dist PWD Zip	Street	Wd	Prec Dist PWD	Zip
10	1 - 71, 2 - 80				northeasterly.		
2 1913 19 19 19 19 19 19							
Paul Rever Mall, B.P., bounded by Charler Street, Hanower Street, Tileston Street and Unity Street.		2			02132		
### Patterson Street, Dor., Public way, from near 309 Gallivan Boulevard to approximately 214 feet southeast of 10 Brookvale Street. 16 feet southeast of 10 Brookvale Street. 16 feet southeast of 10 Brookvale Street. 11	75 - 81	19 12 6 2			Street, Hanover Street, Tileston Street and U	Inity 3 11	
Soliditivan Boulevard to approximately 214 Faul Sultivan Way, B.P., Public way, Irom 304 Total Street to 10 Brookvale Street. 16 Albany Street to 450 Harrison Avenue. 27 Total Street to Soliditivan Way, B.P., Public way, from 939 Blue Hill Avenue to near 332 Harvard Street. 28 Total Street to Approximately 87 Total Street to Millicent Way and to opposite 112 Total Shawmut Avenue. 15 Total Shawmut Avenue. 16 Total Shawmut Avenue. 17 Total Shawmut Avenue. 17 Total Shawmut Avenue. 18 Total Shawmut Avenue. 19 Tota					02113	1	
1	309 Gallivan Boulevard to approxima	16 16				3 72	
Patterson Way, S.B., Public way, from opposite 287 Old Colony Avenue. 7 Colony Avenue. 52 02127 Paul Place, B.P., Public way, from 120 Hernld Street to Millicent Way and to opposite 112 Shawmut Avenue. 12 02118 Paul Road, Dor., from 45 Clearwater Drive to approximately 370 feet northeasterly. 17 Public way, from 45 Clearwater Drive to approximately 200 feet northeasterly. 17 Public way, from 45 Clearwater Drive to approximately 200 feet northeasterly. 17 02126 Payon Avenue, 17 02127 Payon Avenue, Dor., Private way, from 54 Houghton Street to easterly. 16 13 02126 Payon Avenue, Dor., Public way, from 25 Glendale Street to 33 Hancock Street. 15 13 02125 Payon Avenue, Dor., Public way, from 25 Glendale Street to 33 Hancock Street. 15 13 02125 Payon Avenue, Dor., Public way, from 25 Glendale Street to 33 Hancock Street. 15 13 02125 Payon Place, Chsn., Private way, from 9 Elm. Street to southeasterly. 51 02129 Payon Road, W.R., Public way, from 61 Hackensack Road to the Boston and Brookline Boundary Line. 20 02130 Paul Gore Street, W.R., Public way, from 80 Paul Gore Street to northeasterly. 19 10 02130 Paul Gore Terrace, W.R., Private way, from 80 Paul Gore Terrace, W.R., Private way, from 80 Paul Gore Street to northeasterly. 19 16 02130 Paulman Circle, W.R., Public way, from 80 Paul Gore Street to northeasterly. 19 16 02130 Paulman Circle, W.R., Public way, from 35					02118	1	
Hill Avenue to near 332 Harvard Street. Odd Colony Avenue. 52 92 94 95 97 97 98 99 99 99 90 90 90 90 90 90						Rlue	
S2	244 East Eighth Street to opposite	287 Old			Hill Avenue to near 332 Harvard Street.		
Paul Place, R.P., Public way, from 120 Herald Even 14	Colony Avenue.	52					
Paul Place, B.P., Public way, from 120 Herald Street to Millicent Way and to opposite 112 Shawmut Avenue.	02127	5					
Street to Millicent Way and to opposite 112 Shawmut Avenue. 5 4 4 7 7 12 1 1 1 1 1 1 1 1		0.11 11					
Shammut Avenue. 5					Even		
1		5				4	
## Payne Street, Dor., Private way, from \$4 approximately 370 feet northeasterly. Public way, from 45 Clearwater Drive to approximately 200 feet northeasterly. Pirviate way, from 45 Clearwater Drive to approximately 200 feet northeasterly. Pirviate way, from 45 Clearwater Drive to approximately 200 feet northeasterly. Payne Avenue, Dor., Public way, from 25 Glendale Street to 33 Hancock Street. Payson Avenue, Dor., Public way, from 25 Glendale Street to 33 Hancock Street. Payson Avenue, Dor., Public way, from 25 Glendale Street to 33 Hancock Street. Payson Avenue, Dor., Public way, from 25 Glendale Street to 33 Hancock Street. 15 3 02125 Payson Avenue, Dor., Public way, from 25 Glendale Street to 33 Hancock Street. 15 3 02125 *Payson Place, Chsn., Private way, from 95 Elm. Street to southeasterly. 2 3 3 7 10 02129 Payson Road, W.R., Public way, from 416 Centre Street to 155 Lamartine Street. 1 - 117, 2 - 114 19 Payson Road, W.R., Public way, from 61 Hackensack Road to the Boston and Brookline Boundary Line. 20 02130 Peabody Circle, W.R. Note; see Robert S. Peabody Circle. *Peabody Place, W.R., Private way, from 217 Lamartine Street to northwesterly. 19 Peabody Place, W.R., Private way, from 217 Lamartine Street to northwesterly. 19 Peabody Square, Dor., at the junction of Ashmont Street, Dorchester Avenue and Talbot Avenue. 17 Paulman Circle, W.R., Public way, from 35					02		
Paula Road, Dor., from 45 Clearwater Drive to approximately 370 feet northeasterly. *Private way, from 45 Clearwater Drive to approximately 200 feet northeasterly. *Private way, from 45 Clearwater Drive to approximately 200 feet northeasterly. *Private way, from the end of the public way to approximately 170 feet northeasterly. 17 3 7 02126 Paulding Street, Rox., Public way, from 74 Dale Street to approximately 189 feet southwesterly. 12 3 7 10 02125 Paulding Street, Rox., Public way, from 74 Dale Street to approximately 189 feet southwesterly. 12 3 7 10 02129 Paul Gore Street, W.R., Public way, from 416 Centre Street to 155 Lamartine Street. 1 - 117, 2 - 114 19 10 10 10 10 10 10 10 10 10 10 10 10 10	02118	_					
#Private way, from the end of the public way to approximately 170 feet northeasterly. #Private way, from the end of the public way to approximately 170 feet northeasterly. #Pavior Avenue, Dor., Public way, from 25 Glendale Street to 33 Hancock Street. #Pavior Avenue, Dor., Public way, from 25 Glendale Street to 33 Hancock Street. #Pavior Avenue, Dor., Public way, from 25 Glendale Street to 33 Hancock Street. #Pavior Avenue, Dor., Public way, from 25 Glendale Street to 33 Hancock Street. #Pavior Avenue, Dor., Public way, from 25 Glendale Street to 33 Hancock Street. #Pavior Avenue, Dor., Public way, from 25 Glendale Street to 33 Hancock Street. #Pavior Avenue, Dor., Public way, from 25 Glendale Street to 33 Hancock Street. #Pavior Avenue, Dor., Public way, from 25 Glendale Street to 33 Hancock Street. #Pavior Avenue, Dor., Public way, from 25 Glendale Street to 33 Hancock Street. #Pavior Avenue, Dor., Public way, from 25 Glendale Street to 34 Hancock Street. #Pavior Avenue, Dor., Public way, from 25 Glendale Street to 34 Hancock Street. #Pavior Avenue, Dor., Public way, from 9 Elm. Street to southeasterly. #Pavior Pavior Pavior Avenue and Falbot Avenue. #Pavior Avenue, Dor., Public way, from 25 Glendale Street to 33 Hancock Street. #Pavior Avenue, Dor., Public way, from 25 Glendale Street to 33 Hancock Street. #Pavior Avenue, Dor., Public way, from 9 Elm. Street to southeasterly. #Pavior Pavior Avenue and Talbot Avenue. #Pavior Avenue, Dor., Public way, from 25 Glendale Street to 33 Hancock Street. #Pavior Pavior Avenue, Dor., Public way, from 25 Glendale Street to 33 Hancock Street. #Pavior Pavior Avenue, Dor., Public way, from 26 Glendale Street to southeasterly. #Pavior Pavior Avenue, Dor., Public way, from 26 Glendale Street to southeasterly. #Pavior Pavior Avenue, Dor., Public way, from 26 Glendale Street to southeasterly. #Pavior Pavior Avenue, Dor., Public way, from 26 Glendale Street to southeasterly. #Pavior Pavior Avenue, Dor., Public way, from 26 Glendale Street to southeaster	approximately 370 feet northeasterly.					16 53	
## Payson Avenue, Dor., Public way, from 25 Glendale Street to 33 Hancock Street. 15 15 15 202126 Paulding Street, Rox., Public way, from 74 Dale Street to approximately 189 feet southwesterly. 12 2 3 7 51 10 202129 Paul Gore Street, W.R., Public way, from 416 Centre Street to 155 Lamartine Street. 1 - 117, 2 - 114 19 20 2130 120 - 152, 127 - 153 19 202130 120 - 152, 127 - 153 19 202130 20213					02122	/	
O2126 O2125 O2125		17				15	
O2125		7					
Street to approximately 189 feet southwesterly. 12 2 3 7 51 10 10 10 2119 10 2129					02125		
10 02119 Paul Gore Street, W.R., Public way, from 416 Centre Street to 155 Lamartine Street. 1 - 117, 2 - 114 1 9 1 1 Payson Road, W.R., Public way, from 61 Hackensack Road to the Boston and Brookline Boundary Line. 20 66 6 02167 Peabody Circle, W.R. Note; see Robert S. Peabody Circle. *Peabody Place, W.R., Private way, from 217 Lamartine Street to northwesterly. 19 *Paul Gore Terrace, W.R., Private way, from 80 Paul Gore Street to northeasterly. 19 02130 Peabody Square, Dor., at the junction of Ashmont Street, Dorchester Avenue and Talbot Avenue. 17 Paulman Circle, W.R., Public way, from 35	Street to approximately 189 feet southw	esterly.				2	
Paul Gore Street, W.R., Public way, from 416 Centre Street to 155 Lamartine Street. 1 - 117, 2 - 114 19 11 10 10 11 10 10 10 10 10 10 10 10 10	10	,					
Centre Street to 155 Lamartine Street. 1 - 117, 2 - 114 19 1	02119				02129		
6 2 02167 120 - 152, 127 - 153 19 120 - 152, 127 - 153 19 A Peabody Circle, W.R. Peabody Circle, W.R. Note; see Robert S. Peabody Circle. *Peabody Place, W.R., Private way, from 217 Lamartine Street to northwesterly. 19 *Paul Gore Terrace, W.R., Private way, from 80 Paul Gore Street to northeasterly. 19 02130 Peabody Square, Dor., at the junction of Ashmont Street, Dorchester Avenue and Talbot Avenue. 17 Paulman Circle, W.R., Public way, from 35	Centre Street to 155 Lamartine Street.				Hackensack Road to the Boston and Brook	tline 20	
120 - 152, 127 - 153 19 Peabody Circle, W.R. Note; see Robert S. Peabody Circle. *Peabody Place, W.R., Private way, from 217 Lamartine Street to northwesterly. 19 *Paul Gore Terrace, W.R., Private way, from 80 Paul Gore Street to northeasterly. 19 02130 Peabody Place, W.R., Private way, from 217 Lamartine Street to northwesterly. 19 02130 Peabody Square, Dor., at the junction of Ashmont Street, Dorchester Avenue and Talbot Avenue. 17 Paulman Circle, W.R., Public way, from 35		6			02167		
Note; see Robert S. Peabody Circle. *Peabody Place, W.R., Private way, from 217 19 *Paul Gore Terrace, W.R., Private way, from 80 Paul Gore Street to northeasterly. 19 16 16 17 Paulman Circle, W.R., Public way, from 35 Note; see Robert S. Peabody Circle. *Peabody Place, W.R., Private way, from 217 Lamartine Street to northwesterly. 2 02130 Peabody Square, Dor., at the junction of Ashmont Street, Dorchester Avenue and Talbot Avenue. 17 Paulman Circle, W.R., Public way, from 35		02130					
*Peabody Place, W.R., Private way, from 217 Lamartine Street to northwesterly. Paul Gore Terrace, W.R., Private way, from 80 Paul Gore Street to northeasterly. 19 02130 Peabody Place, W.R., Private way, from 217 Lamartine Street to northwesterly. 9 02130 Peabody Square, Dor., at the junction of Ashmont Street, Dorchester Avenue and Talbot Avenue. 17 Paulman Circle, W.R., Public way, from 35	120 - 152, 127 - 153						
*Paul Gore Terrace, W.R., Private way, from 80 Paul Gore Street to northeasterly. Paul Gore Street to northeasterly. 19 02130 Peabody Square, Dor., at the junction of Ashmont Street, Dorchester Avenue and Talbot Avenue. 17 Paulman Circle, W.R., Public way, from 35							
*Paul Gore Terrace, W.R., Private way, from 80 Paul Gore Street to northeasterly. 19 02130 Peabody Square, Dor., at the junction of Ashmont Street, Dorchester Avenue and Talbot Avenue. 17 Paulman Circle, W.R., Public way, from 35		02130				19	
Peabody Square, Dor., at the junction of Ashmont Street, Dorchester Avenue and Talbot Avenue. Paulman Circle, W.R., Public way, from 35 Peabody Square, Dor., at the junction of Ashmont Street, Dorchester Avenue and Talbot Avenue. 17							
Peabody Square, Dor., at the junction of Ashmont Street, Dorchester Avenue and Talbot Avenue. Paulman Circle, W.R., Public way, from 35 Peabody Square, Dor., at the junction of Ashmont Street, Dorchester Avenue and Talbot Avenue. 17 Paulman Circle, W.R., Public way, from 35	Paul Gore Street to northeasterly.						
Paulman Circle, W.R., Public way, from 35	02130				Ashmont Street, Dorchester Avenue and Ta	lbot	
					Avenue.		

Street	WdPrec	Dist PWD Zip	Street	Wd	Prec Dist PWD
	7			Odd	3
02124					7 2
Peaceable Street, Bri., Public w Academy Hill Road to 29 Winship					1 02118
, ,	39			Even	02118 9
02135	4				1 2
Peacevale Road, Dor., Public wa	y, from 116				1
Norfolk Street to approximatel southeasterly.	ly 793 feet 17				02118
southeasterry.	84			*Pelham Terrace, B.P., Private w	-
02124	7			Pelham Street to northeasterly.	3 72
Peak Hill Road, W.R., Public way, f	from opposite			02118	1
58 Cerdan Avenue to 392 W	est Roxbury			Pelton Street, W.R., Public way, from	258 Park
Parkway at Park Front Road.	20 66			Street to 651 West Roxbury Parkway.	
02131	6			1 - 17, 2 - 44	20 11
Pearl Street, B.P., Public way, from	opposite 510				6
Atlantic Avenue to opposite 100 Mi	ilk Street. 3				6 02132
	61 1			21 - 43	20 10
02110	•				6
Pearl Street, Chsn., Public way, fro Street to 296 Medford Street.	om 105 High				6 02132
1 - 105, 22 - 104	2 5 1			Pembroke Street, B.P., Public way. Columbus Square at Warren Avenu Tremont Street.	
	02120			82 -130, 85 - 133	4
2 - 18	02129 2				3 2
	6 1				1 02118
	1			135 - 141	4
D 1 0	02129				4 2
Pearl Street, Dor., Public way, Dorchester Avenue to 48 Pleasant S					1
Odd	13			D. D. G. J. W.D. D. H.	02118
	8 3			Pender Street, W.R., Public way, from 110 Dent Street to 548 La Grange Street	
	3 02125			Odd	20 12
Even	13				6
	9				6 02132
	3 02125			Even	20
Pearl Street Place, Chsn., Private					13 6
Pearl Street to northwesterly.	2				6 02132
	51 1			Penfield Street, W.R., Public way, from	
02129				119 Belgrade Avenue to 75 Birch Stree	
Peirson Street, Rox., Public way, f Street between Pompeii Street a Street to 953 Massachusetts Avenue	and Rusfield			02131	6
	10				
02119				Penhallow Street, Dor., Public way, Mather Street to 115 Melville Avenue.	from 11
Pelham Street, B.P., Public way Shawmut Avenue to 1421 Washingt				Odd Odd	17 6

Zip

Street	WdPrec	Dist PWD Zip	Street	Wd	Prec Dist PWD Zip
	7			1 - 199, 2 - 198	20
	02124			1 - 177, 2 - 176	13
Even	16				6
	3				6
	3 7			200 220 201 225	02132
	02124			200 - 320, 201 - 325	20 17
					6
Peninsula Place, Dor., Private way, from Point Boulevard to North Point Drive.					6
Point Boulevard to North Point Drive.	13 33				02132
	3			Perkins Avenue, H.P., Public way, from	m opposite
02125				87 Child Street to 1369 River Street.	18
Penniman Street, Bri., Public way,	from 90				12
Braintree Street to 100 Hano Street.	22			5 02136	8
	29			02130	
00146	4			*Perkins Square, W.R., Private way,	from 111
02146				Perkins Street to approximately	
Peoples Baptist Place, B.P., Public				northwesterly.	10
830 Tremont Street to approximate					96 2
southeasterly.	9 37			02130	2
	1				CII.
02118	•			Perkins Street, Chsn., Public way, fro Place at the M.B.T.A. Railroad to the M.B.T.A.	
Pequot Street, Rox., Public way,	from 41			and Somerville Boundary Line.	2
Calumet Street to opposite 19 Wait Str				and somer me Soundary Sme.	71
Odd	10				1
	4			02129	
	8			Perkins Street, Rox., W.R., Public	way, from
	10 02120			between 397 and 401 Centre Stre	eet to the
Even	10			Boston and Brookline Boundary Line.	P
	3			Note; the portion of Perkins Street, from Parkman Drive to the Jamaicaway, is	
	8			care, control and custody of the D.C.R	
	10 02120			1 - 199	10
	02120				9
*Perabo Terrace, W.R., Private way,	from 205				6 2
Park Street to southwesterly.	20				02130
,	11			2 - 320, 205 - 399	19
6 02132	6				3
	_				6
Percival Place, E.B., Private way,					2 02130
Orleans Street to northwesterly.	1 31			330 - 400	19
	9				2
02128					6
Percival Street, Dor., Public way, from	n near 309				2 02130
Bowdoin Street to approximately					
southeast of 14 Marie Street at Ronan	Park.			Perrin Street, Rox., Public way,	
1 - 39, 2 - 44	15			Moreland Street to opposite 37 Waverl	ly Street.
	3 3			4	7
	3			10	
	02122			02119	
41 - 49, 46 - 68	15			Perry Street, B.P., Public way, from op	posite 490
	9			Harrison Avenue to 1226 Washington	Street. 3
	3				72
	02122			02118	1
Doubon Ctuest WD D.J.C.				02118	
Perham Street, W.R., Public way, Veterans of Foreign Wars Par				Pershing Road, W.R., Public way,	
approximately 323 feet southeast of				Centre Street to opposite 35 Pond View	w Avenue. 19
Street at the M.B.T.A. Railroad.	,			3	62
				1	- -

02130
Perth Street, Dor., Public way, from 60 Fayston Street to 173 Quincy Street. 13
02121
Perthshire Road, Bri., Public way, from 52 Dunboy Street to 53 Matchett Street.
1 - 47, 2 - 48 22 7 9
02135
51 - 95, 54 - 96 22 13 9
4 02135
Peterborough Street, B.P., Public way, from opposite 15 Park Drive to 235 Park Drive.
1 - 99, 2 - 100 5 2 8
02215
105 - 137, 106 - 134 21 1 9
02215
Peter Parley Road, W.R., Public way, from 495 Walnut Avenue to 3252 Washington Street. Odd 11
7 6
2 02130 Even 11
5 7 2
02130
Peters Street, S.B., Public way, from 712 East Seventh Street to 713 East Sixth Street. 6 82
02127
*Petrel Street, W.R., Private way, from 100 Maplewood Street to approximately 261 feet southwesterly.
02132
*Pevear Place, Rox., Private way, from 195 Dudley Street to southwest of 23 Warren Place.
12 1 7

Street	WdPrec	Dist PWD Zip	Street	Wd	Prec Dist PWD
Piedmont Street, B.P., Public way, fro Arlington Street to 79 Broadway.	m 100 5 12 1			1 - 89, 2 - 26	20 19 6 6
02116				32 - 80	02132 20
Pierce Avenue, Dor., from 664 Adams S approximately 260 feet northeast of 4 Street. Public way, from 664 Adams Street to 4 Street.	5 Plain			32 - 80	7 6 6 02132
*Private way, from 45 Plain Str approximately 260 feet northeasterly. 1 - 105, 2 - 70	16 9 3 7 02122			Piers Park Lane, E.B., Private way, f Pier Drive to Lewis Street. Note; this lane, is under the care, co custody of the M.P.A.	
80 - 120, 109 - 119	16 10 3 7 02122			*Pilgrim Place, Dor., Private way, Richfield Street to northeasterly.	from 20 15 13 3
Pierce Square, Dor., at the junction of Street, Dorchester Avenue and Was Street.				Pilgrim Road, Rox., Public way, f Brookline Avenue at the rear of 100 Riv Short Street and after an interval, f	verway to
13/14	37			Longwood Avenue to 1 Deaconess Roa	d. 4 10
02124				8 02215	10
Pierce Street, H.P., Public way, fre Arlington Street to 60 Fairmount Avenue				Pilsudski Way, S.B. Note; see General Jozef Pilsudski Way.	
1 - 49, 2 - 96	18 13 5 8 02136			Pinckney Street, B.P., Public wa Embankment Road between Mt. Vern and Revere Street to 10 Joy Street. 1 - 65, 2 - 86	
61 - 127, 100 - 130	18 15 5 8 02136			67 - 109	8 1 02114 5 4
Pier 4 Boulevard, S.B., from 390 C Street to approximately 250 feet north Northern Avenue.	east of			88 - 120, 111 - 145	8 1 02114 5
Public way, from 390 Congress Street to N Avenue. *Private way, from Northern Aver approximately 250 feet northeasterly.				00 120, 111 110	5 8 1 02114
	12 5			*Pine Avenue, H.P., Private way, from	34 Como
02210				Road to 72 West Milton Street.	18
Pier Pont Road, W.R., from Playstead I the Walnut entrance to Franklin Park. Note; this is a park road, within Frankli this road, is under the care, control and	n Park, custody			5 02136 *Pine Road, W.R., Private way, from	20 8
of the City of Boston Parks and Red Department.	12			Road to opposite 141 Dana Road.	20 15
02132	77 6			6 02167	6
Pierpont Road, W.R., Public way, fro Church Street to opposite 78 Manthorne l				Pine Street, B.P., Public way, from 237 Avenue to 900 Washington Street.	Harrison 3

Zip

Street	warrec Dist PWD Zip	Street	wa	Prec Dist PWD
	82 1		3 02126	7
02111			4	_
*Pine Street, Chsn., Private way, from M Way to opposite 20 Vine Street.	2 21		*Pine Tree Lane, H.P., Private way, f Maple Leaf Drive to approximately 18 northeasterly.	80 feet 18 19
02129	1		5 02136	8
Pine Street, H.P., Public way, from 1286 Park Avenue to 53 Maple Street.	Hyde 18 18		Pinewood Street, H.P., Public way, from Birchcroft Road to 43 Taunton Avenue.	om 79 18 65
5 02136	8		02126	8
*Pinecliff Road, W.R., Private way, from Washington Street to approximately 57 northwesterly.			*Ping On Street, B.P., Private way, from Beach Street to 83 Essex Street.	om 68 3 82
	6		02111	
O2132 Pinedale Road, W.R., from 1048 Canto Street to 46 Grew Avenue. Public way, from 1048 Canterbury Street			Pingree Street, H.P., Public way, from 6 Avenue to 1283 Hyde Park Avenue.	5 Dana 18 18 8
approximately 650 feet southwesterly.			02136	
*Private way, from the end of the public v 46 Grew Avenue.	vay to 18 85 8		Pitsmoor Road, W.R., Public way, from Wyvern Street to approximately 212 northeasterly at the Stony Brook.	
02131			6	2
Pinefield Lane, H.P., Public way, fro	m 14		02131	
Pinefield Road to 64 West Milton Street. 5 02136	18 20 8		Plain Street, Dor., Public way, fro Chickatawbut Street to opposite 106 Avenue. Odd	
Pinefield Road, H.P., Public way, from no Pine Avenue to approximately 190 northwest of Pinefield Lane.			Even	10 10 3 7 02122 16 9
02136				3
Pinehurst Street, W.R., Public way, from Belgrade Avenue to 132 Durnell Avenue.				7 02122
Odd Even	20 3 6 6 02131 20		Plainfield Street, W.R., Public way, fro Williams Street to approximately 20 southwest of 55 Brookley Road.	
	2 5 6 02131		Planet Street, W.R., Private way, from 11 Avenue to southwesterly.	18 95
Pine Lodge Road, W.R., Public way, from Theresa Avenue to approximately 388	8 feet		02130	8
northeasterly. 6 02132	20 14 6		*Plant Court, Rox., Private way, from Bi Street to Horan Way.	ickford 10 66 10
Pine Ridge Road, Dor., Public way, fro			02130	
Gallivan Boulevard to 1060 Morton Street.	. 17 12		*Platt Road, Bri., Private way, from oppo Mt. Vernon Street to approximately 18	

WdPrec Dist PWD Zip Street

 $\mathbf{W}\mathbf{d}$

Prec Dist PWD Zip

Street

Street	WdPrec	Dist PWD Zip	Street	Wd	Prec Dist PWD	Zip
southwesterly.	22			86 - 166	13	
	99 4				4 3	
02135					3	
Playstead Road, Dor., Public way, from				137 - 161	2125 13	
Savin Hill Avenue to near 44 Springdale S	treet.				6	
10	33				3 3	
02125				02	2125	
	l to the			Pleasant Street, H.P., Public way, from	50	
Playstead Road, W.R., from Pierpont Road Walnut entrance to Franklin Park.	i to the			Beacon Street to 855 Metropolitan Avenue.	18 16	
Note; this is a park road, within Franklin				5	3	
this road, is under the care, control and c of the City of Boston Parks and Reci	reation			02136		
Department.	12			*Pleasant Street Court, Chsn., Private	way,	
	77 3			from opposite 42 Pleasant Street	to 2	
02130				southeasterly.	31	
*Pleasant Avenue, W.R., Private way, fr	om 12			02129	1	
Westmount Avenue to southeasterly.	20					
6	13 6			Pleasantdale Road, W.R., Public way, from 2 Centre Street to 116 Stimson Street.	2664 20	
02132					15	
Pleasant Street, Chsn., Public way, from 24				6 02132	6	
Street and 37 Monument Square to betward 102 Main Street.	een 89			Pleasant Hill Avenue, Dor., Public way, 1	rom	
1 - 17, 2 - 14	2			119 Gallivan Boulevard to 1184 Morton Stre	et.	
	1 1			Odd	17 12	
	1				3	
18 - 60, 21 - 53	02129			00	7 2126	
10 00, 21 00	3			Even	17	
	1 1				4 3	
	02129				7	
					2126	
				Pleasant Hill Terrace, Dor., Public way, from Pleasant Hill Avenue to approximately 100		
				northeasterly.	17	
Pleasant Street, Dor., Public way, from op 252 East Cottage Street to 218 Hancock Street to 218 Hancock Street to 218 Hancock Street Hancoc					43 7	
1 - 57	13			02126	,	
	6			Pleasanton Street, Rox., Public way, from		
	3			Homestead Street to 173 Ruthven Street.	12 97	
2 - 8	02125 13				10	
	7			02121		
	3			Pleasant Valley Circle, W.R., Public way, 1 434 West Roxbury Parkway to approximate		
	02125			450 feet southeasterly.	20	
10 - 50	13 8				66 6	
	3			02132		
	3 02125			Pleasantview Street, H.P., W.R., from		
52 - 82, 65 - 129	13			Cummins Highway to southwest of Roanoke Road.	104	
	9			Public way, from 499 Cummins Highway	y to	
	3			opposite 104 Roanoke Road. Private way, from 104 Roanoke Road	to	
	02125			southwesterly.	. 10	

Street	WdPrec	Dist PWD Zip	Street	Wd	Prec Dist PWD Z
1 - 131, 124 - 130	18			Odd	20
	8				13
	5				6
	8 02131				6 02132
2 - 120	18			Even	20
2 120	6			E ven	5
	5				6
	8				6
	02131				02132
*Plover Street, W.R., Private way, from	n 193 St.			Pompeii Street, Rox., Public way	
Theresa Avenue to approximately	325 feet			Allerton Street to 931 Massachusetts	Avenue. 8 67
southwesterly.					10
Odd	20 5			02119	
	6			Ponce Way, Rox., Public way,	from 39
	6			McGreevey Way to 126 Ward Street.	
	02132			The stockey way to 120 watar street.	18
Even	20				10
	10 6			02120	
	6			Pond Circle, W.R., Public way, fro	m opposite
	02132			230 Pond Street to 233 Pond Street.	19
					26
*Plummer Place, S.B., Private wa				02130	2
opposite 30 Middle Street to northweste	erly. 7 52			02130	
	5			*Pond Road, W.R., Private way,	from Cedar
02127				Road at the rear of 51 Chestnut Road	
Plympton Street, B.P., Public way, fr	om near			26 Oak Road.	20
535 Albany Street to 650 Harrison Aver				6	15 2
,	12			02132	2
	1				f 755
02118				Pond Street, Dor., Public way, Columbia Road to 252 East Cottage	
Polk Street, Chsn., Public way, from 19	1 Bunker			1 - 21, 2 - 10	7
Hill Street to 240 Medford Street.	2				9
	41 1				2
02129	1				3 02125
	C4			24 - 34	13
Pomeroy Street, Bri., from 15 Gordon northwest of 44 Saunders Street.	Street to				7
Public way, from 15 Gordon Street	t to 45				3
Saunders Street.					3
*Private way, from 44 Saunders S	Street to				02125
northwesterly.	21			Pond Street , H.P., Public way, from	7 Highland
	69			Street to 66 Williams Avenue. Odd	18
02134	4			Oud	17
					4
Pomfret Street, W.R., Public way, fi	rom 199				8
Corey Street to 142 Maple Street. Odd	20			Even	02136
Odd	20			Even	18 16
	6				5
	6				8
Even	02132 20				02136
EVEII	20 18			Pond Street, W.R., Public way, from	605 Centre
	6			Street to the Boston and Brooklin	
				Line.	
	6			1 (1 2 100	10
	02132			1 - 61, 2 - 100	19 5
Pomona Avenue, W.R., Public way,	02132			1 - 61, 2 - 100	5
Pomona Avenue, W.R., Public way, Chesbrough Road to 60 Sanborn Avenue	02132 from 29			1 - 61, 2 - 100	

Street	WdPrec	Dist PWD Zip	Street	Wd	Prec Dist PWI) Zip
110 - 122	19				6	
	8				02131	
	6			181 - 423, 370 - 478	18	
	2 02130				9 5	
150 - 200	19				6	
	9				02131	
	6			480 - 660	18	
	2				22	
215 - 479, 230 - 500	02130 19				5 6	
213 477, 230 300	2				02131	
	6			505 - 659	18	
	2				11	
	02130				5 6	
Pond Street Place, B.P., Private way					02131	
Endicott Street to northeasterly.	3			Don't Land C.D. from Commence Stands		
	41 1			Port Lane, S.B., from Congress Street Lane Way.	to Silver	
02113	1			Note; this lane, is under the care, con	ntrol and	
Pond View Avenue, W.R., Public wa	v from 116			custody of the M.P.A.	6	
Perkins Street to 66 Pershing Road.	y, 110111 110 19				12	
round street to our reishing round.	36			02210	5	
	2			02210		
02130						
Pontiac Street, Rox., Public way Hillside Street to 1542 Tremont Street						
1 - 75, 2 - 32	10					
	3 8					
	10					
	02120					
36 - 58	10					
	5					
	8 10					
	02120					
Pope's Hill Street, Dor., Public way Neponset Avenue to opposite 855				Porter Street, E.B., from opposite 6 Be Street at Central Square to the		
Morrissey Boulevard.	willialli 1.			International Airport.	_	
Odd	16			Public way, from opposite 6 Bennington	Street at	
	7			Central Square to approximately 2	210 feet	
	3 7			southeast of 167 Cottage Street. Private way, from a point approximately	210 feet	
	02122			southeast of 167 Cottage Street to the		
Even	16			International Airport.		
	5			Note; the portion of Porter Street, fro		
	3			Street to London Street, is under to control and custody of the MassDOT.	ine care,	
	7 02122			1 - 119	1	
D 1 0 1 1 1 1 1 1 1 1 1 1 1 1 1 1 1 1 1					4	
Poplar Street, W.R., Public way, from Street to 411 West Street.	n 732 South				1	
1 - 43, 2 - 28	20				9 02128	
- 10, 0	2			2 - 64	1	
	5				6	
	6				1	
63 - 177, 425 - 503	02131 18				9 02128	
	10			70 - 244	1	
	5				5	
	6				1	
76 - 360	02131 19				9 02128	
, 0 300	10				02120	
	5					

Street	WdPrec	Dist PWD Zip	Street	Wd	Prec Dist PWD	Zip
151 - 243	1 2 1 9			Powell Street, W.R., from 34 Miami Terrace to Summer Street. Public way, from 3 Summer Street to opposite Cass Street.		
From Orleans Street to Logan Inte Airport.	02128 rnational 1			*Private way, from 29 Cass Street to 34 Mia Terrace.	20 56	
	1			02132	6	
Porter Street, W.R., Public way, fr Amory Street to 13 Bismarck Street.	02128			Powellton Road, Dor., Public way, from Columbia Road to opposite 14 Glenarm Stree		
02130	2			02121		
*Porter Terrace, W.R., Private wa opposite 108 Mt. Vernon Street to appro 267 feet northeasterly.				*Power House Street, S.B., Private way, from K Street to 779 Summer Street.	m 1 6 52 5	
6 02132	6			Power's Court, B.P., Public way, from between	een	
Portina Road, Bri., Public way, from 1 Contract to opposite 37 Wiltshire Road.	Chiswick 22 99			14 and 20 Hanover Avenue to 378 North Street. Note; this street, is a public footway only.		
02135	4			02109	1	
Portland Street, B.P., Public way, Causeway Street to Merrimac Street op New Chardon Street.				Poydras Street, H.P., from near 750 River Str at 2 Belnel Road to southwesterly. Public way, from near 750 River Street a Belnel Road to approximately 114 f southwest of Neponset Field Lane.	t 2 Ceet	
02114	1			Private way, from the end of the public way southwesterly.	to 18	
Port Norfolk Street, Dor., Public way, Ericsson Street to 66 Redfield Street.	from 17 16 10			02126	55 8	
3 02122	7 from 58			Prairie Street, Dor., from 234 Almont Street Elene Street. Public way, from 234 Almont Street to		
Portsmouth Street, Bri., Public way, Lincoln Street to 27 Waverly Street.	22 59			Wabash Street. *Private way, from 18 Wabash Street to Ele		
02135	4			Street.	18 35 7	
Post Office Square, B.P., at the jun Congress Street, Milk Street, Pearl St	treet and			02126		
Water Street.	3 61			Prang Street, Rox. Note; see Louis Prang Street.		
02109	1			Pratt Street, Bri., Public way, from 40 Ashfo		
Potomac Street, W.R., Public way, fivermont Street to approximately southeast of 11 Jennett Avenue.				Street to 24 Linden Street. 02134	21 49 4	
6 02132 Potosi Street Der Public way from 19	6			Preble Street, S.B., Public way, from 5 Dorchester Avenue and near 390 Dorches Street at Andrew Square to 313 Old Colo	ster ony	
Potosi Street, Dor., Public way, from 18 Road to 25 Percival Street.	3 Mt. Ida 15 33 3			Avenue at Vinton Street.	7 62 5	
02122	J			O2127 Prentiss Street, Rox., Public way, from oppose 619 Parker Street to near 1199 Tremont Street		

Street	WdPrec	Dist PWD Zip	Street	Wd	Prec Dist PWD	Zip
	94				13	
10 02120	7			9 02135	4	
				President Road, W.R., Public way, from		
*Presby Place, Rox., Private way, fro				Buchanan Road to 141 Weld Street.	20 66	
Winthrop Street to northeasterly.	8 77				6	
	10			02131		
02119				*President Terrace, Bri., Private way, fr		
*Prescott Court, E.B., Private way, fi	com 93			between 41 and 47 Gardner Street		
Prescott Street to southwesterly.	1			approximately 80 feet southeasterly.	21 49	
1	10 9				4	
02128				02134		
*Prescott Place, Bri., Private way,	from 5			Preston Road, W.R., Public way, from 20 Cha Avenue to 26 Westmount Avenue.	-	
Appian Way to northwesterly.	22			Avenue to 26 westmount Avenue.	20 13	
	29 4			6	6	
02134	4			02132		
Prescott Street, Chsn., Public way, fr	om the			Price Road, Bri., Public way, from 83 Glenv Avenue to 27 Long Avenue.		
junction of Devens Street and Harvard S				Avenue to 27 Long Avenue.	21 79	
5 Washington Street.	2				4	
	11 1			02134		
02129				Priesing Street, Rox., Public way, from Chestnut Avenue to 30 Mozart Street.		
Prescott Street, E.B., Public way, from b	etween			Chestnut Avenue to 30 Mozart Street.	10 76	
350 and 364 Bremen Street to opposite 2	56 East				2	
Eagle Street. 1 - 37, 2 - 38	1			02130		
	9			Primrose Street, W.R., Public way, from Fairview Street to 95 Walter Street.	38 20	
	1 9			ranview sheet to 33 waiter sheet.	45	
	02128			00121	6	
39 - 279, 40 - 284	1 10			02131		
	1			Primus Avenue, B.P., Private way, from Phillips Street to southeasterly.	82 5	
	9 02128			immps street to southeasterry.	48	
D				02114	1	
Prescott Street, H.P., from near 175 Square to southwest of 17 Millstone Road					200	
Public way, from near 175 Wolcott Sq				Prince Street, B.P., Public way, from 2 Causeway Street and 600 Commercial Stree		
opposite 17 Millstone Road.	_			1 Garden Court Street and 5 North Square.		
*Private way, from opposite 17 Millston to southwesterly.	e Road 18			1 - 167, 2 - 68	3 3	
to southwesterry.	20				1	
5	8			02	1	
02136				72 - 166	113	
Prescott Street, Rox., Public way, fr Dubois Street to 198 Eustis Street.	om 11 8				4	
Dubbis Street to 176 Eastis Street.	37				1	
02119	10			02	113	
	C-			Prince Street, W.R., Public way, from 891 Cer	ntre	
Prescott Street Avenue , Chsn., Private wa 21 Prescott Street to 67 Rutherford Avenu	-			Street at Arborway to opposite 333 Perk		
	11			Street. 1 - 99, 2 - 100	19	
02129	1			,	9	
	702				6 2	
Presentation Road, Bri., Public way, from Washington Street to approximately 1				02	130	
northeast of Bellamy Street.	22			114 - 270, 115 - 265	19	
					2	

Street	WdPrec	Dist PWD Zip	Street	Wd	Prec Dist PWD	Zip
	6 2			5 02136	8	
	02130			Prospect Street, Chsn., Public way,	from	
Princeton Place, E.B., Private way, f Princeton Street to southeasterly.	from 233 1 10			Lowney Way between Mt. Vernon Street Tremont Street to 19 Tremont Street. 1 - 21		
1 02128	9			1 - 21	2	
Princeton Street, E.B., Public way, from Square between near 434 Chelsea Street East Eagle Street to 269 Meridian Street	and 370			2 - 42	1 02129 2 3	
1 - 189	1 6 1				1 1 22 22 2	
	9			23 - 31	02129 2	
2 - 132	02128 1 7				4 1 1	
	1				02129	
142 - 376	02128 1 9			Prospect Street, H.P., Public way, from Milton Avenue to opposite 133 Wi Avenue.		
	1 9 02128			5 02136	16 8	
201 - 375	1 10 1 9			*Prospect Terrace, Chsn., Private way, from Prospect Street to northeasterly.	om 11 2 21	
	02128				1	
Priscilla Road, Bri., from 76 Chest Avenue to 33 Blenford Road and 75 Wa Road.				02129 Providence Street, B.P., Public way, Arlington Street between Boylston Street a		
Public way, from 76 Chestnut Hill A approximately 487 feet southeasterly.				James Avenue to 211 Berkeley Street.	5 12	
*Private way, from 33 Blenford Road Wallingford Road.	21 13			02116	1	
9 02135	4			Providence Street, H.P., from 1249 Hyde Avenue to 445 Metropolitan Avenue. Public way, from 5 Westminster Stre	et to	
Proctor Street, Rox., Public way, from Massachusetts Avenue to opposite 155	Norfolk			approximately 410 feet southwest of Arlington Street. *Private way, from 1249 Hyde Park Avenue		
Avenue.	8 67 3			point approximately 410 feet southwest of Arlington Street and after an interval, fi	of 158 rom 2	
02119				Westminster Street to 445 Metropolitan Av 1 - 49, 2 - 48	enue. 18	
Prospect Avenue , W.R., Public way, f Brown Avenue to 131 Sycamore Street.				,	13 5 8	
5 02131	2			56 - 350, 57 - 249	02136 18	
Prospect Circle, H.P., Public way, Prospect Street to approximately southeasterly.					14 5 8 02136	
5 02136	8			Province Court, B.P., Public way, from Or Place near 347 Washington Street to 26 Pro	rdway	
*Prospect Park, H.P., Private way, f Warren Avenue to approximately				Street.	3 61	
northeasterly.	18 16			02108	1	

Street	WdPrec	Dist PWD Zip	Street	Wd	Prec Dist PWD	Zip
Province Street, B.P., Public way, from Bromfield Street to 30 School Street.	3			02115	1	
02108	61 1			Public Alley No. 415, B.P., Public way, frogloucester Street to 14 Hereford Street.	5	
Public Alley No. 101, B.P., Public way, Cross Street between Commercial Stree				02115	98 1	
Fulton Street to Richmond Street bet Commercial Street and Fulton Street.	ween 3 11			Public Alley No. 416, B.P., Public way, from Fairfield Street to 3 Gloucester Street.	om 1 5 88	
02113	1			02115	1	
Public Alley No. 102, B.P., Public way, Creek Square at the rear of 88 Blackstone to Marshall Street.				02115 Public Alley No. 417, B.P., Public way, fro Exeter Street to 8 Fairfield Street.	5 88	
02108	1			02116	1	
Public Alley No. 301, B.P., Public way, fro Pinckney Street to 70 River Street.	5 58			Public Alley No. 418, B.P., Public way, from Dartmouth Street to opposite 5 Exeter Street		
02114	1			02116		
Public Alley No. 303, B.P., Public way, fro Pinckney Street to approximately 65 southeasterly, 72 feet northeasterly and 7-	feet 4 feet			Public Alley No. 419, B.P., Public way, from Clarendon Street to 321 Dartmouth Street.	1 274 5 78 1	
southwesterly.	5 38			02116	•	
02114	1			Public Alley No. 420, B.P., Public way, from Berkeley Street to 279 Clarendon Street.	5	
Public Alley No. 401, B.P., Public way, fi Garrison Street to St. Botolph Street at Har Street.				02116	68 1	
02116	22			Public Alley No. 421, B.P., Public way, from Arlington Street to 301 Berkeley Street.	om 3 5 68	
Public Alley No. 402, B.P., Public way, fro Garrison Street to 261 West Newton Street.	4			02116	1	
02116	22 1			Public Alley No. 422, B.P., Public way, from Arlington Street to 299 Berkeley Street.	m 11 5 68	
Public Alley No. 403, B.P., Public way, fro Cumberland Street to 258 West Newton Str	eet.			02116	1	
	45 71			Public Alley No. 423, B.P., Public way, from Berkeley Street to 263 Clarendon Street.	1 282 5 68	
02116				02116	1	
Public Alley No. 404, B.P., Public way, fi Cumberland Street to Public Alley No. 405	. 4 57			02116 Public Alley No. 424, B.P., Public way, from Clarendon Street to 303 Dartmouth Street.	5	
02116	1				68 1	
Public Alley No. 405, B.P., Public way, from Huntington Avenue to 203 St. Botolph Stre				02116 Public Alley No. 425, B.P., Public way, from Dartmouth Street to 18 Exeter Street.	n 312 5	
02115	1				78 1	
Public Alley No. 414, B.P., Public way, from Hereford Street to opposite 27 Massach Avenue.				02116 Public Alley No. 426, B.P., Public way, from Exeter Street to 20 Fairfield Street.		

Street	WdPrec	Dist PWD Zip	Street	Wd	Prec Dist PWD	Zip
02116	1			02116	1	
Public Alley No. 427, B.P., Public way, fi Fairfield Street to 15 Gloucester Street.	5 88			Public Alley No. 439, B.P., Public way, from 2 Clarendon Street to 265 Dartmouth Street.	5 78	
02115	1			02116	1	
Public Alley No. 428, B.P., Public way, fro Gloucester Street to 32 Hereford Street.	m 14 5 98 1			Public Alley No. 440, B.P., Public way, from 2 Dartmouth Street to 28 Exeter Street.	270 5 78 1	
02115	1			02116	1	
Public Alley No. 429, B.P., Public way, fro Hereford Street to 60 Massachusetts Avenu				Public Alley No. 441, B.P., Public way, from Exeter Street to opposite 41 Fairfield Street.	33 5 88 1	
02115				02116		
Public Alley No. 430, B.P., Public way, fro Hereford Street to 90 Massachusetts Avenu				Public Alley No. 442, B.P., Public way, from Fairfield Street to 49 Gloucester Street.	41 5 88 1	
02115				02116		
Public Alley No. 431, B.P., Public way, fro Gloucester Street to 46 Hereford Street.	5 98			Public Alley No. 443, B.P., Public way, from Gloucester Street to 66 Hereford Street.	5 98	
02115	1			02115	1	
Public Alley No. 432, B.P., Public way, fro Fairfield Street to 29 Gloucester Street.	m 29 5 88 1			Public Alley No. 444, B.P., Public way, fr Hereford Street between Boylston Street Rewbury Street to approximately 370 southwesterly.	and	
02115					98	
Public Alley No. 433, B.P., Public way, fro Exeter Street to 30 Fairfield Street.	m 25 5 88			02115 Public Alley No. 502, B.P., Public way, fr	1 om	
02116	1			Private Alley No. 501 to Public Alley No. 503 Note; this alley, runs parallel with and betwee Concord Square and Rutland Square.		
Public Alley No. 434, B.P., Public way, from Dartmouth Street to 26 Exeter Street.	5 78 1			02118	47 1	
02116 Public Alley No. 435, B.P., Public way, from				Public Alley No. 503, B.P., Public way, from Concord Square to 52 Rutland Square.	43 4 47	
Clarendon Street to 283 Dartmouth Street.	5 78 1			02118	1	
02116 Public Alley No. 436, B.P., Public way, from				Public Alley No. 539, B.P., Public way, from Braddock Park to 195 West Newton Street	12 . 4 32	
Berkeley Street to 233 Clarendon Street.	5 68 1			02116	1	
02116 Public Alley No. 437, B.P., Public way, fro	m 15			Public Alley No. 542, B.P., Public way, from Braddock Park to 10 Holyoke Street.	m 5 4 32	
Arlington Street to 255 Berkeley Street.	5 68 1			02116	1	
02116				Public Alley No. 543, B.P., Public way, from		
Public Alley No. 438, B.P., Public way, fro Arlington Street to 229 Berkeley Street.	5			Holyoke Street to 208 West Canton Street.	4 22 1	
	68			02116		

Street	WdPrec	Dist PWD Zip	Street	Wd	Prec Dist PWD	Zip
Public Alley No. 701, B.P., Public way, fro				237 Northampton Street.	9	
Shawmut Avenue to 584 Tremont Street.	3 72				37 10	
	1			02118	10	
02118				Public Alley No. 804, B.P., Public way, from 2		
Public Alley No. 705, B.P., Public way, from Shawmut Avenue to 512 Tremont Street.	om 219 3			Northampton Street to 224 Northampton Street	et. 93	
Shawmat Avenue to 312 Tremont Street.	72				71	
02118	1			02118		
Public Alley No. 706, B.P., Public way	. from			Public Alley No. 807, Rox., Public way, fr	om	
Newland Street between West Concord	Street			103 Hemenway Street to Private Alley 1	No.	
and Worcester Street to approximately 5 northwesterly.	56 feet			807A at the rear of 133 Hemenway Street.	4 78	
Note; this alley, runs parallel with and b				02115	10	
West Concord Street and Worcester Street	. 9 27			02115	60	
02119	1			Public Alley No. 809, Rox., Public way, from Gainsborough Street to 4 Symphony Road.	4	
02118	C				87	
Public Alley No. 710, B.P., Public way opposite 28 East Brookline Street to 3	*			02115	10	
Newton Street.	8			Public Alley No. 810, Rox., Public way, fr	om	
	22 1			Public Alley No. 809 to Public Alley No. 811	. 4	
02118					87 10	
Public Alley No. 714, B.P., Public way, fi East Springfield Street to Public Alley No.				02115		
East Springheid Street to Tublic Alley No	82			Public Alley No. 811, Rox., Public way, from I	111 4	
	21			Gainsborough Street to 74 Symphony Road.	87	
02118				02115	10	
Public Alley No. 715, B.P., Public way, fro				Public Alley No. 818, Rox., Public way, fr	om	
Massachusetts Avenue to Public Alley No	82			Public Alley No. 819 to 23 St. Stephen Street.	. 4	
	21				78 10	
02118				02115		
Public Alley No. 716, B.P., Public way	*			Public Alley No. 819, Rox., Public way, from Symphony Road to 78 Westland Avenue.	71 4	
Harrison Avenue between East Spri Street and Massachusetts Avenue to				Sympholis Road to 78 Westiand Avenue.	78	
Alley No. 715.	8			02115	10	
	22 1			Public Alley No. 820, Rox., Public way, fr	om	
02118				250 Huntington Avenue to 241 St. Boto	lph	
Public Alley No. 718, B.P., Public way, fi				Street.	4 87	
East Springfield Street to 1 Worcester Squ	22			02115	10	
02118	1			Public Alley No. 821, Rox., Public way, fr		
Public Alley No. 719, B.P., Public way, fro	om 811			Public Alley No. 821, Rox., Fublic Way, II Public Alley No. 820 to Public Alley No. 822		
Harrison Avenue to Public Alley No. 718.	8				87 10	
	22 1			02115		
02118				Public Alley No. 822, Rox., Public way, fr		
Public Alley No. 801, Rox., Public way, f				Public Alley No. 821 to 241 St. Botolph Stree	t. 48	
Gainsborough Street to opposite 23 St. S Street.	4			10	7	
	87 10			10 02115		
02115	10			Public Alley No. 823, Rox., Public way, fr	om	
Public Alley No. 802, Rox., Public way				238 St. Botolph Street to approximately 222 f southeasterly.		
opposite 112 Camden Street to opposite o	pposite			Southeasterry.	7	

Street	WdPrec	Dist PWD Zip	Street	Wd	Prec Dist PWD	Zip
	87				12	
02115	10			02210	5	
Public Alley No. 901, Rox., Public way, Hemenway Street to 65 Hemenway Stree	t. 4 78			Purchase Street, B.P., Public way, from 1 Federal Street at Summer Street to opposite 2 High Street at the John F. Fitzgerald Expressw	200 Yay	
02115	10				3 61	
Public Alley No. 903, Rox., Public way, Edgerly Road to Haviland Street by				02110	1	
Edgerly Road and Massachusetts Avenue	. 4 68 10			Puritan Avenue, Dor., Public way, from oppos 30 Richfield Street to approximately 255 for southwest of Wilrose Street.	eet	
02115				1 - 17	15 1	
Public Alley No. 905, B.P., Public way, fr Marlborough Street to 51 Massac Avenue.				021	3 3	
Note; there is a branch to Public Alley N from its bend to approximately 13					15 2	
southwesterly.	5 98				4 3	
02115	10			021		
Public Alley No. 908, B.P., Public way, fr	om 459			19 - 29, 20 - 30	14 1	
Marlborough Street to 29 Massac Avenue.					4 3	
	98			021	21	
02115	1			Putnam Avenue, B.P., Private way, from 1 Charles Street to 78 West Cedar Street.	35 5	
Public Alley No. 909, Rox., Public way, Hemenway Street to 141 Massachusetts A Note; there is a branch to Public Alley N from Haviland Terrace to Haviland Street	Avenue. Vo. 909,				58	
02115	68			*Putnam Place, Rox., Private way, from Malcolm X Boulevard at Roxbury Street to Putnam Street.	15 9	
Public Alley No. 1001, Rox., Public wa 68 Louis Prang Street to approximately 2	233 feet				57 10	
southwesterly.	4 10 10			Putnam Square, E.B., at the junction of Putna Street, Trenton Street and White Street.	am 1 81	
02115	6				9	
Public Alley No. 2001 , E.B., Public wa 132 Marginal Street to 137 Webster Stree				02128		
02128	11 9				14 2 11	
*Pulaski, Avenue, S.B., Private way, fr	om 356			0212	1	
Athens Street to 317 West Third Street.	6 42 5			Putnam Street, E.B., Public way, from betwee 312 and 322 Bremen Street to 187 Conc		
02127	-			Street. 1 - 75	1	
Pulaski Skyway, S.B., Dor. Note; see General Casimir Pulaski Skywa	ay.				8	
Pulaski Square, S.B. Note; see General Casimir Pulaski Squar	e.			021 2 - 114, 105 - 113	9 28 1	
Pump Station Road, S.B., from the M.P Road to 494 Summer Street.	A. Haul			_ 11.,190 110	9 1 9	
Note; this road, is under the care, cont custody of the M.P.A.	trol and 6			021		

	Street WdPrec	Dist PWD Zip	Street	Wd	Prec Dist PWD	Zip
83 - 95	1					
	7					
	1					
	9					
117 155	02128					
117 - 155	1					
	6					
	9					
	02128					
126 - 198	1					
120 170	10					
	1					
	9					
	02128					
161 - 199	1					
	5					
	1					
	9					
	02128					
	Rox., Public way, from 30					
Dudley Street to	opposite 149 Roxbury Street. 9					
	57 10					
02119	10					

Q-R

Street	WdPrec	Dist PWD Zip	Street	Wd	Prec Dist PWI) Zip
*Quail Street, W.R., Private way, from opp	posite				7	
140 St. Theresa Avenue to southwesterly.	20 56				10 02121	
	6			81 - 209, 86 - 170	13	
02132					1 7	
Quaker Lane, B.P., Public way, from					3	
Congress Street to opposite 45 Devoi Street and from 21 Congress Street to 29				174 - 264	02121 13	
Street.	3				4	
	61 1				7 3	
02109					02121	
Quarley Road, W.R., Public way, from	n 70			211 - 291	14 1	
Wyvern Street to approximately 303 northeasterly at the Stony Brook.	feet 19				4	
normeasterry at the Stony Brook.	12				3 02121	
6 02131	2			266 - 372, 303 - 401	15	
	10				1 3	
Queen Street, Dor., Public way, from ne Claymont Terrace to 155 King Street.	ar 18 16				3	
,	53			374 - 500	02125 15	
02122	7			374 - 300	4	
Queensberry Street, B.P., Public way, fro	m 41				3	
Park Drive to 211 Park Drive.					02125	
1 - 85, 2 - 88	5 2			403 - 497	15 3	
	8				3	
	10)2215				3	
92 - 114, 93 - 111	21			0. W. W. D.L. 6 100	02125	
	1 8			Quinn Way, W.R., Public way, from 199 Street to approximately 550 feet sout		
	10			and northeasterly.	20	
()2215			6	14 6	
*Quincefield Place, Dor., Private way, fr	om 5			02132		
Quincefield Street to southwesterly.	7 10			Quint Avenue, Bri., Public way, fr		
7	3			Brighton Avenue to 39 Glenville Avenue 1 - 61	e. 21	
02125				1 - 01	6	
Quincefield Street, Dor., Public way, fro					9 4	
Humphreys Street to opposite 15 Wendstreet.	dover 7				02134	
	10			2 - 78	21 5	
7 02125	3				9	
	105				4 02134	
*Quincy Court, B.P., Private way, from North Street to southeasterly.	1 185 3			63 - 75	21	
The second control of the second seco	11				7 9	
02113	1				4	
					02134	
*Quincy Place, Rox., Private way, from Quincy Street to southwesterly.	m 23 12			*Radcliffe Road, Bri., Private way,	from 61	
values of southwesterny.	67			Quint Avenue to northwesterly.	21	
02121	10			Odd	21 6	
	n 216				9	
Quincy Street, Rox., Dor., Public way, from Bowdoin Street to 434 Warren Street.	11 310				4 02134	
1 - 75, 2 - 76	12			Even	21	
	6				7	

Street	WdPrec	Dist PWD Zip	Street	Wd	Prec Dist PWD	Zip
	9 4 02134			Raldne Road, H.P., Public way, from opposite Stonehill Road to West Boundary Road.	24 18 19	
Radcliffe Road, Dor., H.P., Public way, Greenfield Road to 43 Tileston Street.	from 112			5 02136	8	
1 - 101, 2 - 72	18 6 5 8			Raleigh Street, B.P., Public way, from B Street between Charlesgate West and Deerfi Street to 632 Beacon Street.	eld 5 10	
76 - 100	02126 18 5			8 02215	1	
	5 8 02126			Ralston Road, Dor., H.P., Public way, from Greenfield Road to 67 Oakcrest Road oppos 126 Taunton Avenue.	18 55	
Radcliffe Street, Dor., Public way, Carmen Street to 95 Harvard Street.	14			02126	8	
02121	24			Ralwood Road, H.P., Public way, from oppor 24 Ralston Road to 27 Ranley Road.	site 18 55	
Radford Lane, Dor., from 29 Carruth the M.B.T.A. Railroad.	Street to			02126	8	
Public way, from 29 Carruth Street to op Bushnell Street. *Private way, from 69 Bushnell Stre M.B.T.A. Railroad.				Rambler Road, W.R., Public way, from 10 Centre Street to approximately 581 northwesterly.	051 feet 19 26	
	8 3			02130	6	
	7 02124			Ramsdell Avenue, H.P., W.R., Public way, fr opposite 687 Hyde Park Avenue to opposite		
*Radford Place, H.P., Private way, f River Street to approximately southeasterly.				Navarre Street.	18 85 8	
5	18 8			02131 Ramsey Street, Dor., Public way, from 1	780	
02136 Radnor Road, Bri., Public way, from 2	284 Foster			Dudley Street to opposite 7 Hamlet Street.	7 10	
Street to opposite 64 Kirkwood Street.	22 99			7 02125	3	
02135	4			*Rand Place, Rox., Private way, from 38 Rand Street to northeasterly.	13	
*Railroad Avenue, H.P., Private way, Pierce Street and 1 Riverside Square Arlington Street and Metropolitan A	opposite			02125	17	
southeasterly. 5 02136	18 15 8			Rand Street, Rox., Public way, from betwee and 18 Brookford Street to 21 Julian Street.	n 9 13 17 3	
Railroad Street, W.R., Public way, from 28 Corey Street to approximately northeasterly.				02125 *Randlett Place, Rox., Private way, from		
6 02132	18 6			Brookford Street to southeasterly.	13 47 3	
Rainier Road, Dor., H.P., Public way. Greenfield Road to opposite 27 Ralwoo				02125 Randolph Street, B.P., Public way, from 4	439	
5	18 58			Albany Street to 518 Harrison Avenue.	3 72 1	
02126				02118	1	

Rainsford Island, Boston Harbor.

Street	WdPrec	Dist PWD Zip	Street	Wd	Prec Dist PWD	Zip
Ranelegh Road, Bri., Public way, fr					47	
Hobart Street to 29 Riverview Road.	22 19			02120	10	
02135	4			*Readfield Place, Dor., Private way, from	47	
Range Road, Dor., Public way, from o	pposite			West Cottage Street to northeasterly.	8 57	
2020 Dorchester Avenue to 40 Mercier Av	venue.				3	
4	37			02125		
02124				Reading Street, Rox., Public way, from Hampden Street to 39 Island Street.	100 8	
Rangeley Street, Dor., Public way, fro	m 409			Transpacti Succe to 37 Island Succe.	37	
Gallivan Boulevard to 10 Milton Street.	16			02119	10	
3	11 7			Readville Street, H.P., Public way, from 1'	724	
02124				River Street at Neponset Valley Parkway to West Milton Street.		
Ranley Road, Dor., H.P., Public way, fi Greenfield Road to 11 Ralwood Road.	om 78 18			1 - 59, 2 - 51	18	
	55				19 5	
02126	8			0.0	8	
Ransom Road, Bri., Public way, fro	om 18			58 - 170, 69 - 173	136 18	
Claymoss Road to 15 Colborne Road.	21				20	
9	11 4				5 8	
02135	4			02	136	
Raven Street, Dor., Public way, from 39 C	rescent			Realton Road, W.R., Public way, from 366 W		
Avenue to approximately 449 feet southw	esterly.			Street to Willowdean Avenue at 8 Parkla Road.	wn 20	
7	13 33			Road.	19	
02125				6 02132	6	
Ravenna Road, W.R., Public way, fr				Rector Road, Dor., from 633 River Street to	the	
Cerdan Avenue to 224 Weld Street.	20 66 6			M.B.T.A. Railroad. Public way, from 633 River Street to Hollingsworth Street.	119	
02131	Ü			*Private way, from 119 Hollingsworth Stree	t to	
Rawson Street, S.B., Public way, from 96				the M.B.T.A. Railroad.	1100	
Street to approximately 300 feet southeas	terly. 78			Note ; the private portion of Rector Road, r parallel, with Greenfield Road Footway to		
	25			M.B.T.A. Railroad. Odd	10	
02125				Odd	18 4	
Rawston Road, W.R., Public way, from o	nnosite				4 8	
31 Ethel Street to 165 Metropolitan Avenu				02	126	
5	10 6			Even	18 5	
02131	O				5	
Raymond Street, Bri., Public way, fro	m 269			02	8 126	
Everett Street to 144 Franklin Street.	22 29			Reddy Avenue, H.P., Public way, from 917 Ri		
	4			Street to approximately 192 feet northwest	of	
02134				Frazer Street at the Wesley G. Ross Playgroun 1 - 89, 2 - 90	nd. 18	
Raynes Road, H.P., Public way, from 8 P				1 - 07, 2 - 70	15	
Street to approximately 220 feet southeas	teriy. 18				5 8	
16	58				136	
02136				97 - 149, 98 - 150	18 8	
Raynor Circle, Rox., Public way, fr	om 81				5	
Ruggles Street to 159 Ruggles Street.	9					

10 02119

Street	WdPr
	8 02136
Redfield Street, Dor., Public way, from T. Morrissey Boulevard at 410 Neponse at Neponset Circle to opposite 118 Walt at Water Street.	et Avenue
3 02122	7
*Redford Street, Bri., Private way, Brainerd Road to 1322 Commonwealth Odd	Avenue. 21 8 9
Even	4 02134 21 5 9
	02134
Redgate Road, W.R., Public way, Emmonsdale Road to near 132 St. Avenue.	
6 02132	6
Redlands Road, W.R., Public way, Alameda Road to 1765 Centre Street. 1 - 111, 2 - 108	from 3 20 18 6 6
114 - 142, 115 - 141	02132 20 20 6 6
Red Pine Road, H.P., Public way, Milton Avenue to approximately southwesterly.	• • • • •
5 02136	8
Redwood Street, Dor., Public way, at Centre Street to 12 Whitten Street.	16 43
02122	7
Reed Street, B.P., Rox., Public way, fror Cass Boulevard between Harrison Av Washington Street to 70 Northampton Street Street to 70 Northampton Street S	enue and

Note; the portion of Reed Street, at Melnea Cass

37

10

Boulevard, is not accessible.

Boundary Line. 21 16 9 4 02167 Reverend Anthony Ciao Footway, E.B., Public

way, from between and opposite 86 and 102 Bremen Street to Gove Street at the rear of 120 Orleans Street. 31

Revere Street, W.R., Public way, from 8 Alveston Street to Roanoke Avenue opposite 36

96 - 142, 97 - 141

Prec Dist PWD Zip

33

22 49

4

13

33 3

6/

5

5

2

5

6

2

16

10

4 8

5 5

8

02114

02114

7

Street	WdPrec	Dist PWD Zip	Street	Wd	Prec Dist PWD	Zip
Elm Street. 02130	19 66 2				5 28	
	1527				10	
Rexford Street, Dor., Public way, from Blue Hill Avenue to 876 Cummins Highw Odd	18 21 5 7					
Even	02126 18			02210		
	4 4 7 02126				ern 22 59	
Rexhame Street, W.R., Public way, fro				02135	4	
Belgrade Avenue to 41 Colberg Avenue. 02131	20 85 6			Richfield Park, Dor., Public way, from Richfield Street to approximately 185 for southwesterly.		
Reynold Road, H.P., Public way, fro	om 60				24	
Chesterfield Street to 35 Como Road.	18			02125	3	
5 02136	20 8			Richfield Street, Dor., Public way, from 3 Columbia Road at Columbia Terrace to		
Reynolds Court, B.P. Note; see Monsignor Reynolds Court.				Olney Street. 1 - 29, 2 - 32	15 1	
Reynolds Way, B.P. Note; see Monsignor Reynolds Way.					3 3	
Rhoades Street, Dor., Public way, from Blue Hill Avenue to between 668 an Morton Street.				021 31 - 81, 44 - 83	15 2 4 3	
02124				*Rich-Hood Avenue, H.P., Private way, fro		
*Rhoda Street, W.R., Private way, from Centre Street at the West Roxbury Park 11 Colbert Street.	way to			124 Summit Street to southeasterly.	18 16 8	
02132	O			Richmere Road, Dor., Public way, from 7		
Rice Street, Dor., Public way, from no Taylor Street to 59 Walnut Street.	16 10				18 21 8	
3 02122	7			Richmond Place, B.P., Private way, from		
Rich Street, Dor., Public way, from oppos Delhi Street to 169 West Selden Street.	18 24				3 31 1	
02126	7			Richmond Street, B.P., Public way, from 1	01	
*Richard Terrace, Dor., Private way, fr Wentworth Street to approximately 16 northwesterly.				Atlantic Avenue to 275 Hanover Street. 1 - 125, 2 - 118	3 1 1 1 09	
02124				130 - 154, 135 - 155	3 3 1	

Street	WdPrec	Dist PWD Zip	Street	Wd	Prec	Dist PWD	Zip
	1 02109			Street.	20 36		
Richmond Street, Dor., Public way, from Adams Street to 1100 Washington Street.	1049 17			02132	6		
3 02124	13 7			*Ridgecrest Terrace, W.R., Private way, a near 33 Ridgecrest Drive to approximately feet southeasterly.	450 20		
Richmond Street Entrance , Dor., from or 2171 Dorchester Avenue to 90 Richmond					36 6		
Note; this is a pathway, passing the Dorchester Park.				02132			
3 02124	13 7			Ridgemont Street, Bri., Public way, from Gordon Street to approximately 136 southwest of 9 Eleanor Street.	feet		
Richview Street, Dor., Public way, fro	m 75			1 - 47	21 6		
Hillsdale Street to 87 Hillsdale Street.	16				9 4		
3	11 7			02	2134		
02124				2 - 64, 63	21 9		
Richwood Street, W.R., Public way, from Centre Street to 66 Montview Street.	20				9 4		
6	12 6			02	2134		
02132				Ridgeview Avenue, Dor., Public way, from River Street to approximately 83 feet north			
Ricker Terrace, Bri., Public way, fro Cufflin Street to the Boston and N Boundary Line.				of 18 Donwood Terrace.	18 44		
Boundary Ellic.	49			02126	7		
02135	4			Ridgeway Lane, B.P., Public way, from	138		
Rickerhill Road, W.R., Public way, from Manthorne Road to approximately 68				Cambridge Street to Derne Street betw Hancock Street and Temple Street.			
northeast of Brucewood Street.					1		
1 - 9, 2 - 36	20 20			02114			
	6 6			Ridgewood Street, Dor., Public way, from Draper Street to 90 Topliff Street.			
15 - 37	02132 20			Odd	15 5		
13 37	19				4		
	6 6			02	3 2122		
	02132			Even	15 7		
Ridge Road, Bri., Private way, from 116					3		
Street to 139 Murdock Street.	22 69			0.	3 2122		
02125	4			Ridlon Road, Dor., H.P., Public way, from			
02135				Blake Street to 645 Cummins Highway.			
Ridge Street, W.R., Public way, from 172 I Avenue to 171 Sycamore Street.	3rown			1 - 65, 2 - 70	18 6		
1 - 37, 2 - 50	19 10				5		
	5			02	8 2126		
	2 02131			71 - 79	18		
47 - 51	19				21 5		
	13 5			0/	8		
	2				2126		
	02131			*Riley Road, H.P., Private way, from Neponset Valley Parkway to 45 Sierra Road.			
*Ridgecrest Drive, W.R., Private way, opposite 10 Mann Street to 5114 Wash				reponset vancy rankway to 43 Siena Road.	20		

Street	wullet Disti wi	Zip Street	wu	1160
	14 7		02125	3
02126	,			ry from 16
Riverdale Road, Dor., Private way, southeast of 23 Desmond Road, running pa with the Neponset River Reservation southwest of 15 Duxbury Road, running pa	rallel n to rallel		Roanoke Avenue, W.R., Public way Alveston Street to opposite 36 Elm opposite 3 Revere Street.	
with the Neponset River Reservation.	18 14		02130	
02126	7		*Roanoke Road, H.P., Private way, fi Wood Avenue to northwest of 121 P	
Riverdale Street, Bri., Public way, from Raymond Street to 203 Western Avenue.	m 52 22 29 4		Street. 50 - 116, 111 - 115	18 8 5 8
02134			50.105	02126
Rivermoor Street, W.R., from Gardner Street 59 Charles Park Road to approximately feet southwesterly. Public way, from Gardner Street at 59 Charles Road to approximately 734 southwesterly.	1,493 narles		59 - 107	18 6 5 8 02126
*Private way, from the end of the public w approximately 759 feet southwesterly.	20 56		Robbart Lane, H.P., Private way, fro 69 Prospect Street to southeasterly.	18 16 8
02132	6		02136	
Riverside Square, H.P., from 760 Metropo Avenue to 976 River Street. Public way, from 760 Metropolitan Avenu approximately 525 feet northeasterly and an interval, from a point approximately 150 southeast 976 River Street to 976 River Street	ue to after 0 feet		Robert Street, W.R., Public way, fro 22 Belgrade Avenue to 902 South Str 1 - 9, 2 - 8	
*Private way, from a point approximately feet northeast of 760 Metropolitan Avenue point approximately 150 feet southeast of River Street.	e to a		14 - 104, 15 - 97	20 4 5 6 02131
5 02136	8		Robert S. Peabody Circle, W.R., fro	
Riverview Road, Bri., Public way, from Brooks Street to 234 Parsons Street.	m 14 22 11 4		Park Road to Glen Lane near and op Blue Hill Avenue. Note; this circle, is within Franklir under the care, control and custo Boston Parks and Recreation Departn	n Park, it is ody of the
Riverway, Rox., from near 259 Broom			02130	-
Avenue at Pilgrim Road opposite Fenwa opposite 914 Huntington Avenue. Note; this is a park road, under the care, co and custody of the D.C.R.			*Roberts Place, H.P., Private way, from Milton Street to southwesterly.	om 39 West 18 20
100 - 314	4 10		5 02136	8
352 - 396	10 8 10 02215 10 4		Robeson Street, W.R., Public way Forest Hills Street to 32 Sigourney St	
	8		02130	
Roach Street, Dor., Public way, from Dorchester Avenue to 142 Pleasant Street.	10)2215 1175 15		Robey Street, Dor., Public way, Marshfield Street to approximately southwest of opposite 52 East Cottage 1 - 71, 2 - 72	y 263 feet e Street.
	43			6

WdPrec Dist PWD Zip Street

 $\mathbf{W}\mathbf{d}$

Prec Dist PWD Zip

Street

Street	WdPrec	Dist PWD Zip	Street	Wd	Prec Dist PWD Zip
	7			02127	8
	3 02119			02126	
77 - 105, 78 - 104	8			*Rock Terrace, Dor., Private way, fro	om 63
	5 7			Olney Street to Rockmount Street. Odd	15
	3				2
	02119				4 3
Robin Street, W.R., Public way, from Grange Street to approximately					02121
northeast of 392 Park Street.	20			Even	14 1
6	10 6				4
02132	Ü				3 02121
Robin Hood Street, Dor., Public way,	from 14				
Hartford Street to opposite 40 Magnolia	Street.			Rockdale Street, Dor., Public way, from Cummins Highway to 11 Rector Road.	18
Odd	13 2				44
	7			02126	8
	3 02125			Rockford Street, Dor., Public way, fro	om 15
Even	13			Clifton Street to 504 Dudley Street.	
	4 7			Odd	8 6
	3				7
	02125				3 02119
Robinson Street, Dor., Public way, f	rom 161 15			Even	8
Adams Street to 31 Draper Street.	93				5 7
02122	3				3
	f 526				02119
Robinwood Avenue, W.R., Public way, Centre Street to opposite 40 Rockview				*Rock Hill Road, W.R., Private way, fr	om 12
1 - 107, 40, 40A, 42, 48	19			Paul Gore Street to 38 Paul Gore Street.	19 16
	5 6				2
	2			02130	
2 - 108, Except for above ar	02130 nd below			*Rockingham Avenue, W.R., Private way	, from
addresses.	19			5095 Washington Street to approximate	
	4 6			feet northwesterly.	36
	2			02122	6
66, 72	02130 19			02132	
	5			Rockingham Road, Dor., Public way, fro Cummins Highway to 125 Greenfield Roa	
	6 2				21
	02130			5 02126	8
Robken Road, W.R., Public way,				Rockland Avenue, Rox., Public way, fro	om 43
Hazelmere Road to opposite 44 Selwyn	Street.			Dale Street to 20 Rockland Street.	12
1	56				37 10
02131				02119	
*Rock Avenue, Dor., Private way, f	rom 229			Rockland Street, Rox., Public way, from 9	5 Dale
Norfolk Street to northwesterly.	17			Street to Kensington Park near 3 Sh	
	74 7			Street. 1 - 27, 2 - 8	12
02124	,			2,,2	1
*Rock Road, Dor., H.P., Private way,	from 158				7 10
Greenfield Road to southwesterly.	18				02119
	65			I	

Street	WdPrec	Dist PWD Zip	Street	Wd	Prec Dist PWD	Zip
10 - 124, 29 - 91	12 3 7 10 02119			188 Warren Street to approximately 350 southeasterly to approximately 38 northeasterly. Public way, from 162 Warren Street approximately 225 feet northeasterly and 188 Warren Street to approximately 350 streets.	feet et to from	
Rockland Street, W.R., Public way, fro Washington Street to the Boston and I	Dedham			southeasterly. *Private way, from a point approximatel		
Boundary Line. 6 02132	20 15 6			feet northeast of 162 Warren Stree approximately 38 feet northeasterly.	et to 12 17	
Rockledge Street, Rox., Public way, f	from 64			02119	10	
Lambert Avenue to 9 Thornton Street.	9 57 10			*Rockway Street, Dor., Private way, fro Regis Road to 19 Rexford Street.	om 61 18	
02119					21	
Rockmere Street, Dor., Public way, f Caspian Way to 15 Grampian Way.	13			5 02126	7	
3 02125	10 3			Rockwell Street, Dor., Public way, fro Milton Avenue to 801 Washington Street.		
				Odd	17 8	
*Rockmount Street, Dor., Private way, Puritan Avenue to 10 Rock Terrace.	from 12 15				4 7	
Turnum riversac to 10 rock remace.	24				02124	
02121	3			Even	17 10	
Rockne Avenue, Dor., Public way, fro					4 7	
Gallivan Boulevard to 61 Hill Top Street	. 16 12				02124	
3 02124	7			Rockwood Street, W.R., Public way, from Pond Street to the Boston and Broo		
Rockvale Circle, W.R., Public way, fro Washington Street to approximately 5 southeasterly.				Boundary Line.	19 26 2	
	76 6			02130		
02130	O			Rockwood Terrace, W.R., Public way, from Rockwood Street to approximately 480 easterly and southerly.		
*Rockview Place, W.R., Private way, Rockview Street to southeasterly.	from 10 19 46			02130	26 2	
	2				4.6	
02130 Rockview Street, W.R., Public way, f Green Street to 57 Spring Park Avenue.	from 44			Rocky Nook Terrace, W.R., Public way, from Glen Road to approximately 260 northeasterly.		
1 - 25, 2 - 70	19 4			02130	2	
	6 2 02130			Rodman Street, W.R., Public way, fro Patten Street to 170 Wachusett Street.	m 65 19	
49 - 91	19				76	
	5			02130	2	
78 - 118, 93 - 115	2 02130 19 6			*Rodney Street, Bri., Private way, from Cambridge Street to northeasterly.	n 667 21 69	
	6			02125	4	
	2 02130			02135	. 274	
Rockville Park, Rox., from 162 Warren approximately 225 feet northeasterly at	Street to			Rogers Street, S.B., Public way, from Dorchester Street to 32 General Willia Devine Way.		

Street	WdPrec	Dist PWD Zip	Street	Wd	Prec Dist PWD	Zip
	62 5			*Private way, from the end of the public way the M.B.T.A. Railroad.	/ to 14	
02127				the W.B.T.A. Ramoad.	44	
Rogers-Crowley Way, S.B. Note; see Crowley-Rogers Way.				02121	3	
Rogers Park Avenue, Bri., Public wa opposite 120 Foster Street to 217 Lake St 1 - 17	22 8			Ronan Street, Dor., Public way, from Bellevue Street to approximately 378 southeasterly.		
	9 4			02125	3	
2 - 66	02135 22 10 9			Rosa Street, H.P., Public way, from 943 Ri Street to approximately 580 feet northweste at the Wesley G. Ross Playground. 1 - 91, 2 - 110		
	02135				15	
21 - 65	22 9 9				5 8 136	
	4 02135			99 - 151, 118 - 166	18 8 5	
Roland Street, Chsn., Public way, fr M.B.T.A. Railroad to the Boston and Sor	nerville			02	8 136	
Boundary Line.	2 71 1			Rosaria Street, Dor., Public way, from Chickatawbut Street to 89 Oakton Avenue.	59 16 93	
02129				02122	7	
Rollins Place, B.P., Private way, from 25 Street to northwesterly.	5 48			02122 Rosebery Road, Dor., H.P., Public way, from Greenfield Road to 98 Taunton Avenue.	86	
02114	1			Odd	18 6	
*Rollins Street, B.P., Private way, from be 519 and 535 Harrison Avenue to Washington Street.				Even 02	5 8 126 18 5 5	
.				02	126	
*Romar Terrace, Rox., Private way, free Cedar Street to southwesterly.	om 140 11 17 10			Roseclair Street, Dor., Public way, from 2 Boston Street to 857 Dorchester Avenue at Mt. Vernon Street.	256	
02119					92	
*Romsey Circle, Dor., Private way, f	rom 29			02125	3	
Romsey Street to southwesterly.	13 83 3			Rosecliff Street, W.R., Public way, from oppo 130 Kittredge Street to 4374 Washington Street	et.	
02125				10	18 56	
Romsey Street, Dor., Public way, from Dorchester Avenue to opposite 115	Sydney			02131		
Street.	13 83 3			Rosecliff Terrace, W.R., Public way, from Rosecliff Street to approximately 235 southwesterly.		
02125				commonery.	10	
Ronald Street, Dor., from 9 Brinsley Street M.B.T.A. Railroad.				5 02131	6	
Public way, from 9 Brinsley Str approximately 88 feet southeast of 23 Street.				Rosedale Street, Dor., Public way, from Washington Street to 73 Whitfield Street.	533 17 34	

~~~~	
02124	7
Rose Garden Circle, Bri., Public way, from Foster Street to approximately 233 southeasterly.	
02135	4
<b>Roseglen Road,</b> H.P., Public way, from Birchcroft Road to approximately 210 northeasterly.	
02126	0
<b>Roseland Street,</b> Dor., Public way, from Dorchester Avenue to opposite 43 Sam Street.	
02124	
Rosemary Street, W.R., Public way, from South Street to approximately 510 southeasterly at the M.B.T.A. Railroad.	158 feet 11 10 2
02130	
*Rosemere Court, W.R., Private way, a between 12 and 24 Florence Street approximately 125 feet northeasterly.	
02131	
Rosemont Street, Dor., Public way, from Adams Street to opposite 74 Train Street. Odd	496 16 7 3
02 Even	7 2122 16
	5 3 7
	2122
<b>Rosemont Street,</b> H.P., Public way, from Taunton Avenue to 19 Tileston Street.	107 18 55 8
02126	~
<b>Roseway</b> , W.R., Public way, from 470 Co Street to approximately 506 feet southeaster	
3	62
02130	
<b>Rosewood Street,</b> Dor., Public way, from Cummins Highway to 27 Rector Road.	837 18 44 8
02126	

20 9 5 6 02131 *Roslyn Place, W.R., Private way, from 151 16 *Ross Place, S.B., Private way, from 130 O 6 92 *Ross Road, Dor., Private way, from 546 93 Rosselerin Road, Dor., Public way, from 40 Daly 16 73 Rosseter Street, Dor., Public way, from 96 Bowdoin Avenue to 39 Eldon Street. 14 44 3 02121 Rossmore Road, W.R., Public way, from 281 Forest Hills Street to 3520 Washington Street. 11 86 2 02130 Roswell Street, Rox., Public way, from 63 Langdon Street between George Street and Norfolk Avenue opposite Cedric Street to opposite 89 Shirley Street. 8 67 3 02119

	•	
*Rougemont Place, Rox., Private way, from opposite 1926 Columbus Avenue near 22 West Walnut Park to southwesterly.		Roxbury Court, Rox., Public way, from 55 Malcolm X Boulevard and Roxbury Street to approximately 238 feet northeasterly. 9 57
47 10		10
02119		02120
Round Hill Street, Rox., Public way, from 60 Day Street to 81 Walden Street. 10 66 10		Roxbury Street, Rox., Public way, from Anita Terrace to Malcolm X Boulevard and after an interval, from near 55 Malcolm X Boulevard to 2343 Washington Street.  1 - 321, 2 - 286 9
02130		5
*Rowe Court, W.R., Private way, from 134 Rowe Street to 148 Rowe Street. 19 10 5 02131		292 - 316 292 - 316 7 02119 11 1
		7
<b>Rowe Street,</b> W.R., Public way, from 161 Brown Avenue to opposite 71 Seymour Street. 19		10 02119
10		Roxton Street, Dor., Public way, from 150
5 02131		Glenway Street to 99 Greenwood Street. 14
Rowell Street, Dor., Public way, from 65		3
Cushing Avenue to 90 Hancock Street.		02121
Odd 13		Royal Street, Bri., Public way, from opposite 53
6 3		Coolidge Road to near 500 Lincoln Street.
3		Odd 22 1
02125 Even 13		9
5		4
7		02134 Even 22
3 02125		2
02123		9
*Rowen Court, W.R., Private way, from 13		4 02134
Union Avenue to northwesterly. 11 76 2		Royce Road, Bri., Public way, from 29 Brainerd Road to 1246 Commonwealth Avenue.
02130		59
<b>Rowena Street,</b> Dor., Public way, from opposite 35 Bushnell Street to 21 Carruth Street. 16		02134
83 Businien street to 21 Carrum street.		Roys Street, Rox., Public way, from 18 Chestnut
7 02124		Avenue to 39 Lamartine Street. 10
		2
*Rowe's Wharf, B.P., Private way, from Atlantic Avenue between East India Row and		02130
Seaport Boulevard opposite High Street. 3 61 1		<b>Roy Smith Bridge,</b> Dor., that portion of the Southeast Expressway, over the Neponset River, connecting with the Sargent William G. Walsh
02110		Memorial Expressway.  Note; this bridge, is under the care, control and
Rowley Street, Dor., Public way, from 94		custody of the MassDOT.
Houghton Street to Worrell Street near Pope's Hill Street.		Rozella Street, Dor., Public way, from 440
53		Adams Street to opposite 15 Elmdale Street. 16
7		53
02122		02122
<b>Roxana Street,</b> H.P., Public way, from 1467 River Street to opposite 27 Sunnyside Street. 18		Ruffing Street, H.P., Public way, from 25
19		Lodgehill Road to 161 Sherrin Street. 18
5 02136		5 22 8
02130		02136

Wd

Produce Produce Problem over form (22)	
<b>Rugby Road,</b> Dor., Public way, from 677 Cummins Highway to 149 Greenfield Road.	*Private way, from 89 Chesbrough Road to 106
1 - 23, 2 - 46 18	Sanborn Avenue.
21	1 - 19 20 5
5	6
8	6
02126	02132
25 - 41 18 6	2 - 20 20
5	17
8	6
02126	6 02132
Rugdale Road, Dor., Public way, from 14 Valley	23 - 37, 24 - 32
Road to 1020 Washington Street.	13
Odd 17	6
13	6
3	02132
7	Rundel Park Dor from 797 Ashmont Street to
02124 Even 17	near 40 Elmer Road.
4	Public way, from 297 Ashmont Street to
3	approximately 253 feet southeasterly.
7	
02124	
Rugg Road, Bri., Public way, from 84 Braintree	83
Street to 441 Cambridge Street. 22	· ·
29	02124
4	*Running Brook Road, W.R., Private way, from
02134	69 Woodley Avenue to opposite 136 Woodley
Ruggles Court, Rox., Public way, from opposite	Avenue. 20
13 Ruggles Street to approximately 259 feet	36
southwesterly. 9	02132
57	02132
02110	Rusfield Street, Rox., Public way, from near 32
02119	Allerton Street to 953 Massachusetts Avenue. 8
Ruggles Street, Rox., Public way, from opposite	
499 Huntington Avenue to 1175 Tremont Street	02119
opposite Whittier Street and after an interval,	
from opposite 1155 Tremont Street at Columbus Avenue to 2193 Washington Street.	Rushmore Street, Bri., from 97 Academy Hill
1 - 237, 148 - 238 9	Road to 28 Mt. Vernon Street.  Public way, from 97 Academy Hill Road to
4	approximately 420 feet northwesterly.
7	*Private way, from the end of the public way to
10	20 Mt Varnan Street
02119	0.0
2 - 40 9 5	4
7	02125
10	Ruskin Road, H.P., Private way, from 1 Farrar
02119	Avenue at 129 Wood Avenue to 99 Farrar
42 - 144 9	Avenue.
5 7	Note; the portion of Ruskin Road, from 99
10	rairai Avenue to approximately 123 feet
02120	normerly, is open to public travel.
245 - 379, 250 - 380 4	85 8
9	02136
7	
10	
02115	Street. 20
Rumford Road, W.R., from 367 Baker Street to	20
106 Sanborn Avenue.	6 6
Public way, from 367 Baker Street to 96	02132
Chesbrough Road.	

Street	Wuite
<b>Ruskindale Road,</b> H.P., Public way, opposite 40 Ralston Road to 122 Wood Av. 1 - 165, 2 - 164	
171 - 211, 172 - 210	8 02126 18 5 5
	02126 m 27 2 5
15B - 49	1 1 02129 2 6
18 - 120, 93 - 119	1 1 02129 2 6 1
51 - 91 1/2	1 02129 2 5 1
<b>Russett Road,</b> W.R., Public way, from 10 I Road to the Boston and Brookline Bou Line.	ındary
80 - 180, 83 - 185	20 7 6 6 02132 20 19 6
Rustic Road, W.R., Public way, from Bellevue Street to 52 Emmonsdale Road.	205 20 14 6
02132 <b>Rustlewood Road,</b> W.R., Public way, from Corey Street to approximately 390 southwesterly.	
6 02132 <b>Ruth Street,</b> E.B., Public way, from Bri	6 igham
Street to 210 Marginal Street and 195 W Street.	ebster 1 11 9

```
Rutherford Avenue, Chsn., Public way, from
 New Rutherford Avenue near City Square to 31
 Union Street and after an interval, from New
 Rutherford Avenue near West School Street to
 24 Cambridge Street at Sullivan Square.
      1 - 269, 2 - 330
                                             1
                                             1
                                        02129
     277 - 419
                                             2
                                             6
                                             1
                                             1
                                        02129
      350 - 628, 425 - 627
                                             2
                                             7
                                             1
                                        02129
*Ruthven Park, Rox., Private way, from 71
 Ruthven Street to southwesterly.
                                            12
                                           97
                                           10
 02121
Ruthven Street, Rox., Public way, from 55 Elm
 Hill Avenue to 346 Walnut Avenue.
     1 - 25, 2 - 106
                                            12
                                             8
                                            7
                                            10
                                        02121
     53 - 187, 122 - 198
                                            12
                                            9
                                            7
                                            10
                                        02121
Rutland Square, B.P., Public way, from 488
 Columbus Avenue to 705 Tremont Street.
                                           47
                                           1
 02118
Rutland Street, B.P., Public way, from 692
 Tremont Street to near 1601 Washington Street.
     Odd
                                             1
                                             2
                                        02118
     Even
                                             9
                                             2
                                             7
                                        02118
Rutledge Street, W.R., Public way, from 56
 Bellevue Street to 167 Park Street.
      1 - 29, 2 - 12
                                            20
                                            11
                                            9
                                             6
                                        02132
      16 - 30
                                            20
                                            14
```

Street	WdPrec	Dist PWD Zip	Street	Wd	Prec Dist PWD	Zip
Ruxton Road, Dor., Public way, from 6. Road to 21 Rugby Road. Odd	18			Ryan Road, Bri., Public way, from near Keenan Road to approximately 96 northeasterly and approximately 150 southwesterly.		
Even	21 5 8 02126 18 6 5 8 02126			Ryder Hill Road, Bri., Public way, from Brayton Road to approximately 176 southwesterly.		

S

Street	WdPrec	Dist PWD Zip	Street	Wd	Prec	Dist PWD Zip
Sachem Street, Rox., Public way, f Calumet Street to 80 Parker Hill Avenue	rom 61					21 1
1 - 19, 2 - 12	10			02113		1
	3 8 10 02120				P., Public way, from 42 Cha 6 Cross Street between Endiver Street.	
16 - 42, 35 - 41	10 5 8 10 02120			1 - 169, 2 -		3 3 1 1
46 - 80, 47 - 81	10 4 8 10 02120			78 - 134		2113 3 4 1 1 2113
Sackville Street, Chsn., Public way, fr Bunker Hill Street to 354 Medford Stree				136 - 160	V2	3 3 1 1
02129  Saco Street, Dor., Public way, from 12 N  Avenue to approximately 297 feet norther	Veponset			162 - 202,		2113 3 2 1
2	37				02	2113
02122				Salem Street, Ch Street to 271 Ma	nsn., Public way, from 102 F	High 2
<b>Safford Street,</b> H.P., Public way, from Metropolitan Avenue to 175 Wood Aven	ue. 18 85			02129	3	61
02136  Sagamore Street, Dor., Public way, 1	8 From 72				venue, Chsn., Public way, f to 8 Salem Street.	rom 2 61
Savin Hill Avenue to opposite 52 Sudan 1 - 31, 2 - 50				02129		1
25 40	3 3 02125				<b>Durt,</b> Chsn., Private way, fen Row to 8 Pearl Street.	2 61
35 - 49	13 10			02129		1
51 - 75, 54 - 74	3 3 02125 13			*Salerno Place, Seventh Street to	S.B., Private way, from 528 o northerly.	7 22
	8 3			02127		5
Salcombe Street, Dor., Public way, fr Cushing Avenue to 125 Stoughton Street					or., Public way, from 5 Po Southwick Street.	ppe's 16 73 7
Odd	13			02122		/
Even	6 3 3 02125 13			*Salisbury Parl Park Street to no	k, Dor., Private way, from orthwesterly.	111 16 13 7
LYCH	9			02122		1
	3 02125				W.R., Public way, from enue to opposite 43 Fair	lane 20
<b>Salem Court,</b> B.P., Private way, from 18 Street to southeasterly.	3 Salem					15

Street	WdPrec	Dist PWD Zip	Street	Wd Prec	Dist PWD Zip
6 02132	10			*Sandpiper Lane, W.R., Private way, 1 Kingbird Road to Osprey Way.	rom 14
<b>Salt Lane,</b> B.P., Public way, from Creek S at Scott Alley to 25 Union Street.	quare 3				94 7
-	61 1			02124	
02108	1			<b>Sanford Street,</b> Dor., Public way, from 49 C Street to 1221 Washington Street.	edar 17
<b>Salutation Street</b> , B.P., Public way, from Commercial Street to 439 Hanover Street.	3 11			3 02126	14 7
02109	1			*Sanford Street, H.P., Private way, from	
<b>Sammett Avenue,</b> W.R., Public way, Toppan Avenue to approximately 290 northerly and approximately 260 feet south	feet erly.			Vallaro Road to the Boston and Ded Boundary Line. Odd	18 19
7	18 52				5 8
02131					2136
Samoset Street, Dor., Public way, from Centre Street to 144 Welles Avenue.	16 33			Even 00	18 20 5 8 2136
02124	7			Sanger Street, S.B., Public way, from 474	
*Samuel Morse Way, Chsn., Private way, 25 Corey Street to 66 Decatur Street.	from 2			Eighth Street to 447 East Seventh Street.	7 32 5
•	21 1			02127	3
02129				San Juan Street, B.P., Public way, from Shawmut Avenue to 419 Shawmut Avenue.	385 9 12 1
Sanborn Avenue, W.R., Public way, opposite 18 Tarleton Road to 366 Ver	from			02118	
Street. 1 - 139, 64 - 140	20 13 6			Santuit Street, Dor., Public way, from Roseland Street to 156 Welles Avenue.	1 9 16 33 7
,	602132			02124	
2 - 60	20 5 6			Saranac Street, Dor., Public way, from Adams Street to 155 Minot Street.	740 16 93 7
,	6 )2132			02122	/
143 - 153, 144 - 154	20 17 6			Saratoga Place, E.B., Private way, from opportation of the saratoga Street to northwesterly.	osite 1 61
1	6)2132			02128	9
Sanderson Place, Bri., Public way, from Faneuil Street to approximately 345	m 30			Saratoga Street, E.B., Public way, from Cer Square at 219 Border Street to the Boston	
southwesterly.	22 12			Winthrop Boundary Line. 1 - 259, 2 - 258	1
9 02135	4			,- 200	6 1
Sandgrav Road, Chsn., Public way, from Rutherford Avenue opposite 46 Ruthe	erford			301 - 601, 302 - 586	9 2128 1
Avenue to approximately 365 feet southwes	21 11				10 1 9
02129				02	2128

Street	WdPrec	Dist PWD Zip	Street	Wd Prec	Dist PWD Zip
588 - 864, 603 - 863	1				5
	11 1				7 02126
	9			136 - 250, 139 - 249	18
865 - 979, 866 - 986	02128 1				21 5
	13 1				7 02126
	9			Saville Street, W.R., Public wa	
992 - 1276, 993 - 1275	02128 1			Street and 45 Woodard Road	
	12 1			Street. Odd	20
	9				11 6
	02128				6
*Sargent Crossway, W.R., Private v				Even	02132 20
329 Perkins Street to the Boston and Boundary Line.	Brookline 19			2,01	10
•	36 2				6 6
02146	2				02132
Sargent Square, Rox., at the junction				<b>Savin Street,</b> Rox., Public wa 270 Blue Hill Avenue to 390 W	
entrance to Franklin Park, Seaver S Walnut Avenue.	Street and 12			270 Blue IIII Avenue to 390 W	67
	87			02119	10
02130	2			Savin Hill Avenue, Dor., Pub	ic way, from 80
Sargent Street, Dor., Public way,	from 51			Pleasant Street to and then aro	
Hartford Street to 94 Howard Avenue.	13 47			432 Savin Hill Avenue. <b>Note;</b> the bridge, crossing ov	er the Southeast
	3			Expressway and the M.B.T.A. as the John T. Marr Bridge, thi	
02125				the care, control and custody of	the MassDOT.
<b>Sargent's Wharf</b> , B.P., Private w opposite 266 Commercial Street at the				1 - 37	15 4
Eastern Avenue.	3 11				3 3
	1				02125
02109				2 - 82	13 9
Sargent William G. Walsh I Expressway, Dor., the portion of the					3
Expressway, from its connection	with the				3 02125
General Casimir Pulaski Skyway to Smith Bridge.	tne Roy			39 - 81	15 6
<b>Note;</b> this expressway, is under the car and custody of the MassDOT.	re, control				3
Saunders Street, Bri., Public way,	from 587				3 02125
Cambridge Street to 78 North Beacon S	Street. 21			83 - 389, 84 - 432	13 10
	69 4				3
02134					3 02125
Savannah Avenue, Dor., from 118 Alm	ont Street			Savin Hill Court, Dor., Public	e way, from 371
to 700 Cummins Highway.				Savin Hill Avenue to approximately.	mately 258 feet 13
Public way, from 118 Almont Stre Monterey Avenue and after an interven					10
point approximately 124 feet nor between 57 and 75 Messinger Stre	theast of			3 02125	3
Cummins Highway.				Savin Hill Lane, Dor., Private	way, from 249
*Private way, from near 20 Monterey				Savin Hill Avenue to southeaste	erly. 13
a point approximately 124 feet not between 57 and 75 Messinger Street.	imeast of			3	10 3
1 - 137, 2 - 132	18 3			02125	
	3			I	

Street	WdPrec	Dist PWD Zip	Street	Wd Prec	Dist PWD Zip
*Savin Hill Terrace, Dor., Private way, 225 Savin Hill Avenue to southeasterly.	from 13 10			*Sayward Place, S.B., Private way, opposite 19 Woodward Street to northeaster	
3 02125	3			02127	5
<b>Savoy Street,</b> B.P., Public way, from Harrison Avenue to 1284 Washington Street	t. 3 72			<b>Sayward Street,</b> Dor., Public way, from opposite Bird Street to 468 Columbia Road.	15 13
02118	1			02125	3
Sawyer Avenue, Dor., Public way, from Cushing Avenue to 85 Pleasant Street.  1 - 113, 20 - 78	13 9			Schiller Road, W.R., Public way, from Rockland Street to the Boston and De Boundary Line.	dham 20 15
	3			6 02132	6
80 - 114	02125 13 6 3 3 02125			Schiller Street, Rox., Public way, from Heath Street to 91 Minden Street.  02130	188 10 66 10
*Sawyer Terrace, Bri., Private way, fro Ashford Street to approximately 258 northeasterly.				Schirmer Road, W.R., Public way, from Church Street to 121 Willow Street. 1 - 89, 2 - 88	20 19
1 - 15, 16 - 20	21 3 9				6 6 02132
2 - 12	4 02134 21 4			92 - 126	20 18 6
,	9 4 02134			93 - 125	6 02132 20 20
<b>Saxton Street,</b> Dor., Public way, from 67 Ro Street to 84 Savin Hill Avenue.	omsey			,	6 6
1 - 83, 58 - 76	13 10 3 3 02125			School Street, B.P., Public way, from 58 Tre Street to 283 Washington Street. Note; there is a branch to School Street, fro School Street to 315 Washington Street.	
2 - 56	13 9 3 3			02108	61 1
87 - 115, 90 - 120	02125 13 8 3			<b>School Street,</b> Bri., Private way, from 46 Waverly Street to southwesterly.	South 22 59 4
	3			02135	
Saybrook Street, Bri., Public way, from Dustin Street to 218 Market Street.	22			School Street, Chsn., Public way, from bet 220 and 230 Bunker Hill Street to 231 Street.  1 - 21	Main
02135	69 4			1 - 21	2 1 1
*Saybrook Terrace, Bri., Private way, fro Saybrook Street to northeasterly.	m 18 22 69			2 - 22	1 )2129 2 6
02135	4			(	1 1 )2129

Street	WdPrec	Dist PWD Zip	Street	Wd Prec	Dist PWD Zip
26 - 90, 27 - 91	2 5 1			Schuyler Street, Rox., Public way, from Blue Hill Avenue to 90 Elm Hill Avenue.	. 12 77
	1 02129			02121	10
<b>School Street,</b> Dor., Public way, from 70 Street at Thane Street to 427 Washington				*Science Drive, Bri., Private way, Academic Way to Stadium Road.	, from 22
1	43			02134	4
02124					- Count
School Street, Rox., W.R., Public w between 170 and 186 Amory Stree Walnut Avenue. 1 - 91, 2 - 90				Scollay Square, B.P., Public way, from Street and Tremont Street to Somerset Str Sudbury Street.	
1 - 91, 2 - 90	5			02114	1
	7 2				D-14
94 - 188, 95 - 179	02119 11			Scotia Street, Rox., Public way, from 40 Street to St. Cecilia Street.	4 68
	4 6			02115	1
	2				C
	02119			Scott Alley, B.P., Public way, from Creek at Salt Lane to 24 North Street.	Square 3
*School Street Place, W.R., Private v	vay, from				61 1
16 Cleaves Street to 37 School Street.	11 57			02108	1
	2			*Scott Place, S.B., Private way, from 7	OS Fact
02119				Fifth Street to northerly.	6
*School House Court, Chsn., Private of Charles Street Place to approximately	177 feet			02127	82 5
southeasterly.	2 71			Scottfield Road, Bri., Public way, from	n 1356
02129	1			Commonwealth Avenue to 208 Kelton St	reet. 21 89
*Schortmann's Terrace, W.R., Priv				02134	4
from opposite 27 Goethe Street to 65 Street.	Rockland 20			Scribner Road, H.P., Public way, fr	com 57
Succi.	15			Sunnyside Street to approximately 19	94 feet
6 02132	6			northwesterly.	18 19
				5	8
*Schrepel Place, S.B., Private way, East Third Street to northerly.	from 550 6			02136	
·	52 5			Seaborn Street, Dor., Public way, from 74 Street to 45 Kenwood Street.	17 64
02127				00104	7
Schroeder Plaza, Rox., near 1199 Trem between Prentiss Street and Ruggles St	reet.			*Seafood Way, S.B., Private way, fro	om Fid
<b>Note;</b> this is the location of the City of Police Headquarters.	9 47			Kennedy Avenue to northeasterly.	6 12
02120	10			02210	5
02120					Eanavil
*Schubert Street, W.R., Private way, f Washington Street to approximately	256 feet			Seager Court, Bri., Private way, from 16 Street to southwesterly.	22 12
northwesterly at the West Roxbury Parl	kway. 20 95			9	4
02121	6			02135	C
02131				Seaport Boulevard, B.P., S.B., Public wa 440 Atlantic Avenue to D Street at 212 N	

Avenue.

Street	WdPrec	Dist PWD Zip	Street	Wd Prec	Dist PWD Zip
<b>Note;</b> the portion of Seaport Boulevard, f Street to D Street at 212 Northern Aver					3 02121
under the care, control and custody of				Comment ED Police	
M.P.A.	3			<b>Seaver Street,</b> E.B., Public way, Sumner Street to 188 Webster Street.	1 1 1 1 1 1 1 1 1 1 1 1 1 1 1 1 1 1 1
	61 5			Summer Succession 100 Wester Succession	11
02210				02128	9
Seaport Lane, S.B., Private way, from Co					from 672
Street between D Street and World Trade	Center			<b>Seaverns Avenue,</b> W.R., Public way, Centre Street to between 1 and 30 Elm	
Avenue to 200 Seaport Boulevard.  Note; this lane, is under the care, contr	ol and				66
custody of the M.P.A.	6			02120	2
	12			02130	
02210	5			<b>Sea View Avenue,</b> E.B., Public v opposite 20 Drumlin Road to 99 Orien	
Searle Road, W.R., Public way, from				14	l 19
Grange Street to opposite 78 Maplewood S	20				
10	66			02128	
02132				*Sea View Terrace, Dor., Private way Savin Hill Avenue to northeasterly.	y, from 349
Seattle Street, Bri., Public way, from	n 163			curin manarate to normousterly.	10
Cambridge Street to approximately 39				3	3
northwest of 46 Hopedale Street.	22 19			02125	
	4			<b>Second Avenue,</b> Chsn., Private way, to Street between First Avenue and Thi	
02134				to Sixteenth Street between First A	
*Seaver Place, B.P., Private way, from	n 263			Third Avenue.	2
Tremont Street to opposite 80 Warrenton S					21 1
	51 21			02129	1
	21			Second New Way, H.P., Public way, f	rom 1 Nott
02116				Street opposite 87 Fairmount Avenue	and the second s
Seaver Square, Rox., at the junction of	_			Street.	18 13
Street and Ruggles Street.	9 47			5	8
	10			02136	
02120				Sedalia Road, Dor., Public way,	
Seaver Street, Dor., Rox., Public way, fr	om 37			Beaumont Street to opposite 90 Elmer	
Erie Street to 366 Walnut Avenue. 2 - 44	12				83 7
2 - 44	8			02124	
	7			Sedgwick Street, W.R., Public way, fro	m 25 John
	10/2 02121			A. Andrew Street to 34 South Street.	
52 - 88	12			1 - 119, 100 - 120	19 6
	9				6
	7 10/2				2
	02121			2 - 88	02130 19
94 - 304 and Franklin Park.	12			2 - 00	9
	7 7				6
	10/2				2 02130
	02121				
315 - 365, 324 - 364	14 3			*Seeanar Road, W.R., Private way,	
	3 4			Florence Street to approximately northeasterly.	654 feet 19
	3			normeasterry.	13
	02121			5	2
380 - 432, 381 - 431	14 6			02131	
	4			<b>Sefton Street,</b> Dor., H.P., Public way, Greenfield Road to 33 Mariposa Stree	

	Street	WdPrec	Dist PWD Zip	Street	Wd Pro	ec I	Dist PWD Zip
		65 8			Avenue.	1 6	
02126		0				8	
Segel Street W	/.R., Public way, from	267			02126		
	e to approximately 230	feet 19 4				4	s 6 3
		6 2			02124	7	
Even	C	02130 19 6 6			Senator Bolling Cir	cle, W.R., Public way, from o 401 Harvard Street. 1	4
		2			00101	7	
	(	2130			02124		
	or., Public way, from 105 M en 920 and 952 Morton Str					, Public way, from 48 Diet tely 450 feet southeaster! 1	y 8
10		47			5 02136	8	
	Bri., Public way, from o 143 Kilsyth Road.	n 69				B.P., Private way, from 7 theasterly.	9
1 - 25, 2 - 24		21				4	
		14 9			02114	1	
44 - 58, 45 -		4 02146 21 13			A. Glynn Way at tl	Public way, from Theodorne rear of 133 Southampto ely 146 feet northwesterly.	n
		9				8 7	
	(	2146			02118		
Gladstone Street	E.B., Private way, from to 98 Orient Avenue.	n 93 1 13 9			Neptune Road.		d 1
02128					1	1 9	
Selwyn Street, W. Street to Morriso	R., from opposite 50 Faron Street at the rear of 16	quhar Weld			02128		
Street. Public way, from c Robken Road.	opposite 50 Farquhar Stree	t to 2					t 2
	m 1 Robken Road to Mor	rison				2	
1 - 131, 66 -	of 16 Weld Street.	20			02129		
1 131,00		1 5 6			Sewall Street, Rox., Avenue to 1466 Tren	2	0 8
2 - 64	(	)2131 20			02120	1	U
	(	4 5 6 02131			*Sexton Court, Do Boston Street to nor	9	7 2
	Chsn., Public way, from				02125	3	
	opposite 16 Lawrence Stree	et. 2 11 1			Seymour Road, V	V.R., Private way, from	0
02129					6	1 6	
	Dor., H.P., Public way, lighway to opposite 99				02132	0	

Street	WdPrec	Dist PWD Zip	Street	Wd	Prec	Dist PWD Zip
<b>Seymour Street,</b> W.R., Public way, from Brown Avenue to near 1017 Canterbury Str					ne, B.P., Rox., Public way, f eet at Malcolm X Boulevar eet.	
10	58			1 - 209		5 1
02131						2
<b>Shabazz Way</b> , Rox., Public way, from opp 15 Bethune Way to 1130 Harrison Avenue.	osite 8 47 10			2 - 208	02	1 2118 3 8
02119	10					2
<b>Shafter Street,</b> Dor., Public way, from opp 25 Vassar Street to 5 Waterlow Street.	osite 14 24 3			211 - 333, 2		3 7 2
02121						1 118
Shandon Road, W.R., Public way, from Franklin Hill Avenue to 45 Franklin Avenue.	Hill 14 94			335 - 453, 3		9 1 2 1
02124	7			454 - 534, 4		9
Shanley Street, Bri., from 446 Washington Sto southwesterly at Rogers Park.  Public way, from 446 Washington Street approximately 283 feet southwesterly.				ŕ	02	2 7 1 1118
*Private way, from the end of the public w southwesterly at Rogers Park.	22 10			535 - 675, :	540 - 676	9 3 7 10
9	4					118
02135				677 - 753, 6	586 - 750	9 4
<b>Shannon Street,</b> Bri., Public way, from 63 U Street to 230 Washington Street.	22 39 4					7 10 119
02135	·			757 - 839, 7	762 - 840	9 5
<b>Sharon Court,</b> E.B., Private way, from Havre Street to northwesterly.	186 1 61 9				02	7 10 119
02128	9				t, B.P., Public way, from Coconut Grove Lane.	69 5
<b>Sharp Street,</b> Dor., Public way, from 13 Al Street to approximately 324 feet northeaste the M.B.T.A. Railroad.				02116	Coconat Grove Lane.	12 1
the M.B.T.A. Kambad.	64				d, E.B., from 124 Baysw	ater
02124	7			Street to the M.F. Public way, from	3.T.A. Railroad. 124 Bayswater Street to 1	129
*Shattuck Street, Rox., Private way, Binney Street between Children's Way Francis Street to southeasterly.				Barnes Avenue northeasterly at	and after an interval, from to approximately 147 the M.B.T.A. Railroad.	feet
8 02115	10 10			*Private way, fro Barnes Avenue.	om 1132 Saratoga Street to	127 1 12
Shaughnessy Square, Rox. Note; see Herbert P. Shaughnessy Square.				1 02128		9
Shaw Street, W.R., Public way, from 18 Grange Street at 4 Brier Road to 14 Spa Street.					P., Public way, from 160 San 19 and 31 Snow Hill Street	
02132	-					

Street	WdPrec	Dist PWD Zip	Street	Wd Prec	Dist PWD Zip
Even	02113 3			Shepherd Avenue, Rox., Public way, f Huntington Avenue to approximately southerly.	160 feet 10
	3 1				48 10
	1 02113			02115	
*Sheafe Street, Chsn., Private way, Cook Street to opposite 7 Cook Street	from 12			<b>Shepton Street,</b> Dor., Public way, fro Dorchester Avenue to 51 Florida Street.	16 63
11	51			02124	7
02129	1			*Shepton Terrace, S.B., Private way, f	rom 670
<b>Sheffield Road,</b> W.R., Public way, Selwyn Street to 22 Walter Street.	from 96 20 15 6			East Eighth Street to southerly.	7 12 5
02131	O			Sherbrook Street, W.R., Public way, f	rom 560
<b>Shelby Street,</b> E.B., Public way, Lexington Street to 472 Saratoga Stree 1 - 19, 2 - 20	et. 1 9 1			La Grange Street to 189 Temple Street. 7 - 23, 8 - 24	20 12 6 6
21 - 41, 22 - 38	9 02128 1 10 1 9			37 - 59, 58	02132 20 13 6 6 02132
	02128			*Sheridan Place, Rox., W.R., Private w	av. from
<b>Sheldon Street,</b> W.R., Public way, Cummins Highway to opposite 53 Avenue.				97 Forbes Street to 100 Sheridan Street.	19 16
5	10 2			02130	2
02131  Shenandoah Street, Dor., Public v				<b>Sheridan Square,</b> B.P., Rox., at the jun Albany Street and Northampton Street.	nction of 8
opposite 76 Carruth Street to Wessex S 3 02124				2/3 2/7 02119	10
*Shepard Court, H.P., Private way, Reservation Road to northeasterly.	from 211 18 12 8			Sheridan Street, Rox., W.R., Public w 376 Centre Street to 115 Chestnut Avenu 02130	
02136				*Sherman Court, S.B., Private way, fi	rom 273
<b>Shepard Place,</b> Bri., Private way, Shepard Street to northwesterly.	from 41 22 38 4			Athens Street to 338 West Broadway.	6 32 5
02135				02127	
Shepard Street, Bri., Public way, from Street to 256 Washington Street.	1 89 Union 22 38 4			*Sherman Road, W.R., Private wa Independence Drive at the Boston and B Boundary Line to the Boston and B Boundary Line. 107 - 135, and all of the even numb	Brookline Brookline
	from 26			107 155, and an of the even nume	20
<b>Shepard Way</b> , Bri., Private way, Shepard Street to southeasterly.	22 38 4				6 6 02167
02135	<del>-1</del>			*Sherman Square, Chsn., Private wa near 3 Mystic Avenue between Dorrane	

Street	WdPrec	Dist PWD Zip	Street	Wd	Prec	Dist PWD Zip
and Sherman Street.	2			Note; see Gove	ernor Shirley Square.	
02129	71 1				Rox., Public way, fro to near 1033 Massa	
*Sherman Street, Chsn., Private way, from 3 Mystic Avenue at Sherman Square to Boston and Somerville Boundary Line.				1 - 51, 2 -	50	8 5 7 3 02119
02129				55 - 171, 7	72 - 172	8 6
Sherman Street, Rox., Public way, from 17 Street to 10 Rockland Street at Kensington 3						7 3 02119
10 02119					W.R., Private way, fro o opposite and near 19 C	verlook 20
*Sherman Street, W.R., Private way, from Hawthorne Street to 182 Poplar Street.	19 10 6			6 02132	CI DIII C	15 6
02131 <b>Sherrin Street,</b> H.P., from 95 Dale Stropposite 18 Magee Street.	eet to				Chsn., Public way, fro eet to 526 Medford Street	
Public way, from opposite 18 Magee Street of Beechmont Street and after an interval, from point approximately 68 feet southwest of Windham Road to a point approximately feet northeast of 120 Windham Road.	rom a of 127 y 111				E.B., Private way, from of Street to northwesterly oad.	
*Private way, from opposite 779 Beecl Street to a point approximately 68 southwest of 127 Windham Road and af interval, from a point approximately 11 northeast of 120 Windham Road to 95 Street.	feet ter an I feet				Rox., Private way, from the control of the control	9 om 331
5 02136	8			8 02215		10
*Sherwood Court, Rox., Private way, fi Shetland Street to 121 Shirley Street.	8 67				lace, Chsn., Private wa t Street to northwesterly.	
02119	3			02129		•
Sherwood Street, W.R., Public way, from Cummins Highway to between 205 and Florence Street.					Road, W.R., Private wa tre Street to 2 Veterans of	
02131				02131		· ·
Shetland Street, Rox., Public way, from Norfolk Avenue to 145 Shirley Street.	176 8 67 3				et, W.R., Public way, f to 23 Kenton Road.	rom 24 11 76 2
02119	104			02130		
Shipway Place, Chsn., Private way, from First Avenue between Ninth Street Thirteenth Street to Boston Harbor.	1 104 and 2 21 1				Bri., Public way, from o Road to 1847 Commo	nwealth 21 15
02129	•			02135		4
Chiwley Courses Day						

Shirley Square, Rox.

	<u>r</u>
<b>Sidley Road,</b> W.R., Public way, from 84 Church Street to approximately 219 feet southwest of Ardmore Rd.	Silver Street, S.B., Public way, from 150 Dorchester Avenue to the northwesterly side of the South Boston Haul Road, then from the
11 20 19	southeasterly side of the South Boston Haul Road to 88 B Street and after an interval, from 233 D Street to 29 G Street.
6 6 02132	1 - 79, 2 - 72 6
17 - 25 20 7	2 5
6 6	183 - 275, 186 - 276 02127 6
02132	3 2 5
	02127 277 - 383, 278 - 376 6
Sierra Road, H.P., from 284 Neponset Valley Parkway to 20 Riley Road. Public way, from 284 Neponset Valley Parkway to approximately 200 feet northeasterly.	4 2 5 02127
*Private way, from the end of the public way to 20 Riley Road. 18	Silver Lane Way, S.B., from D Street to
5 02136	Northern Avenue.  Note; this way, is under the care, control and custody of the M.P.A.  6
Sigourney Street, W.R., Public way, from	02210
opposite 79 Glen Road to 495 Walnut Ave at Peter Parley Road.  1 - 25, 2 - 66	Silvia Court, H.P., Public way, from 42 Raldne
7 6	Road to approximately 490 feet southwesterly and southeasterly. 18
2 02130 From 27 Sigourney Street to Walnut	5 02136
Avenue, on the southeasterly side of Sigourney Street only.  12  7  7  2	*Simbroco Street, W.R., Private way, from 83 Gardner Street to approximately 413 feet northeasterly.  20 56
02130	02132
Silber Way, B.P., Public way, from Back Street between Deerfield Street and Granby Street to 595 Commonwealth Avenue.  5 10	*Sinclair Road, Bri., Private way, from 45 North Beacon Street to northeasterly. 22 59
8 02215	02134
Silloway Street, Dor., Public way, from 7 Mather Street to between 115 and 125 Melville Avenue. 16	Sixteenth Street, Chsn., Public way, from Chelsea Street to First Avenue. 2
3	02129
02124	Sixth Street, Chsn., Public way, from 34 First
*Silva Place, Rox., Private way, from 30 Hazelwood Street to southwesterly. 12 67	Avenue to Third Avenue. 2 21 1
02119	02129  Skyline Road, H.P., Public way, from 69
*Silver Place, B.P., Private way, from 151 Charles Street to easterly. 5	Prospect Street to approximately 472 feet northwesterly. 18
58	5 02136
02114	02130

Street

Street	WdPrec	Dist PWD Zip	Street	Wd Prec	Dist PWD Zip
Slayton Way, Rox., Public way, from Street at Columbus Avenue to appro				02113	1
455 feet southerly, easterly and southerly	y. 11 27 10			<b>Snow Place,</b> B.P., Private way, from Street to 82 Hawley Street.	3
02119					61 1
				02110	
				<b>Snow Street,</b> Bri., Public way, from 3 Street to 212 Washington Street.	39 Union 22 39 4
				02135	·
Sleeper Street, S.B., Public way, fi Congress Street to opposite 12 Avenue. Note; there is still a portion of the	Northern			<b>Snowden Way,</b> W.R., Public way, from Bolling Circle to 45 Senator Bolling Circle	
Sleeper Street (before it was relo "2012"), that runs parallel with the	cated in			02124	1
location of Sleeper Street, (from Avenue to below Seaport Boulevard), tl a public way. <b>Note</b> ; see Old Sleeper Str	Northern nat is still			Snow Hill Street, B.P., Public way, from 109 Charter Street to 101 Prince Street. 1 - 23, 2 - 38	
02210	J				1 02113
<b>Slocum Road,</b> W.R., Public way, from Hill Road to approximately 750 feet and northwest of Surreyhill Lane.	northeast 19 26			27 - 59, 42 - 60	3 2 1
02130	2				02113
*Smith Court, B.P., Private way, from Street to westerly.	m 46 Joy 3 61			Sojourner Truth Court, Rox., Public v Melnea Cass Boulevard between Avenue and 63 Ruggles Street.	
02114	1			02120	10
Smith Street, Rox., Public way, fi Huntington Avenue to 34 Worthington and after an interval, from 22A St. A Street to 673A Parker Street.	on Street lphonsus			Solaris Road, H.P., Public way, from 19 Street to the Boston and Dedham I Line.	Boundary 18 14
1 - 35, 2 - 148	10 2			02136	8
	8 10 02120			<b>Soldiers Field Place,</b> Bri., Public way, fi Soldiers Field Road to approximately southeasterly.	
43 - 149	10 1			southeasterry.	19 4
	8 10			02134	4
Smith Way, Dor. Note; see Bishop Joe L. Smith Way.	02120			Soldiers Field Road, Bri., from the University Bridge thru the Charle Reservation to Western Avenue.	es River
Smith Field Road, H.P., from Enneking to Turtle Pond Parkway.  Note; this is a park road, under the card and custody of the D.C.R.	-			Note; this is a park road, under the car and custody of the D.C.R. From north of Babcock Street to th University Bridge.	
12/19	58				4
02136				From north of Babcock Street to	
<b>Snelling Place,</b> B.P., Private way, from Street to northeasterly.	n 7 Hull			Street.	22 1 9
•	21				-

Street	WdPrec	Dist PWD Zip	Street	Wd Prec	Dist PWD Zip
	4 02163			after an interval, from 4187 to 1638 Centre Street.	Washington Street
From Everett Street to Western Av				1 - 61, 2 - 30	19
	5				9
	9 4				$\frac{6}{2}$
	02134				02130
	02154			32 - 58	19
					6
Soldiers Field Road Extension, Bri.,	from Leo				6
M. Birmingham Parkway and Wester					2 02130
to North Beacon Street.				60 - 90, 67 - 97	11
<b>Note</b> ; this is a park road, under the car				00 70, 07 77	9
and custody of the D.C.R.	22				9
9	12 4				2
02135	4			02 260 101 240	02130
	6 47			92 - 260, 101 - 249	11 10
<b>Soley Street,</b> Chsn., Public way, Monument Square to 55 Warren Street.					9
Monument Square to 33 warren Street.	31				2
	1				02130
02129				251 - 399, 264 - 400	19
Somerset Street, B.P., Public way,	from 1				7
Beacon Street to 98 Cambridge Street.					$\frac{6}{2}$
	61				02130
	1			401- 503, 402 - 500	19
02108					7
Songin Way, S.B.					6
Note; see Father Anthony Songin Way	•				2 02131
Sonoma Street, Rox., Public way, from	n 108 Elm			502 - 534, 505 - 541	19
Hill Avenue to 83 Maple Street.	12			202 231, 202 211	2
	77				6
00101	10				2
02121				555 - 679, 562 - 680	02131 19
Sorrento Street, Bri., Public way,				333 - 079, 302 - 080	11
Cambridge Street to approximately					5
northwesterly.	22				2
	19 4				02131
02134	4			702 - 760, 703 - 785	20
	c 170				2 5
<b>South Street,</b> B.P., Public way, to Kneeland Street to Essex Street					2
Atlantic Avenue and Lincoln Street.	3				02131
	82			805 - 873, 810 - 990	20
	1				4 5
02111					6
South Street, Bri., Public way, f	From 225				02131
Chestnut Hill Avenue to 1987 Comm	nonwealth			881 - 931	20
Avenue.	22				1
Odd	22 9				5
	9				6 02131
	4			992 - 1102, 941 - 1101	20
	02135				7
Even	21				6
	16				6
	9 4				02131
	02135			South Street Footway, W.R.,	
Court Charact WD D III				Conway Street to southeaster	
<b>South Street,</b> W.R., Public way, from 789 Centre Street to 4139 Washington				of the M.B.T.A. Railroad to line of the M.B.T.A. Railroad	
707 Centre Street to 4137 Washington	once and			inie of the M.B. I.A. Kalifoad	. 20 45
					10

Street	WdPrec	Dist PWD Zip	Street	Wd Prec	Dist PWD Zip
02131	6				02130
Southampton Street, Rox., S.B., from near 573 Dorchester Avent Square to near 875 Massachusetts. Note; the portion of Southampto the M.B.T.A. Railroad near Ellery	ne at Andrew Avenue. In Street, from			95, 98	19 7 6 2 02130
M.B.T.A. Railroad near Newmarl under the care, control and cu MassDOT.	ket Square, is			South Bremen Street, E.B., P Marginal Street to between 209 Street.	
1 - 55	8 3				31 9
	7 1			02128	
2 - 270	02118 8 2			*South Campus Drive, Bri., P North Harvard Street to Western	1 Avenue. 22 19
	2 1 02118			02134	4
63 - 271	8 6 7			*South Cedar Place, B.P., Priv Winchester Street to southeaster	
	1 02118			02116	1
289 - 399	7 8 2			South Charlame Court, Rox., Charlame Street to approximate southwesterly.	
290 - 398	02118 7 5			02119	57 10
400 - 436	2 1 02118 7 5 2			South Charlame Terrace, Ro from Charlame Street to approximately.	
401 - 425	1 02127 7 8 2			South Conway Street, W.R., F opposite 814 Robert Street a South Fairview Street to 814 Sc	and opposite 15
438 - 508, 457 - 509	1 02127 7			02131	Ü
430 - 300, 437 - 307	6 2 1 02127			South Crescent Circuit, Bri., 1 66 Breck Avenue to approxi southeast of Regal Street.	
<b>South Bay Avenue,</b> Rox., Public Atkinson Street to near 17 Moore S				02135	7
02118	22			Southeast Expressway, Dor., Ro Note; see General Casimir Pul Sargent William G. Wa Expressway.	
<b>South Boston Haul Road,</b> S.B., f Road to Northern Avenue. <b>Note;</b> this haul road, is under the and custody of the MassDOT.	_			Souther Road, Dor., from 683 southwesterly. Public way, from 683 Ad	ams Street to
<b>Southbourne Road,</b> W.R., Public Eastland Road to opposite 335 Avenue.				approximately 230 feet southwee Private way, from the end of the southwesterly.	ne public way to 16 83
7 - 85, 6 - 84	19 12 6			02122	7

Street	WdPrec	Dist PWD Zip	Street	Wd Prec	Dist PWD Zip
<b>Southern Avenue,</b> Dor., Public way, from and opposite 161 New England Avenue Washington Street.  1 - 39				<b>South Point Drive,</b> Dor., Private way opposite 401 Mt. Vernon Street to North Drive.	
1 3/	3				3
	4 7			02125	
2 - 138, 55 - 137	02124 17 5			<b>South Quincy Place,</b> Chsn., Private way, fi St. Martin Street to northwesterly.	70m 38 2 71 1
	4 7			02129	1
	02124			South Russell Street, B.P., Public way, fro	ım 206
South Fairview Street, W.R., Public way 814 South Street to near 30 South Walter	Street			Cambridge Street to 35 Myrtle Street. Odd	3 5
at Fallon Field.	20 45				8
	6				1
02131				Even	02114
<b>South Hobart Street</b> , Bri., Public way, fro Faneuil Street to 53 Oakland Street.					6 1
1 - 29, 35 - 79, 50 - 80	22 10				1 02114
	9 4			South Sydney Street, Dor., Public way opposite 65 Bay Street to 109 Savi	, from
2 - 16	02135 22			Avenue.	13
2 10	11			3	10
	9			02125	3
	4 02135			Southview Street, Dor., Public way, fro	m 101
20 - 46	22 12 9			Savin Hill Avenue to approximately 38 southwesterly and southeasterly.	0 feet 13
	4			3	10 3
	02135			02125	-
<b>South Huntington Avenue,</b> Rox., W.R., way, from 451 Centre Street to 914 Hun Avenue.				<b>South Walter Street,</b> W.R., Public way, fro South Street to 55 South Fairview Street.	om 892 20 45
1 - 321, 2 - 246	10				6
	8 8			02131	
252 - 390, 335 - 389	10 02130 10			<b>South Waverly Street,</b> Bri., Public way opposite 31 Duval Street and oppos Waverly Street to 94 Lincoln Street.	
	9				59
	6 2			02135	4
393 - 433, 394 - 432	02130 19 3 6			<b>South Whitney Street,</b> Rox., Public way 1568 Tremont Street to approximately 1 southwesterly.	62 feet 10
	2				38 10
	02130			02120	10
<b>Southmere Road,</b> Dor., Public way, fr Ledgebrook Road to opposite 295 River S				<b>Southwick Street,</b> Dor., Public way, fro Freeport Street to 218 Neponset Avenue.	16
1	47				73 7
02126				02122	
<b>South Munroe Terrace,</b> Dor., Public way 151 Neponset Avenue to 104 Train Street.				<b>Southwood Street,</b> Rox., Public way, fro Blue Hill Avenue to 48 Edgewood Street.	m 203 12 47 10
02122	7			02119	10

Street	WdPrec	Dist PWD Zip	Street	Wd Prec	Dist PWD Zip
Spalding Street, W.R., Public way, from South Street to approximately 326 southeasterly.				127 - 151, 128 - 156	7 02124 17 5 4 7
<b>Sparhawk Street,</b> Bri., Public way, between 715 and 731 Cambridge Street to Market Street.  1 - 3				Spice Street, Chsn., Public way, Cambridge Street to approximately southeasterly at the M.B.T.A. Railroad	419 feet
2 - 50, 5 - 51	2135 22 3 9 4 2135			Spinney Street, W.R., Public way, Cowing Street to 26 Sparrow Street. 6 02132	from 78 20 10 6
Sparrow Street, W.R., from 222 St. Th Avenue to southeasterly. Public way, from 222 St. Theresa Avenue Partridge Street.	to 69			Spofford Road, Bri., Public way, f Commonwealth Avenue to opposite 39 Avenue.	
*Private way, from 70 Partridge Street southeasterly.  6 02132	20 10 6			Even	5 9 4 02134 21
	from 11 73 7			Even	7 9 4 02134
O2122  Speare Place, Rox., Private way, from 10 Fo Street to 121 St. Stephen Street at Opera Pla				*Sprague Place, H.P., Private way, Sprague Street to northeasterly.  5 02136	, from 45 18 20 8
10 02115 <b>Spectacle Island</b> , Boston Harbor.	1			<b>Sprague Street,</b> H.P., Public way, from West Milton Street to the Boston and Boundary Line.	nd Dedham
*Speedway Avenue, Bri., Private way, McDonald Avenue to 273 Western Avenue	from 22 19 4			5 02136 Spring Lane, B.P., Public way, from	8 n near 111
02134 <b>Speedwell Street,</b> Dor., Public way, from Hamilton Street to 30 Topliff Street.	205 15 73			Devonshire Street to 278 Washington 02109	61 1
02122	3			<b>Spring Lane,</b> H.P., Private w Reservation Avenue to southwesterly.	ay, from 18 85
<b>Spencer Street,</b> Dor., Public way, from opp 85 Harvard Street to 270 Talbot Avenue Aspinwall Road.  1 - 59, 2 - 58	17 1 4			*Spring Road, W.R., Private w Overlook Road at the rear of 5227 V Street to northwest of 251 Cottage Road	8 way, from Washington ad. 20
77 - 109, 78 - 110	3 2124 17 3			6 02132	15 6

Street	WdPrec	Dist PWD Zip	Street	Wd Prec	Dist PWD Zip
<b>Spring Street,</b> W.R., Public way, fr Centre Street at Temple Street to the B Dedham Boundary Line.				02108	1
1 - 355, 2 - 94	20			*Spruce Place, B.P., Private way, fi	rom 3 Spruce
	5 6			Street to northeasterly.	5
	6				38 1
	02132			02108	
102 - 354	20 16			Spruce Street, B.P., Public way, fro	
	6			Street to opposite 31 Chestnut Stree	
	6				38 1
	02132			02108	•
*Springdale Street, Dor., Private w opposite 28 Denny Street to the sou side of the State Highway.				Spurr Street, Bri., Public way, from North Harvard Street to between	
side of the state riighway.	10			Western Avenue. Odd	22
3	3				2
02125					9 4
Springer Street, S.B., Public way, from					02134
Eighth Street to 489 East Seventh Street	et. 7 22			Even	22
	5				1 9
02127					4
Spring Garden Street, Dor., Public wa					02134
Crescent Avenue to 66 Harbor View St	reet. 137 3 3			<b>St. Albans Road</b> , Rox., Public w Francis Street to 779 Huntington Av	enue.
02125				1 - 9, 2 - 36	10
<b>Spring Hill Road,</b> H.P., Public way, Highland Street to 92 Milton Avenue.	from 101 18				8 10
	16			11. 55	02115
5 02136	8			11 - 55	10 4
Spring Park Avenue, W.R., Public v	vay from				8
512 Centre Street to 183 Chestnut Aven					10 02115
1 - 81, 42 - 80	19				02113
	4 6				
	2			St. Alphonsus Street, Rox., Publi	c way, from
2 20	02130			122 Calumet Street to between 6	520 and 640
2 - 38	19 3			Huntington Avenue. 1 - 67, 2 - 62	10
	6			,	1
	2 02130				8 10
					02120
<b>Spring Value Avenue</b> , W.R., Public way Spring Street to approximately				73 - 123, 84 - 124	10
northwesterly.	20				2 8
	56				10
02132	6			120 101 120 102	02120
				129 - 181, 130 - 182	10
<b>Spring Valley Road,</b> W.R., Public v opposite 188 Spring Street to approxim					8
feet northwesterly.	20				10
	56 6				02120
02132	O			St. Andrew Road, E.B., Public	
	2 Spruga			opposite 20 Annavoy Street to 2 Street.	2 Bayswater 1
<b>Spruce Court,</b> B.P., Private way, from Street to northeasterly.	5 Spruce				12
<b>y</b> -	38			1 02128	9

Columbus Avenue to	1065	Tremont Street.
02120		

St. Edward Road, E.B., Public way, from 74 Bayswater Street to approximately 101 feet northeast of 90 Barnes Avenue at the M.B.T.A. Railroad. 1 12 9

47

10

Street	WdPrec	Dist PWD Zip	Street	Wd Prec	Dist PWD Zip
<b>St. Joseph Street,</b> W.R., Public way, from Arborway to opposite 84 South Street.	206 11 96 2			approximately 350 feet southeasterly.	ar to 2
02130	۷			1	0
*St. Jude Terrace, Dor., Private way, from King Street to southeasterly.	16 53			O2119  St. Rose Street, W.R., Public way, from 27 Arborway to 95 Jamaica Street and 159 Sour	
02122	7			1 - 41, 2 - 106	1 0
St. Lukes Road, Bri., Public way, from Brighton Avenue to 1139 Commonw Avenue.				0213	6 2
02134	4				6
<b>St. Margaret Street,</b> Dor., Public way, from Boston Street to 74 Roseclair Street.	7 92 3			0213  St. Stephen Street, Rox., Public way, from 30 Massachusetts Avenue at 2 Westland Avenue	1
02125	3			Speare Place at Opera Place.  1 - 29	4
*St. Mark Street, W.R., Private way, from South Street to southeasterly at the M.E. Railroad.	.T.A. 11			1	7 8 0
6 02130	10 2			0211 35 - 121, 2 - 122	5 4 8 7
<b>St. Marks Road,</b> Dor., Public way, from Adams Street to 1722 Dorchester Avenue.	16 43			0211	0 5
02124	7			St. Theresa Avenue, W.R., from 2092 Central Street to 120 Maplewood Street at 1 Sparro	
St. Martin Street, Chsn., Public way, opposite 370 Bunker Hill Street to 460 Me Street.  Note; the portion of St. Martin Street, bet 24 St. Martin Street and 36 St. Martin Street public stairway.	dford ween			Street.  Public way, from 2092 Centre Street to approximately 50 feet southeast of 78 Howing Road and after an interval, from 31 Crocker Lane to 120 Maplewood Street at 1 Sparros Street.  *Private way, from a point approximately 50 feet.	tt 's w
02129	1			southeast of 78 Howitt Road to 31 Crocker Lane.	
<b>St. Mary's Street,</b> B.P., Brookline, Public from 728 Commonwealth Avenue to the B and Brookline Boundary Line.				0213	
02215	10				20 4
<b>St. Paul's Avenue</b> , Brookline, W.R., Private from 35 Hopkins Road to near 464 Pond St <b>Note</b> ; St. Paul's Avenue runs parallel win Boston and Brookline Boundary Line. The numbered addresses are on the City of B side.	reet. h the even oston 19			,	6 6 22 20 0 6 6
00100	26 10			0213	
<ul><li><b>St. Peter Street,</b> W.R., Public way, from Boylston Street to 79 Paul Gore Street.</li></ul>	n 42 19 16			,	ol 21
02130	2			9 02167	6

Berkeley Street to 127 Clarendon Street.

02116

4

22

1

02210

12

Street	WdPrec	Dist PWD Zip	Street	Wd Prec	Dist PW	D Zip
<b>Stark Street,</b> Chsn., Public way, from Cambridge Street to opposite 52 Roland Str	eet. 27			02131	75 2	
02129	11			<b>Stellman Road,</b> W.R., Public way, fro Fawndale Road to 4100 Washington Street		
*Starling Street, W.R., Private way, Toucan Road to Willet Street.	from 20 10			5 02131 Sterling Square, S.B.	2	
6 02132	6			Note; see Henry Sterling Square.		
<b>Starr Lane,</b> W.R., Public way, from 652 C Street to 38 Seaverns Avenue.	19 66			*Stillings Street, S.B., Private way, from Congress Street to approximately 100 northeast of Calvin Place.		
02130	2			02210	5	
*Starr King Court, Chsn., Private way, from Medford Street to Moulton Street.	m 74 2 21 1			*Stillman Place, B.P., Private way, fro Cooper Street to Cross Street between C Street and Stillman Street.		
02129				00110	1	
<b>State Street,</b> B.P., Public way, from Old At Avenue at Long Wharf to 208 Washin				02113	Cmaga	
Street.  Note; State Street goes around the Massachusetts State House to Washin				Stillman Street, B.P., Public way, from Street between Endicott Street and St Place to 76 Salem Street. 1 - 59, 38 - 56		
Street.	3 61 1			1 - 37, 36 - 30	4 1 1	
02109					02113	
Station Street, Rox., Public way, from Min Street between Halleck Street and the M.B. Railroad to opposite 663B Parker Street.				2 - 34	3 3 1	
00100	10				02113	
02120				*Stimson Road, W.R., Private way,	from	
Stearns Road, W.R., from 5031 Washi. Street to approximately 955 feet northwester Public way, from 5031 Washington Streapproximately 590 feet northwesterly.	rly.			opposite 227 Cottage Road to 71 Stimson 15		
*Private way, from the end of the public w	-			02132		
approximately 365 feet northwesterly. 02132	20 36 6			Stimson Street, W.R., Public way, Crosstown Avenue to between 285 an Grove Street.		
	Titura at			6	15	
Stedman Street, W.R., from 91 Williams to approximately 230 feet southwest of Brookley Road.  Public way, from 91 Williams Street to bet	f 35			6 02132 Stock Street, Dor., Public way, from 86	6 Minot	
34 and 46 Rossmore Road.	ween			Street to approximately 502 feet southeaste		
*Private way, from 37 Rossmore Roa approximately 230 feet southwest o				9	37	
Brookley Road.	11 86			02122		
02130	2			<b>Stockton Street,</b> Dor., Public way, fro Milton Avenue to 825 Washington Street.	m 96 17 10	
Steel Road, Bri. Note; see Harvey Steel Road.				4 02124	7	
*Stella Road, W.R., Private way, from Canterbury Street to 562 Hyde Park Avenue				<b>Stockwell Street,</b> Rox., Public way, opposite 15 Frawley Street to 35 Wait Stre		

From Frawley Street to Mission Street, Odd.   10   4   4   8   10   10   10   10   10   10   10	Street	WdPrec	Dist PWD Zip	Street	Wd	Prec	Dist PWD Zip
Store   Store   Place, W.R.   Private way, from 15   Greenough Avenue to southwesterly.   19   Greenough Avenue to southwesterly.   17   Store   Store   Memorial Drive.   Store   Store   Memorial Drive.   Store   Sto	Odd.	10 4 8 10 02120			by Brainard Boundary Roa Town Street, 7 Street and Wes Note; the Stor	Street, Dedham ad, Mt. Ash Road Turtle Pond Parkwa st Boundary Road. ny Brook Reservation	Street, East l, River Street, ay, Washington on, is under the
Even   10	From Mission Street to Wait Stree	3			18/20	-	
Stone   Store   Stor	Even	02120 10					rly. 19 96
Stone Terrace, Dor., Public way, from 235		· · · · · · · · · · · · · · · · · · ·			02130		2
Gallivan Boulevard to approximately 200 feet southeasterly.  17 202124  2 Stonecrest Road, Dor., Private way, from Harvard Street between Cummins Highway and Walk Hill Street to opposite 41 Livermore 18 Street.  18 5 7 02126  Stonehill Road, H.P., Public way, from 5 Alvin Street to 19 Alwin Street.  19 5 802136  Stonehill Road, th.P., Public way, from 50 Stonehill Road to approximately 139 feet southwesterly.  19 5 102136  Stonehill Road to approximately 139 feet southwast Street, Rox., Public way, from 15 Edgerly Road to 103 Norway Street.  10 10 20115  Stonehill Street, Dor., Public way, from 15 Hamilton Street to 24 Topliff Street.  Odd  15 16 27 28 Stoughton Street to approximately 152 feet southwesterly.  16 3 3 3 3 3 4 5 5 5 8 10 2125  Stoughton Street to approximately 152 feet southwesterly.  15 16 3 3 3 3 3 3 4 3 3 3 3 3 4 3 3 3 3 3 3						,	orial Drive.
**Stonecrest Road, Dor., Private way, from Harvard Street between Cummins Highway and Walk Hill Street to opposite 41 Livermore Street.  **Stonehill Street to opposite 41 Livermore Street.  **Stonehill Road, H.P., Public way, from 5 Alwin Street to 19 Alwin Street.  **Stonehill Road, H.P., Public way, from 5 Alwin Street to 19 Alwin Street.  **Stonehill Road to approximately 139 feet southwesterly.  **Stonehill Road to 103 Norway Street.  **Odd**  **Stonehill Street, Dor., Public way, from 15 Edgerly Road to 103 Norway Street.  **Odd**  **Stonehill Street, Dor., Public way, from 15 Hamilton Street to 24 Topliff Street.  **Odd**  **Stonehill Street, Dor., Public way, from 15 Alwin Street to 24 Topliff Street.  **Odd**  **Stonehill Street, Dor., Public way, from 15 Alwin Street to 24 Topliff Street.  **Odd**  **Stonehill Street, Dor., Public way, from 15 Alwin Street to 24 Topliff Street.  **Odd**  **Stonehill Street, Dor., Public way, from 15 Alwin Street to 24 Topliff Street.  **Odd**  **Stonehill Street, Dor., Public way, from 15 Alwin Street to 24 Topliff Street.  **Odd**  **Stonehill Street, Dor., Public way, from 15 Alwin Street to 24 Topliff Street.  **Odd**  **Stonehill Street, Dor., Public way, from 15 Alwin Street to 24 Topliff Street.  **Odd**  **Stonehill Street to 15 Alwin Street to 24 Topliff Street.  **Odd**  **Stonehill Street to 15 Alwin Street to 24 Topliff Street.  **Odd**  **Stonehill Street to 19 Alwin Street to 24 Topliff Street.  **Odd**  **Stonehill Street to 19 Alwin Street to 24 Topliff Street.  **Odd**  **Stoughton Street to 19 Alwin Street to 17 Topone Alwin Street to 17 Doone Alwin Street to 17 Doone Alwin Street Street, Dor., Public way, from 17 Tiverton Road to approximately 322 feet southwest of 17 Doone Alwin Street Street, Dor., Public way, from 17 Tiverton Road to approximately 322 feet southwest of 17 Doone Alwin Street Street, Dor., Public way, from 19 Alwin	Gallivan Boulevard to approximately	200 feet 17					7 32
*Stonecrest Road, Dor., Private way, from Harvard Street between Cummins Highway and Walk Hill Street to opposite 41 Livermore Street. 18 5 21 5 7 02126  Stonehill Road, H.P., Public way, from 5 Alwin Street 19 Alwin Street. 19 5 8 02136  Stonehill Road, H.P., Public way, from 5 Oslivin Street 19 Alwin Street. 19 5 8 02136  Stonehill Road to approximately 139 feet southwesterly. 19 5 8 102136  Stonehill Terrace, H.P., Public way, from 50 Stonehill Road to approximately 139 feet southwesterly. 19 5 8 Caperly Road to 103 Norway Street. 4 10 02115  Stoneholm Street, Rox., Public way, from 15 Edgerly Road to 103 Norway Street. 4 02125  Stonehurst Street, Dor., Public way, from 175 Hamilton Street to 24 Topliff Street. 05 02122 Even 15 02122 Even 15 Stoneky Road, W.R., Public way, from 35 Brookley Road to approximately 435 feet southwesterly. 11 86 Brookley Road to approximately 435 feet southwesterly. 12 86 Stonehurst Street, Do., Public way, from 35 Brookley Road to approximately 435 feet southwesterly. 12 86 Strafford Street, W.R., Public way, from 25	02124	7			02127		5
Walk Hill Street to opposite 41 Livermore Street. 18	*Stonecrest Road, Dor., Private w				Columbia Roa	ad to between 57 a	
Stonehill Road, H.P., Public way, from 5 Alwin   Street to 19 Alwin Street.		18				y Terruce.	5
Stonchill Road, H.P., Public way, from 5 Alwin   Street to 19 Alwin Street.		7					3
Street to 19 Alwin Street.		a 5 Alsvin			2 - 76		
Stonehill Terrace, H.P., Public way, from 50   Stonehill Terrace, H.P., Public way, from 50   Stonehill Road to approximately 139 feet   3   3   18   3   3   19   19   19   129 - 157   13   13   129 - 157   13   13   129 - 157   13   13   129 - 157   13   13   129 - 157   13   13   129 - 157   13   13   129 - 157   13   13   13   14   14   15   15   15   15   15   15		18 19					7
Stonehill Terrace, H.P., Public way, from 50   Stonehill Road to approximately 139 feet southeasterly.		8					02125
southeasterly. 18 19 19 102125 5 5 8 8 129 - 157 13 02125 5 5 8 8 129 - 157 13 02125  Stoneholm Street, Rox., Public way, from 15 Edgerly Road to 103 Norway Street. 4 02125  Stonehurst Street, Dor., Public way, from 175 Hamilton Street to 24 Topliff Street. Odd 15 02125  Stonehurst Street to 24 Topliff Street. Odd 15 02125  Stonehurst Street to 24 Topliff Street. Odd 15 02125  Stoughton Street Place, Dor., Public way, from 57 Stoughton Street to approximately 152 feet southwesterly. 13 57 02125  **Stoughton Terrace, Dor., Private way, from 92 Stoughton Street to northeasterly. 13 02125  Stoughton Street to northeasterly. 13 02125  Stow Road, Dor., Public way, from 17 Tiverton Road to approximately 322 feet southwest of 17 Doone Avenue. 18 Brookley Road to approximately 435 feet southwesterly. 14 86 02126 Stratford Street, W.R., Public way, from 25					75 - 127,	78 - 156	6
Stoneholm Street, Rox., Public way, from 15   2   3   3   3   3   5   5   5   5   5   5		18					3
Stoneholm Street, Rox., Public way, from 15   68   02125					129 - 157		13
Edgerly Road to 103 Norway Street. 4 68 10 02115 Stoughton Street Place, Dor., Public way, from 57 Stoughton Street to approximately 152 feet southwesterly. 13 Hamilton Street to 24 Topliff Street. Odd 15 02125  *Stoughton Street to approximately 152 feet southwesterly. 13 02125  *Stoughton Terrace, Dor., Private way, from 92 Stoughton Street to northeasterly. 13 02125  *Stoughton Street to northeasterly. 13 02125  Stow Road, Dor., Public way, from 17 Tiverton Road to approximately 322 feet southwest of 17 Doone Avenue. 18 Stonley Road, W.R., Public way, from 35 Brookley Road to approximately 435 feet southwesterly. 11 86 Stratford Street, W.R., Public way, from 25 Stratford Street, W.R., Public way, from 25		from 15					
Stonehurst Street, Dor., Public way, from 175 Hamilton Street to 24 Topliff Street. Odd  15  Stoughton Street to approximately 152 feet southwesterly.  13  02125  *Stoughton Terrace, Dor., Private way, from 92  Stoughton Terrace, Dor., Private way, from 92  Stoughton Street to northeasterly.  13  63  85  15  16  17  Stoughton Terrace, Dor., Private way, from 92  Stoughton Street to northeasterly.  13  63  02125  Stow Road, Dor., Public way, from 17 Tiverton Road to approximately 322 feet southwest of 17  Doone Avenue.  18  Stoughton Street Place, Dor., Public way, from 92  Stoughton Street to approximately 32  Stoughton Street Place, Dor., Public way, from 92  Stoughton Street Place, Dor., Public way, from 92  Stoughton Street to northeasterly.  13  63  63  63  7  14  15  16  17  18  19  19  10  20  2126  Stratford Street, W.R., Public way, from 25	Edgerly Road to 103 Norway Street.	•					
Hamilton Street to 24 Topliff Street.  Odd  15  Odd  15  Stoughton Terrace, Dor., Private way, from 92 Stoughton Street to northeasterly.  13  63  2  15  2  Stoughton Street to northeasterly.  13  63  3  02125  Stow Road, Dor., Public way, from 17 Tiverton Road to approximately 322 feet southwest of 17 Doone Avenue.  18  Brookley Road to approximately 435 feet southwesterly.  11  86  Strafford Street, W.R., Public way, from 25  Strafford Street, W.R., Public way, from 25	02115				57 Stoughton	Street to approxim	nately 152 feet
Odd  15 7 3 8 *Stoughton Terrace, Dor., Private way, from 92 Stoughton Street to northeasterly.  13 02122 Even 15 3 02125  Stow Road, Dor., Public way, from 17 Tiverton Road to approximately 322 feet southwest of 17 Doone Avenue.  18 Brookley Road to approximately 435 feet southwesterly.  11 86 2 Stratford Street, W.R., Public way, from 25 Stratford Street, W.R., Public way, from 25		from 175			southwesterly.		57
Even 02122 Stoughton Street to northeasterly. 13  O2122 Stoughton Street to northeasterly. 13  O2125 Stow Road, Dor., Public way, from 17 Tiverton Road to approximately 322 feet southwest of 17  Doone Avenue. 18  Brookley Road to approximately 435 feet 7  southwesterly. 11  O2126 Stratford Street, W.R., Public way, from 25					02125		3
Stonley Road, W.R., Public way, from 35 Brookley Road to approximately 435 feet southwesterly.  Stonley Road to approximately 435 feet 7  Storley Road to approximately 435 feet 7  Stratford Street, W.R., Public way, from 25	Evon	3 02122					13
Stonley Road, W.R., Public way, from 35 Brookley Road to approximately 435 feet southwesterly.  Stonley Road to approximately 435 feet 7  Stonley Road to approximately 435 feet 7  Stonley Road to approximately 435 feet 7  Storley Road, W.R., Public way, from 35  18  19  10  2126  Stratford Street, W.R., Public way, from 25	Even	2			02125		3
Stonley Road, W.R., Public way, from 35 Brookley Road to approximately 435 feet southwesterly.  11 86 2 Stratford Street, W.R., Public way, from 25		3			Stow Road, Do		
southwesterly.  11 86 2  Stratford Street, W.R., Public way, from 25					Doone Avenue	<b>;</b> .	14
Stratford Street, W.R., Public way, from 25		11			02126		7
	02130						

Street	WdPrec	Dist PWD Zip	Street	Wd Prec	Dist PWD Zip
northwest of between 109 and 121 Avenue at the M.B.T.A. Railroad. 1 - 201, 2 - 128	20 11 6			103 - 341, 106 - 340	1 02116 5 1 2
132 - 296, 207 - 293	02132 20 10 6 6 02132			347 - 505, 348 - 506	1 02116 4 2 2 1 02116
<b>Strathcona Road,</b> Dor., Public way, Brinsley Street to 124 Washington Street				<b>Sturbridge Street,</b> Dor., Public wa River Street to 64 Sanford Street.	ry, from 75 17 14
02121	3			3 02126	7
Strathmore Road, Bri., Public way, at Chestnut Hill Avenue to the Bos Brookline Boundary Line. 39 - 75, 42 - 72				Sturges Road, W.R., from 87 Bellev opposite 352 La Grange Street. Public way, from opposite 352 La Grange Street to approximately 586 feet northeaster *Private way, from the end of the pu	range Street rly. blic way to 20
76 - 130, 79 - 129	02146 21 15 9			6 02132 Sturtevant Street, Dor., from near a	14 6 nd opposite
131 - 199	4 02146 21 15			77 Park Street to 90 Parkman Street. Public way, from near and opposite 77 to 110 Gibson Street.	Park Street
140 - 200	9 4 02135 21 16 9 4 02135			*Private way, from opposite 110 Gibs 90 Parkman Street.  02122  Sudan Street, Dor., Public way, Dorchester Avenue to 136 Sydney St	16 23 7 from 988
Stratton Street, Dor., Public way, from 93 Ames Street to 970 Blue Hill A	opposite venue at			02125	3
Westview Street. 1 - 53	14 12 4			<b>Sudbury Street</b> , B.P., Public way Cambridge Street to Cross Street.	7, from 65 3 61 1
2 - 180, 57 - 205	7 02124 14 10			02114 <b>Sullivan Square,</b> Bri. <b>Note;</b> see Joseph F. Sullivan Square.	
	4 7 02124			Sullivan Street, Chsn., Public way Bunker Hill Street to 297 Main Stree 1 - 59, 2 - 76	t. 2
*Strong Place, B.P., Private way, f Cambridge Street to southerly.	5 48				6 1 1 02129
02114	1			61 - 83, 80 - 84	2 5
<b>Stuart Street,</b> B.P., Public way, from op Huntington Avenue to 707 Washington 1 - 77, 1 - 78	Street.				1 1 02129
	8 2			Sullivan Way, B.P. Note; see Paul Sullivan Way.	

*Summer Street Place, H.P., Private way, from 25 Austin Street to 38 Summer Street.

		25 Austin Street to 38 Summer Street. 18
		5
Commence Charact D.D. C.D. Dullis and Co.		02136
<b>Summer Street,</b> B.P., S.B., Public way, from between 688 and 706 East Second Street to 4		Summit Avenue, Bri., Public way, from 1504
Washington Street.	20	Commonwealth Avenue to the Boston and
1 - 249	3	Brookline Boundary Line.
	8	268 - 330 21
	2	10
021	1/5	9
2 - 250	3	4 02146
2 230	6	269 - 309
	1	8
	1/5	9
021		4
252 - 678, 253 - 501	6 1	02146 311 - 341 21
	2	9
	5	9
022	10	4
509 - 655	6	02146
	4 2	*Summit Circle, H.P., Private way, from 64
	5	Summit Street to approximately 195 feet
021		southeasterly. 18
727 - 855	6	16
	5	5 8
	2	02136
021	5	Summit Street, H.P., Public way, from 78
736 - 852	6	Neponset Avenue to the Boston and Milton
,,,,,	7	Boundary Line.
	2	1 - 133, 2 - 132
224	5	16 5
021	21	8
Summer Street, Chsn., Public way, from 16 E	lm	02136
Street to 37 School Street.	2	140 - 160, 141 - 155
	51	17
02129	1	5 8
		02136
Summer Street, H.P., Public way, from		
	18 12	*Sumner Avenue, W.R., Private way, from 25
	8	Cummins Highway to southwesterly. 19
02136	_	5 10
Summer Street, W.R., from 56 Spring Street	to	02131
southeast of 4 Ashland Avenue.	to	
Public way, from 56 Spring Street to 15 Autur	nn	Sumner Park, Dor., Public way, from 83 Sumner
Street.		Street to approximately 192 feet northwesterly.
*Private way, from opposite 15 Autumn Street	to	10 73
	20	, 5
	56	02125
	6	<b>.</b>
02132		*Sumner Place, E.B., Private way, from 383
*Summer Street Court, Chsn., Private wa	av	Sumner Street to southwesterly. 1
from 7 Summer Street to northeasterly.	2	9
	51	02128
	1	
02129		*Sumner Square, Dor., Private way, from 88
		Sumner Street to approximately 170 feet southeasterly

Street

southeasterly.

Street	WdPrec	Dist PWD Zip	Street	Wd Prec	Dist PWD Zip
	63 3			Suncrest Road, H.P., Public way, from 663 Ri Street to approximately 540 feet northweste	
02125				at Baldwin Street.	18 55
Sumner Street, Dor., Public way, from Cottage Street to 76 Stoughton Street.				02126	8
1 - 95	7 10			Sunderland Street, Rox., Public way, from	429
	7 3			Blue Hill Avenue to 624 Warren Street.	12 2 7
4 - 36	02125			02121	10
4 - 30	7 9				
	7			<b>Sunnybank Road,</b> W.R., from 111 Maple Str to northeasterly.	reet
40 - 96	3 02125 13			Public way, from 111 Maple Street approximately 240 feet northeasterly.	to
40 - 70	6			*Private way, from the end of the public way	/ to
	3 3			northeasterly.	20
	02125			6	18 6
Sumner Street, E.B., from 1 New S	treet to			02132	
southeast of 40 Jeffries Street.  Public way, from 1 New Street to approx				<b>Sunnyside Street,</b> H.P., Public way, from Reservation Road to Town Street.	18
250 feet southeast of 40 Jeffries Street. Private way, from the end of the public	way to			5	19 8
southeasterly.				02136	
1 - 333, 66 - 336	1 3			<b>Sunnyside Street,</b> Rox., Public way, from Centre Street to opposite 44 Creighton Street.	
	1 9			Odd Centre Street to opposite 44 Creighton Street.	10
	02128				6
34 - 42	1				6 10
	4 1			02	130
	9			Even	10 9
343 - 561, 344 - 564	02128 1				6
343 - 301, 344 - 304	1			02	10 130
	9			*6	62
	02128			*Sunset Avenue, W.R., Private way, from Wenham Street to southeasterly.	19
Sumner Terrace, Dor., Public way, 1				Weimani Street to southeasterry.	76
Sumner Street to approximately 1 northwesterly.	62 feet 7			02130	2
northwesterry.	10				
7 02125	3			*Sunset Lane, Dor., Private way, from 8 Adams Street to northwesterly.	883 16
Sumner Tunnel, B.P., E.B., from Cross	Street in			3	11 7
Boston Proper to Porter Street in East Bo				02124	/
<b>Note;</b> this tunnel, is under the care, corcustody of the MassDOT.	itroi and			Sunset Street, Rox., Public way, from	188
*Sunapee Lane, W.R., Private way opposite 53 Pleasantdale Road to approx				Hillside Street to 70 Parker Hill Avenue.	10 48
160 feet southeasterly.	20			02120	10
6	15 6			Sunset Hill Path, W.R., Public way, from 1:	
02132				Centre Street to 18 Sunset Hill Road.	20 66
Sun Court Street, B.P., Public way, from					6
Street opposite North Square to oppo North Street.	site 225 3			02131	
norm oncon.	11			Sunset Hill Road, W.R., Public way, from	
02113	1			Montclair Avenue to 410 West Roxb Parkway.	ury 20
02113				•	66

Street	WdPrec	Dist PWD Zip	Street	Wd Prec	Dist PWD Zip
	6				4
02131				96 - 150	02146 21
*Supertest Street, Chsn., Private way, from Rutherford Avenue to approximately 829 southwesterly.	feet 2 71			141 171	13 9 4 02146
02129	1			141 - 161	21 12
<b>Supple Road,</b> Dor., Public way, from 512 Hill Avenue to 94 Columbia Road.	14 34				9 4 02146
02121	3			<b>Sutton Street,</b> Dor., Public way, Morton Street to 48 Woolson Street.	
Surface Artery, B.P. Note; see John F. Fitzgerald Expressway.				02126	54 7
<b>Surrey Street,</b> Bri., from 413 Market Stresouthwest of 1 Foster Street.  Public way, from 413 Market Street to 4 Fosteret.	oster			Swallow Street, S.B., Public way, Street to 137 O Street.	from 138 N 6 82 5
*Private way, from 1 Foster Stree southwesterly.	t to			02127	
1 - 49, 2 - 78	22 3 9 4			*Swan Avenue, E.B., Private wa Leverett Avenue to 10 Palermo Stree	
55 - 97, 86 - 90	2135 22 10			02128  *Swan Court, Dor., Private way	
	9 4 2135			Richmond Street to southeasterly.  3 02124	17 13 7
Surreyhill Lane, W.R., Public way, from Moss Hill Road to 25 Slocum Road.	135 19 26 2			Swan Street, W.R., Public way, 1 Grange Street to 26 Pheasant Street.	
02130				6 02132	6
<b>Susanna Court,</b> H.P., Public way, from 19 Road to approximately 200 feet northwester	ly.			Swift Street, E.B., Public way,	
19	18 58			Saratoga Street to 2 Swift Terrace. Easterly side.	1 11
02136					1 9
Sussex Street, Rox., from 80 Hammond Stresoutheasterly.  Public way, from 80 Hammond Street t Warwick Street.				Westerly side.	02128 1 10
Private way, from 12 Sussex Stree southeasterly.	t to 9 37				1 9 02128
02120	10			Swift Terrace, E.B., Public way, Street near Frankfort Street to ap 250 feet southwesterly at the M.B.T.	proximately
<b>Sutherland Road,</b> Bri., Public way, from Beacon Street at Cleveland Circle to Commonwealth Avenue.	1700			10	1 19
1 - 137	21 14 9			02128 Sycamore Street, W.R., from 175 Flo	orence Street
2 - 86	4 2146 21 15 9			to 68 Kittredge Street.  Public way, from 175 Florence St Poplar Street.	

Street	WdPrec Dist PWD 2	Zip Street	Wd Prec	Dist PWD Zip
*Private way, from 157	Poplar Street to 68			3
Kittredge Street.	r.			3
1 - 17, 2 - 18	18			02125
,	10		Sylvester Road, Dor., Public way, fro	om 710
	5		Gallivan Boulevard to 54 Minot Street.	16
	6		Gumvan Boulevard to 54 Minot Street.	93
	02131			7
21 - 171, 22 - 88	19		02122	,
	10			
	5		Sylvia Street, W.R., Public way, from 5:	
	6		Hills Street to 3288 Washington Street.	11
	02131			66
110 - 204, 175 - 203	19		02120	6
	13		02130	
5 Sym		Symmes Street, W.R., Public way, from 20		
	6		Fairview Street to 57 Walter Street.	20
	02131			45
Sydney Street, Dor., Public	way, from opposite			6
68 Moseley Street to 110 Sav			02131	
1 - 107, 2 - 98	13		Crummhaury Bood Boy Dublic way for	100
•	10		Symphony Road, Rox., Public way, fr	
	3		Hemenway Street to 27 St. Stephen Street Odd	น. 4
	3		Odd	7
	02125			8
100 - 160, 109 - 215	13			10
	8			02115
	3		Even	4
	3			8
160.016	02125			7
162 - 216	13			10
	7			02115

Street	WdPrec	Dist PWD Zip	Street	Wd	Prec Dist PWD	Zip
<b>Taber Street,</b> Rox., Public way, from Harrison Avenue to 22 Warren Street.	1135 8 47			315 - 339, 316 - 348	17 5 4	
02119	10				7 02124	
<b>Tacoma Street,</b> H.P., Public way, from Bradlee Street to 149 Wood Avenue.	n 25 18 85 8			352 - 410, 363 - 451	17 6 4 7	
02136	0			412 - 560	02124 16	
<b>Taft Street,</b> Dor., Public way, from Dorchester Avenue to 16 Pleasant Street.	983 13 83				3 3 7 02124	
02125	3			465 - 573	17	
<b>Tafthill Park</b> , W.R., Public way, from 20 Ta Terrace to approximately 190 feet northwes	terly.				9 4 7	
2	20 56				02124	
02131				*Talbot Place, Dor., Private way, fro Talbot Avenue to northeasterly at the M. Railroad.		
<b>Tafthill Terrace,</b> W.R., Public way, from South Street to approximately 540 northeasterly.				02124	33 7	
02131	6			Tampa Street, Dor., H.P., Public way opposite 564 Cummins Highway to oppo	site 54	
<b>Tai Tung Street,</b> B.P., Public way, from Hudson Street to near 106 Tyler Street.	103 3 82			Seminole Street.	18 65 8	
00111	1			02126		
Talbot Avenue, Dor., Public way, from 870 Hill Avenue at Harvard Street to oppos Norfolk Street and after an interval, from Washington Street to 174 Ashmont Stree opposite 1894 Dorchester Avenue at Pea	site 6 n 618 t and			Tamworth Street, B.P., Public way, fr Boylston Street to La Grange Stree Tremont Street.		
Square. 1 - 141, At Franklin Field.	14 10 4			<b>Tanglewood Road,</b> Dor., Public way, from Washington Street to approximately 18 southwesterly.	35 feet 17	
2 - 100	7 02124 14			3 02124	14 7	
	7 4 7 02124			<b>Tappan Street,</b> W.R., Public way, fro South Street to approximately 454 northeasterly.		
102 - 198, 147 - 195	14 2			02131	6	
	4 7 02124 17			Tarleton Road, W.R., Public way, fi Chesbrough Road to 82 Temple Street. 1 - 13	20	
204 - 292, 215 - 291	5 4 7 02124				13 6 6 02132	
297 - 303, 306 - 312	17 3 4			2 - 36, 17 - 35	20 5 6 6	
(	7 )2124				02132	

Taunton Avenue, H.P., Public way, from opposite 67 Oakcrest Road and 60 Ralston Road	5 02127
to 132 Wood Avenue. 1 - 79, 2 - 94 18	Telford Street, Bri., from 113 Holton Street to
6	1256 Soldiers Field Road.
5	Public way, from 1256 Soldiers Field Road to 355 Western Avenue.
8 02126	*Private way, from 113 Holton Street to 380
81 - 109, 98 - 126	Western Avenue.
5	100 - 124 22
5 8	2 9
8 02126	4
	02135
<b>Taylor Street</b> , B.P., Public way, from 12 Dwight Street to opposite 2 Milford Street.	22
72	5 9
02118	4
	02135
<b>Taylor Street,</b> Dor., Public way, from 478 Neponset Avenue to 5 Rice Street and after an	<b>Temple Place,</b> B.P., Public way, from 141
interval, from the M.B.T.A. Railroad to near 6	Tremont Street to 481 Washington Street. 3
Water Street. 16	82
10 7	02111
02122	
	<b>Temple Street,</b> B.P., Public way, from 128 Cambridge Street to 16 Derne Street. 3
*Taylor Terrace, Dor., Private way, from 46 River Street to southeasterly. 17	61
14	02114
3 7	02114
02126	*Temple Street, Chsn., Private way, from 10
*Tearsen Street, H.P., Private way, from 7 A	Dorrance Street to northwesterly. 2 71
Street to opposite 8 B Street. 18	1
18 5	02129
02136	Temple Street, Dor., Public way, from 146
Tebroc Street, Dor., Public way, from 157	Manchester Street to opposite 46 River Street. 17
Bowdoin Street to 16 Levant Street.	3
Odd 15	02126
5 4	<b>Temple Street,</b> W.R., Public way, from 527
3	Baker Street to 2105 Centre Street and 7 Spring
02122	Street.
Even 15 2	1 - 49, 2 - 56
4	6
3 02122	6 02132
	67 - 271, 68 - 248
Teddy Corcilius Way, W.R., Public way, from 86 Brown Avenue to 57 Johnswood Road. 19	13
10	6
5 2	02132
02131	252 - 350, 279 - 341
Telegraph Street, S.B., Public way, from 220	17
Dorchester Street to 53 Old Harbor Street. 1 - 45, 2 - 38 7	6
5	02132
2	Temple Terrace, W.R., Public way, from 268
5 02127	Perham Street to 341 Temple Street. 20
46 - 68, 47 - 77 7	6 6
4	02132
2	

Templeton Street, Dor.

Street	WdPrec
Note; see Monsignor Patrick J. Lydon Way.	
*Templeton Way, Dor., Private way, from Monsignor Patrick J. Lydon Way northeasterly.	126 to 16 63 7
02124	
Tenean Street, Dor., Public way, from William T. Morrissey Boulevard to northwesterly side of the State Highway after an interval, from the southeasterly side the State Highway at Conley Street to opp 13 Lawley Street.	the and le of
02122	
Tennis Road, Dor., from 101 Almont Stre 1425 Blue Hill Avenue.  Public way, from 1425 Blue Hill Avenue approximately 759 feet northwesterly.  *Private way, from the end of the public was 101 Almont Street.	e to
	7
02126	
<b>Tennyson Street,</b> W.R., Public way, from 18 Grange Street to 76 Woodard Road.  6 02132	20 10 6
Tenor Lane, Rox., Public way, from Rug	~alaa
Street to Whittier Street.	9 47 10
02120	10
<b>Teragram Street,</b> E.B., Public way, from Bayswater Street to between 1159 and Saratoga Street.	1179 1
1 02128	12 9
*Teresa Terrace, H.P., Private way, from Metropolitan Avenue to approximately 280 southwesterly.	
5 02136	8
Chelsea Street at Mystic Terminal to Medford Street.	from 267
Odd	2 2 1
0.	1 2129
Even	2 7
	1
0	1

<b>Terminal Wharf</b> , Chsn., Private way, at the of Terminal Street.	end 2
2/7	11
02129	
<b>Termine Avenue,</b> W.R., Public way, from Cranston Street to 33 Sheridan Street.	24 19 16 2
02130	-
<b>Terrace Street,</b> Rox., Public way, from oppo 38 New Heath Street to near and opposite 1 Tremont Street.	
02120	10
*Terry Way, H.P., Private way, from Cir Avenue to Commonwealth Road.	cuit 18 85 8
02136	
<b>Tesla Street,</b> Dor., Public way, from Edgewater Drive to 578 River Street.	33 18 44 8
02126	
<b>Tetlow Street,</b> Rox., Public way, from Ev Way to 115 Palace Road.	4 10
8 02115	10
*Thacher Court, B.P., Private way, from Thacher Street to northwesterly.	29 3 41 1
02113	1
<b>Thacher Street</b> , B.P., Public way, from 91 No Washington Street to opposite 97 Prince Street	
02113	
<b>Thane Street,</b> Dor., Public way, from 70 Harv Street to 551 Park Street.	rard 17 14 3
02124	
<b>Thatcher Street,</b> H.P., Public way, from Bradlee Street to 986 Hyde Park Avenue. 1 - 37, 2 - 38	18 14
42 - 80, 45 - 81	5 8 136 18 8 5 8 136
V2	

354 Congress Street to 73 Seaport Boulevard. 6

C	41	ra	_
	П	re	

WdPrec	Dist PWD	Zip	Street

Street	WdPrec	Dist PWD Zip	Street	
*Thatcher Terrace, Dor., Private way, Windermere Road to southeasterly.	13 63			
02125	3			
*Thayer Street, B.P., Private way, from Street between Paul Sullivan Way and R Street to 450 Harrison Avenue.				
Thelma Bood Dar Bublia way fro	m 105			
Thelma Road, Dor., Public way, from Neponset Avenue to 42 Train Street.	16 52 7			
TD 1 C( ( D D 11) C	٠.			
<b>Theodore Street,</b> Dor., Public way, from 6 47 Middleton Street to 754 Morton Stree Odd				
Even	02124 14 5 4 7 02124			
<b>Theodore A. Glynn Way</b> , Rox., Publ from 960 Massachusetts Avenue Southampton Street.				
02118	-			
Theodore Parker Road, W.R., Public wa 14 Ardmore Road to 416 Weld Street. 1 - 67, 2 - 100	ay, from			
71 - 165, 106 - 168	7 6 6 02132 20 19 6 6 02132			
Thetford Avenue, Dor., Public way opposite 14 Evans Street to opposite Norfolk Street.				
02124				
<b>Third Avenue,</b> Chsn., Public way, from 6 110 Sixth Street to Ninth Street and interval, from opposite 149 Thirteenth S 75 Sixteenth Street.	after an			

Street	WdPrec	Dist PWD Zip	Street	Wd	Prec Dist PWD
	12				7
02210	5				10 02119
*Thor Terrace, Bri., Private way, from Cambridge Street to southwesterly.	410 21 49			61 - 193, 96 - 194	11 2 7 10
	4				02119
O2134 <b>Thoreau Path</b> , B.P., Public way, from Cl Street between Blossom Street and Martha to opposite 68 William Cardinal O'Connell	Road			*Thornton Terrace, Rox., Private wa 184 Thornton Street to southeasterly.	y, from 11 27 10
02114				*Thrush Street, W.R., Private way, f Heron Street to 15 Willet Street.	rom 66 20
*Thorn Street, B.P., Private way, southwest of East Brookline Street at the r 615 Albany Street to northeast of East C	ear of			6 02132	10 6
Street at the rear of 595 Albany Street 1/2	. 8			<b>Thurlow Street</b> , W.R., Public way, fro Dent Street to 568 La Grange Street.	20 12
02118				6 02132	6
Thorn Street, H.P., from 745 River Streen northeast of Johnray Road.  Public way, from 745 River Streen approximately 250 feet northeasterly.  Private way, from the end of the public way, northeast of Johnray Road.	t to			Thurston Street, E.B., Public way, from 6 8 Barnes Avenue to 57 Bayswater Street. 1 02128 Thwing Street, Rox., Public way, fro	1 12 9
02126	8			Highland Street to approximately 49 northwesterly.	90 feet 11 17
Thorndike Street, B.P., Public way, Harrison Avenue between Melnea Boulevard and Newcomb Street to Washington Street.	from Cass 1946 8 37			02119 <b>Tibbett's Town Way</b> , Chsn., Public wa Essex Street at the rear of 358 Main S 318 Main Street.	10 y, from
Thorndike Street, Bri., Public way, from				02129	1
Commonwealth Avenue to the Boston Brookline Boundary Line.	and 21 39 4			<b>Ticknor Street,</b> S.B., Public way, from Columbia Road to opposite 78 Marine Ro	oad. 7 12
02146				02127	5
<b>Thornley Street,</b> Dor., Public way, from Dorchester Avenue to 62 Pleasant Street.	1075 13 93 3			<b>Tide Street,</b> S.B., Private way, from Dr Avenue to Fid Kennedy Avenue.	y Dock 6 12 5
02125				02210	3
*Thornton Place, Rox., Private way, Thornton Street between Vale Street Valentine Street to southeasterly.				<b>Tilesboro Street,</b> Dor., Public way, from Neponset Avenue to Worrell Str. McMorrow Playground.	
02119	C			02122	
Thornton Street, Rox., Public way, between 16 and 32 Guild Street to oppos Marcella Street.  1 - 59, 2 - 90				<b>Tileston Place,</b> B.P., Private way, from be 11 and 15 Tileston Street to northeasterly 02113	

Zip

WdPrec Dist PWD Zip

Street

Street

Wd

Prec Dist PWD Zip

Street	WdPrec	Dist PWD Zip	Street	Wd	Prec Dist PWD
	75				7
02131	6				10 )2121
<b>Torpie Street,</b> Rox., Public way, from Tremont Street to approximately 111 southwesterly.	feet 10 38			200 - 260	12 6 7 10 02121
02120	10			<b>Tracton Avenue</b> , H.P., from 28 Tileston Str southwesterly.	eet to
<b>Torrey Street,</b> Dor., Public way, from Washington Street to 42 Wentworth Street.				Public way, from 28 Tileston Stree approximately 128 feet southwesterly.  Private way, from the end of the public w	ay to
02124				southwesterly.	18 55
*Toucan Road, W.R., Private way, from St Street to approximately 294 feet northwe and southeasterly.	esterly 20 10			02126	8
6 02132	6			Train Street, Dor., Public way, from Ashmont Street to opposite 14 Victory Road	d.
<b>Tovar Street,</b> Dor., Public way, from op 387 Bowdoin Street to 34 Cameron Street.	15 43 3			1 - 75, 2 - 104	16 5 3 7 )2122
02122				81 - 183, 106 - 180	16
*Tower Street, E.B., Private way, from op 136 Gladstone Street to 162 Orient Avenue					7 3 7 02122
1 02128	9				
<b>Tower Street,</b> W.R., Public way, from 2 Park Avenue at 3724 Washington Streapproximately 1,111 feet southeasterly Forest Hills Cemetery.	eet to at the 11 86			*Transit Street, S.B., Private way, from Dorchester Avenue to approximately 89 westerly.	
02130	2			<b>Trapelo Street,</b> Bri., Public way, from Glenmont Road to 201 Lake Street.	a 21
<b>Town Street,</b> H.P., Public way, from oppose Charles Street to 96 Sunnyside Street.	ite 72 18 19 8			1 - 59, 2 - 16	22 8 9 4
02136  Townsend Street, H.P., Private way, fro				22 - 60	)2135 22 9
Braeburn Road to 31 Hale Street.	18 12 8			(	9 4 02135
02136  Townsend Street, Rox., Public way, fror	n 435			<b>Trask Street,</b> B.P., Public way, from Harrison Avenue to 6 Parmelee Street at the	
Warren Street to 2878 Washington Street. 1 - 75, 2 - 76	11 3			of 659 Massachusetts Avenue.	8 22 1
79 - 117, 80 - 114	7 10 02119 12 8 7 10			O2118  Traveler Street, B.P., Public way, from A Street between East Berkeley Street and H Street to Washington Street between Berkeley Street and William E. Mullins Wa	Ierald East
116 - 198, 121 - 259	12 2			02118	

Zip

Str	eet	WdPrec	Dist PWD Zip	Street	Wd	Prec Dist PWD Zip
<b>Travis Street,</b> Bri., Pub Rena Street to 168 Wes		te 10 22 19 4			552 - 590	1 02116 3 7
02134		4				2
Treadway Road, Dor Savin Hill Avenue to northwest of Doris Stre	o approximately 68	feet 13 93			557 - 647	1 02118 4 1 2
02125		3				1 02118
<b>Trelawney Street</b> , H.I. Blake Street to 30 Orch		18 65 8			592 - 692	9 1 2
02126		o			(55 (92	02118
<b>Tremlett Street,</b> Dor., 17 Waldeck Street to 4	Public way, from opp 82 Washington Street	. 17 34			655 - 683	4 3 2 1
02124		7			685 - 763	02118 4
*Tremont Place, B.F. Beacon Street to sou Burying Ground.					694 - 780, 765 - 781	4 7 1 02118 9
		1			094 - 780, 703 - 781	2
02108						7 1
Tremont Place, Bri., Tremont Street to south		1 86 22 49 4			782 - 920, 783 - 791	02118 9 3
02135		•				7 10
Tremont Street, B.P., R Huntington Avenue to Street.					793 - 921	02118 9 4
Boston Common.		5 3 8				7 10 02118
1 - 129, 2 - 128	0	1 2111 3			922 - 998	9 3 7 10
	0	6 1 1 2108			923 - 1447, 1002 - 1398	02120 9 4
130 - 186, 131 - 1		3				7
		8 2				10 02120
188 - 300	0	1 2111 3			1404 - 1454	10 5 8
		8 2				10 02120
191 - 555, 302 - 4		1 2116 5			1451 - 1617, 1456 - 1542	10 2 8
		1 1				10 02120
500 - 544	0	1 2116 3			1548 - 1634, 1621 - 1637	10 3 8
		7 2				10 02120

Street	WdPrec
<b>Tremont Street,</b> Bri., Public way, from b 618 and 640 Washington Street at Oak Sq the Boston and Newton Boundary Line.	
02135	
Tremont Street, Chsn., Public way, Lowney Way between Bunker Hill Stre Prospect Street to 14 Monument Square.	eet and
1 - 21	2 3 1
2 - 48, 43 - 51	02129 2 4 1
50 - 94, 53 - 89	1 02129 2 2 1
Tours Charact Day Dallis area from 9 C	1 02129
<b>Trent Street,</b> Dor., Public way, from 8 Cl Street to 7 Coleman Street.	15 43 3
02125	
<b>Trenton Street,</b> Chsn., Public way, fr Bartlett Street to 170 Bunker Hill Street.	om 15 2 41 1
Trenton Street, E.B., Public way, from 29 Eagle Street to 325 Meridian Street.	91 East
1 - 157, 2 - 108	1 7 1 9
110 - 160	02128 1 8 1
159 - 247, 192 - 234	9 02128 1 9
	9 02128
<b>Trescott Street,</b> Dor., Public way, from Bakersfield Street to 45 Pleasant Street.	om 58 13 63 3
02125	3

*Trevore Street, W.R., Private way, from 77 De

20

36

6

Soto Road to 74 Edgemere Road.

02132

```
Trident Street, E.B., Public way, from 752
 Bennington Street to between 911 and 935
 Saratoga Street.
                                          13
                                          9
 02128
Trinity Place, B.P., Public way, from St. James
 Avenue between Clarendon Street
 Dartmouth Street to approximately 115 feet
 southeast of 430 Stuart Street.
                                          22
                                          1
 02116
Trinity Terrace, Dor., Public way, from 16
Norwell Street to approximately 300 feet
 southeasterly.
 Note; the island, within Trinity Terrace, is not
 part of the Public way.
                                          24
                                          3
 02121
*Trotter Court, B.P., Private way, from Kendall
 Street near Shawmut Avenue to opposite 59
 Lenox Street.
                                          37
                                          1
 02118
Trull Street, Dor., Public way, from between 14
 and 26 Bellevue Street to 79 Hancock Street.
     Odd
                                          15
                                           1
                                           3
                                           3
                                       02125
     Even
                                          15
                                           4
                                           3
                                           3
                                       02125
Truman Parkway, H.P., from 312 Neponset
 Valley Parkway to the Boston and Milton
 Boundary Line and after an interval, from the
 Boston and Milton Boundary Line near
 Cranmore Road to the Boston and Milton
 Boundary Line near Metropolitan Avenue.
 Note; this parkway, is under the care, control
 and custody of the MassDOT.
     480 - 722, 561 - 605
                                          18
                                          16
                                           5
                                           8
                                       02136
     691 - 783, 726 - 870
                                          18
                                          18
                                           5
                                           8
                                       02136
     890 - 1084, 1065
                                          18
                                          17
                                           5
                                           8
                                       02136
     1233
                                          18
```

Street	WdPrec	Dist PWD Zip	Street	Wd	Prec Dist P	WD Zip
	5				9	
	8 02136				4 )2135	
*Trustman Terrace, E.B., Private way Brandywyne Drive to approximately northwesterly.				<b>Turquoise Way,</b> Rox., Public way, from McGreevey Way to 23A Smith Street.	10 18	
•	13			02120	10	
1 02128	9					
Tucker Street, Dor., Public way, Callender Street to 39 Woodrow Avenu 4 02124				Turtle Pond Parkway, H.P., from the Der Parkway and Enneking Parkway through Stony Brook Reservation to between 1600 1724 River Street at Alvarado Avenue. Note; this is a park road, under the care, co and custody of the D.C.R.	h the O and	
<b>Tuckerman Street,</b> S.B., Public way, Dorchester Street to 19 Middle Street.	from 327			5 02136	8	
Dorchester Street to 19 Middle Street.	52 5			Tuttle Street, Dor., Public way, from 1 Har	tland	
02127				Street to 92 Savin Hill Avenue.	13 10	
<b>Tudor Street,</b> S.B., Public way, from Street to 187 Dorchester Street.	n 157 D			3 02125	3	
95 - 147, 106 - 142	6 2			Twombley Place, Rox., Private way, from Parker Street to northwesterly.	781 10	
	2 5			Tunner Succession normal volumes.	58	
148 - 198, 153 - 197	02127 6			02120	10	
140 - 170, 133 - 177	3 2 5			*Twomey Court, S.B., Private way, opposite 870 East Fifth Street to between	n 874	
202 220 202 221	02127			East Sixth Street and Farragut Road.	6 92	
202 - 230, 203 - 321	7 5			02127	5	
	2 5			02127	) an als	
<b>TA</b> (1) DD D11	02127			Tyler Street, B.P., Public way, from 55 E Street to Oak Street at the rear of 200 Har Avenue.		
<b>Tufts Street,</b> B.P., Public way, from Street to approximately 55 feet northwo				Avenue.	82	
Lincoln Street.	3 82			02111	1	
02111	1			<b>Tyler Street,</b> H.P., Public way, from near Truman Parkway to 137 Washington Street.		
Tufts Street, Chsn., Public way, from 5	5 Bunker			14 - 38	18	
Hill Street at 49 Vine Street to 98	Medford				18 5	
Street.	2 21				8	
	1			15 - 71, 60 - 72	)2136 18	
02129				13 - 71, 60 - 72	17	
<b>Tupelo Street,</b> Rox., Public way, from 1					5	
Street to 27 Savin Street.	12 67				8 )2136	
	3					
02119				<b>Tyndale Street,</b> W.R., Public way, from Guernsey Street to 25 Walworth Street.	11 00	
Turner Street, Bri., Public way, from				1 - 57	20	
281 Faneuil Street to 517 Washington S 1 - 95	treet.				4 5	
	10				6	
	9				2131	
	4 02135			2 - 60	20 2	
2 - 94	22 7				5	

Street	WdPrec Dist PWD Zip	Street	Wd	Prec Dist PWD	Zip
	6			6	
	02131			6	
59 - 133, 62 - 150	20			02131	
	7				

Street	WdPrec	Dist PWD Zip	Street	Wd	Prec Dist PWD Zip
Ufford Street, Dor., Private way, from					9 4
Street to northwesterly.	17 74				02135
02124	7			37 - 115	22 3
Ukraine Way, W.R., Public way, from	opposite				9
76 Hyde Park Avenue to between 3699 a Washington Street.	nd 3841 19			70 116	02135
	76 2			72 - 116	21 13
02131	2				9 4
Undine Road, Bri., Public way, from					02135
Street to 58 Lake Street.	22 89			Union Street, Chsn., Public way, from Street to 116 Main Street.	43 Lynde 2
02135	4				11 1
Union Avenue, W.R., from 183 Green	Street to			02129	1
Washington Street between and opposite Road and Rockvale Circle.	Kenton			Union Wharf, B.P., Private way, f	
Public way, from 183 Green St approximately 794 feet southwesterly (n				Commercial Street to southeasterly.	3 11
Union Avenue).				02109	1
*Private way, from the end of the public Washington Street between and opposite				Union Park Street, B.P., Public way,	
Road and Rockvale Circle.	11 76			Albany Street to 314 Shawmut Avenue. 1 - 27, 2 - 134	. 3
	2			,	7 2
02130					1
*Union Court, Chsn., Private way, fr Main Street to southwesterly.	om 108 2			33 - 121	02118 8
man succe to sound to sound.	11				1 2
02129	1				1 02118
Union Park, B.P., Public way, fr				Unity Court, B.P., Private way, from	
Montgomery Street to 315 Shawmut Ave 1 - 53, 2 - 52	3			Street to northwesterly and northeasterl	y. 3 21
	7 2			02112	1
	1 02118			02113 Unity Street, B.P., Public way, from 2	4 Charter
54	4			Street to 39 Tileston Street.	
	2			Odd	3 2
	1 02118				1 1
Union Square, Bri., at the junction of l				Even	02113
Avenue, Cambridge Street and North Street.	Beacon				1
21/22 2/6	94				1
02134				United Way W.D. Dublic way from I	02113
Union Street, B.P., Public way, fro	om 143			<b>Unity Way,</b> W.R., Public way from E Circle to Beechland Circle.	18
Hanover Street to 6 North Street a				5	11 6
Square.	61			02131	
02108	1			<b>University Bridge</b> , B.P., Cambridge. <b>Note</b> ; see Boston University Bridge.	
Union Street, Bri., Public way, from 56 (	Chestnut			University Road, B.P., Public way, from	
Hill Avenue to 55 Monastery Road. 1 - 31, 2 - 70	21			685 and 785 Commonwealth Avenue to Storrow Memorial Drive.	James J. 21
	11				28

Wd

Prec Dist PWD Zip

	1
02215	
Upcrest Road, Bri., Public way, from 139 Bro	ooks
Street to between 15 and 47 Dunboy Street.	22
	79
	4

02135

Upham Avenue, Dor., Public way, from 12
Hancock Street to near and opposite 14 Mt.
Cushing Terrace. 13
57

02125

Upham's Court, Dor., Private way, from opposite 632 Columbia Road to southeasterly. 7
10
7
02125

**Upland Avenue,** Dor., Public way, from 98 Melville Avenue to opposite 261 Park Street.

1 - 7, 2 - 36 17 3 4 7 02124 9 - 27 16 1 2 7 02124

**Upton Street,** B.P., Public way, from 331 Shawmut Avenue to 590 Tremont Street.

Odd 3
7
2
1
02118
Even 9
1
2
1
02118
02118

*Upton Street, H.P., Private way, from 42
Vernon Street to southeasterly. 18
5
02136

*Utica Place, B.P., Private way, from Utica Street between Beach Street and Kneeland Street to southeasterly.

3
82

02111

Utica Street, B.P., from Tufts Street between Lincoln Street and South Street to approximately 450 feet southwest of 165 Kneeland Street.

Public way, from 105 Beach Street to approximately 450 feet southwest of 165 Kneeland Street.

Van Brunt Street, H.P., Public way, from 62 Cranmore Road to Wakefield Avenue between Badger Road and Needham Road. 18	02132
5 02136	Varney Street, W.R., Public way, from 89 Wachusett Street to 15 Wenham Street. 19 76 2
Vancouver Street, Rox., from 60 Louis Prang	02130
Street to Ward Street between Ponce Way and St. Alphonsus Street. Public way, from 60 Louis Prang Street to opposite 574 Huntington Avenue.	Vassar Street, Dor., Public way, from opposite 75 Norwell Street to 275 Washington Street. 14 24 3
*Private way, from between 574 and 610	02121
Huntington Avenue to Ward Street between Ponce Way and St. Alphonsus Street.  1 - 57, 32 - 58  4  10	Vaughan Avenue, Dor., from 148 Geneva Avenue to opposite 20 Wyola Place. Public way, from 148 Geneva Avenue to 163
8	Devon Street.
10 02120 2 - 30 4 9	*Private way, from opposite 163 Devon Street to opposite 20 Wyola Place. 14
7	02121
10 02120	*Venden Place, Chsn., Private way, from 74 Rutherford Avenue to northwesterly. 2
*Vanderbilt Avenue, H.P., Private way, from 62 Blake Street to 12 Orchard Street. 18	11
65 8	02129
02126	<b>*Venice Street,</b> E.B., Private way, from 268
<b>Van Ness Street,</b> B.P., Public way, from near 176 Ipswich Street to 16 Kilmarnock Street. 5	Maverick Street to northeasterly. 1 21
28 10	02128
02215	Ventura Street, Dor., Public way, from opposite
Van Winkle Street, Dor., from 41 Carruth Street to 2012 Dorchester Avenue.  Public way, from 41 Carruth Street to opposite 81	90 Butler Street to Medway Street at the Neponset River Reservation. 17 13 3
Bushnell Street and after an interval, from a point approximately 774 feet northeast of 2012	02124
Dorchester Avenue at the M.B.T.A. Railroad to 2012 Dorchester Avenue.	Vera Street, Dor., Public way, from 64 Gallivan Boulevard to approximately 309 feet
*Private way, from 81 Bushnell Street to southwesterly at the M.B.T.A. Railroad.	northwesterly. 17
Odd 16	3 7 02124
3	Verdun Street, Dor., Public way, from 62
7 02124	Carruth Street to 424 Gallivan Boulevard. 16
Even 16	11 7
8 3	02124
7 02124	<b>Vermont Street,</b> W.R., Public way, from 421 Baker Street to 236 Corey Street.
Varick Road, W.R., Public way, from opposite 112 Chesbrough Road to 246 Temple Street.	1 - 375, 246 - 290 20 17
Odd 20	6 6
6	02132 2 - 238 20
6 02132	12
Even 20	6 6
13	02132

Street	WdPrec	Dist PWD Zip	Street	Wd	Prec
296 - 336	20 13			02124	
	6 6 02132			Veterans Drive, W.R. Note; see Jewish War Veterans Drive.	
340 - 370	20 17 6 6			Veterans Way, S.B., Public way, from William H. Devine Way to General La Logan Way.	
	02132			02127	5
*Verndale Street, Dor., Private way, Maryknoll Street to approximately northwesterly.				Veterans Memorial Circle, Rox., at the of Dudley Street and Roxbury Street Eliot Square.  Note; it's a safety island.	
02126				Veterans of Foreign Wars Parkway, V	
*Vernon Street, H.P., Private way, f Turtle Pond Parkway to southwest of Street.				opposite 1200 Centre Street to the B Dedham Boundary Line. <b>Note;</b> the portion of the Veterans of Wars Parkway, from opposite 1200 Ce to 255 Spring Street, is under the car	of Foreign ntre Street
02136	Ö			and custody of the D.C.R.  Note; the portion of the Veterans of	_
<b>Vernon Street,</b> Rox., Public way, from 799 Shawmut Avenue to 2275 Wa Street.				Wars Parkway, from 320 Spring Str Boston and Dedham Boundary Line the care, control and custody of the Ma <b>Note</b> ; the portion of the Veterans of Wars Parkway, from 320 Spring Str	e, is under assDOT. of Foreign
02119	10			Boston and Dedham Boundary Line, i of the Blue Star Memorial Highway.	
Verona Street, W.R., Public way, a Carolina Avenue to 72 Child Street.	from 75 11 96 2			1 - 299, 2 - 300	20 6 6 6
02130	2			201 247 202 400	02131
<b>Verrill Street,</b> Dor., Public way, fr Morton Street to 64 Woolson Street.	om 805 14 54 7			301 - 347, 302 - 400	20 19 6 6
02126	,			353 - 523, 402 - 470, within the Brookline.	
Vershire Street, W.R., from 10 Cowing approximately 8 feet southwesterly.  Public way, from 10 Cowing Street.				472 - 500, 525 - 681	20 20 6 6
approximately 40 feet southwest of 57 Street. *Private way, from the end of the public	•			502 - 672	02167 20 20
approximately 8 feet southwesterly.	20 10				6 6
6 02132	6			676 - 1172, 685 - 1181	02132 20 17
*Vesper Street, W.R., Private wa between 3 and 9 Vermont St northwesterly.  6 02132	y, from reet to 20 17 6			1176 - 1400, 1185 - 1303	6 6 02132 20 5 6
Vesta Road, Dor., Public way, from 820 Avenue to between 219 and 239 Harvard	d Street. 14			1309 - 1515, 1430 - 1520	6 02132 20 16
9	43				6

Prec Dist PWD Zip

Wd

Prec Dist PWD Zip

## Viaduct, S.B.

Note; this viaduct, is now called, World Trade Center Avenue.

Vicksburg Street, S.B., Public way, from 485 East First Street to near 576 East Second Street.

25

6

## 02127

Victor Street, Dor., Public way, from 89 Brook Avenue to 21 Dean Street

iue to 21 Dean Street.	
Odd	13
	1
	7
	3
	02125
Even	12
	2
	7
	3
	02125

Victoria Street, Dor., Public way, from 1029 Dorchester Avenue to 38 Pleasant Street. 13 83 3

02125

Victoria Heights Road, H.P., Private way, from American Legion Highway to Farrar Avenue. 18 18 8 02136

Victory Road, Dor., from 396 Adams Street to the Neponset River.

Public way, from 396 Adams Street to 711 William T. Morrissey Boulevard and after an interval, from William T. Morrissey Boulevard to the Sargent William G. Walsh Expressway.

Private way, from the Sargent William G. Walsh Expressway to the Neponset River.

1 - 89	16
	5
	3
	7
	02122
2 - 200, 91 - 229	16
	2
	3
	7
	02122

Vienna Street, E.B., Public way, from opposite 398 Bennington Street to Neptune Road between Bennington Street and Frankfort Street.

10 19

Street	WdPrec	Dist PWD Zip	Street	Wd	Prec	Dist PWD	Zi
23 - 49	8 3 7 10			Violet Street, Dor., Public way, from Crossman Street to opposite 195 Delhi Street			
Vineland Street, Bri., Public way, from M Street between Guest Street and North Be Street to opposite 286 North Beacon Street.	acon			02126  Virgil Road, W.R., Public way, from 520 Grange Street to approximately 332 southwesterly.  6 02132			
Vining Street, Rox., Public way, from 52 Fr. Street to approximately 180 feet southwest of Fenwood Road.  1 - 35, 16 - 36				Virginia Street, Dor., Public way, from oppo 52 Bird Street to 747 Dudley Street.  02125  Visconti Road, EB. Note; see George R. Visconti Road.	site 13 57 3		
2 - 12	10 3 8 10 2115			Vista Street, W.R., Public way, from oppo 107 Augustus Avenue to opposite 12 Malve Road.			
Vinson Street, Dor., Public way, from Geneva Avenue to 263 Park Street.	495 16 13 7			Vogel Street, W.R., Public way, from Crosstown Avenue to 36 Fairlane Road.	20 15		
Vinton Street, S.B., Public way, from Dorchester Street to 96 Preble Street near Old Colony Avenue.  02127				6 02132  Von Hillern Street, Dor., Public way, fi between 690 and 749 Dorchester Avenue approximately 619 feet southwest of Loc Street.	to		
Violante Street, Dor., from 577A River Street 36 Rockdale Street. Public way, from 577A River Street to Rockdale Street. *Private way, from 19 Violante Street northeasterly.	36			Vose Avenue, H.P., Public way, from 98 Bea Street to between 490 and 570 Truman Parky and after an interval, from between and oppo 490 and 570 Truman Parkway to Erie Street.	3 con way site		
02126				02136			

## W,X,Y and Z

Prec Dist PWD Zip

Walank Charak Dan Baldia anna Garan annaita	
Wabash Street, Dor., Public way, from opposite 8 Elene Street to 23 Prairie Street. 18	7 02124
35	
7	Wait Street, Rox., Public way, from 764
02126	Huntington Avenue to between 28 and 73
Wabeno Street, Rox., Public way, from 35	Sachem Street. 1 - 35, 2 - 50 10
Waumbeck Street to 30 Wyoming Street. 12	3
27	8
10	10
02121	02120
Wabon Street, Rox., Public way, from opposite	37 - 63, 56 - 68
19 Wabeno Street to 501 Warren Street. 12	4 8
27	10
10	02120
02121	WILE TO DIE
Wachusett Street, H.P., Public way, from 720	Wakefield Avenue, H.P., Public way, from near 1024 Truman Parkway to 168 Washington Street
River Street to approximately 908 feet	at Needham Road. 18
southeasterly at the Neponset River Reservation.	17
18	5
5 58	02136
02126	Wakullah Street, Rox., Public way, from 79 Dale
	Street to opposite 49 Rockland Street. 12
Wachusett Street, W.R., Public way, from 90	37
Florian Street to 63 Weld Hill Street.	10
1 - 243, 2 - 210 19 7	02119
6	Walbridge Street, Bri., Public way, from 1340
2	Commonwealth Avenue to the Boston and
02130	Brookline Boundary Line. 21
214 - 302, 251 - 309	89
12	4
6 2	02134
02130	Waldeck Street, Dor., Public way, from 481
	Geneva Avenue at Tonawanda Street to 40
Wade Street, Bri., Public way, from 2018	Melville Avenue.
Commonwealth Avenue to approximately 661 feet southwesterly at Chestnut Hill Park. 21	1 - 55, 2 - 62 17
16	4
9 4	7
02135	02124
*************	59 - 101, 64 - 92
*Wadleigh Place, S.B., Private way, from near 5	2
Ellery Street to westerly. 7 62	4 7
5	02124
02127	
W. J. and Charles Dai Dallis and Com. 52	Waldemar Avenue, E.B., from 1 Orient Avenue
<b>Wadsworth Street,</b> Bri., Public way, from 52 Pratt Street to approximately 73 feet southeast of	opposite 7 Walley Street to opposite 440 William F. McClellan Highway.
9 Hartley Terrace. 21	Public way, from 1 Orient Avenue opposite 7
49	Walley Street to opposite 440 William F.
4	McClellan Highway.
02134	*Private way, from 17 Waldemar Avenue to
Wainwright Street, Dor., Public way, from 91	approximately 283 feet southeasterly at Walley
Centre Street to 90 Welles Avenue.	Street. 1
1 - 15 17	14
6	1 9
4	02128
7 02124	Walden Street, Rox., Public way, from 315
2 - 54, 17 - 51 16	Centre Street to 178 Heath Street. 10
3	66
3	02130
	02130

Hill Avenue to 98 Talbot Avenue.	
1 - 121, 2 - 48, 82 - 114	14
	7
	4
	3
	02124
52 - 78	14
	2
	4
	2

Walford Way, Chsn., Public way, from 74 Decatur Street to 41 Corey Street and after and interval, from 45 Tufts Street to 33 Polk Street.

> 24 11

02124

02129

Walker Street, Chsn., Public way, from 315 Main Street to 19 Wall Street.

1 - 57, 2 - 52	2
	6
	1
	1
	02129
56 - 64	2
	5
	1
	1
	02129

Walk Hill Street, Dor., W.R., Public way, from 138 Hyde Park Avenue to 1351 Blue Hill Avenue.

1 - 249, 2 - 250	19
	7
	6
	2
	02130
251 - 549	18
	7

	5
	2/7
	02131
252 - 730	14
	8
	4
	2/7
	02126
559 - 731	18
	3
	5
	7
	02126

Prec Dist PWD Zip

Wd

Wall Street, Chsn., Public way, from Sullivan Street between Bunker Hill Street and Russell Street to opposite 64 Walker Street.

1 - 19, 2 - 18	2
	6
	1
	1
	02129
20 - 32, 21 - 31	2
	5
	1
	1
	02129

Wallace Court, Chsn., Private way, from 1 Monument Square and 67 Winthrop Street to southeasterly. 2 31 1

02129

*Wallace Park, W.R., Private way, from opposite 102 Bourne Street to southwesterly. 19 12 2 02130

Walley Street, E.B., from 1150 Bennington Street to the Boston and Revere Boundary Line. Public way, from 1150 Bennington Street to 5 Waldemar Avenue.

*Private way, from 5 Waldemar Avenue to the Boston and Revere Boundary Line.

Odd	1
	14
	1
	9
	02128
Even	1
	13
	1
	9
	02128

Wallingford Road, Bri., Public way, from 80 Chestnut Hill Avenue to 1767 Commonwealth Avenue. 2.1 13 4 02135

Walnut Avenue, Rox., W.R., Public way, from 64 Sigourney Street at Peter Parley Road to opposite 196 Warren Street.

Street	WdPrec	Dist PWD Zip	Street	Wd	Prec Dist PWD	) Zip
1 - 25, 2 - 78	12 1			Walnut Park, Rox., Public way, fi Walnut Avenue to 3050 Washington Str		
	7			Odd	11	
	10 02119				5 7	
27 - 215, 80 - 148	12				10	
	3				02119	
	7 10			Even	11 3	
	02119				7	
150 - 158, 212 - 264	12				10	
	5 7				02119	
	10			*Walnut Road, W.R., Private way,		
164 200	02119			Chestnut Road to near and opposite 1		
164 - 208	12 3			Road.	20 15	
	7			6	6	
	10			02132		
221 - 359	02119 11			Walnut Street, B.P., Public way, from 3	7 Beacon	
221 - 339	3			Street to opposite 63 Mt. Vernon Street.	5	
	7				38 1	
	10 02119			02108	1	
270 - 390	12			Walnut Street, Dor., Public way, from	onnosite	
	8			26 Ericsson Street to Franklin Street an		
	7 2/10			interval, from Rice Street and Woodwo		
	02119			to 1154 William T. Morrissey Bou Neponset Circle.	levard at 16	
361 - 451	11			reponset enere.	10	
	5 7			3	7	
	2/10			02122		
453 - 495	02119			Walnut Street, H.P., Public way, from		
	11			Avenue to Second New Way.	18 18	
	5 7			5	8	
	2/10			02136		
From Conver Street to Signiffer	02130			Walnut Street, W.R., Private way, from	35 Belle	
From Seaver Street to Sigourne south side only.	12			Avenue to 68 Ledge Hill Road.	20	
,	7			6	16 6	
	7 2			02132	Ü	
	02130			Walsh Memorial Expressway, Dor.		
****				Note; see Sargent William G	. Walsh	
*Walnut Court, Dor., Private way, Walnut Street to southeasterly.	170m 123			Expressway.		
wallat street to southeasterry.	10			Walter Street, H.P., Public way, from 11		
3	7			Street to approximately 100 feet souther Pierce Street.	ast of 49	
02122				1 - 45, 2 - 30	18	
*Walnut Court, Rox., Private way,	from 94				13	
Walnut Avenue to southeasterly.	12				5 8	
	37 10				02136	
02119	10			54	18	
Walnut Entrance, W.R., from oppo	osite 427				15 5	
Walnut Avenue and School Street to					8	
Road and Playstead Road, within Frank					02136	
<b>Note;</b> this entrance, into Franklin Park the care, control and custody of th				Walter Street, W.R., Public way, fro	om 1200	
Parks and Recreation Department.	12			Centre Street to 873 South Street.	20	
	77			1 - 139, 66 - 182	20 4	
02130	2				5	

Street	WdPrec	Dist PWD Zip	Street	Wd	Prec Dist PW	D Zip
	6 02131				10 02120	
2 - 60	20 1			70 - 176	10 1	
	5				8	
	6 02131				10 02120	
163 - 182	19			141 - 175	4	
	2 6				10 7	
	2/6				10	
200 - 280	02131 20				02120	
	1 5			Ward Street, S.B., from 362 Dorchester southerly.	Street to	
	2/6 02131			Public way, from 362 Dorchester Sopposite 59 Preble Street.	Street to	
Waltham Street, B.P., Public way, fi Tremont Street to 100 Union Park Street				*Private way, from 59 Preble Street to so		
Tremont Succe to 100 Omon Lark Succ	72				76 25	
02118	1				25	
Walton Street, Dor., Public way, from 1	7 Harlay			02127		
Street to 690 Washington Street.	17			Wardman Road, Rox., Public way, Walnut Park to 71 Westminster Avenue.		
	94 7			wanta Fark to / F Westimister Twende.	37	
02124	,			02119	10	
Walworth Street, W.R., Public way, f South Street to 4525 Washington Street				Ware Street, Dor., Public way, from op Rill Street to 26 Trull Street.	posite 42 15	
Street. 1 - 11, 2 - 18	20				43	
	4 5			02125	3	
15 - 105, 24 - 106	6 02131 20 2			Wareham Street, B.P., Public way, f Albany Street to 618 Harrison Av Malden Street.		
	5			02110	1	
	6 02131			02118	1.40	
111 - 231, 112 - 232	20 9			Warner Street, Dor., Public way, fi Harvard Street to opposite 636 West Par		
	5 6			2	43	
	02131			02124		
*Warbler Way, W.R., Private way, from Main Street to approximately 386 feet n	ortherly. 14			Warren Avenue, B.P., Public way, from Street between Gray Street and Tremo to 430 Columbus Avenue at Columbus St	ont Street Square.	
4	87			1 - 63, 2 - 58	5 1	
02126					2	
*Ward Court, S.B., Private way, from	28 Ward				1 02116	
Street to northeasterly.	7 62			65 - 163, 68 - 168	4	
	5				1 2	
02127					1	
Ward Street, Rox., Public way, from Parker Street to St. Alphonsus St.				165 - 207, 172 - 210	02116 4	
Huntington Avenue.	oueet at				3	
55 - 139	4				2 1	
	9 7				02116	

Street	WdPrec	Dist PWD Zip	Street	Wd	Prec Dist PWD Zip	)
Warren Avenue, Chsn., Public Constitution Road to Paul Revere Par Note; this street, is under the North Street Bridge.	k.			2 - 60	10 02119 8 4 7	
02129	1				02119	
Warren Avenue, H.P., Public way Prospect Street to approximately northwest of Truman Parkway at th River.	250 feet e Neponset 18 16			63 - 299, 64 - 264 268 - 370	12 1 7 10 02119 12	
5 02136	8				4 7	
*Warren Park, H.P., Private way, Warren Avenue to approximately northeasterly.				303 - 417	10 02119 12 5 7	
02136					02119	
Warren Place, Rox., Public way, f Place to 88 Warren Street.	rom Pevear 12 17 10			372 - 432, 421 - 433	12 6 7 10	
02119				434 - 524	02119 12	
<b>Warren Square,</b> B.P., at the junction Street, Market Street and Merrimac Street,				131 321	6 7 10	
02114	1			435 - 443	02121 12	
Warren Square, Rox. Note; see Joseph Warren Square.					2 7 10	
*Warren Square, W.R., Private wa Green Street to 36 Green Street.	19 66 2			445 - 663, 528 - 648	02119 12 2 7	
02130	2				10 02121	
Warren Street, Bri., Public way, fro 715 Cambridge Street to 1443 Con Avenue.				Warrenton Place, B.P., Public Charles Street South to near Street.	way, from 78	
02135	7			02116	1	
Warren Street, Chsn., Public Constitution Road to Church Con Thompson Square.  1 - 45, 2 - 110				Warrenton Street, B.P., Public of Stuart Street to Warrenton Place. 1 - 43, 2 - 48	way, from 100 3 8 2	
53 - 109	02129 2 3 1			50 - 112, 51 - 113	1 02116 5 1 2	
	02129			Wound Stuart Day Delli-	02116	
Warren Street, Rox., Public way, fro Hill Avenue to opposite 2235 Washin 1 - 61				Warwick Street, Rox., Public Hammond Street to 85 Windsor St 1 - 59, 2 - 48	9 3	
	7				7	

Street	WdPrec	Dist PWD Zip	Street	Wd	Prec Dist PWD	Zip
50 - 140, 61 - 139	10 02120 9 4 7 10 02120			1595 - 1747	2 1/10 02118 9 2 7	
<b>Washburn Street,</b> S.B., Public way, from Boston Street to opposite 6 Howell Street	om 106 :. 7 82			1759 - 2031	02118 9 3 7	
02125	5				10 02118	
*Washington Place, Chsn., Private way, Washington Street to northeasterly.	from 39 2 11 1			1800 - 1998	8 3 7 10	
02129	1			2000 - 2030	02118 8	
Washington Street, B.P., Rox., W.R., Pub from 1 Court Street and 1 State Street Boston and Dedham Boundary Line.  Note; there is a portion of Washington from Arborway at Morton Street to 1 Hy Avenue at Tower Street. This portion was	Street, de Park			2037 - 2193	3 7 10 02119 9 4	
the original location of Washington Street to its relocation in the "1980's", due construction of the new Forest Hills M Railroad Station. This portion of Was Street, is still a public way.  1 - 125, 2 - 192, 210 - 426	et, prior to the I.B.T.A.			2038 - 2224	7 10 02119 8 4 7 10 02119	
194 - 208	1 02108 3 6			2201 - 2387, 2260 - 2380, 2397 2600 - 2698		
432 - 950, 443 - 949	1 02109 3 8 2			2400 - 2584	02119 12 1 7 10	
951 - 1129, 952 - 1130	1 02111 3 8			2700 - 2816, 2709 - 2923	02119 11 2 7 10	
1134 - 1370, 1135 - 1429	2 1 02118 3 7			2818 - 3044	02119 11 3 7	
1384 - 1526	2 1 02118 8 1			2935 - 3123	10 02119 11 4 6	
1433 - 1585	2 1 02118 9 1			3050 - 3122	2/10 02119 11 5 7	
1528 - 1788	2 1 02118 8 2			3124 - 3248	2 02119 11 5 7	

Street	WdPrec	Dist PWD Zip	Street	Wd	Prec Dist P	WD Zip
	2			4645 - 4699	20	
	02130				3	
3125 - 3159	11 4				6 6	
	6				02131	
	2/10			4701 - 4995	20	
2162 2240 2252 2214	02130 11				3 6	
3163 - 3349, 3252 - 3314	6				6	
	7				02132	
	2 02130			4702 - 4772	18 11	
3316 - 3490, 3355 - 3489	11				5	
,	7				6	
	7 2			4786 - 5200, 5001 - 5169, 5201	02132	
	02130			5206 - 5342	20	
3492 - 3724, 3493 - 3651	11				15	
	8 6				6 6	
	2				02132	
	02130					
3731 - 3799, 3742 - 3798	19 7					
	6				0 4	
	2			Washington Street, Bri., Public way, Boston and Brookline Boundary Lin	from the	
3801 - 3931, 3802 - 3936	02130 19			Boston and Newton Boundary Line.	ic to the	
3601 - 3731, 3602 - 3730	7			1 - 65	21	
	6				10 9	
	2 02131				4	
3935 - 4143, 3940 - 4062	19			2 40	02146	
	11			2 - 48	21 12	
	5 2				9	
	02131				4	
4070 - 4210	19			67 - 123, 84 - 108	02146 21	
	13 5			,	10	
	2				9 4	
4151 - 4379	02131 20				02135	
4131 - 43/9	20			116 - 198	21	
	5				11 9	
	2/6 02131				4	
4228 - 4250	19			125 227	02135	
	10			125 - 287	21 9	
	5 6				9	
	02131				4 02135	
4256 - 4550	18 10			200 - 394, 301 - 431	22	
	5				3	
	6				9 4	
4387 - 4635	02131 20				02135	
4367 - 4033	9			398 - 434	22	
	5				9 9	
	6 02131				4	
4552 - 4700	18			427 517 420 524	02135	
	11			437 - 517, 438 - 524	22 10	
	5 6				9	
	02131				4	
					02135	

Street	WdPrec	Dist PWD Zip	Street	Wd	Prec Dist PW	D Zip
521 - 605, 526 - 606A	22 7			609 - 801	17	
	9				8 3	
	4 02135				7 02124	
608 - 724	22			680 - 798	17	
	4 9				9 4	
	4 02135				7 02124	
637 - 733	22			800 - 848	17	
	13 9				11 4	
	4				7	
W. I. A. G. A. Cl. D. II.	02135			803 - 849	02124 17	
Washington Street, Chsn., Public w Austin Street at New Rutherford Aver					10 3	
Harvard Street.	2 11				7	
	1			850 - 1022, 851 - 1041	02124 17	
02129				1022, 001 1011	4	
<b>Washington Street,</b> Dor., Rox., Public vnear 1239 Adams Street and 2297 D	way, from orchester				3 7	
Avenue at Pierce Square to 480 I				1028 - 1172, 1043 - 1089	02124 17	
Avenue. 1 - 115, 2 - 98	14			1026 - 1172, 1043 - 1069	13	
	3 4				3 7	
	3			1102 1101	02124	
119 - 139	02121 14			1103 - 1181	17 14	
	6				3 7	
	4 3				02124	
120 - 340, 143 - 183	02121 14			Washington Street, H.P., Public way		
120 - 540, 145 - 165	4			Neponset Avenue to Wakefield A Needham Road.	Avenue at 18	
	4 3			5	17	
185 - 345	02121 14			5 02136	8	
183 - 343	2			Washington Street Place, H.P., Public		
	4 3			148 Washington Street to approxim feet southeasterly.	nately 483 18	
246 450 247 457	02121				17	
346 - 450, 347 - 457	17 1			5 02136	8	
	4 3			Water Street, B.P., Public way, from	33 Broad	
464 505 469 549	02124			Street to 268 Washington Street.	3 61	
461 - 585, 462 - 518	17 3			00100	1	
	4 7			02109		
	02124			Water Street, Dor., Public way, from Street to Taylor Street opposite Pope	John Paul	
524 - 672	17 6			II Park.	16 10	
	4			3	7	
	7 02124			02122		
587 - 607	17 5			Waterloo Street, H.P., Public way, from Neponset Valley Parkway to 70 Readv	n near 131 ille Street.	
	4				18 58	
	7 02124			20	38	
				02136		

Street	WdPrec	Dist PWD Zip	Street	Wd	Prec Dist PWD	Zip
Waterlow Street, Dor., Public way, from Harvard Street to 85 Harvard Street.	14 24			Wayburn Road, W.R., Public way, from Eastland Road to 68 Eastland Road.	19 76	
02121	3			02130	2	
Waterman Road, W.R., Public way, from 167 Bourne Street to 108 Neponset Avenue.				Wayland Street, Dor., Rox., Public way, from Dacia Street to between 151 and 167 Magn Street.	olia	
6 02131	2			1 - 77, 2 - 72	13	
*Waterside Avenue, S.B., Private way, from Pier Boulevard to Marina Park Drive.	6 12			02 74 - 120, 81 - 121	7 3 125 13	
02210	5				1 7 3	
Waumbeck Street, Rox., Public way, from	131			02	125	
Crawford Street to 517 Warren Street. 1 - 93	12 2 7 10			*Waymount Street, Rox., Private way, fi opposite 125 Parker Hill Avenue to Sach Street at Iroquois Street.		
	2121			02120	10	
2 - 50	12 9 7 10			Wayne Street, Rox., Public way, from 545 E Hill Avenue to 92 Maple Street.	Blue 12 77	
0 56 - 116, 97 - 115	2121 12			02121	10	
	8 7 10 2121			Weaver Court, Rox., Public way, from Wea Way to approximately 108 feet northerly.	11 27	
Wave Avenue, Dor., Public way, from 361 Still Avenue to approximately 146 northeasterly.				Weaver Way, Rox., from Academy Road Ritchie Street between Marcella Street Slayton Way. Public way, from Academy Road approximately 143 feet east of Weaver Court.	and to	
Waverly Road, W.R., Private way, from 9 C. Lane to opposite 2383 Centre Street.	20 56 6			*Private way, from the end of the public way Ritchie Street between Marcella Street Slayton Way.	to and 11	
02132					27 10	
Waverly Street, Bri., Public way, from 12 M. Birmingham Parkway to 420 We Avenue.				02119  Webb Park, S.B., Public way, from 531 I Sixth Street to approximately 123 feet southe		
02135					23	
Waverly Street, Rox., Public way, from 139 Hill Avenue to 270 Warren Street at Cope Street.				02127  Webber Street, Rox., Public way, from Albany Street to approximately 355 northwesterly.	feet 8	
02119					47 1	
*Way Street, H.P., Private way, from 14 Day Street to 1172 River Street. 5 02136	vison 18 13 8			Webley Street, Bri., Public way, from Armington Street to approximately 256 southeasterly at the Stanley A. Rir Playground.	feet	

Street	WdPrec	Dist PWD Zip	Street	Wd	Prec Dist PWD	Zip
Odd	21 7 9			Wedgewood Road, W.R., Public way, f opposite 55 Buchanan Road to 123 Weld Stre		
	4			6	66	
Even	02134			02131		
	6 9 4 02134			*Wedmore Street, Dor., Private way, from Savin Hill Avenue to northeasterly.	265 13 10 3	
*Webster Avenue, E.B., Private way, Sumner Street to 138 Webster Street.	from 349 1 11			02125  Weeks Avenue, W.R., Public way, from		
02128	9			Alpheus Road to opposite 15 Grew Hill Road 22 02131		
<b>Webster Place,</b> B.P., Private way, from Street to northeasterly.	16 Fleet 3 11			Weitz Street, Bri., Public way, from 15 Bay Street to 149 Franklin Street.	22 19	
02113				02134	4	
Webster Place, E.B., Private way, Webster Street to southeasterly.	from 255 1 11 9			Weld Avenue, W.R., Public way, from 1 Columbus Avenue to between 73 and 85 Sch Street.	11	
02128					57	
Webster Square, B.P. Note; see Daniel Webster Square.				2/10 02119		
<b>Webster Square,</b> H.P., at the junction Street and Webster Street.	18 13			Weld Street, W.R., Public way, from 265 Co Street to near 184 Walter Street. 1 - 89, 18 - 90	20	
5 02136	8				1 5	
Webster Street, E.B., Public way, Sumner Street to approximately northwest of 24 Orleans Street. 1 - 119, 2 - 124	90 feet 1			2 - 16	6 131 20 4 5	
123 - 295, 126 - 280	3 1 9 02128 1			99 - 327, 100 - 328	6 131 20 6 6	
	1 9 02128			337 - 505, 338 - 534	6 131 20 19	
<b>Webster Street,</b> H.P., Public way, f Hyde Park Avenue to 1117 River Stree					6 6 132	
5 02136	8			511 - 651, 538 - 566, 604 - 650	20 20	
Webster Street, W.R., Private way, Moville Street to 223 Spring Street.	20 56			02 570 - 598	6 6 132 20	
02132	6				18 6	
*Wedgemere Road, W.R., Private v 2300 Centre Street to approximately				02	6 132	
southeasterly.	20 56 6			Weld Hill Street, W.R., Public way, from Hyde Park Avenue to approximately 200 southeast of Wachusett Street at Forest F	feet	
02132				Cemetery.		

Street	WdPrec	Dist PWD Zip	Street	Wd	Prec Dist PWD	Zip
Odd	19 7				1 02118	
Even	6 2 02130 11 8			Wellington Hill Footway, Dor., Public way, 626 Walk Hill Street to 62 Wellingtor Street.	1 Hill 14 84	
	6 2 02130			02126  Wellington Hill Street, Dor., Public way,		
Weldon Street, Rox., Public way, 1 Holborn Street to opposite 26 Quincy St				opposite 1292 Blue Hill Avenue to 663 M Street. 1 - 19, 71 - 159, 118 - 160	forton 14 14	
02121	10				4 7	
Well Street, B.P., Public way, from Street between Broad Street and India Wharf Street.				2 - 116, 25 - 61	02126 14 8 4 7	
02110					02126	
Welland Road, W.R., Public way, Sanborn Avenue to 146 Temple Street.	20 13 6			*Wellsmere Park, W.R., Private way, fro Wellsmere Road to northeasterly.	om 88 18 10 6	
02132  Welles Avenue, Dor., Public way, fro	ım 1759			02131		
Dorchester Avenue to 670 Washington S 1 - 81				Wellsmere Road, W.R., Public way, from Kittredge Street to 188 Roslindale Avenu 140 Walworth Street. 1 - 49, 2 - 50		
2 - 74	02124 17 6 4 7			53 - 115, 54 - 110	6 02131 18 10 5	
82 - 168, 85 - 167	02124 16				6 02131	
	3 3 7 02124			Wellsmere Terrace, W.R., Public way, from Wellsmere Road to approximately 222 northeasterly.	2 feet 18	
Wellesley Park, Dor., Public way, Melville Avenue to 280 Park Street.	17 34			5 02131	10 6	
02124	7			Welton Road, W.R., Public way, from 50 Grange Street to approximately 250 southwesterly.	feet 20	
*Wellington Place, Chsn., Private way, St. Martin Street to northwesterly.	71 1			6 02132	13 6	
02129  Wellington Street, B.P., Public wa	y, from			*Wendell Place, S.B., Private way, fro Preble Street to southeasterly.	m 69 7 62	
Claremont Street to 559 Columbus Aver Odd	4			02127	5	
	4 7 1 02118			Wendell Street, B.P., Public way, from Batterymarch Street to 107 Broad Street.	m 76 3 61	
Even	9 2 7			02110	1	

Mesley Street, Chsn., Public way, from 2 Pearl
Street to 41 Sullivan Street.

2
61
02129

West Boundary Road, H.P., W.R., from 322

Turtle Pond Parkway to 4988 Washington Street. **Note:** this is a park road, under the care, control

Street	WdPrec	Dist PWD Zip	Street	Wd	Prec Dist PWD	Zip
02132	6			49 - 147, 50 - 146	9 1	
West Boundary Road, W.R., Public way,	from				2	
opposite 4975 Washington Street	to				1 02118	
approximately 3,500 feet southeasterly.	20 36			151 - 191	4	
	6				1 2	
02132					1	
Westbourne Street, W.R., Public way, opposite 353 Cornell Street to 732				152 - 206, 193 - 205	02118 4	
Roxbury Parkway.				,	3	
Odd	20 9				2	
	5				02118	
	6 02131			West Canton Street, B.P., Public wa	y, from	
Even	20			Carleton Street to 627 Tremont Street. 136 - 170, 137 - 205	4	
	8 5			,	1	
	6				2 1	
	02131				02118	
Westbourne Terrace, Bri., Public way, from Corey Road to the Boston and Broom				172 - 206	4 3	
Boundary Line.	21				2	
9	10 4				1 02118	
02146	4			207 - 245, 208 - 240	4	
West Broadway, S.B., Public way, from be	tween				2 2	
100 and 150 Dorchester Avenue to betwe and 100 Dorchester Street.	en 81				1	
1 - 223, 2 - 296	6				02118	
	1 2			West Cedar Street, B.P., Public wa opposite 326 Cambridge Street at Charles		
	5			to 57 Chestnut Street.		
227 - 299	02127 6			1 - 3, 2 - 114	5 5	
221 233	2				8	
	2 5				02108	
	02127			5 - 31	5 3	
300 - 414, 301 - 415	6 3				8	
	2				1 02108	
	5 02127			33 - 115	5	
416 - 486, 417 - 479	6				4 8	
	4 2				1	
	5				02114	
	02127			Westchester Road, W.R., Public way, from Centre Street to approximately 3-		
<b>Westbrook Street,</b> E.B., from 863 San Street to southeasterly.	_			northwest of Calvin Road.	19	
Public way, from 863 Saratoga Street to Bennington Street.	700				22 2	
*Private way, from 709 Bennington Street	eet to			02130		
southeasterly.	1			West Concord Street, B.P., Public way, f Tremont Street to 1631 Washington Street		
11/12/13	19			and the second s	27	
02128				02118	1	
West Brookline Street, B.P., Public way,	from			Westcott Street, Dor., Public way, fro	om 192	
opposite 189 Warren Avenue to 11 Agu Street and after an interval, from San Juan				Talbot Avenue to 622 West Park Street.	14 24	
to 1525 Washington Street.	Succi					

WdPrec Dist PWD Zip Street

Street

Wd

Prec Dist PWD Zip

Street	WdPrec	Dist PWD Zip	Street	Wd	Prec Dist PWD	Zip
	2 5 02127			West Haven Street, B.P., Private way, 1 Newland Street between Rutland Street West Newton Street to the rear of 684 Tree Street.	and	
Westford Place, Bri., Private way, f Westford Street to southwesterly.	rom 23 22 29				12 1	
02134	4			02118		
Westford Street, Bri., Public way, from 6 9 Raymond Street to 32 Raymond Street.	22 29			*West Hill Place, B.P., Private way, from Charles Street to between 22 and Embankment Road.		
02134	4			02114	1	
				West Howell Street, Dor., Public way, from Boston Street to approximately 351 northwesterly.		
				02125	J	
West Fourth Street, B.P., S.B., Public wa Albany Street between Frontage Road				Westinghouse Plaza, H.P., Private way, from Neponset Valley Parkway to Readville Stree		
Broadway Bridge to B Street betwee Street and Silver Street and after an from 221 D Street to 119 Dorchester Street	interval,			5 02136	8	
1 - 177, 2 - 178	6 1 2			Westland Avenue, Rox., Public way, from Hemenway Street to near 301 Massachu Avenue at St. Stephen Street.		
	5			Avenue at St. Stephen Street.	78	
308 - 402, 309 - 403	02127			02115	10	
409 - 461	3 2 5 02127 7 4 2			Westland Entrance, Rox., from opposite Fenway to opposite 86 Hemenway Street Westland Avenue.  Note; this is a park road, under the care, country and custody of the Boston Parks and Recreat Department.	et at ntrol	
	5 02127				10	
410 - 462	6 4			02115	0	
From Albany Street to Dorchester A	2 5 02127			West Main Street, W.R., Public way, sopposite 520 Harvard Street and 1 Morton S to approximately 1,260 feet southwesterly.		
8	1 2			02124	/	
	5 02118			West Milton Place, H.P., Private way, from West Milton Street to northeasterly.	n 52 18 20	
*Westgate Road, W.R., Private was opposite 42 Bryon Road within the T	own of			5 02136	8	
Newton to approximately 1,400 southeasterly.  6 02132	20 20 6			West Milton Street, H.P., Public way, Sprague Street near 59 Milton Street and Readville street to the Boston and Ded Boundary Line.	174 Iham 18 20	
Westglow Street, Dor., Public way, fr Adams Street to approximately 98 feet n of 30 Frost Avenue.				5 02136 Wastminster Avenue Roy Public way t	8 from	
02122	73 7			Westminster Avenue, Rox., Public way, the between and opposite 310 and 340 Was Avenue to 3012 Washington Street.		
02122					37	

Street	WdPrec	Dist PWD Zip	Street	Wd	Prec Dist	t PWD Zip
02110	10				4	
02119	C				7 02126	
Westminster Street, H.P., Public between 85 and 91 Providence St Wood Avenue.  1 - 73, 2 - 78				Westmoreland Street, Dor., Public wa 707 Adams Street to 9 Fairfax Street.	ay, from 16 83	
1 73,2 70	14				7	
	5 8			02124		
	02136			Westmount Avenue, W.R., Public way, Dent Street to 42 Mt. Vernon Street.	from 31	
77 - 181	18 15			1 - 51	20	
	5				12	
	8				6 6	
82 - 172	02136 18				02132	
02 1,2	8			2 - 40, 53	20 13	
	5 8				6	
	02136				6	
Westminster Street, Rox., Public v	vav. from 2				02132	
Greenwich Street to 60 Hammond St				West Newton Street, B.P., Public way, 1 Huntington Avenue to Washington between Rutland Street and West B Street.	Street	
02120				35 - 111, 36 - 110	9	
Westminster Terrace, Bri., Private v					1	
Chestnut Hill Avenue to northeasterl	y. 22 39				2 1	
	4				02118	
02135				113 - 223, 116 - 168	4 3	
*Westminster Terrace, Rox., Privat 19 Westminster Avenue to southwest	erly. 11				2 1	
	37 10			114, 170 - 226	02118 4	
02119	10				4	
*Westmoor Circle, W.R., Private wa	y from 105				7 1	
Westmoor Road to approximately	-				02118	
northwesterly.	20 36			230 - 284, 231 - 251	4 5	
	6				7	
02132					1	
*Westmoor Road, W.R., Private w	ay, from 60			255 - 281	02118 4	
Running Brook Road to 22 Willers S	treet. 20				2	
	36 6				2 1	
02132	O				02118	
*Westmoor Terrace, W.R., Private v	yay from 95			West Ninth Street, S.B., Public way, fro	m 101 D	
Westmoor Road to approximately				Street to 261 Dorchester Street.	7 52	
northwesterly.	20				5 5	
	36 6			02127		
02132	· ·			*Weston Street, H.P., Private way, fro	m Acton	
Westmore Road, Dor., Public wa	y, from 92			Street to opposite 15 Upton Street.	18	
Deering Road to opposite 132 Hazler				5	19	
1 - 89, 40 - 90	14 8			02136	8	
	4			Westover Street, W.R., Public way,	from 50	
	6 02126			Farmington Road to 583 Weld Street.	20	
2 - 38	14				20	
	14			6 02132	6	

Street	WdPrec	Dist PWD Zip	Street	Wd	Prec Dist PWD Zip
West Park Street, Dor., Public v					5
Bernard Street to Standish S M.B.T.A. Railroad.	treet at the			257 - 305	02127 6
	24				3
02124	3				2 5
	£ 4625				02127
West Roxbury Parkway, W.R., Washington Street to the Boston a				310 - 450, 311 - 463	6
Boundary Line.					4 2
<b>Note</b> ; this is a park road, under the and custody of the D.C.R.	e care, control				5
240 - 434	20				02127
	6 6			West Selden Street, Dor., Public w opposite 31 Crossman Street to 91:	
	6			Street.	) Worton
242 475	02132			Odd	18
243 - 475	20 19				2 4
	6				7
	6 02132			Even	02126 18
436 - 566, 477 - 615	20			Even	1
	7 6				4 7
	6				02126
560 500	02132			West Service Road, S.B., Public w	vay from
568 - 730	20 8			Boston Wharf Road to the South Boston	ston Haul
	5			Road.	6 61
	6 02131				5
617 - 651	20			02210	
	11 6			West Seventh Street, S.B., Public way,	
	6			Dorchester Avenue at B Street to 197 E Street.	Jorchester
(55, 77)	02131			1 - 47, 2 - 48	6
655 - 771	20 10				1 2
	6				5
	6 02131			51 101 52 146	02127
732 - 884	20			51 - 191, 52 - 146	6 2
	9 5				2
	6				5 02127
	02131			150 - 192	6
West Rutland Square, B.P., Publ					3 2
495 Columbus Avenue to approfeet northwesterly.	ximately 454 4				5
1000 1101011 (1 000011).	47			195 - 229, 196 - 230	02127 7
02118	1			193 - 229, 190 - 230	5
	from 222				2
West School Street, Chsn., Public v Main Street to New Rutherford Av					5 02127
Austin Street and Essex Street.	2			West Sixth Street, S.B., Public way,	
	11 1			Dorchester Avenue to 30 B Street an	d after an
02129	-			interval, from 167 D Street to 169 D Street.	Orchester
West Second Street, S.B., Public				Note; a portion of West Sixth Street, bo	
Dorchester Avenue between Gille				B Street and 250 Dorchester Av	enue, is
West Broadway to 25 Dorchester S 1 - 249, 2 - 304	treet.			inaccessible as a public way. 1 - 27, 2 - 26	6
•	1				1
	2				2

Street	WdPrec	Dist PWD Zip	Street	Wd	Prec Dist PWD	Zip
	5 02127			West Tremlett Street, Dor., Public way 487 Washington Street to 125 Whitfield St		
132 - 180, 133 - 179	6			467 Washington Street to 125 Whitheld St	17	
	2			3	47	
	2 5			02124		
	02127				Itmattan	
183 - 225, 184 - 226	6			Westview Street, Dor., Public way, from S Street at Blue Hill Avenue to approxi		
	3 2			1,924 feet easterly.		
	5			1 - 25, 60 - 240	14	
220 262	02127				10 4	
229 - 263	7 5				7	
	2			2 - 26	02124 14	
	5 02127			2 - 20	2	
230 - 264	02127 7				4	
	4				7 02124	
	2 5					
	02127			Westville Street, Dor., Public way, from Bowdoin Street to 12 Corwin Street.	om 29	
West Sorrento Street, Bri., from 3				1 - 129, 2 - 128	15 5	
Street to southeasterly and from 30					3 4	
Street to northwest of 40 Eatonia Stre Public way, from 30 Hopedale St					3	
Eatonia Street.				131 - 263	02124 15	
*Private way, from 31 Hopedale				131 - 203	8	
southeasterly and from 40 Eatonia					3	
northwesterly.	22 19				3 02122	
	4			132 - 230	15	
02134					5	
West Springfield Street, B.P., Public					4 3	
560 Columbus Avenue to 1721 Street.	Washington				02122	
67 - 175, 68 - 224	9			242 - 264	15	
	2				9 3	
	7 1				3	
	02118				02122	
185 - 225	4			Westville Terrace, Dor., Public way, fro		
	4 7			Westville Street to approximately 19' northwesterly.	7 feet 15	
	1			northwesterry.	54	
	02118			02124	3	
West Third Street, S.B., Public wa				02124		
and 66 Dorchester Street to 49 W Street.	est Second			West Walnut Park, Rox., Public way, between 120 and 153 Amory Street to		
1 - 191, 2 - 174A	6			Washington Street.	11	
	1			January State and State an	46	
	2 5			02119	10	
	02127				X 4	
176 - 276, 193 - 301	6 3			<b>Westwind Road,</b> Dor., Private way, from Point Drive to South Point Drive.	North 13	
	2			Tomic Drive to South Follit Drive.	33	
	5			02125	3	
280 - 352, 303 - 367	02127 6			02125		
200 - 332, 303 - 307	4			*Westwood Street, Dor., Private way,	from	
	2			Wilrose Street to southwesterly.	14	
	5 02127				14 3	
	V212/			02121		
				T. Control of the Con		

Wd

Prec Dist PWD Zip

WdPrec Dist PWD Zip

11

7

18 65

8

5011

20 36

6

61 1

19

8

17

3

4

7

17

5

4

7

47

10

13

57

3

11

02124

Street

Street

02124

02126

02132

02110

5

02136

Railroad.

Weymouth

Cowan Avenue.

Street to Well Street.

Weyanoke Street, Dor., Public way, from

opposite 62 Carruth Street to Wessex Street. 16

Wevbosset Street, Dor., H.P., Public way, from

621 Cummins Highway and near 204 Greenfield

Public way, from 5011 Washington Street to

*Private way, from the end of the public way to

Wharf Street, B.P., Public way, from 102 Broad

Wharton Court, H.P., Public way, from 40 Dietz

Wheatland Avenue, Dor., from 505 Washington

Street to southwesterly at the M.B.T.A.

Public way, from 505 Washington Street to

*Private way, from 289 Norwell Street to

Wheatley Way, Rox., Public way, from 99 Eustis

*Wheelock Avenue, Dor., Private way, from 13

*Whipple Avenue, W.R., Private way, from

Brookway Road to 4024 Washington Street. 19

southwesterly at the M.B.T.A. Railroad.

opposite 289 Norwell Street.

1 - 117, 2 - 62

Street to 130 Zeigler Street.

Hancock Street to southwesterly.

66 - 116

02119

02125

Road to approximately 180 feet easterly.

W.R.,

from

Road to opposite 50 Mariposa Street.

Avenue,

Washington Street to Cowan Avenue.

approximately 410 feet northwesterly.

Street	WdPrec	Dist PWD Zip	Street	Wd	Prec Dist PWD	Zip
	4 7			Whittier Street, Rox., Public way, from Street to 1176 Tremont Street.	n Cabot 9	
	02124			Street to 1170 Hemont Street.	47	
Whitford Street, W.R., Public way, Kittredge Street to 385 Poplar Street.	from 106			02120	10	
1 - 21, 2 - 22	18 10			Whittlers Alley, B.P., Private way, fro Commercial Street to northwesterly.	om 266 3	
	5				11 1	
	02131			02113		
25 - 139, 26 - 136	18 9 5			Wichita Terrace, Dor., Public way, fro River Street to approximately 25 northwesterly.		
	6 02131			normwesterry.	14	
STILL CLARE DITTE				3	7	
Whiting Street, Rox., Public way, fr Warren Street to 59 Winthrop Street. 02119	12 17 10			Widett Circle, Rox., Public way, from Fi Road at the Southeast Expressway o South Bay Avenue to Frontage Road	pposite at the	
Whitman Street, Dor., Public way,				Southeast Expressway opposite Sout Avenue.	п вау 8	
Norfolk Street to approximately southeasterly.	17 84			1/2	25	
	7			02118		
02124  Whitridge Street, Dor., Public way, fro Top Street to 175 Milton Street.	om 33 Hill 16			Wiget Street, B.P., Public way, from near Margin Street to 90 Salem Street.	7 North 3 41	
Top street to 173 without street.	12				1	
3	7			02113		
02124 Whittemore Street, W.R., Public v				Wiggin Street, B.P., Public way, from 31 Bennet Street to 40 Tileston Street.	3	
opposite 12 Crest Street to 71 Montvie	w Street.				21 1	
12	66			02113		
02132				Wigglesworth Street, Rox., Public way 660 Huntington Avenue to 1605 Tremont		
Whittemore Terrace, Dor., Public way Hancock Street to approximately	211 feet			1 - 49	10 2	
southwesterly.	13				8 10	
02125	3			2 - 24	02120 10	
Whitten Street, Dor., Public way, Adams Street to 1686 Dorchester Aver					3 8	
3 - 71, 6 - 50	16				10 02120	
	4 3			26 - 34	4	
	7				10 8	
	02122				10	
58 - 74	16 5				02120	
	3 7 02122			*Wilbert Circle, W.R., Private way, fi Lorne Street to 29 Wilbert Road.	14	
William Direct D.D. D. C.					94 7	
Whittier Place, B.P., Private way, fro Road between Amy Court and Charle southwesterly.				02124	,	
southwesterry.	58			*Wilbert Road, W.R., Private way, fro		
02114	1			American Legion Highway to approx 720 feet southeasterly.	imately 14 94	

*Wilbert Road, W.R., Private way, from 301 Harvard Street to approximately 580 feet northwesterly. 14 94 7
02124
*Wilbur Court, E.B., Private way, from 319 Sumner Street to southwesterly. 1 31 9
02128
Wilbur Street, Dor., Public way, from 7 Cushing Avenue to 4 Upham Avenue. 13 57 3
02125
Wilcock Street, Dor., Public way, from 1107 Blue Hill Avenue to near 636 Morton Street. 14 11 4 7 02124
Wilcox Road, Dor., Public way, from 54 Beaumont Street to opposite 56 Elmer Road. 16 83 7
02124
*Wilcutt Road, Dor., Private way, from 63 Rosseter Street to southwesterly. 14 44
02121
<b>Wilder Street,</b> Dor., Private way from between 74 and 94 Geneva Avenue to 34 Oldfields Road.
3 43
02121
Wildwood Street, Dor., from 40 Woolson Street to northeast of 31 Middleton Street. Public way, from 40 Woolson Street to opposite 31 Middleton Street.
*Private way, from 31 Middleton Street to
northeasterly. 1 - 3, 2 - 4
13
7
02124 6 - 64, 7 - 53 14
5
7
55 - 93, 66 - 94 02124 14 5

Street

02124

WdPrec Dist PWD Zip Street

7

Street	WdPrec	Dist PWD Zip	Street	Wd	Prec Dist PWD	<b>Z</b> ip
	1 9			02119	10	
23 - 275, 24 - 306	02128 1 11 1			Williams Street, W.R., Public way, 1 Street, opposite 142 Carolina Street at Street to 265 Forest Hills Street. 1 - 9		
	9 02128				10	
279 - 381, 310 - 412	1 13				6 2	
	1			2 0	02130	
	9 02128			2 - 8	19 6	
383 - 483, 414 - 514	1				6	
	14 1				2 02130	
	9			12 - 202	11	
	02128				7 6	
William J. Day Boulevard, Dor., S.	B., from				2	
Castle Island to Kosciuszko Circle.  Note; this is a park road, under the car	e, control			13 - 167	02130 11	
and custody of the D.C.R.	,				8	
6/7 1/9	23				6 2	
					02130	
02125  William Jackson Avenue, Bri., Public v 112 Academy Hill Road to 81 Ches	vay, from stnut Hill			William T. Morrissey Boulevard, E Columbia Road at Kosciuszko Circ Neponset River Bridge.		
Avenue.				<b>Note;</b> this boulevard, is under the car	e, control	
Odd	21 13			and custody of the D.C.R. 1 - 201, 2 - 200	13	
	9 4				3	
	02135				3 3	
Even	22			204 552 205 552	02125	
	9 9			204 - 552, 205 - 553	13 10	
	4				3	
	02135				3 02125	
Williams Avenue, H.P., Public way, f Truman Parkway to the Boston and Boundary Line.				620 - 780, 621 - 781	16 2 3	
2 - 38	18 16				7	
	5			784 - 848, 785 - 849	02122 16	
	8 02136			701 010, 700 015	5	
9 - 55	18				3 7	
	18 5				02122	
	8			856 - 1176, 857 - 1177	16 10	
49 66 65 160	02136				3	
48 - 66, 65 - 169	18 17				7 02122	
	5			Will Go of D. D. II.		
	8 02136			Willis Street, Dor., Public way, from 1 Street to 36 Sumner Street.	1 Pleasant	
80 - 170	18			1 - 15, 2 - 50	13	
	16 5				6 3	
	8				3	
	02136			19 - 49	02125 7	
Williams Street, Rox., Public way, 1 Shawmut Avenue to 2115 Washington S					9	
Shawmut Avenue to 2113 washington t	47				2	

Section   18	Street	WdPrec	Dist PWD Zip	Street	Wd	Prec Dist PWD	Zip
### Special Price   Public way, from opposite   94 Curey Road to the Boston and Brookine   12		3				18	
94 Crey Road to the Boston and Brookline Boundary Line. 12 9	Williston Road Bri Public way from a					6	
19	94 Corey Road to the Boston and Br	ookline 21					
*Willoughby Place, Rox., Private way, from 95 popusite 14 Blunchard Street to northwesterly. 95 popusite 14 popusite 15 popusite 14 popusite 15	9						
*Willow Pond Road, W.R., from opposite 220 Jamaicaway to the Boston and Brookline Boundary Line.  7		4					
Willow York Road, W.R., room opposite 220   Samaicaway to the Boston and Brookline Boundary Line.   Note, this is a park road, under the care, control and custedly of the D.C.R.   Northeasterly side.   10   N	*Willoughby Place Day Drivete was	, from			02132		
Willow Street, Bri., Public way, from 51   Section of Road to 21 Rogers Park Avenue.   1 - 47, 24 - 46	opposite 14 Blanchard Street to northwes	terly. 95			Jamaicaway to the Boston and Brookli Boundary Line.	ne	
Willoward to 21 Rogers Park Avenue.   8   8					and custody of the D.C.R.		
Scientiment Road to 21 Rogers Park Avenue.   22   2   2   2   2   2   2   2   2	Willoughby Street, Bri., Public way, fi	rom 51			Northeasterly side.		
Southwesterly side.   02132   10   10   10   10   10   10   10   1	Glenmont Road to 21 Rogers Park Avenu	e.				8	
Southwesterty side.   10   10   10   10   10   10   10   1	1 - 47, 24 - 46				021	<del>-</del>	
2-16							
2 - 16					Southwesterry side.		
9							
Willow Avenue, H.P., Public way, from 923 Hyde   1-31   14   12   12   15   16   16   16   16   16   16   16	2 - 16				021		
Willow Avenue, H.P., Public way, from 923 Hyde   Park Avenue to 151 Providence Street.   18					021	32	
Willow Avenue, H.P., Public way, from 923 Hyde Park Avenue to 151 Providence Street.		4			Norfolk Street to 166 Woodrow Avenue.		
Park Avenue to 151 Providence Street. 18  14 5 8 02136 02136 8 02124 02136 2 - 104, 35 - 105 14 Willow Court, Dor., Public way, from Allstate Road near Massachusetts Avenue to near 59 Enterprise Street. 7 82 3 02125 Willow Street, B.P., Public way, from 37 Chestnut Street to 86 Mt. Vernon Street 5 38 1 02108 Willow Street, W.R., from 32 Farmington Road to approximately 358 feet southeast of 1780 Centre Street. 9 1 - 123, 2 - 168 2 02124 Willow Street, Breatheasterly. 1- 123, 2 - 168 6 02132 Willow Street, W.R., Private way, from 188 127 - 271, 176 - 280 02132 Willow Street, W.R., Public way, from 128 Willow Street to approximately 240 feet	Willow Avenue H.P. Public way from 92	3 Hyde					
14							
1							
## Willow Court, Dor., Public way, from Allstate Road near Massachusetts Avenue to near 59		8			_		
Willow Court, Dor., Public way, from Allstate Road near Massachusetts Avenue to near 59 Enterprise Street.       4 Read near Massachusetts Avenue to near 59 7 1 02124         Road near Massachusetts Avenue to near 59 Enterprise Street.       7 02124         Willow Street, B.P., Public way, from 37 Chestnut Street to 86 Mt. Vernon Street.       5 12 12 12 12 12 12 12 12 12 12 12 12 12	02136						
Enterprise Street. 82 82 3 Wilmington Avenue, Dor., Public way, from 14 Gallivan Boulevard to opposite 18 Ogden Street.  1 - 103, 2 - 96 17 Chestnut Street to 86 Mt. Vernon Street. 5 38 1 02108  Willow Street, W.R., from 32 Farmington Road to approximately 358 feet southeast of 1780 Centre Street.  Private way, from 32 Farmington Road to 1785 Centre Street.  Private way, from 1780 Centre Street to approximately 358 feet southeasterly.  1 - 123, 2 - 168 20 18 02126  *Wilmore Street, Dor., Public way, from 1326 Blue Hill Avenue to 569 Norfolk Street. 18 02126  *Wilmore Street, W.R., Private way, from near 917 American Legion Highway to 50 Navarre Street. 127 - 271, 176 - 280 20 Willow Street, W.R., Public way, from 128 Willow Street, to approximately 240 feet  Willow Street to approximately 240 feet  Willow Street to approximately 240 feet  Willow Street to approximately 193 feet southwesterly.  Street to approximately 193 feet southwesterly.							
Section   Sect							
Willow Street, B.P., Public way, from 37   Chestnut Street to 86 Mt. Vernon Street.   5   38   1   1   103, 2 - 96   17	Enterprise Street.				021	24	
Chestnut Street to 86 Mt. Vernon Street. 5 38 1 02108 02108 02108 02108 02109 02108 02109 02109 02109 02109 02109 02109 02109 02109 02109 02109 02109 02109 02109 02109 02109 02109 02109 02109 02109 02109 02109 02109 02109 02109 02109 02109 02109 02109 02109 02109 02109 02109 02109 02109 02109 02109 02109 02109 02109 02109 02109 02109 02109 02109 02109 02109 02109 02109 02109 02109 02109 02109 02109 02109 02109 02109 02109 02109 02109 02109 02109 02109 02109 02109 02109 02109 02109 02109 02109 02109 02109 02109 02109 02109 02109 02109 02109 02109 02109 02109 02109 02109 02109 02109 02109 02109 02109 02109 02109 02109 02109 02109 02109 02109 02109 02109 02109 02109 02109 02109 02109 02109 02109 02109 02109 02109 02109 02109 02109 02109 02109 02109 02109 02109 02109 02109 02109 02109 02109 02109 02109 02109 02109 02109 02109 02109 02109 02109 02109 02109 02109 02109 02109 02109 02109 02109 02109 02109 02109 02109 02109 02109 02109 02109 02109 02109 02109 02109 02109 02109 02109 02109 02109 02109 02109 02109 02109 02109 02109 02109 02109 02109 02109 02109 02109 02109 02109 02109 02109 02109 02109 02109 02109 02109 02109 02109 02109 02109 02109 02109 02109 02109 02109 02109 02109 02109 02109 02109 02109 02109 02109 02109 02109 02109 02109 02109 02109 02109 02109 02109 02109 02109 02109 02109 02109 02109 02109 02109 02109 02109 02109 02109 02109 02109 02109 02109 02109 02109 02109 02109 02109 02109 02109 02109 02109 02109 02109 02109 02109 02109 02109 02109 02109 02109 02109 02109 02109 02109 02109 02109 02109 02109 02109 02109 02109 02109 02109 02109 02109 02109 02109 02109 02109 02109 02109 02109 02109 02109 02109 02109 02109 02109 02109 02109 02109 02109 02109 02109 02109 02109 02109 02109 02109 02109 02109 02109 02109 02109 02109 02109 02109 02109 02109 02109 02109 02109 02109 02109 02109 02109 02109 02109 02109 02109 02109 02109 02109 02109 02109 02109 02109 02109 02109 02109 02109 02109 02109 02109 02109 02109 02109 02109 02109 02109 02109 02109 02109 02109 02109 02109 02109 02109 02109 02109 02109 02109 02109	02125				Gallivan Boulevard to opposite 18 Ogden Stre		
Chestnut Street to 86 Mt. Vernon Street. 5 38 1 02108 02108 100 - 174, 111 - 183 17 Willow Street, W.R., from 32 Farmington Road to approximately 358 feet southeast of 1780 Centre Street. Private way, from 32 Farmington Road to 1785 Centre Street. Private way, from 1780 Centre Street to approximately 358 feet southeasterly. 1 - 123, 2 - 168 20 18 02126  Willnore Street, Dor., Public way, from 1326 Blue Hill Avenue to 569 Norfolk Street. 18 02126  *Willnot Street, W.R., Private way, from near 917 American Legion Highway to 50 Navarre Street. 18 1917 American Legion Highway to 50 Navarre Street. 18 20 20 31 Willow Terrace, W.R., Public way, from 128 Willow Street to approximately 240 feet 20 Willno Street to approximately 193 feet southwesterly. 20 Willow Street to approximately 240 feet 20 Street to approximately 193 feet southwesterly.	Willow Street, B.P., Public way, fro	om 37					
1							
02108  Willow Street, W.R., from 32 Farmington Road to approximately 358 feet southeast of 1780 Centre Street. Public way, from 32 Farmington Road to 1785 Centre Street. Private way, from 1780 Centre Street to approximately 358 feet southeasterly.  1 - 123, 2 - 168  20  Willow Street, Dor., Public way, from 1326 Blue Hill Avenue to 569 Norfolk Street.  18  02126  *Wilmore Street, Dor., Public way, from 1326 Blue Hill Avenue to 569 Norfolk Street.  18  02126  *Wilmot Street, W.R., Private way, from near 917 American Legion Highway to 50 Navarre Street.  18  02136  Willow Terrace, W.R., Public way, from 128 Willow Street to approximately 240 feet 20  Willow Street to approximately 240 feet 20  20  20  20  Wilna Court, W.R., Public way, from 72 Willow Street to approximately 193 feet southwesterly.							
Willow Street, W.R., from 32 Farmington Road to approximately 358 feet southeast of 1780 Centre Street.       4         Public way, from 32 Farmington Road to 1785 Centre Street.       02124         Private way, from 1780 Centre Street to approximately 358 feet southeasterly.       Wilmore Street, Dor., Public way, from 1326 Blue Hill Avenue to 569 Norfolk Street.         1 - 123, 2 - 168       20         6       6         6       6         6       6         6       6         127 - 271, 176 - 280       20         20       85         6       2         02132       18         20       917 American Legion Highway to 50 Navarre Street.         Street.       18         85       2         02136       Willow Terrace, W.R., Public way, from 128         Willow Street to approximately 240 feet       Wilna Court, W.R., Public way, from 72 Willow Street to approximately 193 feet southwesterly.	02108	1					
## Willow Terrace, W.R., Public way, from 128 Willow Terrace, W.R., Public way, from 128 Willow Terrace, W.R., Public way, from 128 Willow Street to approximately 240 feet words with a proximately 240 feet way. Willow Street to approximately 240 feet words with a proximately 240 feet way. Willow Street to approximately 240 feet words with a proximately 240 feet words with a pro		n 1			100 - 1/4, 111 - 183		
Public way, from 32 Farmington Road to 1785 Centre Street.  Private way, from 1780 Centre Street to approximately 358 feet southeasterly.  1 - 123, 2 - 168  20  18  02126  *Wilmore Street, Dor., Public way, from 1326 Blue Hill Avenue to 569 Norfolk Street.  18  02126  *Wilmot Street, W.R., Private way, from near 02132 127 - 271, 176 - 280  20  85  6  6  6  21  02136  Willow Terrace, W.R., Public way, from 128 Willow Street to approximately 240 feet 20  Willow Street to approximately 240 feet 20  Street to approximately 193 feet southwesterly.	to approximately 358 feet southeast of					3	
Centre Street.  Private way, from 1780 Centre approximately 358 feet southeasterly.  1 - 123, 2 - 168  20  18  02126  *Wilmore Street, Dor., Public way, from 1326 Blue Hill Avenue to 569 Norfolk Street.  18  02126  *Wilmot Street, W.R., Private way, from near occurrence of the street occurrence o		1705			021		
Blue Hill Avenue to 569 Norfolk Street. 18 approximately 358 feet southeasterly. 24 1 - 123, 2 - 168 20	Centre Street.						
18 6 6 8 Wilmot Street, W.R., Private way, from near 917 American Legion Highway to 50 Navarre Street.  18 20 85 6 02132  Willow Terrace, W.R., Public way, from 128 Willow Street to approximately 240 feet 918 85 919 919 919 919 919 919 919 919 919 91	approximately 358 feet southeasterly.				Blue Hill Avenue to 569 Norfolk Street.	18	
*Wilmot Street, W.R., Private way, from near 02132 127 - 271, 176 - 280 20 Street. 917 American Legion Highway to 50 Navarre Street. 18 20 85 6 02132  Willow Terrace, W.R., Public way, from 128 Willow Street to approximately 240 feet 20 Willow Street to approximately 240 feet 20  Street to approximately 193 feet southwesterly. 20	1 - 123, 2 - 168					7	
127 - 271, 176 - 280   20   2132   917 American Legion Highway to 50 Navarre Street.   18   20   85   6   2   02132       Willow Terrace, W.R., Public way, from 128   Willow Street to approximately 240 feet   20   20   20   20   20   20   20   2					02126		
127 - 271, 176 - 280  20  85  6  02132  Willow Terrace, W.R., Public way, from 128 Willow Street to approximately 240 feet  20 Willow Street to approximately 240 feet  20  20  20  217 American Legion Highway to 50 Navarre  Street.  18  20  2136  Wilna Court, W.R., Public way, from 72 Willow  Street to approximately 193 feet southwesterly.					*Wilmot Street, W.R., Private way, from ne	ear	
Willow Terrace, W.R., Public way, from 128 Willow Street to approximately 240 feet  Street to approximately 240 feet  20 2136  Willow Street to approximately 193 feet southwesterly.	127 271 176 280						
Willow Terrace, W.R., Public way, from 128 Willow Street to approximately 240 feet  Street to approximately 240 feet  20	127 - 271, 176 - 280						
Willow Terrace, W.R., Public way, from 128 Willow Street to approximately 240 feet  southwasterly.							
Willow Terrace, W.R., Public way, from 128 Willow Street to approximately 240 feet  Street to approximately 240 feet  20 20						_	
Willow Terrace, W.R., Public way, from 128  Willow Street to approximately 240 feet  20  20		02132				<b></b>	
Willow Street to approximately 240 feet 20							
Southwesterry. 20 18						20	
	Southwesterry.	20			18	66	

Odd

Even

Avenue.

02135

02124

02134

18

02136

02134

02135

02126

Winchester Street, B.P., Public way, from between 108 and 122 Arlington Street to

Wd

Odd Even

*Winter Place, B.P., Private way, from 24 Winter Street to southwesterly. 82 1

02108

Street.

02136

02119

5

northwesterly.

Zeigler Street.

Winslow Square, Rox.

Winter Street, B.P., Public way, from 129 Tremont Street to 435 Washington Street.

Odd 6 1 1 02108 Even 3 8 2 02108

Winter Street, Dor., Public way, from 34 Adams Street to 409 Bowdoin Street. 15 43 3

02122

Winter Street, H.P., Public way, from 9 Glenwood Avenue to Reservation Road between Hyde Park Avenue and the Neponset River. 18 18 8 02136

Winthrop Lane, B.P., Public way, from 80 Arch Street to 20 Winthrop Square at Devonshire Street and Otis Street. 3

to 108 Warren Street.	
1 - 69, 2 - 24	12
•	1
	7
	10
	02119
40 - 70	8
	4
	7
	10
	02119
72 - 158, 73 - 159	8
	7
	7
	3/10
	02119
169 - 193, 170 - 194	8
	5
	7
	3/10
	02119

Winthrop Street, E.B., Public way, from 34

Winthrop Street, H.P., Public way, from 14

Central Avenue to approximately 200 feet

southwesterly and after an interval, from

Harvard Avenue to approximately 100 feet

31 9

18

13

5

8

18 18

5

8

02136

02136

Maverick Square to opposite 32 Paris Street.

02128

southwesterly.

Odd

Even

Street	WdPrec	Dist PWD Zip	Street	Wd	Prec Dist PWD Zip
Winton Street, W.R., Public way, from Beech Street to approximately 639 southwesterly.	feet 18			Odd	14 13 4 7
5 02131	11 6			Even	02124 14
Wirt Street, Bri., Public way, from oppos Henshaw Street to 307 Washington Street.	22 39				10 4 7 02124
02135	4			Wood Avenue, Dor., H.P., Public v	way, from 531
Wise Street, Rox., Public way, from 278 Street to Roys Street.	10 76			Cummins Highwy to 853 River Str 1 - 111, 2 - 122	18 6 5
02130	10				8 02126
<b>Wistar Place,</b> Chsn., Private way, from 4 Street to northwesterly.	2 Elm 2 51			115 - 135	18 8 5 8
02129	1			124 220	02126
Withington Street, Dor., Public way, fro Norfolk Street to 29 Torrey Street.	17 84			124 - 330	18 6 5 8
02124	7			137 - 221	02136 18
Wolcott Court, H.P., Public way, from Hyde Park Avenue and 200 Neponset Parkway at Wolcott Square to approxin 126 feet northeast of 8 Wolcott Street.	Valley nately 18 20			227 - 329	8 5 8 02136 18
5 02136	8				5
Wolcott Square, H.P., at the junction of Park Avenue, Neponset Valley Par Prescott Street and Wolcott Square. 5 02136				Wood Street, Chsn., Public way, Street to between 169 and 185 Mai 02129	
Wolcott Street, Dor., Public way, fro Columbia Road to between 73 and 76 Street.				Woodard Road, W.R., Public way, and opposite 55 and 71 Emmons 727 West Roxbury Parkway.  1 - 47, 2 - 126	
02121	3			1 - 47, 2 - 120	10
Wolcott Street, H.P., from 12 Wolcott Cosoutheasterly. Public way, from 12 Wolcott Couapproximately 423 feet southeasterly. Private way, from the end of the public visoutheasterly.	rt to			53 - 125	6 6 02132 20 14 6 6
5 02136	20 8			Woodbine Street, Rox., Public w	
Wolfe Street, W.R., Public way, from 177 Street to 614 La Grange Street.	7 Dent 20 12			Blue Hill Avenue to 324 Warren St	treet. 2 47 10
6 02132	6			Woodbole Avenue, Dor., Public w Standard Street to near 17 Woodga	ite Street. 18
Wollaston Terrace, Dor., Public way, fro Jones Avenue to 112 Woodrow Avenue.	om 33			02126	14 7

Street	warred
<b>Woodbourne Road,</b> W.R., Public way, from Eastland Road to 30 Eastland Road.	m 12 19 76
02130	2
<b>Woodbrier Road,</b> W.R., Public way, from Centre Street to approximately 592 southeasterly.	feet 20 56
02132	6
<b>Woodcliff Street,</b> Dor., Rox., Public way, 244 Blue Hill Avenue to approximately 214 southeast of 130 Howard Avenue.	l feet
1 - 71, 2 - 56	13 1
0	7 3 2125
58 - 78	13 4 7
0	3 2125
<b>Wooddale Avenue,</b> Dor., Public way, from Delhi Street to 159 West Selden Street.	128 18 24 7
02126	
<b>Woodfield Street,</b> Dor., Public way, from Gallivan Boulevard to 122 Minot Street.	598 16 93 7
02122	
Woodford Street, Dor., Public way, opposite 14 Magnolia Street to 25 Mag Street.	from nolia 13 27 3
Woodgate Street, Dor., Public way, from Morton Street to 107 Standard Street.	1033 18 14 7
02126	/
<b>Woodglen Road,</b> H.P., Public way, from Garfield Avenue to 118 Washington Street.	225 18 17
5 02136	8
Woodhaven Street, Dor., Public way, from Blue Hill Avenue to Cummins High between Brockton Street and Regis Road.	nway
1 - 75	18 3
	5
	7 2126
2 - 126, 79 - 123	18 21

02126

Street	WdPrec	Dist PWD Zip	Street	Wd	Prec Dist PWD	Zip
2 - 18	17 7			021	3	
	4					
	7 02124			*Woodville Terrace, Rox., Private way, from Woodville Street to southeasterly.	8	
20 - 112, 25 - 157	14 10				57 3	
	4			02119	3	
	7 02124			Woodward Avenue, Rox., Public way, from 4		
118 - 166	14			Dudley Street to 105 George Street.	8 57	
	13 4				3	
	7 02124			02119		
163 - 255, 170 - 262	14			*Woodward Place, S.B., Private way, from Woodward Street to southeasterly.	1 9 7	
	12 4				62	
	7 02124			02127	5	
Woodruff Way, Dor., Public way,				Woodward Street, S.B., Public way, from 5	10	
Woodbole Avenue to approximately	900 feet			Dorchester Avenue to 361 Dorchester Street. Odd	7	
southeast of near 121 Woodbole Avenue	. 18 14			- Cuu	6	
02126	7				2 5	
	c 16			Even 021	27 7	
*Woods Place, Chsn., Private way, North Mead Street to northwesterly.	from 16 2			Even	5	
	71 1				2 5	
02129	1			021		
Woodside Avenue, W.R., Public way, Forest Hills Street to 3316 Washington S Odd				Woodward Park Street, Dor., Public way, fro opposite 28 Folsom Street to 58 Howard Ave.		
Odd	7			02125	3	
	6 2			Woodworth Street, Dor., Public way, from	57	
Even	02130 11			Redfield Street to opposite 59 Walnut Street.	16	
Even	6				10 7	
	6 2			02122		
	02130			<b>Woolsey Square,</b> W.R., Public way, from near Gordon Street to near 131 Green Street.	13 19	
<b>Woodstock Avenue,</b> Bri., Public way, f Kelton Street to 295 Summit Avenue.	rom 225 21				66 2	
270 241001 241001 10 270 2411111107 17 61140.	89			02130	2	
02146	4			Woolson Street, Dor., Public way, from no		
Woodville Park, Rox., Public way,				1222 Blue Hill Avenue to 465 Norfolk Street.	14 54	
Dennis Street to approximately 3 southeasterly.	20 feet 8			02126	7	
J	57 3			Worcester Square, B.P., Public way, from 7	07	
02119	3			Harrison Avenue to 1672 Washington Street.	8	
Woodville Street, Rox., Public way, f Blue Hill Avenue to 69 West Cottage Str	reet.				22 1	
1 - 25	8 5			Worcester Street, B.P., Public way, from 5	34	
	7 3			Columbus Avenue to 1679 Washington Street. 1 - 101, 2 - 100	9	
	02119			,,	2	
2 - 46, 29 - 49	8 7				7 1	
	7			021	18	

Street	WdPrec	Dist PWD Zip	Street	Wd	Prec Dist PWD	Zip
105 - 159, 106 - 158	4 4				10 02120	
	7 1			Wren Street, W.R., Public way, from 50 Street to 14 Rutledge Street.	) Robin	
	02118			1 - 169, 80 - 168	20	
Wordsworth Street, E.B., Public way,					14	
opposite 167 Coleridge Street to opposi William F. McClellan Highway.	te 150				6 6	
Note; the portion of Wordsworth Street	, from				02132	
between 158 and 175 Wordsworth Stre	eet, is			2 - 78	20	
called the Charles Ernest Andrews Footbri					11	
1 - 111, 2 - 110	1 11				6 6	
	1				02132	
	9			170 - 228, 171 - 277	20	
	02128				10	
112 - 186, 113 - 189	1 12				6 6	
	1				02132	
	9			Wrentham Street, Dor., Public way, fr	om 597	
	02128			Adams Street to 1856 Dorchester Avenue		
					63	
World Trade Center Avenue, S.B.,				00104	7	
Commonwealth Pier at the World Trade ( above Seaport Boulevard to Summer				02124		
opposite the Boston Convention Center i				*Wright Street, W.R., Private way, f	rom 70	
Street.				Hawthorne Street to approximately 2		
<b>Note</b> ; this avenue, is under the care, contracted to a fit he M. P.A.	ol and			northeasterly and after an interval, from		
custody of the M.P.A.  Note; this avenue, was formerly called Via	duct			approximately 102 feet southeast Sycamore Street to 59 Sycamore Street.	19	
Troce, and avenue, was removed to	61			Sycamore succe to 37 Sycamore succe.	10	
	25			5	6	
02110				02131		
	D 1			*Wright's Court, S.B., Private way, fr	om 279	
<b>Worley Street,</b> W.R., from 22 Brook Farm to opposite 6 Dwinell Street.	1 Road			Athens Street to 354 West Broadway.	6	
Public way, from opposite 6 Dwinell Street	to 710				32	
Veterans of Foreign Wars Parkway.				02127	5	
*Private way, from 715 Veterans of Foreign	n Wars				202	
Parkway to 22 Brook Farm Road.	20			<b>Wycliff Avenue,</b> W.R., Public way, from Baker Street to opposite 91 Gardner Street		
6	17			Baker Street to opposite 91 Gardner Street	56	
6 02132	6				6	
				02132		
*Wormwood Street, S.B., Private way, fro				*Wyman Place, Rox., Private way, fro	om 284	
A Street to southeasterly.	6 12			Centre Street to 13 Chestnut Avenue.		
	5			Note; this place, runs parallel, with C		
02210				Avenue.	10 77	
Worrell Street, Dor., Public way, from 22	Pope's				2	
Hill Street to 29 Tilesboro Street.	16			02130		
	53			Wyman Street, Rox., Public way, fro	om 340	
02122	7			Centre Street to 137 Lamartine Street.	<del>-</del>	
				1 - 87, 2 - 90	10	
<b>Worthington Street,</b> Rox., Public way, fro Huntington Avenue to 1605 Tremont Stree					9 6	
1 - 35, 2 - 34	10				2	
,	2				02130	
	8			91 - 101, 92 - 100	19	
	10 02120				4 6	
40 - 52, 41 - 47	10				2	
	1				02130	
	8					

Street	WdPrec	Dist PWD Zip	Street	Wd	Prec Dist PWD	Zip
Wyola Place, Dor., Public way, from Columbia Road to Vaughan Avenue.	14 14			Railroad.	18 21 7	
02121	3			02126		
Wyoming Street, Rox., Public way, from Humboldt Avenue to 493 Warren Street.  02121	120 12 27 10			*Yuill Circle, H.P., Private way, fro Neponset Valley Parkway to 214 Novalley Parkway. 5 02136		
Wyvern Street, W.R., Public way, from bet 348 and 362 Hyde Park Avenue to 62 Nep Avenue.  6 02131				Yuletide Road, Dor., H.P., Public way, fr Hebron Street to 20 Seminole Street.	om 201 18 65 8	
*Yale Terrace, W.R., Private way, from F Hills Avenue to 113 Morton Street. 1 - 39, 2 - 60	11 8 5			*Zamora Court, W.R., Private way, f Zamora Street to approximately 19 southwesterly.		
	2			02130		
45 - 55	02130 19 7 6 2 02130			Zamora Street, W.R., Public way, fr Castleton Street to 59 Perkins Street.	10 96 2	
Yarmouth Street, B.P., Public way, Carleton Street to 357 Columbus Avenue.	from 4 22 1			Zeigler Street, Rox., Public way, fr Dearborn Street to 38 Warren Street. 1 - 31, 2 - 34	9 5 7	
02116					10 02119	
York Street, Dor., Public way, from 112 Gle Street to 61 Greenwood Street.	14 24 3			35 - 139, 36 - 144	8 4 7 10 02119	
Yorktown Street, W.R., Public way, opposite 562 La Grange Street to opposi Potomac Street.				<b>Zeller Street,</b> W.R., Public way, from 95 Street to approximately 764 feet northwest		
02132				02131		
*Young's Road, Dor., Private way, from Regis Road to northwesterly at the M.E.				Zwiercan Way, S.B. Note; see Al Zwiercan Way.		