

Street

Street	WdPrec	Dist PWD Zip	Street	Wd	Prec	Dist	PWD	Zip
*A Street, H.P., Private way, from 33 Street to 1406 Hyde Park Avenue.	Fulton			6 6 02132				
18 18 5 8				*Academic Way, Bri., Private way, from North Harvard Street to Science Drive.	n			
02136				22				
A Street, S.B., Public way, from 347 Co Street to between 200 and 220 Dorc Avenue.				9 4 02134				
1 - 121, 2 - 130	6 1 2			Academy Court, Rox., Public way, from Academy Road to approximately 150 feat northerly.				
	5 02127			-				
123 - 331, 132 - 330	6 1 2			11 2 7				
	5 02210			10 02119				
Abbot Street, Dor., Public way, from 79 Hill Avenue to opposite 214 Harvard St 1 - 35	8 Blue			Academy Road, Rox., Public way, from opposite 1647 Columbus Avenue to approximately 640 feet southeasterly.				
	9			11				
	4 3			2				
	02124			7 10				
2 - 36	14 7			02119				
	4 3 02124			Academy Terrace, Rox., Public way, from Academy Road to approximately 150 feat northerly.				
Abbotsford Street, Rox., Public way, 108 Crawford Street to 340 Walnut Ave				11 2				
12 8 7				7 10 02119				
3				Academy Hill Road, Bri., from 34	4			
02121				Wash-ington Street to southwest of William				
Abby Road, Bri., Public way, fro Waverly Street to approximately 27 southwesterly.				Jackson Avenue. Public way, from 344 Washington Street t approximately 48 feet southwest of Rushmon Street.				
22				*Private way, from the end of the public wa	у			
5 9				to southwest of William Jackson Avenue. 1 - 23, 2 - 52 2	2			
4 02135					3 9			
Aberdeen Street, B.P., Public way, fro	m 857				4			
Beacon Street to approximately 37 southeasterly at the M.B.T.A. Railroad.	6 feet			0213 64 - 112 2 1	1 3			
21 1					9 4 2			
8				,	2			
02215					9 9			
Acacia Road, W.R., Public way, from A Road to 2231 Centre Street.	nsonia			0213	4 5			
20 5				Acadia Street, S.B., Public way, from 85 East First Street to 832 East Second Street.	3			

Street	WdPrec	Dist PWD Zip	Street	Wd		Prec	Dist	PWD
6 7 2 5 02127				6 3 2 5 02127				
*Achorn Circle, W.R., Private way, from a South Street to southwesterly.	53			Adams Street, Chsn., Public way, Lowney Way to 61 Winthrop Street. 1 - 27, 2 - 12	from 2			
19 9 6								
2 02130				14 - 28)2129 2 1			
Ackley Place, W.R., Public way, from 32' Washington Street to approximately 215 fer northwesterly.				(1 1)2129			
11 6 6 2 02130				Adams Street, Dor., Public way, from Bowdoin Street at Eaton Square to Gallivan Boulevard and after an int from 429 Gallivan Boulevard to the B and Milton Boundary Line.	500 erval, oston			
Acorn Street, B.P., Private way, from 5 We Cedar Street to opposite 9 Willow Street.	est			1 - 55	15 3 3 3			
5 3 8 1 02108				2 - 80	02122 15 4 3 3			
*Acton Street, H.P., Private way, from 1: Turtle Pond Parkway to opposite 15 Verne Street.				59 - 195, 84 - 208	02122 15 9 3 3			
18 19 5 8				199 - 241, 224 - 256)2122 15 8 3			
02136 *Ada Street, W.R., Private way, from 19 Cummins Highway to 8 Seymour Street.	95			210 - 222	3/7 02122 15 6 3			
19 10 5 6 02131				260 - 396	3 02122 16 2 3			
Adair Road, Bri., Public way, from 38 Faneuil Street to approximately 528 fe northeasterly.				261 - 377	7 02122 16 1			
22 7 9 4 02135				379 - 447, 400 - 496	3 7 02122 16 5 3			
Adams Park, W.R.Note; see Irving W. Adams Park.Adams Place, S.B., Private way, from 346 Street to northwesterly.	Е			457 - 531	7)2122 16 4 3			
			I					

Zip

	Street	WdPrec	Dist PWD Zip	Street	Wd	Prec	Dist PWD	Zip
	498 - 628	7 02122 16 7 3			2 9 4 02134			
	537 - 629	7 02122 16 6 3			Adanac Terrace, Dor., Public way, from 266 Ashmont Street to approximately 213 feet northwesterly. 16			
	630 - 792	7 02122 16 9			6 3 7 02124			
	631 - 769	3 7 02122 16 8			Addington Road, W.R., Public way, from 657 La Grange Street at Vermont Street to approximately 132 feet northwest of Bonair Street.			
	775 - 1001, 852 - 1040	3 7 02122 16 11			20 17 6 6 02132			
	1041 - 1251, 1044 - 1252	3 7 02124 17 13			Addison Street, E.B., Public way, from 830 Saratoga Street to William F. McClellan Highway.			
*Ad	ams Street, H.P., Private way, fro	3 7 02124 0m 1426			1 11 1 9 02128			
Riv 18 19 5	er Street to southeasterly.				Adelaide Street, W.R., Public way, from 27 Boylston Street to 38 Spring Park Avenue. Odd 19 3 6			
	ms Street, Rox., Public way				6 02130 Even 19			
opp	osite 19 Forest Street to Keegan St 1 - 77, 2 - 40	8 3 7			4 6 6 02130			
	54 - 70	10 02119 8 7			*Adelaide Terrace, W.R., Private way, from 7 Adelaide Street to approximately 132 feet northwesterly.			
		7 10 02119			19 3 6			
	ams Terrace, Dor., Private way, frams Street to northwesterly.	rom 393			6 02130 Adella Blace Dri Drivete very from 20			
16 5 3 7					Adella Place, Bri., Private way, from 20 Armington Street at 14 Islington Street to southeasterly.			
021		1 (2)			21 6			
	nson Street, Bri., Public way, fr arett Street to 60 Franklin Street.	rom 163			9 4 02134			

 Advandack Pize, Dor. Private way, from 2269 December 258. Apri Street, S.B. Note: see long h Agri Street. Amiral George Devey Square, B.P., at the principal of a street. Amiral George Devey Square, B.P., at the principal of a street. Amiral George Devey Square, B.P., at the principal of a street. Amiral George Devey Square, B.P., at the principal of a street. Amiral Street, Rev., Private way, from 200 Bue Hill Avernae to 108 Datas Street. Control Street, Kev., Private way, from 200 Bue Hill Avernae to 108 Datas Street. Control Street, Vev., Public way, from 200 Agrica Datas Street, I.P., Public way, from 1582 Corrus Street to 37 Tynakle Street. Control Street, Vev., Public way, from 200 Agrica Datas Street, Nev., Private way, from 200 Totas Street, Nev., Public way, from 200 Agrica Datas Street, Vev., Public way, from 1582 Corrus Street to 37 Tynakle Street. Control Street, Vev., Public way, from 201 S - 67, 2 - 68 Corrus Street to approximately 250 feet Corrus Street, New, Public way, from 207 S - 67, 2 - 68 Corrus Street, New, Public way, from 30 S - 67, 2 - 68 Corrus Street, New, Public way, from 77 Agrica Data Street, Dev., Public way, from 77 Agrica Market, Street, Rev., Private way, from 30 Agrica Market, Street, Dev., Public way, from 77 Agrica Market, Street, Dor., Public way, from 707 Agrica Market, Street, Dor., Public way, from 30 Agrica Market, Street, Dor., Public way, from 512 Corrus Street, Dor., Public way, from 512 Corrus Street, Dor., Public way, from 77 Agrica Market, Street, Dor., Public way, from 207 Devet Stris to a soluthay at the MAB.TA, and		Street	WdPrec	Dist PWD Zip	Street	Wd	Prec	Dist P	WD	Zip
17 Note: sec. looph Agi Street 37 Appendix Street, 12, Public way, from 636 38 1 39 1 31 2 102124 9 36 1 36 1 36 1 36 1 36 1 36 1 37 1 36 1 37 7 37 7 37 7 37 7 38 1 39 1 39 1 39 1 39 1 30 1 31 1 31 7 31 1 32 1 31 1 32 1 31 1 32 1 33 1 34 1 35 1 36 1 3										
Aguaddia Street, P.P. Public way, from 636 02124 02124 0 1 2 2 1 2 1 1 1 1 1 1 1 1 1 1 1										
Admiral George Devey Square, B.P., at the junction of Allante Arone, Federal Street, Parking, Federal Street, and Sammer, Street, Street, and Street, Street, and Street, Street, and Street, S	3 7									
junction of Atlantic Aroma, Eddral Street, Purchase Street and Summer Street. Analysis Street Acce, Public way, from 200 Blue Hill Avenue to 108 Dacin Street. 1 - 3 - 7 - 7 - 7 - 7 - 7 - 7 - 7 - 7		a Dowoy Squara D.D.	at the							
3 Airsley Street, Dor., Public way, from opposite 18 Rosenmont Street to approximately 235 feet southeasterly at the Mary Henenway Playground. * Adrian Street, Rox., Private way, from 200 16 Blue Hill Avenue to 108 Dacia Street. 16 13 7 14 7 02120 20 Atrian Street, Rox., Private way, from 200 16 Blue Hill Avenue to 108 Dacia Street. 16 13 7 02125 Aissworth Street, W.R., Public way, from 1562 Centre Street to 57 Tyndale Street. 02125 1-3 Agasis: Park. W.R., Public way, from 48 1-3 19 5 - 67, 2 - 68 20 6 02131 7 7 6 02131 19 5 - 67, 2 - 68 20 8 02130 02131 19 5 - 67, 2 - 68 20 9 6 02131 10 7 6 02120 20 7 10 7 7 11 7 7 12 7 7 13 7	junction of A	tlantic Avenue, Federal S				2				
i copposite 18 Roemond Street to approximately 325 feet southeastry at the Mary Hemenway Playground. *Adrian Street, Rox, Private way, from 200 16 7 Ja 7 20212 *Adrian Street, Rox, Private way, from 200 16 7 Ja 7 20212 7 20212 Ainsworth Street, WR, Public way, from 302120 1562 Centre Street to 57 Tyndale Street. 20 4 6 6 5 6 20 6 20 6 6 20 6 6 2131 5 19 5 -67, 2 - 68 20 8 6 20 6 6 2130 2131 2131 19 8 7 6 6 2131 5 -67, 2 - 68 20 7 6 6 2131 2131 Agassiz Road, R.P., from opposite 60 Ferway 7 6 6 10 2131 2131 2131 2131 21215 <t< td=""><td></td><td></td><td></td><td></td><td></td><td></td><td></td><td></td><td></td><td></td></t<>										
*Adrian Street, Rox, Private way, from 200 16 13 7 13 7 14 7 15 7 16 7 17 7 18 7 19 1-3 19 5-67,2-68 20 2013 19 5-67,2-68 20 2013 10 6 10 6 10 6 110 7 111 5-67,2-68 111 20 111 5-67,2-68 111 1-3 111 5-67,2-68 111 1-3 111 1-3 111 1-3 111 1-3 111 1-3 111 1-3 111 1-3 111 1-3 111 1-3 111 1-3 111 1-3 111 1-3 112 1-3 113 1-3 114 1-3 115 1-3 115 1-3 115 1-3 111 1-3 <	1 1					opposite 18 Rosemont Street to approximately 323 feet southeasterly at the				
Blue Hill Avenue to 108 Dacia Street. 7 13 7 1 7 02125 Aissworth Street, WR., Public way, from Agasiz Park, WR., Public way, from 48 1 - 3 Burroughs Street to approximately 230 feet 6 southwesterly. 02131 19 5 - 67, 2 - 68 20 7 6 6 02130 7 Agasiz Road, B.P., from opposite 60 Fenway 02131 10 02131 20 7 6 6 02130 7 Agasiz Road, B.P., from opposite 60 Fenway 02131 to opposite 55 Park Drive. Ainsworth Street Footway, W.R., Public way, from 207 Note; this is a part road, under the care, counter and custody of the D.C.R. 7 7 6 6 11 02131 2215 20 Agaunt Street, Dor, Public way, from 77 7 Neponset Avenue to 30 Train Street. 12 16 7 5 7 7 7 7 7 7 7 7 7 7 10 7 10 02119 2119 <tr< td=""><td></td><td>et Rox Private way from</td><td>200</td><td></td><td></td><td></td><td></td><td></td><td></td><td></td></tr<>		et Rox Private way from	200							
13 7 1 7 2125 Aisworth Street, W.R., Public way, from 1562 Centre Street to 57 Tyndale Street. 20 Agnissiz Park, W.R., Public way, from 48 1 - 3 20 Burroughs Street to approximately 230 feet 6 6 Southwesterly. 02131 9 5 - 67, 2 - 68 20 8 6 6 6 6 6 02130 02131 02131 02131 02131 Agsist Road, B.P., from opposite 60 Fernway to opposite 50 Park Drive. Ainsworth Street Footway, W.R., Public way, from 50 Note; this is a park road, under the care, control and custody of the D.C.R. 20 7 6 6 02131 9 7 6 6 02131 0214 0214 0214<			1 200			7				
7 Aissworth Street, W.R., Public way, from 1562 Centre Street to 57 Tyndale Street. 1-3 20 Agassiz Park, W.R., Public way, from 48 1-3 4 Burroughs Street to approximately 230 feet 6 6 9 5 - 67, 2 - 68 20 8 6 6 6 02130 5 - 67, 2 - 68 7 6 02130 6 02131 6 6 Agassiz Rond, B.P., from opposite 60 Ferway to opposite 55 Park Drive. Ainsworth Street Footway, W.R., Public way, from 207 Belgrade Avenue to 60 Tyndale Street. 02131 Agassa Street, Dor, Public way, from 77 7 6 6 1 7 6 6 6 1215 20 7 7 6 6 1210 20131 2131						7				
3 152 Centre Street to 57 Tyndale Street. 1-3 20 Agassiz Park, W.R., Public way, from 48 1-3 Burroughs Street to approximately 230 feet 02131 19 5 - 67, 2 - 68 20 8 7 6 6 6 02131 7 6 6 6 6 7 6 6 7 7 6 6 6 6 7 6 6 7 7 6 6 6 6 7 7 7 6 8 1 20 7 7 6 8 1 20 10 7 6 10 7 7 7 7 7 8 1 10 102215 7 10 12 1 7 13 7 10 14 7 10 10 11	7									
Agassiz Park, W.R., Public way, from 48 Burroughs Street to approximately 230 feet southwesterly.4 6 6 0213119 8 6 6 021305 - 67, 2 - 6820 7 6 6 6 02131Agassiz Road, B.P., from opposite 60 Fenway to opposite 55 Park Drive.Ainsworth Street Footway, W.R., Public way, from 207 Belgrade Avenue to 60 Tyndale Street.Note; this is a park road, under the care, control and custody of the D.C.R.20 7 6 6 6 64 7 7 8 8 1 0221520 7 7 6 6 6 64 7 7 7 7 8 8 1 1221520 7 7 6 6 6 6 6 1 021314 7 7 7 7 8 	-					1562 Centre Street to 57 Tyndale Street.				
19 6 02131 8 7 6 6 02130 7 Agassiz Road, B.P., from opposite 60 Fenway to opposite 55 Park Drive. Ainsworth Street Footway, W.R., Public way, from 207 Belgrade Avenue to 60 Tyndale Street. Note; this is a park road, under the care, 						4				
876602131Agasiz Road, B.P., from opposite 60 Fenway to opposite 55 Park Drive.Ainsworth Street Footway, W.R., Public way, from 207 Belgrade Avenue to 60 Tyndale Street.Note: this is a park road, under the care, control and custody of the D.C.R.20477686102131022156Agawam Street, Dor., Public way, from 77 Neponset Avenue to 30 Train Street.81615107100212002119Aganis Way, B.P. Note; see Harry Agganis Way.12*Agres Avenue, H.P., Private way, from 812 River Street to southerly at the M.B.T.A. Railroad.121810180211918Alabama Street, Dor., from 170 Almont Street			feet			6 02131				
6660213002131Agassiz Road, B.P., from opposite 60 Fenway to opposite 55 Park Drive. Note; this is a park road, under the care, control and custody of the D.C.R.Ainsworth Street Footway, W.R., Public way, 										
O 21300 2131Agassiz Road, B.P., from opposite 60 Fenway to opposite 55 Park Drive.Ainsworth Street Footway, W.R., Public way, from 207 Belgrade Avenue to 60 Tyndale Street.Note; this is a park road, under the care, control and custody of the D.C.R.204 7 8 1 0221520Agawam Street, Dor., Public way, from 77 Neponset Avenue to 30 Train Street.1216 5 3 7 0212212Agaanis Way, B.P. Note; see Harry Agganis Way.12 1 18 512 10 10 104 5 512 10 10 1018 518 10 10 10118 5Alabama Street, Dor., from 170 Almont Street	6									
To opposite 55 Park Drive.from 107 Belgrade Avenue to 60 Tyndale Street.Note; this is a park road, under the care, control and custody of the D.C.R.204776802131022156Agawam Street, Dor., Public way, from 77 Neponset Avenue to 30 Train Street.*Akron Place, Rox., Private way, from 30 Akron Street to northeasterly.16157370212202119Agganis Way, B.P. Note; see Harry Agganis Way.12*Agnes Avenue, H.P., Private way, from 812 River Street to southerly at the M.B.T.A. Railroad.121810 0211918Alabama Street, Dor., from 170 Almont Street										
4 7 8 1 0221520 7 6 6 02131Agawam Street, Dor., Public way, from 77 Neponset Avenue to 30 Train Street.*Akron Place, Rox., Private way, from 30 Akron Street to northeasterly.16 5 3 7 0212212 1 7 10 0211912 10 02119Agamis Way, B.P. Note; see Harry Agganis Way.12 1 1 2Akron Street, Rox., Public way, from opposite 21 Alpine Street to 29 Regent Street.*Agnes Avenue, H.P., Private way, from 812 River Street to southerly at the M.B.T.A. Railroad.12 7 7 10 0211918 5Alabama Street, Dor., from 170 Almont Street	to opposite 55 Note; this is	Park Drive. s a park road, under the				from 207 Belgrade Avenue to 60 Tyndale				
7680213102215*Akron Place, Rox., Private way, from 30Agawam Street, Dor., Public way, from 77 Neponset Avenue to 30 Train Street.*Akron Place, Rox., Private way, from 301615107021190212202119Aganis Way, B.P. Note; see Harry Agganis Way.12*Agnes Avenue, H.P., Private way, from 812 River Street to southerly at the M.B.T.A. Railroad.1218105021194labama Street, Dor., from 170 Almont Street		stody of the D.C.K.								
10213102215Agawam Street, Dor., Public way, from 77 Neponset Avenue to 30 Train Street.0213116*Akron Place, Rox., Private way, from 30 Akron Street to northeasterly.1612115107021190212202119Aganis Way, B.P. Note; see Harry Agganis Way.12*Agnes Avenue, H.P., Private way, from 812 River Street to southerly at the M.B.T.A. Railroad.12181050211918021195Alabama Street, Dor., from 170 Almont Street	7					6				
Agawam Street, Dor., Public way, from 77 Neponset Avenue to 30 Train Street.*Akron Place, Rox., Private way, from 30 Akron Street to northeasterly.16157310702122Agganis Way, B.P. Note; see Harry Agganis Way.Akron Street, Rox., Public way, from opposite 21 Alpine Street to 29 Regent Street.*Agnes Avenue, H.P., Private way, from 812 River Street to southerly at the M.B.T.A. Railroad.12 1 7 10 0211918 5Alabama Street, Dor., from 170 Almont Street	1									
Neponset Avenue to 30 Train Street.121615737310702122Agganis Way, B.P. Note; see Harry Agganis Way.Akron Street, Rox., Public way, from opposite 21 Alpine Street to 29 Regent Street.*Agnes Avenue, H.P., Private way, from 812 River Street to southerly at the M.B.T.A. Railroad.12180211918021191802119										
16157310702122Agganis Way, B.P. Note; see Harry Agganis Way.Akron Street, Rox., Public way, from opposite 21 Alpine Street to 29 Regent Street.*Agnes Avenue, H.P., Private way, from 812 River Street to southerly at the M.B.T.A. Railroad.12 1 7 7 10 0211918 5Alabama Street, Dor., from 170 Almont Street			n //			-				
3 7 0212210 02119Agganis Way, B.P. Note; see Harry Agganis Way.Akron Street, Rox., Public way, from opposite 21 Alpine Street to 29 Regent Street.*Agnes Avenue, H.P., Private way, from 812 River Street to southerly at the M.B.T.A. Railroad.12 1 7 10 0211918 5Alabama Street, Dor., from 170 Almont Street						1				
02122 Akron Street, Rox., Public way, from opposite Agganis Way, B.P. 21 Alpine Street, 0.29 Regent Street. Note; see Harry Agganis Way. 12 * Agnes Avenue, H.P., Private way, from 812 1 River Street to southerly at the M.B.T.A. 7 Railroad. 10 18 02119 5 Alabama Street, Dor., from 170 Almont Street	3					10				
Agganis Way, B.P. 21 Alpine Street to 29 Regent Street. Note; see Harry Agganis Way. 12 * Agnes Avenue, H.P., Private way, from 812 1 River Street to southerly at the M.B.T.A. 7 Railroad. 10 18 02119 18 5 5 Alabama Street, Dor., from 170 Almont Street										
* Agnes Avenue, H.P., Private way, from 812 1 River Street to southerly at the M.B.T.A. 7 Railroad. 10 18 02119 18 Alabama Street, Dor., from 170 Almont Street						21 Alpine Street to 29 Regent Street.				
Railroad. 10 18 02119 5 Alabama Street, Dor., from 170 Almont Street						1				
18 5 Alabama Street, Dor., from 170 Almont Street		to southerly at the M.B	.1.A.			10				

Street	WdPrec	Dist PWD Zip	Street	Wd		Prec	Dist PWD
Public way, from 170 Almont Str Messinger Street.	reet to 171			55 - 107, 56 - 108	20 2		
*Private way, from 634 Cummins I	Highway to				5 6		
171 Messinger Street. 1 - 143, 2 - 144	18				02131		
147 - 241, 148 - 240	3 5 7 02126 18			Albany Street, B.P., Rox., Public way, Eustis Street between Bethune Way Dearborn Street to 99 Kneeland Street. Note; the portion of Albany Street, fro Kneeland Street to a point approximatel	y and om 99		
	21 5 7 02126			feet northeast of Union Park Street, is the care, control and custody of MassDOT.	under f the		
Alamada Daad WD Dublia				1 - 199	3 8		
Alameda Road, W.R., Public opposite 159 Manthorne Road to I Street.					2 1 02111		
20				200 - 310, 201 - 303	3		
20 6					8 2 1		
6 02132					02118		
Alaric Street, W.R., Public way, Centre Street to 38 Spring Street.	from 2135			220 - 636, 489 - 613	8 1 2		
					1		
20 5				311 - 473	02118		
6					7		
6 02132					2 1		
	6 20				02118		
*Alaric Terrace, W.R., Private wa Alaric Street to southwesterly.	iy, from 30			615 - 795, 640 - 796	8 2 2		
20					1		
5 6				800 - 920, 803 - 885	02118 8		
6					3		
02132					7 1		
Alaska Street, Rox., Public way, Blue Hill Avenue to 62 Perrin Street					02119		
				887 - 965	8 4		
12 4					7		
7					1 02119		
10 02119							
Alban Street, Dor., Public way, Ashmont Street to opposite 74 Wel at Talbot Avenue.				Albany Street Connector, B.P., Rox., I way, from Frontage Road between Fourth Street and Widett Circle approximately 128 feet southeasterly.	West		
17 9				8			
3				2			
7 02124				1 02118			
Albano Street, W.R., Public way Kittredge Street to 80 Roslindale A				*Albemarle Court, H.P., Private way, f Albemarle Street to 15 Waterloo Street.	rom 9		
1 - 53, 2 - 54	18						
	10 5			18 20			
	6			5			
	02131						

Zip

Street	WdPrec Dist PWD Zip	Street	Wd	Prec	Dist ?	PWD	Zip
8 02136			Albion Street, Dor., Public way, from opposite 34 Clifton Street to opposite 535 Dudley Streat				
*Albemarle Street, H.P., Private way, 151 Neponset Valley Parkway to 88 Read Street. 18			Street. 8 5 7 3				
20 5 8 02136			02119 Albion Street, H.P., Public way, from 41 Beacon Street to 74 Highland Street.				
Albemarle Street, Rox., Public way, from St. Botolph Street to approximately 266 southeasterly.			18 16 5 8				
4 5 7 1 02115			02136 Albright Street, W.R., Public way, from opposite 34 Keith Street to 277 Vermont Street.				
Albemarle Terrace, Rox., Private way, opposite 13 Albemarle Street to northeast 4	from eerly.		20 17 6 6				
5 7 1 02115			02132 Alcorn Street, Bri., Public way, from between and opposite 86 and 120 Ashford Street to 1055 Commonwealth Avenue.				
Albert Place, Dor., Private way, from Adams Street to southwesterly.	309		21 3				
16 1 3 7			9 4 02134				
02122			Alcott Street, Bri., Public way, from 59 Franklin Street to 32 Mansfield Street.				
*Albert Street, Rox., Private way, Prentiss Street between Mindoro Street Tremont Street to Ruggles Street bet Annunciation Road and Tremont Street.	and		22 2 9 4				
9 4 7 10 02120			02134 Alden Road, W.R. Note; see John Alden Road.				
Alberta Street, W.R., Public way, from	2053						
Centre Street to 27 Elgin Street. 20 5 6 6 02132			*Alder Street, W.R., Private way, from 155 Roslindale Avenue to 106 Walworth Street. Odd 20 9 5 6 02131				
Albion Place, Chsn., Public way, from Main Street to approximately 350 northeasterly.			Even 20 2 5 6				
2 7 1 1 02129			02131 Aldie Street, Bri., Public way, from between 175 and 201 Everett Street to 80 Franklin Street.				

Street	WdPrec	Dist PWD Zip	Street	Wd	Prec	Dist	PWD	Zip
22				1 02129				
2 9 4				Alfred Street, W.R., Public way, from 55 Green Street to 50 Seaverns Avenue.	;			
02134 Aldo Terrace, H.P., Private way, from	27			19 6				
Williams Avenue to southwesterly.	27			6 2				
18 18				02130 Alger Street, S.B., from 473 Dorchester				
5 8 02136				Avenue to approximately 480 feet westerly and from 474 Dorchester Avenue to southeasterly.				
Aldrich Street, W.R., Public way, from Belgrade Avenue to between 700 and West Roxbury Parkway. 1 - 83, 2 - 38				Public way, from 473 Dorchester Avenue to approximately 480 feet westerly. Private way, from 474 Dorchester Avenue to southeasterly.				
	5 6			7 5				
02 44 - 168, 91 - 171	2131 20			2 5				
	8 5			02127				
02	6 2131			Algonquin Square, Dor., at the junction of Algonquin Street, Bradlee Street and Washington Street.				
Aldwin Road, W.R., Public way, f opposite 10 Brookway Road to 3 Washington Street.				17 1				
19 7				4 3 02124				
6 2 02131				Algonquin Street, Dor., Public way, from 60 Harvard Street to 389 Washington Street.)			
Aldworth Street, W.R., Public way, from Centre Street to opposite 19 Dane Street.	835			17 1				
19 8				4 3 02124				
6 10 02130				Alhambra Road, W.R., Public way, from 45 Maple Street to 76 Willow Street.				
Alexander Street, Dor., Public way, from Bird Street to 683 Dudley Street.	115			20 18				
1 - 25, 2 - 28	13 2			6 6				
	7 3			02132 Alicia Road, Dor., Public way, from 270				
02 29 - 129, 30 - 116	125			Gallivan Boulevard to 73 Mercier Avenue.				
	4 7 3			17 4				
	125			3 7				
Alford Street, Chsn., Public way, from M Way at Sullivan Square to the Boston Everett Boundary Line.				02124 Alkyris Road, W.R., Private way, from Amoret Road to south of Altair Road.	l			
2 7				20				
1				3 6				

	Street	WdPrec	Dist PWD Zip	Street	Wd	Prec	Dist	PWD	Zip
6 02132					19				
	W.R., Public way, from 1 the Boston and Brook				10 5 6 02131				
	02	2 6 2 130			*Allen's Alley, B.P., Private way, from 219 Tremont Street to westerly.	1			
2 - 296		20 6 6 2			5 1 2 1				
	02	130			02116 Allenwood Street, W.R., Public way, from 100 Anawan Avenue to 34 Pelton Street.	I			
					20 11 6 6 02132				
Street to 71 Terra Public way, fro	, Rox., from 34 Calu ce Street. m 71 Terrace Street 92 feet northwest of	to			Allerton Street, Rox., Public way, from 60 Gerard Street to 124 Magazine Street. 8				
		way 10			6 7 10 02119				
1 17,2 70		5 8 10 120			Alleyne Street, W.R., Public way, from opposite 45 Cowing Street to 41 Vershire Street.				
27 - 97		10 2 8 10			20 10 6 6				
99 - 199, 10		120 10 3 8			02132 *Alliance Way, Rox., Private way, from Atherton Street to Brewery Street.				
*Allon Boad B	02 ri., Private way, from	10 120 473			11 4				
	t to northwesterly.	175			6 2 02119				
10 9 4					Allstate Road, Dor., Public way, from 1170 Massachusetts Avenue to Willow Court. 7				
	.P., Private way, from 1 te to northwesterly.	503			8 2 3				
18 18 5 8	, ,				02125 Allston Square, Bri., Private way, from 75 Allston Street to northwesterly at the Stanley A. Ringer Playground.				
02136	V.R., Private way, from	93			21 7				
Brown Avenue to					9				

	Street	WdPrec	Dist PWD Zip	Street	Wd	Prec	Dist PWD	Zip
4 02134					*Alna Place, E.B., Private way, from 217 Webster Street to southwesterly.			
	et, Bri., Public way, fron enue to 35 Washington Stree 2 - 48				1 1 1 9			
49 - 139	9, 56 - 128	4)2134 21 7 9			02128 Alpha Road, Dor., Public way, from 388 Park Street to opposite 37 Waldeck Street. 17			
157 - 19		4 02134 21 9 9			3 4 7 02124			
162 - 19		4)2134 21 8 9 4			Alpheus Road, W.R., Public way, from 70 Bateman Street to 595 Beech Street. 18 22 5			
198 - 26		2134 21 8 9 4			 6 02131 *Alpine Place, Rox., Private way, from 54 Alpine Street to northeasterly. 			
199 - 25		2146 21 9 9 4			12 1 7 10			
263 - 31	19, 264 - 320	02146 21 10 9 4			 02119 *Alpine Street, H.P., Private way, from 679 River Street to approximately 185 feet northwesterly. 			
Bunker Hill S	et, Chsn., Public way, from Street to 306 Medford Stree				18 5 5 8 02126			
5 1 1 02129					Alpine Street, Rox., Public way, from 41 Regent Street to 46 St. James Street.			
Allston Stree	et, Dor., Public way, from t to 33 Melville Avenue.	n 120			12 1 7 10			
17 6 4 7 02124					02119 Alpine Way , Dor., Private way, from 5 Caspian Way to 131 Grampian Way.			
	et, Dor., Public way, from enue to 605 Walk Hill Stree				13 10 3 3			
3 5 7 02126					02125 Altacrest Road, W.R., Public way, from 27 Ansonia Road to approximately 285 feet southeasterly.			
					20			

	Street	WdPrec	Dist PWD Zip	Street	Wd	Prec	Dist 1	PWD	Zip
16					Seaverns Avenue.				
6 6					19				
02132					6 6				
	ad, W.R., Private way, f ad to 132 Grove Street.	rom			2 02130				
20 3					*Alveston Terrace, W.R., Private way, from Alveston Street to southeasterly.	2			
6 6 02132					19 6				
Centre Stree	et, Dor., Public way, from et to 50 Whitten Street.	339			6 2 02130				
Odd		16 4 3			Alward Road, W.R., Public way, from 8 Buchanan Road to 167 Weld Street.	38			
	02	7			20				
Even		16			6				
		5 3			6 6				
	02	7 122			02131 Alwin Street, H.P., Public way, from Dedha				
	et, Rox., Public way, from				Parkway to 236 Turtle Pond Parkway.	111			
Street.	Street to opposite 68 Read	ung			18				
8					19 5				
3 7					8 02136				
10 02119					Al Zwiercan Way, S.B., Public way, from				
Alvah Kittro	edge Park, Rox., Public way, f	rom			Boston Street to approximately 42 fe southeasterly.	et			
35 Highlar Street.	d Street to opposite 6 Linw	rood			7				
9					8 2				
5 7					5 02127				
10					Amboy Street, Bri., Public way, from	5			
02119 Alvan Terr	ace, Dor., Public way, from	73			Seattle Street to 10 Windom Street.				
Sumner St	reet to approximately 192 ly at the Dorchester North Bu	feet			22 1				
Ground.	Ty at the Dorchester North Do	11141			9				
7					4 02134				
10 7					Ambrose Street, Rox., Public way, from 9				
3 02125					Albany Street to Orchard Park Street Orchard Park.	at			
Alvarado A	venue, H.P., Public way, from				8				
Fairview A westerly.	venue to approximately 383	feet			37				
18					10 02119				
19 5					American Legion Highway, H.P., W.F	l.,			
8					Public way, from 783 Blue Hill Avenue 800 Hyde Park Avenue.				
02136	twoot WD Dublic war	rom				12			
	t reet, W.R., Public way, f 29 Greenough Avenue to					7 7			

Street	WdPrec	Dist PWD Zip	Street	Wd	Prec	Dist PWD	Zip
2 - 160	7 02124 14 9			4 6 2 02119			
162 - 260, 255 - 261	4 7 02124 14 11 4			Amory Street, Rox., W.R., Public way, fr opposite 225 Centre Street to Williams Stre 1 - 169, 2 - 168			
264 - 520, 265 - 521	2 02131 18 7 5			02 170 - 220, 171 - 199	2 119 11 4 6		
524 - 828, 525 - 845	2 02131 18 7			02 213 - 439, 222 - 446	2 130 11 6 6		
855 - 865	5 2 02131 18 8 5			02 Amory Street Connector, Rox., Public w from 34 Amory Street to 1579 Colum Avenue.	2 130 ay,		
Ames Street, Dor., Public way, from Street to approximately 585 feet Stratton Street.				11 4 6 2 02119			
14 10 4 7				*Amory Terrace, Rox., Private way, fr Alliance Way to 85 Amory Street.	om		
02124 Amesbury Street, W.R., Public way, Baker Street to approximately southwesterly.				4 6 2 02119			
20 17 6 6				southwesterly.	tha eet		
02132 Amherst Street, W.R., Public way, Belgrade Avenue to 15 Penfield Stree				3 5 8 1 02114			
20 2 5 6 02131				Anawan Avenue, W.R., Public way, from 2 Park Street to approximately 130 f northeast of 355 Belgrade Avenue at M.B.T.A. Railroad. 1 - 27, 2 - 48	èet		
Amoret Road, W.R., Private wa Alkyris Road to easterly and westerly				1 - 27, 2 - 40	8 5		
20 3 6 6 02130				02 63 - 131, 70 - 130	20 11 6 6		
Amory Avenue, Rox., Public wa Alliance Way to 75 Amory Street.	ay, from			02 Anawan Terrace, W.R., Public way, fr opposite 31 Anawan Avenue approximately 133 feet southeasterly.			

	Street	WdPrec	Dist PWD Zip	Street	Wd	Prec	Dist
20 8 5 6 02132					6/8 2 5 02127 Andrew Street, W.R.		
	Street, S.B., Private way, freet to D Street.	om			Note; see John A. Andrew Street. Andrew P. McArdle Bridge, from 479 Meridian Street (in the City of Boston) to Pearl Street (in the City of Chelsea). 1		
	' ay , S.B., Private way, from	Fid			8 1 9 02128		
Kennedy A 6 1 2	Avenue to South Jetty.				 Andrews Footbridge, E.B. Note; see Charles Ernest Andrews Footbridge. Andria Road, H.P., Public way, from opposite 		
5 02210 Anderer L	ane, W.R., Private way, from struct to contract	905			39 George Street to approximately 200 feet southwesterly.18		
20 17 6	Street to southeasterly.				6 5 8 02126		
	Place, B.P., Private way, from Street to northeasterly.	22			Angell Street, W.R., Public way, from 50 American Legion Highway to 861 Blue Hill Avenue.		
5 4 8 1	Silver to normeasterry.				14 9 4 7 02124		
Cambridge	Street, B.P., Public way, from 2 Street to 65 Pinckney Street. 5, 2 - 54	272 5 4 8			 *Angus Place, Bri., Private way, from 386 Washington Street to southwesterly. 22 3 9 		
58 - 6	6	1 114 5 3 8 1			 4 02135 Anita Terrace, Rox., from 304 Roxbury Street to southeasterly. Public way, from 304 Roxbury Street to approximately 138 feet southwesterly. 		
	02 Road, W.R., Public way, from Road to 1401 Centre Street.	114 32			*Private way, from the end of the public way to southeasterly.		
20 6 6 6 02131					11 1 7 10 02119		
Andrew S Boston Str Street, Prel	quare, S.B., at the junction eet, Dorchester Avenue, Dorches ble Street and Southampton Stre	ster			 *Ann Street, Dor., Private way, from 38 Minot Street to southeasterly. 16 10 		
7							

PWD Zip

Street	WdPrec Di	st PWD Zip	Street		Wd		Prec	Dist l	PWD	Zip
3 7 02122					W.R., Public way, to approximately					
Annabel Street, Dor., Public way, from Columbia Road to 47 Summer Street.7	m 641			11 10 6 2						
10 7 3				02130	, W.R., Public way	, from 23				
02125					o opposite 54 Baker S					
Annafran Street, H.P., W.R., Public way 515 Cummins Highway to between opposite 86 and 92 Roanoke Road.						16 6 6				
18 6				41 - 69		02132 20 5				
5 6						5 6 6				
02131	11					02132				
Annapolis Street, Dor., Public way, fro Bakersfield Street to opposite 63 S Street.					Grieco Terrace, E.I Chelsea Street to nort					
13 6				1 4						
3 3				1 9						
02125				02128	" Waland Ware D	D D.L.L.				
Annavoy Street, E.B., Public way, fro Bayswater Street to 1197 Saratoga Stree										
1 12 1				1 07,2		6 1				
9 02128						1 02114				
Annunciation Road, Rox., Public way				70 - 92, 7	1 - 95	3 4				
between 520 and 602 Parker Street to R Street (at the rear of 520 Parker Street).	uggies					1				
4 9				Antrim Street	, E.B., Public way	02114 , from 32				
7 10				Ashley Street t	to 1024 Bennington S	Street.				
02120				1 13						
Ansel Road, Dor., Public way, from op 54 Ashton Street to 1106 Blue Hill Aver				1 9						
14 12				02128 Antwerp Stree	t, Bri., from 130 Lin	coln Street				
4 7				to 400 Western						
02124				Holton Street.	from 123 Holton Str					
*Anselm Terrace, Bri., Private way, fr Glenmont Road to approximately 35				Western Avenu Odd		22				
southeasterly.						2 9				
22 8						4 02135				
9 4				Even		22 5				
02135						9				

Street	WdPrec	Dist PWD Zip	Street	Wd	Prec	Dist PWD	Zip
C	4 02135			6 2			
Appian Place, E.B., Private way,				02131			
opposite 176 Marion Street to southwester	erly.			Arborfield Road, H.P., W.R., Public w from opposite 30 Mansur Street to 4 Metropolitan Avenue.			
6 1				18			
9 02128				9 5			
Appian Way, Bri., Public way, from	118			6			
Franklin Street to opposite 66 Ray				02131	20		
Street.				Arborough Road, W.R., Public way, from Conway Street to approximately 873 f northeasterly at the Arnold Arboretum.			
2 9				20			
4 02134				4 5			
Appleton Street, B.P., Public way, from Columbus Avenue to 439 Tremont Street				6 02131			
1 - 67, 2 - 74	5 1			Arborview Road, W.R., Public way, fr between and opposite 12 and 14 Malco			
	2 1 02116			Road to opposite 66 Malcolm Road Whitcomb Avenue.			
69 - 165, 76 - 164	4			19			
	1 2			2 6			
(1)2116			2 02130			
*Aramon Street, E.B., Private way, from Everett Street to 337 Maverick Street.				Arborway, W.R., from Forest Hills Street the Forest Hills Rotary to 116 Prince Street Note; this is a park road, under the ca control and custody of the D.C.R. a	re,		
1				MassDOT. 1 - 127	19		
1 9					2		
02128					6 2		
Arbella Road, Dor., Public way, from Gallivan Boulevard to approximately 210				021	.30 19		
northwesterly.					9 5		
17					2		
12 3				021	.30 19		
7 02124					7 6		
Arborcrest Terrace, Dor., Public way,	from				2		
opposite 50 Gladeside Avenue to Ridgeview Avenue.				021	11		
-					9 6		
18 4				021	2 30		
4 7				286 - 406	11		
02126					10 6		
Arboretum Road, W.R., Public way, 3895 Washington Street to approximately				021	2 30		
feet northwesterly at the M.B.T.A Railroa				401 - 549, 412 - 550	11 8		
19					6		
7							

Street	WdPrec	Dist PWD Zip	Street	Wd	Prec	Dist	PWD	Zip
	2 02130			15 8 3				
*Arborway Terrace, W.R., Private v 869 Centre Street to approximately northerly.				3 02122				
19 8				Arch Street, B.P., Public way, from 31 Milk Street to 50 Summer Street.				
6 2 02130				3 6 1				
Arbroth Street, Dor., Public wa opposite 18 Laban Pratt Road to 1				1 02110 Archdale Road, W.R., from 562 South Street				
Street.				Archuale Koad, W.K., non 362 South Street to southeasterly.Public way, from 562 South Street to between 105 and 163 Brookway Road.				
7 3 7 02122				*Private way, from between and opposite 105 and 163 Brookway Road to southeasterly. Note; the private portion of this street, is				
Arbutus Street, Dor., Public way, fr Blue Hill Avenue to 19 Irma Street.	om 1070			under the care, control and custody of the B.H.A.				
14 12				19 11 5				
4 7 02124				2 02131				
Arcadia Park, Dor., Public way, Arcadia Street to between 15 and 2 Street.				*Archway Street, B.P., Private way, from 65 Richmond Street to northeasterly.				
15 8				3 1 1				
3 3 02122				1 02109 Arcola Street, Rox., Public way, from 71 Day				
Arcadia Street, Dor., Public way, Adams Street to 3 Draper Street. 1 - 17	from 195 15			Street to approximately 320 feet northwesterly.				
1 - 17	9 3 3			10 8 8				
2 - 38, 21 - 29	02122 15 8			2 02130				
	3 3 02122			Ardale Street, W.R., Public way, from 1438 Centre Street to 44 Walter Street.				
Arcadia Street, Rox., W.R., Public v 20 Atherton Street to 137 School Stre	vay, from			20 1 5 6				
11 4				02131 Ardee Street, E.B., Public way, from 218				
6 2 02119				Everett Street to between 347 and 363 Maverick Street.				
Arcadia Terrace, Dor., Public way, Arcadia Street to approximately								
southeasterly.	110 1661			9 02128				

Street	WdPrec	Dist PWD Zip	Street	Wd	Prec	Dist PV	VD	Zip
Arden Street, Bri., Public way, from Coolidge Road to opposite 23 Hooker Str				Walden Street.				
22				10 6				
1 9								
4 02134				02130				
Ardent Street, W.R., Public way, from	254			Arlington Avenue, Chsn., Public way, from 62 Alford Street to the Boston and Somerville				
Belgrade Avenue to 23 Colberg Avenue.				Boundary Line.				
20 8				2 7				
5								
02131				02129				
Ardmore Road, W.R., Public way, from Sidley Road to 68 Theodore Parker Road Odd				Arlington Court, Bri., Private way, from 72 Arlington Street to southerly.				
	19 6			22 12				
A	6			9				
Even	2132 20			4 02135				
	7 6			Arlington Square, B.P., at the junction of				
0	6 2132			Arlington Street, Fayette Street, Herald Street, Marginal Road and Tremont Street.	L			
*Argus Place, Bri., Private way, from Washington Street to southwesterly.	386			5 1 2				
22				1 02116				
3 9				Arlington Street, B.P., Public way, from				
4 02135				opposite 95 Beacon Street to 425 Tremon Street.				
Argyle Street, Dor., Public way, from	502			1 - 19, 2 - 20				
Talbot Avenue to 97 Welles Avenue.								
16 3				02116)			
3				21 - 177, 22 - 172	;			
7 02124					!			
*Argyle Terrace, Dor., Private way, fro				02116 Public Garden side.				
Argyle Street to northeasterly at the M.B Railroad.	.T.A.			3	;			
16				8				
3				02116)			
7								
02124 Arion Street, Dor., Public way, from	554							
Columbia Road to Davern Avenue.	<i>JJ</i> 7							
13				Arlington Street, Bri., Public way, from between 330 and 339 Market Street to				
5 7				opposite 245 Faneuil Street at 109 Oakland Street.				
3 02125				1 - 127, 2 - 36 22				
Arklow Street, Rox., Public way, from Round Hill Street at Gay Head Street t								

Street	WdPrec	Dist PWD Zip	Street	Wd	Prec	Dist	PWD	Zip
40 - 52	4 135 22 3 9			10 02130 Arnold Place, H.P., Private way, from 18 Avila Road to southwesterly.				
62 - 126	4 135 22 12 9			18 12 5 8 02136				
02 132 - 170, 133 - 157	4 135 22 10 9 4			Arrow Street, Chsn., Public way, from Lynde Street to 46 Rutherford Avenue.				
02 Arlington Street, H.P., Public way, from Metropolitan Avenue at 121 Pierce Street	135 760			1 1 1 02129				
4 Riverside Square to 82 Providence Stree 1 - 87, 2 - 70	t. 18 15 5 8			 Arthur Street, Bri., from between 75 and 97 North Beacon Street to approximately 312 feet northeast of Guest Street. Public way, from between 75 and 97 North Beacon Street to Guest Street. 				
02 74 - 154, 93 - 151	136 18 14 5 8			 *Private way, from Guest Street to approximately 312 feet northeasterly. 22 				
02 Armandine Street, Dor., Public way, fron Milton Avenue to 777 Washington Street.	136			5 9 4 02135				
17 8 4 7				Arundel Street, B.P., Public way, from 844 Beacon Street to Mountfort Street at 2 Buswell Street.				
02124 Armington Street, Bri., Public way, from Imrie Road to 14 Islington Street.				21 2 8 1				
10 - 26, 25 - 37	21 6 9 4			02215 Arvale Road, Dor., Public way, from 9 Harvard Avenue to approximately 180 feet northwesterly.				
40	134 21 7 9 4 134			14 2 4 3				
Armory Street, Chsn., Public way, from Main Street to approximately 327 northeasterly.				02121 Ascot Street, Bri., Public way, from 18 Antwerp Street to 19 Litchfield Street.				
2 7 1 1 02129				22 5 9 4 02135				
Armstrong Street, Rox., Public way, from Chestnut Avenue to 40 Mozart Street.	1 29			Ash Street, B.P., Public way, from 1 Nassau Street to 28 Oak Street.				
10 7 6				3 8 2				

	Street	WdPrec	Dist PWD Zip	Street	Wd	Prec	Dist PWD
1 02111					*Ashford Terrace, Bri., Private way, from 50 Ashford Street to 15 Wadsworth Street.		
	lace, B.P., Public way, from a eet to Somerset Street.	26			21 4		
3 6 1					9 4 02134		
1 02108					*Ashland Avenue, W.R., Private way, from 66 Cass Street to opposite 56 Summer Street.		
Ashcroft Stre Moraine Stre	eet, W.R., Public way, from eet to 82 Perkins Street.	39			20 5		
19 3 6					6 6 02132		
2 02130					Ashland Street, Dor., Public way, from Bernice Street to 40 Park Street.		
	ath, H.P., Private way, from eet to 347 West Street.	52			16 2		
18 22					3 7 02122		
5 8 02136					Ashley Street, E.B., Public way, from 1072 Bennington Street to 61 Boardman Street.		
	ad, H.P., Public way, from 7 Street to 59 Deforest Street.	17			1 13		
18 22					1 9 02128		
5 8 02136					Ashley Street, Rox., Public way, from 22 Armstrong Street to 53 Chestnut Avenue.		
	eet, W.R., Public way, from eet to 77 Walter Street.	26			10 7		
20 4					6 9 02130		
5 6 02131					Ashmont Court, Dor., Public way, from 451 Ashmont Street to approximately 175 feet		
	urt, Bri., Private way, fr Ashford Street to southwesterly				southeasterly.		
21 4					9 3 7		
9 4 02134					02122 Ashmont Park, Dor., Public way, from 212		
300 Babcock	et, B.P., Bri., Public way, fr Street to 38 Linden Street.				Ashmont Street to approximately 222 feet northwesterly.		
1 - 75, 2	2 - 68	21 4 9			16 6 3		
72 - 120	021	21			3 7 02124		
	00	3 9 4			Ashmont Street, Dor., Public way, from 247 Neponset Avenue to 760 Washington Street. 1 - 103, 2 - 174 17		
	021	54			9 3		

Zip


Street	WdPrec	Dist PWD Zip	Street	Wd	Pro	ec	Dist PWD	Zip
105 - 175	7 02124 17 11 4 7			12 1 7 10 02119				
195 - 407	02124 16 8 3 7			Aspinwall Road, Dor., Public way, from Talbot Avenue to 569 Washington Street. 1 - 41, 2 - 44	17 3			
208 - 426	02124 16 6 3 7			0 47 - 55, 48 - 52	4 7 2124 17 5			
428 - 600	02124 16 7 3			Asticou Road, W.R., Public way, from				
433 - 537	7 02124 16 9 3			South Street to Washington Street (opp the Forest Hills M.B.T.A. Railroad Statio 19 7				
549 - 603	7 02122 16 10 3			6 2 02130 Astoria Street, Dor., Public way, from 21				
*Ashmore Road, W.R., Private way, Hyde Park Avenue to approximately northwesterly at the M.B.T.A. Railros 19 7	200 feet			Street to approximately 431 feet southwe Elizabeth Street. 1 - 49, 2 - 50 59 - 85, 60 - 86	14 5 4 7 2126 18 2			
6 2 02130					4 7 2126			
Ashton Street, Dor., Public way, f Callender Street to 20 Frontenac Stre 1 - 81, 2 - 82				Athelwold Street, Dor., Public way, from Norwell Street to opposite 21 School Stree 17 1 4 3				
83 - 109, 84 - 110	14 13 4 7 02124			02124 Athens Street, S.B., Public way, from Dorchester Street to West Second Street Dorchester Avenue. Note; the portion of Athens Street, from wint the particular 225 fort another street.	near om a			
*Ashwood Terrace, W.R., Private w 153 Cummins Highway to 9 H. Terrace.				point approximately 335 feet southeast Street to B Street, has been discontinued public way. 1 - 239, 2 - 228				
19 10 5 2 02131				0 236 - 330, 245 - 337	1 2 5 2127 6 3			
Aspen Street, Rox., Public way, Copeland Street to 25 Montrose Street	from 62 et.			0	2 5 2127			

Street	WdPrec	Dist PWD Zip	Street	Wd	Prec	Dist	PWD	Zip
336 - 400, 349 - 411	6 4 2 5			Atkinson Street, Rox., Public way, from 11 Southampton Street to 75 South Bay Avenue 8				
02 Atherstone Street, Dor., Public way, fr opposite 34 Bailey Street to opposite Fuller Street.				2 2 10 02118				
17 11 4 7 02124				Atlantic Avenue, B.P., Public way, from 22 Commercial Street to 185 Kneeland Street (opposite the South Station M.B.T.A Railroad Station). Note; There is still a portion of the origina Atlantic Avenue (before it was relocated i "1971"), that runs parallel with the currer	t .l n			
*Atherton Avenue, W.R., Private way, fr 45 Albano Street to opposite 4. Washington Street. 18				location of Atlantic Avenue, (from Mil Street to 237 State Street), that is still public way. Note; see Old Atlantic Avenue. 1 - 145, 2 - 214	ĸ			
10 5 2 02131				0211	1 1 1 0 3			
*Atherton Place, Rox., Private way, from Atherton Street to northeasterly.	21			0211				
4 6 2 02119				342 - 650 0211	3 6 1 1			
Atherton Street, Rox., W.R., Public way, fr opposite 119 Lamartine Street to oppo 3080 Washington Street at Egleston Square	site			629 - 631	3 8 2 1			
11 4 7 2 02119					3 8 2			
Athol Street, Bri., Public way, from 36 Al Street to 17 Raymond Street.	die			0221 Atlantic Street, S.B., Public way, from 47				
22 2 9 4 02134				East Fourth Street to 22 Thomas Park. 7 1 2 5				
Atkins Street, Bri., from 675 Washing Street to approximately 128 feet northeas 33 Justin Road.Public way, from 675 Washington Street to Justin Road.	t of 33			02127 Atlantis Street, W.R., Public way, from 8 Lasell Street to 864 Veterans of Foreign Way Parkway.				
 *Private way, from 33 Justin Road approximately 128 feet northeasterly. 22 13 	to			20 17 6 6 02132				
9 4 02135				Atwill Road, W.R., Public way, from 41 Par Street to approximately 620 feet southea and southwest of 28 Richwood Street.				

	Street	WdPrec	Dist PWD Zip	Street	Wd	Prec	Dist PV	VD Zi	р
20 12 6 6 02132					3 02125 64 - 130, 65 - 97 15 6 3 3				
	Square, W.R., Private way, from et to southwesterly.	1 71			02125 Audubon Circle, B.P., at the junction of Beacon Street and Park Drive.				
9 6 2 02130					21 1/2 8 1				
Kennedy A Note; this	in Way, S.B., Private way, from Avenue to South Jetty. way, is not for public use.	Fid			02215 Augustus Avenue, W.R., Public way, from 1 Ethel Street to 181 Poplar Street. 1 - 77 18				
6 1 2 5 02210					10 5 6 02131				
Auburn Pl Auburn St	ace, Chsn., Private way, from reet to southeasterly.	15			2 - 78 18 9 5 6 02131				
2 6 1 1 02129					100 - 120, 107 - 123 100 - 120, 107 - 123 100 - 120, 107 - 123 100 - 120, 107 - 123				
	uare, Chsn., Private way, from reet to northwesterly.	32			02131 Auriga Street, Dor., Public way, from 14 Westglow Street to approximately 234 feet northwest of Garner Road at the Mary Hemenway Playground.				
1 1 02129	reet, Chsn., Public way, from	366			16 7 3				
	Il Street to 399 Main Street.	2 6			7 02122 *Austin Avenue, E.B., Private way, from 1141				
Even		1 1 129 2			Bennington Street to southwesterly at the M.B.T.A. Railroad.				
Even		2 7 1 1 129			1 12 1 9 02128				
Auburn Te Auburn St	rrace, Chsn., Private way, fron reet to southeasterly.	n 47			Austin Street, Chsn., Public way, from 140 Main Street to the John F. Gilmore Bridge.				
2 6 1 1 02129					2 1 1 1 02129				
Belfort Str	Street, Dor., Public way, from eet to opposite 9 Dewar Street. 7, 2 - 44	37 13 9 3			Austin Street, H.P., from 35 Gordon Avenue to 90 Sherrin Street.Public way, from 35 Gordon Avenue to 134 Windham Road.				

Street	WdPrec	Dist PWD Zip	Street	Wd	Prec	Dist PWD	Zip
*Private way, from 134 Windham Roa Sherrin Street.	d to 90			Avenue Louis Pasteur, Rox., Public way, from 300 Fenway to 221 Longwood Avenue.			
1 - 137, 2 - 136	18 12 5 8 02136			4 10 8 10			
119 - 249, 140 - 260	02136 18 22 5 8 02136			02115 *Averbuch Terrace, H.P., Private way, from 17 Madison Street to southwesterly.			
*Austin Street, W.R., Private way, fr American Legion Highway to 337 1 Street.	Harvard			18 18 5 8 02136			
Odd	14 11 3 7			Averton Street, W.R., Public way, from 126 Walworth Street to 4441 Washington Street.			
Even	02124 14 9 4 7 02124			20 9 5 5 02131 * Avery Place, B.P., Private way, from 17			
*Autumn Lane, S.B., Private way, fro Service Road to Stillings Street.	om East			Avery Street to northeasterly.			
6 6 1 5 02201				2 1 02111 Avery Street, B.P., Public way, from 172			
Autumn Street, W.R., Public way, fro Centre Street to 50 Summer Street.	m 2163			Tremont Street to opposite 580 Washington Street.			
20 5 6 6 02132				3 8 2 1 02111 Avila Road, H.P., Public way, from 1339 River			
Avalon Road, W.R., Public way, fro 240 Maple Street to between 608 a Weld Street.				Street to opposite 15 Valencia Road.			
20 20 6 6				5 8 02136 *Avon Place, Chsn., Private way, from near			
02132 Avenue De Lafayette , B.P., Public wa opposite 88 Kingston Street to oppos Washington Street.				and opposite 72 Sullivan Street to southeasterly.			
3 8 2				1 1 02129			
1 02111				Avon Street, W.R., Public way, from 431 Pond Street to the Boston and Brookline Boundary Line.			
				1			

Street	WdPrec Dist PWD Zip	Street	Wd	Prec	Dist PWD	Zip
 19 2 6 2 02130 Avondale Street, Dor., Public was opposite 15 Richmond Street to Gregory Street. 17 13 3 			*Private way, from 34 Edward approximately 124 feet southeas 1 - 35, 2 - 36 37 - 101, 46 - 102			
7 02124 Ayles Road, H.P., from 99 Safford	Street to		Ayr Road, Bri., Public way, from Street to opposite 27 Orkney Ro			
approximately 124 feet southeast Edwardson Street. Public way, from 99 Safford Street Edwardson Street.			21 14 9 4 02146			



Street

Street	WdPrec	Dist PWD Zip	Street	Wd	Prec Dist PWD Zip
B Street, H.P., Public way, from 1416 Park Avenue to the Neponset River.	6 Hyde			5 02127	
18 18 5 8 02136				Babson Street, Dor., Public way, Blue Hill Avenue to 1556 Blue Hill 1 - 11, 2 - 116	1 Avenue. 18 2 4
B Street, S.B., Public way, from West S Street at 284 Dorchester Avenue to 0 Street and after an interval, from Congress Street to 145 Seaport Bouleva Note; the portion of B Street, from 0 Street to West First Street, is inaccessing public use.	Cypher n 390 ard. Cypher ible for			15 - 45 69 - 117	7 02126 18 3 5 7 02126 18 21
1 - 249 251 - 399	6 1 2 5 02127 6			119 - 135, 120 - 130	21 5 7 02126 18 4
	1 2 5 02210			*Back Street, B.P., Private w	4 7 02126 vay, from
B Street Footway, H.P., Public way opposite 8 B Street, across the Ne River, to between 39 and 50 Easton Ave	eponset			Embankment Road to Charlesgate after an interval, from Charlesgate Granby Street.	e East and te West to
18 18 5 8 02136				From Clarendon Street to En Road.	nbankment 5 6 8 1 02116
*Babbitt Street, B.P., Private way, fro Cummington Street to 6 St. Mary's Stre				From Clarendon Street to Exet	ter Street. 5 7 8
20 2 8 10 02215				From Exeter Street to Glouces 5	02116 ster Street. 8 8 1
Babcock Street, B.P., Bri., Public way Ashford Street to 1001 Common Avenue. Odd				From Charlesgate East to Street.	02116 Gloucester 5 9 8
Even	8 4 02215 21 3 9 4			From Charlesgate West to Gra 5	1 02215 mby Street. 10 8 1 02215
Babe Ruth Park Drive, S.B., from Co Road to William J. Day Boulevard. Note; this is a park road, under th control and custody of the D.C.R.	02215 lumbia			*Badger Place, Chsn., Private way Green Street to northwesterly.	y, from 65
6 9 2				1 1 02129	

Street	WdPrec	Dist PWD Zip	Street	Wd	Prec Dist PWD Zip
Badger Road, H.P., Public way, from Cranmore Road to near 200 Wakes Avenue.				6 02132	
18 17 5 8 02136				*Baker Street, H.P., Private way, from passageway in the Town of Dedham southeasterly. Note; this street, is within the City of Bosto running contiguous to the Boston an Dedham Boundary Line.	n,
Bagnal Street, Bri., Public way, from 16 A Street to 48 Holton Street.	ldie			18 23	
22 2 9				5 8 02136	
4 02134 Reflex Struct Day Bablis and form 1	021			Baker Street, W.R., Public way, from 23 Centre Street to the Boston and Newto Boundary Line.	
Bailey Street, Dor., Public way, from 1 Dorchester Avenue to 824 Washington Str					20 16 6
17 11 4				021	6
7 02124 Baird Street, Dor., Public way, from 1	1/1				5 6 6
Blue Hill Avenue to 652 Morton Street. Odd	14 11			,	
	4 7 2124			021	6
Even	14 14 4 7 2124			Baker's Alley, B.P., Private way, from 19 North Street to northwesterly.3	92
Baker Avenue, Dor., Public way, from Bodwell Street to 266 Quincy Street.				1 1 1 02113	
15 1 3				Bakersfield Street, Dor., Public way, from 1 Stoughton Street to 26 Willis Street.	10
3 02125				13 6 3	
*Baker Court, Dor., Private way, from Willow Court to northeasterly.	85			3 02125	
7 8 2 3				 *Baldwin Place, B.P., Private way, from 1 Salem Street to southwesterly. 3 	16
02125 Baker Place, W.R., from 346 Baker Stree southwesterly.				4 1 1	
 Public way, from 346 Baker Street approximately 385 feet southwesterly. *Private way, from the end of the public to conthwesterly. 				02113 *Baldwin Place, Bri., Private way, from 3' Washington Street to southwesterly.	74
to southwesterly.				22 3	
17 6				9	

	Street	WdPrec	Dist PWD Zip	Street	Wd	Prec Dist PWD Zip
4 02135					Ballou Avenue, Dor., Public way, fro opposite 95 Willowwood Street to between	
	reet, Chsn., Public way, from 5 reet to 463 Rutherford Avenue.	00				14 10
2						4
7					021	7 24
1					2 - 162, 31 - 163	14
02129						13 4
Baldwin St	reet, H.P., Private way, from	43				7
	Road to northwesterly at t				021 *Ballou Place, Dor., Private way, from	
18					Ballou Avenue to southeasterly at t	
5					M.B.T.A. Railroad.	
5 8						14 13
02126						4
Balfour St	reet, Dor., Public way, fro	om			021	7 24
	Dalkeith Street to 99 Wayla	nd				14
Street.						10 4
13						7
1 7					021	24
3					*Balmoral Park, S.B., Private way, from 6	67
02125					East Eighth Street to southerly.	
Balina Plac	e, Dor., Public way, from 1 reet to approximately 184 f	79 eet			7	
	ly at the M.B.T.A. Railroad.				1 2	
17					5	
7					02127	
4 7					Balsam Street, Dor., Public way, from 10	
02124					Blue Hill Avenue to opposite 40 Irma Street	
Ball Street,	Rox., Public way, from Shawn	nut			14	
	oosite Hammond Street to oppos ngton Street.	ite			12 4	
2000 washi	ngton Street.				7	
9 3					02124	01
3 7					Bancroft Street, Rox., Public way, from 18 Columbus Avenue to 43 West Walnut Park.	91
10 021119						
	at WD Dublic way from 9	04			11 4	
	eet, W.R., Public way, from 8 et to 29 Custer Street.	04			6	
10					10 02119	
19 9					Banfield Avenue, Dor., Public way, from	17
6					Wooddale Avenue to approximately 413 fe	
2 02130					northeasterly.	
*Dolland W	ay, W.R., Private way, from	21			18	
	eet to northeasterly.	51			2 4	
11	-				7	
11 9					02126	
6					Bangor Road, W.R., Public way, from Bonad Road to 167 Russett Road.	26
2 02130						
					20	

19 Barker Street, B.R., Public way, from opposite 6 22 **Banks Street, W.R., Private way, from 65 9 7 12 9 9 10 12 11 12 12 12 12 12 13 12 10 12 11 12 12 12 13 12 14 12 15 14 16 16 3 19 16 19 17 19 16 19 17 19 18 19 16 19 17 19 16 19 17 19 16 19 17 19 16 19 17 19 18 10 19 10 10 12 10 12 112 12 123 12 124 12 125 123 126 12 127 12 127		Street	WdPrec	Dist PWD Zip	Street	Wd	Prec Dist PWD Zip
* Panks Street, W.R., Private way, from 65 12 20 4 21 20 20 2135 21 2135 20 2135 21 2135 20 2135 2132 2136 2132 2136 2132 2137 2133 2137 2134 2137 2135 2136 2136 2136 2137 2136 2138 2136 2139 2136 2130 2136 2131 2137 2131 2130 2131 2130 2131 2130 2131 2130 2131 2130 2131 2130 2131 2130 2131 2130 2131 2130 2131 2130 2131 2130 2131 2130 2131 2130 2131 2130	6 6					80 Goodenough Street to 109 Parsons Street.	
20 17 6 6 6 6 6 6 6 6 6 6 12 *Barlow Street, W.R. Private way, from 28 and 29 Wachuset Street to approximately 206 feet southeasterly and northwesterly. Matrix J. Street, Dur, Public way, from 1815 Dorchester Avenue to approximately 332 feet northwesterly at the M.B.T.A. Raitoad. *Barlow Street, goes in two different directions, from 29 Wachuset Street to approximately 206 feet southeasterly and from 29 Wachuset Street to approximately 206 feet southeasterly 195 feet northwesterly. 16 3 7 7 7 7 7 7 7 7 7 7 7 7 7 7 7 7 7 7	*Banks Stree		65			12 9 4	
northwesterly at the M.B.T.A. Railroad. 195 free northwesterly. 16 3 4 02130 19 7 6 2 02130 Barter Way, S.B. Public way, from 734 East Fighth Street to 183 N Street. Barras Road, Dor., Public way, from opposite 27 Galty Avenue to opposite 10 Range Road. 7 1 2 5 02127 17 4 3 7 02124 8arter Street, W.R., Public way, from 413 Centre Street to 404 South Huntington Avenue. *Barnard Place, S.B., Private way, from 597 Fast Second Street to southerly. 19 3 6 5 02130 6 5 2 2 2 02130 Barclay Road, W.R., Public way, from opposite 537 La Grange Street to approximately 355 feet southwesterly. 6 5 2 2 5 6 0 2 2 2 0 2 127 20 13 4 *Barclay Road, W.R., Public way, from 20 2 13 4 *Barclay Road, W.R., Public way, from 20 2 13 4 *Barclay Road, W.R., Public way, from 20 2 14 10 1 1 2 1 1 1 1 1 1 1 1 1 1 1 1 1 1 1 1	17 6 6 02132 Banton Street					*Barlow Street, W.R., Private way, from 28 and 29 Wachusett Street to southeasterly and northwesterly. Note; Barlow Street, goes in two different directions, from 28 Wachusett Street to approximately 206 feet southeasterly and	
3 7 02124 02130 Barnar Road, Dor, Public way, from 734 East 27 Galty Avenue to opposite 19 Range Road. 7 1 2 7 1 1 2 02127 Barhara Street, W.R., Public way, from 413 Center Street of 40 South Huntington Avenue. 19 3 6 2,100 Barbara Street, W.R., Public way, from 413 Center Street of 04 South Huntington Venue. 19 3 6 2,100 Barclay Road, W.R., Public way, from opposite 537 La Grange Street to approximately 325 feet southwesterly. 20 13 6 6 7 02122 approximately 325 feet southwesterly. 20 10 21 02127 Barnes Avenue, Rox, Private way, from 225 02127 Barnes Avenue to approximately 10 feet southwesterly at the JB T.A. Railroad. 4 7 10			eet			from 29 Wachusett Street to approximately	
Eighth Street to 183 N Street.27 Galy Avenue to opposite 19 Range Road.7121743370212702124Barbara Street, W.R., Public way, from 413* Barnard Place, S.B., Private way, from 597Centre Street to 404 South Humington6352202130635222013063520130635455220513665657201278arelay Road, W.R., Public way, from6352013021278arelay Road, W.R., Public way, from6522051365265201327*Bard Avenue, Rox, Private way, from 235Dudley Street to 39 South Street.811012111212128Barres Avenue K.R., Private way, from Durant19101912191219121912191219141914191419141914101211012121281413141	3 3 7					7 6 2	
1 1 2 7 02127 7 Barbara Street, W.R., Public way, from 413 *Barnard Place, S.B., Private way, from 597 Centre Street to 404 South Huntington *Barnard Place, S.B., Private way, from 597 Avenue. 6 19 6 2 2 02130 02127 Barclay Road, W.R., Public way, from 6 2 2 02130 02127 Barclay Road, W.R., Public way, from 5 2 02127 Barclay Road, W.R., Public way, from 5 2 02127 20 5 31 6 5 2 20 2 2132 6 * Barnes Avenue, E.B., Public way, from 540 201232 2 * Bard Avenue, Rox., Private way, from 235 20124 2 31 12 31 12 32 12 34 1 36 1 312 1 <			ast				
Centre Street to 404 South Huntington Avenue. *Barnard Place, S.B., Private way, from 597 East Second Street to southerly. 19 3 6 2 2 02130 6 5 2 02127 Barclay Road, W.R., Public way, from opposite 537 La Grange Street to approximately 355 feet southwesterly. *Barnard Place, S.B., Private way, from 540 East Third Street to northerly. 20 13 6 6 6 13 6 6 02132 6 5 2 02127 *Bard Avenue, Rox., Private way, from 235 Dudley Street to southwesterly. 6 5 02127 *Bard Avenue, Rox., Private way, from 235 Dudley Street to southwesterly. Barnes Avenue to approximately 51 feet northeasterly at the M.B.T.A. Railroad. 8 4 7 10 02119 1 2 9 9 02128 Barned Street, W.R., Public way, from 20 Ballard Street, to 39 South Street. 1 9 02128 Barnes Street, W.R., Private way, from 20 Barnes Street, W.R., Private way, from Durant Street to approximately 95 feet southeast of Berwick Street.	1 2 5					4 3 7	
35220213002127Barclay Road, W.R., Public way, from opposite 537 La Grange Street to approximately 355 feet southwesterly.*Barnard Place, S.B., Private way, from 540 East Third Street to northerly.2061366520213665627208ard Avenue, Rox., Private way, from 235 Dudley Street to southwesterly.8471010121012199911921288arnes Street, W.R., Public way, from 20 Ballard Street to 39 South Street.199921288arnes Street, W.R., Public way, from 20 Ballard Street.192202021282021282020212821292021202128212192021202128212192128212021282121820212192021210212821212202121220212122021212212821212202121321282121420212152021216202121720212182021218202121820212192	Centre Stree						
opposite537LaGrangeStreettoapproximately 355feet southwesterly.6520132513250212702132021320212702127* Bard Avenue, Rox., Private way, from 235Barnes Avenue, E.B., Public way, from 5Shawsheen Road to approximately 110 feet southwest of 3 Thurston Street and from 448471101290211919Bardwell Street, W.R., Public way, from 2019Ballard Street to 39 South Street.9021281990212802128202020202202020	3 6 2					5 2 5	
201365136602132*Bard Avenue, Rox., Private way, from 235Dudley Street to southwesterly.8471002119Bardwell Street, W.R., Public way, from 20Ballard Street, W.R., Public way, from 202222222222020	opposite 53	37 La Grange Street					
*Bard Avenue, Rox., Private way, from 235Barnes Avenue, E.B., Public way, from Shawsheen Road to approximately 110 feet southwest of 3 Thurston Street and from 44 Barnes Avenue to approximately 85 feet northeasterly at the M.B.T.A. Railroad.8141711012021191902128Ballard Street, W.R., Public way, from 20 Ballard Street to 39 South Street.Barnes Street, W.R., Private way, from Durant Street to approximately 95 feet southeast of Berwick Street.920220	20 13 6 6					5 2 5	
41711012021191Bardwell Street, W.R., Public way, from 2002128Ballard Street to 39 South Street.Barnes Street, W.R., Private way, from Durant1999Street to approximately 95 feet southeast of9Berwick Street.620	*Bard Avenu Dudley Street		35			Shawsheen Road to approximately 110 feet southwest of 3 Thurston Street and from 44 Barnes Avenue to approximately 85 feet	
Ballard Street to 39 South Street. Barnes Street, W.R., Private way, from Durant 19 Street to approximately 95 feet southeast of 9 Berwick Street. 6 20	4 7 10 02119					1 12 1	
9 Berwick Street. 6 20 20	Ballard Street		20			Barnes Street, W.R., Private way, from Durant	
2	9					Berwick Street.	
	2 02130						

	Street	WdPrec	Dist PWD Zip	Street	Wd		Prec Dist PWD Zip
6						5 8	
6 02132						02136	
*Barrett Avenue, M Street to weste	S.B., Private way, from 2 rly.	11			Even	18 18 5	
7						8 02136	
1 2 5 02127					*Barstow Street, Bri., Private wa Saunders Street to northwesterly.	y, from 36	
	, Dor., Public way, from t to Elmer Road oppos				21 6 9 4		
16					02134		
8 3 7 02124					*Bartlett Avenue, W.R., Private wa and 41 Billings Street to northea southwesterly. Note; Bartlett Avenue, goes in tw	asterly and	
	Bri., Public way, from street to 5				directions, from 40 Billings northeasterly and from 41 Billing southwesterly.		
21 6					20 16		
9 4					6 6		
02134					02132		
	, Public way, from 12 Ba pproximately 152 f	rry eet			Bartlett Place, B.P., from 98 Saler 18 Cooper Street and 13 Wiget Stree Public way, from 98 Salem approximately 50 feet northwesterl	eet. Street to	
15 3 3 3					*Private way, from the end of the to 18 Cooper Street and 13 Wiget S		
02125					4		
	or., Public way, from 4 42 Richfield Street.	25 15			1 1 02113		
1 - 01, 8 - 04	r	3			Bartlett Street, Chsn., Public way		
	021	3 3 25			Monument Square to 55 School after an interval, from 18 Pearl S		
69 - 95, 74 -		15			Walker Street. 1 - 41	2	
		2 4				4	
	021	3 25				1	
97 - 109	021	15			2 - 26	02129 2	
		1 3				3	
	021	3				1	
Down Stucot IID	021 from 1278 Divor Street				30 - 76, 45 - 91	02129 2	
southeasterly at th	e, from 1378 River Street he M.B.T.A. Railroad. 1378 River Street to					5 1 1	
*Private way, fr	om 42 Business Street ne M.B.T.A. Railroad.	to			80 - 122, 97 - 125	02129	
Odd	ie m.d. i.a. Kaliloau.	18				6 1	
		19					

	Street	WdPrec	Dist PWD Zip	Street	Wd	Prec Dist PWD Zip
	02	1 2129			16 8	
	reet, Rox., Public way, from no reet at 1 John Eliot Square to 2				3 7 02124	
9 5 7 10 02119	n Sucet.				Battery Street, B.P., Public way, fro Hanover Street to approximately 24 northeast of 357 Commercial Street. 1 - 41	
	ation Drive, Rox., Public way, a reet to Washington Street.	from			2 - 50	1 02109 3
9 5 7						2 1 1 02109
	eet, W.R., Public way, from reet to 4196 Washington Street.	14			Battery Wharf , B.P., Private way opposite 390 Commercial Stre northeasterly.	
19 13 5 2	C				3 2 1 1 1	
02131 Basto Terr	race, W.R., Public way, from reet to approximately 328				02109 Batterymarch Street, B.P., Public wa 174 High Street to Water Street at 1 Square.	
northeaste 20 4 5	rly.				Note; there is a branch to Batter Street, from 42 Batterymarch Street Broad Street, this branch, is part of the way.	to 75
2 02131					3 6	
Burrell Str	Street, Dor., Public way, from reet to 68 Clifton Street. 5, 2 - 30	8			1 1 02109	
		5 7 3			Baxter Street, S.B., Public way, from o 62 C Street to opposite 207 E Street.	pposite
17 - 7	71, 34 - 62	2125 8 6 7 3 2119			6 2 2 5 02127	
583 Beech	treet, H.P., W.R., Public way, Street to 20 Grassmere Road.	rom			*Bay Street, B.P., Private way, fr Fayette Street to southeasterly.	om 56
		18 22 5 8 2131			5 1 2 1 02116	
91 - 1	19, 106 - 120 02	18 22 5 8 2136			02116 Bay Street, Dor., Public way, from Dorchester Avenue to approximately southeast of South Sydney Street M.B.T.A. Railroad.	90 feet
	Road, Dor., Public way, from Street to opposite 72 Elmer Ro				1 - 69, 2 - 34	15 6 3
Beaumont	Street to opposite 72 Elmer Ro	ad.				

3

3

02125 Bayard Street, Bri., Public way, from 21 Myrick Street to 243 North Harvard Street.

Street

40 - 70

Bayside Street, Dor., Public way, from 183 Savin Hill Avenue to approximately 279 feet southwesterly at the McConnell Park.

13 10 3

3

02125

*Bay State Place, S.B., Private way, from 543 East First Street to southerly.

02127

Bay State Road, B.P., Public way, from opposite 583 Beacon Street at Charlesgate West to Granby Street.

1 - 217, 2 - 214	5
	10
	8
	10
	02215
225 - 233, 226 - 232	21
	2
	8
	10
	02215

Bayswater Street, E.B., from 1035 Saratoga Street near Barnes Avenue to southeast of 36 Annavoy Street.

Public way, from 1035 Saratoga Street to 36 Annavoy Street.

*Private way, from 36 Annavoy Street to southeasterly.

1

12 1

9

02128

*Bay View Place, S.B., Private way, from 558 East Eighth Street to northerly.

7

2

2 5 02127 Beach Street, B.P., Public way, from 727 Atlantic Avenue to 684 Washington Street. Note; the portion of Albany Street, from Hudson Street to the John F. Fitzgerald Expressway Surface Road, is closed to vehicular traffic, it is open to pedestrian traffic only. 3 8 2 1 02111 Beach Street, Dor., Public way, from 193 Freeport Street to 37 Park Street. 16 2 3 7 02122 Beacham Street, Chsn., Public way, from 20 Arlington Avenue to Cambridge Street. 2 7 1 1 02129 Beach Point Place, Dor., Private way, from Harbor Point Boulevard to Ocean View Drive. 13 3 3 3 02125 Beachview Road, E.B., Public way, from 63 Montmorenci Avenue at Drumlin Road to 63 Orient Avenue. 1 14 1 9 02128 Beacon Street, B.P., Bri., Public way, from opposite 58 Tremont Street to the Boston and Brookline Boundary Line (at St. Mary's Street) and after an interval (Beacon Street passes through the Town of Brookline), from the Boston and Brookline Boundary Line (at Ayr Road) to the Boston and Newton

Boundary Line (at Stone Avenue). Note; the portion of Beacon Street, from 700 Beacon Street to approximately 440 feet southwest of Mountfort Street, is under the care, control and custody of the MassDOT.

1 - 7, 2 - 22, 9 - 25

Street	WdPrec	Dist PWD Zip	Street	Wd	Prec Dist PWD Zip
	1			1977 - 2193	21
	1 02108				16 9
27 - 65, 28 - 66	5 3				4 02146
	8			2496	21
	1 02108				16 9
67 - 99, 68 - 98	5 5				4 02167
	8 1			2498 - 2506	21 16
	02108				9
100 - 180, 101 - 201	5 6				4 02146
	8 1			Beacon Street, H.P., Public way,	
192 280 202 207	02116			Fairmount Avenue to the Boston Boundary Line.	and Milton
182 - 280, 203 - 297	5 7			18	
	8 1			16	
282 - 400, 299 - 399	02116 5			9 4	
202 400, 277 577	8			02136	
	8 1			*Beal Place, H.P., Private way,	, from 20
401 - 489, 402 - 504	02116 5			Imbaro Road to southeasterly.	
,	9 8			18 19	
	1			5 8	
491 - 535, 504 - 538	02115 5			02136	
	9 8			Beale Street, Dor., Public way, Dorchester Avenue to approximat	
	1 02215			northeasterly at the M.B.T.A. Railr	oad.
541 - 721, 590 - 722	5			16	8 7
	10 8			02124	
	10 02215			Bearse Avenue, Dor., Public way, 30 Medway Street to approximate	
776 - 880, 777 - 843	21			northeast of Butler Street at the River Reservation.	
	2 8				
	4 02215			17 13	
845 - 925, 896 - 930	21 14			3 7	
	9			02124	
	02146			Beatty Circle, Dor. Note; see Dr. Mary Moore Beatty (Circle
1862A - 1868, 1914 - 1960	21 14			Beaufield Street, Dor., Public wa	
	9 4			Granite Avenue to approximately southwesterly.	
1027 1075	02146				
1927 - 1975	21 14			16 11	
	9 4			3 7	
1962 - 2002	02146 21			02124	
	15 9			*Beauford Lane, Dor., Private	
	4			Dacia Street between Dewey Woodcliff Street to opposite 12	
	02146			Avenue.	

Street	WdPrec	Dist PWD Zip	Street	Wd	Prec Dist PWD Zip
13				Becket Street, Dor., Public way, from Gallivan Boulevard to 3 Van Winkle Str	
7				16	
10 02125				11 3	
Beaufort Road, W.R., Public way, from 5 Centre Street to Lakeville Road.	39			7 02124	
19				Beckler Avenue, S.B., Public way, from Street to approximately 221	292 K feet
5 6				northeasterly.	
2 02130				6 6	
Beaumont Street, Dor., Public way, from 6	07			2	
Adams Street to 26 Carruth Street.	1 (1			5 02127	
16 8				*Beckwith Street, Dor., Private way	
3 7				Hillsboro Street to 9 Harrow Street and 24 Harrow Street to approximately 8 northwesterly.	
02124				7	
*Beaver Place, B.P., Private way, from Brimmer Street to David G. Mugar Way.	71			10	
				777	
5 5				02125	
8 1				Bedford Street, B.P., Public way, fro Chauncy Street to 125 Summer Str	om 50
02108				Church Green.	eet at
Beaver Street, B.P., Public way, from Beacon Street to opposite 25 Beaver Place.	91			3	
				8 2	
5 5				1 02111	
8				Beech Street, H.P., W.R., Public way	from
02108				Beechmont Footway to 408 Belgrade A	venue
Beaver Street, H.P., from Enneking Parkw	vay			at Kenneth Street. 58 - 64	20
to opposite 244 Reservation Road. Public way, from opposite 244 Reservation	ion				7 6
Road to approximately 525 feet northeast 45 Cleveland Street.	of				6
*Private way, from the end of the public w	av			59 - 67	02132 20
to Enneking Parkway.					11
18					6 6
12 5				92 - 184, 93 - 203	02132 20
8				72 - 107, 75 - 205	8
02136					5 6
Beck Street, E.B., Public way, from Brem Street to between 481 and 570 Chelsea Street				186 - 370, 205 - 319	02131 20
East side.	1			186 - 370, 203 - 319	9
	11 1				5 6
021	9 28				02131
West side.	1			325 - 573	18 11
	10 1				5
	9				6 02131
021	.28				

Street	WdPrec	Dist PWD Zip	Street	Wd	Prec Dist PWD Zip
374 - 580	18 10 5 6			Beechmont Terrace, H.P., Public way, from 758 Beechmont Street to approximately 668 feet northeasterly and northwesterly.	
577 - 665, 584 - 664	0 2121 18 22 5 6 2131			18 22 5 6 02136	
Beechcroft Street, Bri., Public way, from Faneuil Street to 505 Washington Street.				Beechwood Street, Dor., Private way, from opposite 50 Wilrose Street to southwesterly.	ı
22 10 9 4 02135				14 1 4 3 02121	
Beecher Street, W.R., Public way, from Boylston Street to 95 Paul Gore Street.	n 50			*Beechwood Street, Dor., Private way, from opposite 201 Geneva Avenue to Jeanne Drive	
19 1 6 2 02130				14 1 4 8 02121	
Beech Glen Street, Rox., Public way, from Fort Avenue to 165 Highland Street.	n 60			Beethoven Street, W.R., Public way, from opposite 4 Arcadia Street to 3099 Washington Street.	
11 1 7 10 02119				11 4 6 6 02119	
Beechland Circle, W.R., Public way, Beechland Circle to between and opp 4555 and 4577 Washington Street. Note; this street, was formerly co Beechland Street.	osite			Belden Square, Dor., Public way, from 15 Belden Street to Ramsey Street. 7 10	i
18 11 5				7 3 02125	
6 02131				Belden Street, Dor., Public way, from 764 Dudley Street to 20 Humphreys Street.	ŀ
Beechmont Footway, H.P., Public way, near 665 Beech Street to near 705 Beech Street.				7 10 7 3	
18 22 5 6 02136				02125 Belfort Street, Dor., Public way, from 1048 Dorchester Avenue to opposite 75 Saxton Street.	
Beechmont Street, H.P., Public way, Beechmont Footway to near 141 Sh Street at Goff Street.				1 - 43 13) 3
18 22 5 6 02136				2 - 60 2 - 60 02125 02125	3 3 3

Street	WdPrec	Dist PWD Zip	Street	Wd	Prec Dist PWD Zip
45 - 53	13			5	
	10			02127	
	3			Bellaire Road, W.R., Public way, fi	rom
02	3 125			opposite 19 Burnside Avenue to 47 Cer	
				Avenue.	
Belgrade Avenue, W.R., Public way, fi	om			20	
1736 Centre Street to 760 South Street. Note; there is a branch to Belgrade Aven				20 6	
from 412 Belgrade Avenue to Beech Stree				6	
Kenneth Street.	i ui			6	
1 - 207, 2 - 232	20			02131	
	2			Bellamy Street, Bri., from 51 Burton Stree	et to
	5 6			easterly.	
02	131			Public way, from 51 Burton Street to Match	hett
209 - 347, 234 - 338	20			Street.	
	8			*Private way, from Matchett Street to easter	rly.
	5			22	
02	6 131			22 13	
340 - 370, 349 - 365	20			9	
,	8			4	
	5			02135	
02	6			Belle Avenue, W.R., Public way, from	84
392 - 404, 399 - 447	132 20			Baker Street to opposite 80 Northdale Roa	
572 - +0+, 577 - +17	20 7				
	6			20	
	6			16 6	
408 - 420	132			6	
408 - 420	20 11			02132	
	6			Bellevue Street, Dor., Public way, from	89
	6			Barry Street to 435 Columbia Road.	0)
	132			1 - 145, 2 - 20	15
434 - 446	20 18				1
	6				3 3
	6			02	125
02	132			24 - 34	15
*Belgrade Terrace, W.R., Private way, fi					4
361 Belgrade Avenue to approximately					3
feet northeasterly at the M.B.T.A. Railroad				02	3 125
-				36 - 80	125
20					3
8 5					3
6				02	3 125
02132				82 - 104	125
Belgravia Place, B.P., Private way, from	19				2
Charter Street to northeasterly.	17				4
5				02	3
3				02	125
1				Bellevue Street, W.R., Public way, from	89
1				Bellevue Hill Road to 1942 Centre Street.	20
02113				1 - 5, 2 - 6	20 12
					6
*Bell Court, S.B., Private way, from 104	+ D				6
Street to 70 Old Colony Avenue.					132
6				13 - 223, 68 - 226	20 14
2					6
2					6
				02	132

Street	WdPrec Dist PWD Zip	Street	Wd	Prec Dist PWD Zip
14 - 60	20 11 6		Belmore Terrace, W.R., Public way, fr Boylston Street to 15 Oakview Terrace	
225 - 327, 228 - 328	6 02132 20 10 6		19 1 6 2 02130	
Bellevue Hill Road, W.R., from 87 L Street to 767 West Roxbury Parkway Note; this is a park road, under control and custody of the D.C.R.			Belnap Road, H.P., Public way, f Eastmont Road to 80 Leighton Road. 18 19 5 8	rom 6
20 10 6 6 02132			02136 Belnel Road, H.P., Public way, fre Osceola Street to between 36 Poydras and 750 River Street.	
Bellflower Street, Dor., Public way, Boston Street to 769 Dorchester Ave 7 8 2			18 5 5 8 02126	
3 02125			Belton Street, Dor., Public way, fro Gallivan Boulevard to 184 Milton Stree	
 Bellingham Place, B.P., Private way, Revere Street to northwesterly. 5 4 	from 85		16 12 3 7 02124	
8 1 02114 Bellvista Road, Bri., Public way, 1 Allston Street to the Boston and I Boundary Line.			Belvidere Street, B.P., Rox., Public wa opposite 120 Huntington Avenue a Newton Street to 154 Massachusetts Av 1 - 71, 2 - 42	t West venue. 4 6 8
21 8 9 4 02146			50 - 108	$ \begin{array}{c} 1 \\ 02115 \\ 4 \\ 2 \\ 2 \\ 1 \end{array} $
*Belmont Place, E.B., Private way, Everett Street to northeasterly.	from 122		75 - 123	02115 4 5 7
1 2 1 1 02128			Bennet Place, E.B., Private way, fr White Street to northerly.	02115
Belmont Street, Chsn., Public way, Bunker Hill Street to between 354 Medford Street.			1 8 1 9 02128	
5 1 1 02129			Bennet Street, B.P., Public way, from b and opposite 150 and 200 Harrison Ava approximately 240 feet northwesterly.	

8 2 1		15 9
02111		3 3
Bennett Street, Bri., Public way		02122
Market Street to 91 Oakland Stree 1 - 27, 41 - 89	22	Bentley Street, Bri., Public way, from 35
,	12	Henshaw Street to 22 Sparhawk Street.
	9 4	22
	02135	3
2 - 38, 29 - 37	22 3	9 4
	9	02135
	4	Benton Street, Rox., Public way, from 716
42 - 126, 95 - 131	02135 22	Columbus Avenue to 981 Tremont Street.
	10	9
	9 4	4
	02135	7
Bennington Street, E.B., Public	way, from 2	10 02120
Porter Street at Central Square to		Beram Avenue, W.R., Public way, from 417
and Revere Boundary Line. 1 - 125, 2 - 200	1	Beech Street to Beechland Circle.
1 - 123, 2 - 200	6	10
	1	18
	9 02128	5
149 - 187	1	6 02131
	5 1	
	9	Berkeley Street, B.P., Public way, from James J. Storrow Memorial Drive to 505 Tremont
202 - 466, 215 - 465	02128 1	Street.
202 - 400, 215 - 405	10	Note; the portion of Berkeley Street, from Beacon Street to the James J. Storrow
	1	Memorial Drive, is under the care, control
	9 02128	and custody of the D.C.R. Note; the portion of Berkeley Street, from a
467 - 619, 468 - 704	1	point approximately 55 feet northwest of
	11	Cortes Street to approximately 252 feet
	9	southeasterly, is under the care, control and custody of the MassDOT.
(21 1240 1170 1250	02128	1 - 221, 2 - 140 5
621 - 1349, 1170 - 1350	1 12	1 2
	1	1
	9 02128	02116
708 - 1154	1	142 - 218 4
	13	2
	9	1 02116
	02128	224 - 308, 225 - 307 5
Benson Street, Bri., Public wa Antwerp Street to 35 Litchfield St		68
22		02116
5		*Berkshire Street, Dor., Private way, from 79
9 4		Beaumont Street to 33 Westmoreland Street.
4 02135		
Bentham Road, Dor., Public	way, from	16 8
opposite 50 Draper Street to bety		3

107 Mt. Ida Road.

	Street WdPree	Dist PWD Zip	Street	Wd	Prec Dist PWD Zip
7 02124					6 02132
Harvard Street to	or., Public way, from 144 approximately 1,000 feet Talbot Avenue at the 14			Even	20 12 6 6 02132
1 - 19	2 4 3			Berwick Street, W.R., Public way, Baker Street to Barnes Street.	from 382
2 - 164, 43 - 93	2 4			20 17 6 6	
21 - 41	3/7 02124 14 7			02132 Beryl Street, W.R., Public way, Aldrich Street to 317 Cornell Street. 1 - 49	from 38 20
95 - 159	4 3 02124 14			1-4)	9 5 6
	10 4 7 02124			2 - 78	02131 20 8 5 6
junction of Kilsyth	ins Circle, Bri., at the Road and Lanark Road.			57 - 79	02131 20 2
21 12 9 4				Bethune Way, Rox., Public way, fro	5 6 02131
02146 Bernice Street, Do Ashland Street to so	or., Private way, from 65 outherly.			Street between 1010 Harriosn Av opposite 36 Dearborn Street to op Zeigler Street.	enue and
16 2 3 7 02122				8 4 7 10 02119	
*Berry Street, Do Redfield Street to so 16	or., Private way, from 47 outheasterly.			Beverly Street, B.P., Public wa Causeway Street between Haverh and Medford Street to opposite Washington Street.	ill Street
10 3 7 02122				3 4 1 1	
	ri., Public way, from 210 et to 9 Travis Street.			02114 Bexley Road, W.R., Public way, 1	from 122
1 9 4 02134				Florence Street to 4164 Washington	Street.
Bertson Avenue,	W.R., Public way, from Street to 632 La Grange			5 2 02131	
Odd	20 17 6			Bickford Avenue, Rox., Public way, Heath Street to 36 Wensley Street.	from 107

Street	WdPrec Dist PWD Zip	Street	Wd	Prec Dist PWD Zip
Odd	10 5 8 10		*Billings Lane, W.R., Private way, from 25 Pond Street to approximately 608 fea northerly.	
Even	120 10 6 6 10 120		19 2 6 6 02130	
02	120		Billings Street, W.R., Public way, from 10 Oakmere Street to 304 Spring Street.	2
Bickford Street, Rox., Public way, fi between and opposite 288 and 296 Cer Street to opposite 89 Heath Street.			20 16 6	
1 - 21, 2 - 116	10 7 6		6 02132	
02 31 - 115	10 130 10 6		Bilodeau Road, Dor., Public way, from 3 Washington Street to approximately 250 fee northeasterly.	
02	6 10 130		14 3 4	
Bicknell Street, Dor., Public way, ft opposite 31 Bradshaw Street to 165 Harv Street.			3 02121 Biltmore Street, W.R., Public way, from 25	· •
Odd	14 2 4 3		Chestnut Avenue to 291 Lamartine Street. Odd 1	9 4 6
02 Even	121 14 7 4		0213 Even 1	9 6
02 Bigelow Circle, Bri., Public way, from	3 121 129		0213	6 2 00
Bigelow Street to approximately 180 southeasterly.			Binford Street, S.B., from a poir approximately 499 feet northwest of an between 200 and 300 A Street t	d to
22 7 9 4 02135			approximately 300 feet southeast of an between 200 and 300 A Street. Public way, from between 200 and 300 A Street to approximately 499 fee northwesterly.	A
Bigelow Street, Bri., Public way, from Brooks Street to opposite 602 Washing Street.	ton		*Private way, from between 200 and 300 A Street to approximately 300 fee southeasterly.	
2 - 118 3 - 205	22 13 9 4 135 22		6 1 2 5 02210	
02 128 - 260	7 9 4 135 22		Binney Street, Rox., from near and opposit 74 Fenwood Road to northeast of 33 Longwood Avenue. Public way, from near and opposite 7	3
	11 9 4		Fenwood Road to 333 Longwood Avenue. *Private way, from 333 Longwood Avenue t northeasterly.	0
02	135			

Street	WdPrec	Dist PWD Zip	Street	Wd	Prec Dist PWD Zip
4 10 8				6 02132	
10 02115				*Bird Place, W.R., Private way, from Centre Street to northwesterly.	1931
*Biosquare Drive, B.P., Private way, fr East Concord Street at the rear of 710 Alba Street to Frontage Road (Southbound side)	any			20 12 6 6	
8 1				02132	21
2 5 02118				Bird Street, Dor., Public way, fro Hancock Street to 160 Magnolia Street. 1 - 53	13
*Birch Road, W.R., Private way, from Da Road at the rear and opposite of 241 Cotta					5 7 3 02125
Road to 165 Grove Street.				2 - 102, 61 - 103	15 1 3
15 6 6				109 - 137, 110 - 138	3 02125 13
02132 Birch Street, W.R., Public way, from 1 Durnell Avenue to 760 South Street.	166				4 7 3
20				Birmingham Parkway, Bri.	02125
2 5 6				Note; see Leo M. Birmingham Parkway	
02131	40			*Biscoe Place, Chsn., Private way, fr Russell Street to southwesterly.	om 56
Birchcroft Road, H.P., Public way, from Blake Street to approximately 150 f northwest of 38 Pinewood Street.				2 6 1	
18 6				1 02129	
5 8 02126				Bishop Street, W.R., Public way, free Everett Street to 6 Newbern Street.	om 15
Birchland Avenue, W.R., Public way, from Cass Street to 39 Johnson Street.	77			19 6 6	
20 16				2 02130	
6 6 02132				Bishop Joe L. Smith Way, Dor., Publi from between 74 and 91 Geneva Ave 98 Washington Street.	
Birchland Terrace, W.R., Public way, from Birchland Avenue to approximately 155 f northwesterly.				14 3	
20 16				4 3 02121	
6 6 02132				*Bismarck Street, Dor., Private way 755 Cummins Highway to approximate	
Birchwood Street, W.R., Public way, from 3 Grove Street to 5268 Washington Street.	351			feet southwest of 80 Fairlawn Avenue.	
20 15 6				21 5	
~			I		

	Street	WdPrec	Dist PWD Zip	Street	Wd	Prec Dist PWD Zip
8 02126					opposite Clinton Street.	
	treet, W.R., Public way, from treet to Porter Street.	173			3 6 1	
11 6					1 02109	
6 6 02130					Blackwell Street, Dor., Public way, from nea 4 Bowman Street to 321 Neponset Avenue.	r
	treet, Dor., Public way, from eet to 112 Park Street.	60			16 10 3	
16 1					7 02122	
3 7 02122					Blackwood Street, B.P., Public way, from 158 St. Botolph Street to approximately 266 fee southeasterly at the M.B.T.A. Railroad.	
	t chsn., Private way, from t to northwesterly.	92			4 5 7	
2 5					1 02115	
1 1 02129					Blagden Street, B.P., Public way, from 90 Exeter Street to 1 Huntington Avenue.)
	on Avenue, S.B., Private way, fr Jenter Place to easterly.	om			4 2	
6 1 2					2 10 02116	
2 5 02210					Blaine Street, Bri., Public way, from 120 Braintree Street to approximately 405 fee southwesterly.	
	Circle, Rox., Private way, fr wood Avenue to approximately a asterly.				22 2	
4 10 8					9 4 02134	
10 02115					Blake Street, Dor., H.P., Public way, from 140	5
	Street, Rox., Private way, fr yood Avenue to southwesterly.	om				5
4 10					:	5 8
8 10 02115						
	Street, E.B., Public way, fr 072 and 1088 Bennington Stree					8
Ashley Str	eet to opposite 202 Leyden Stree	et.			Blakemore Street, W.R., Public way, fron opposite 225 Florence Street to 435 Hyde	
13 1 9					Park Avenue. From Florence Street to the M.B.T.A Railroad, Odd.	9
02128		1				5
	Street, B.P., Public way, from Street to North Street near				0213	2 1

Street	WdPrec Dist PWD Zip	Street	Wd	Prec Dist PWD Zip
From Florence Street to the M Railroad, Even.	.B.T.A. 19			2 02130
Kaliload, Even.	19			
	5		Blenford Road, Bri., Public way, fr Colborne Road at 24 Melton Road to	
	2 02131		of 28 Priscilla Road.	
From Hyde Park Avenue	to the		28 - 52	21 11
M.B.T.A. Railroad, Odd.	19 12			9
	6			4
	2		33 - 41	02135
From Hyde Park Avenue	02131 to the			13
M.B.T.A. Railroad, Even.	18			9 4
	7 5			02135
	2		Bloomfield Street, Dor., Public way, f	rom 451
	02131		Geneva Avenue to 50 Greenbrier Stree	
Blakeville Street, Dor., Public way, fr	om 150		17	
Bowdoin Street to 58 Olney Street.			2	
15			4 3	
2 4			02124	
3			Bloomington Street, Dor., Public wa	ay, from
02121			32 Tolman Street to 985 William T. M	forrissey
Blanchard Street, Rox., Public way, f Bartlett Street to 40 Norfolk Street.	from 64		Boulevard.	
Barnett Street to 40 Norrork Street.			16	
9			10 3	
5 7			7	
3			02122	
02119	_		Blossom Court, B.P., Public way Blossom Street between Emerson Pl	
Blanche Street, Dor., Public way, opposite 55 Everdean Street to 116			William Cardinal O'Connell W	
Road.	letery		approximately 270 feet northeasterly.	
16			3	
2			5	
3 7			8	
02122			02114	
Blandford Street Steps, B.P., Publi	c way.		Blossom Street, B.P., Public way	
from near 700 Beacon Street at the	bridge		opposite 236 Cambridge Street to n Charles Street.	hear 275
crossing over the Massachusetts Turn Blandford Street (Now Discontinued).	pike to		churtes Street.	
			3 5	
5 10			8	
8			1	
1			02114	
02215	200		Bluefield Terrace, Dor., Public way, Gladeside Avenue to 34 Ridgeview Av	
Blanvon Road, W.R., Public way, fro Hyde Park Avenue to approximately 2				, onde.
northwesterly at the M.B.T.A. Railroad	1.		18 4	
Odd	19 7		4	
	6		7	
	2 02130		02126	
Even	19			
	12			
	6			
			1	

Street	WdPrec	Dist PWD Zip	Street	Wd	Prec Dist PWD Zip
				453 - 577	12
					7 7 7
					3/10 02121
Blue Hill Avenue, Dor., Rox., W.R., Pul	olic			478 - 658	14 3
way, from 409 Dudley Street to 530 Ri Street at Mattapan Square.					4 3/10
Note: the bridge crossing over the M.B.T Railroad, near Woodhaven Street, is under	.A.			660 - 680	02121 14
care, control and custody of the MassDOT.				000 - 080	6
Franklin Park side.	12 7				4 3
3	3 /10			682 - 760	02121 14
	121 8				7 4
1 05,55 150	7 7				3 02121
	/10			762 - 788	14
2 - 34	119 8				7 4
	5 7				3 02124
	/10 119			783 - 939, 798 - 870	14 9
67 - 249	12 4				47
	7			800 077	02124
02	/10 119			890 - 966	14 10
134 - 218, 230 - 292	13 1				4 7
3	7 /10			947 - 1141	02124 14
02 253 - 279	119 12				11 4
	6 7				7 02124
	/10			968 - 1138	14
281 - 345	119 12				12 4
	6 7				7 02124
	/10 121			1140 - 1170	14 13
	13 1				4 7
3	7 /10			1143 - 1175	02124 14
02	121 14			1110 1170	14
312 - 428	1				4 7
	4 /10			1177 - 1305	02124 14
02 347 - 451	121 12				14 4
	2 7				7 02126
	/10 121			1178 - 1246	14 5
	121 14 1				3 4 7
	4			1040 1000	02126
	/10 121			1248 - 1282	14
					4

Street	WdPrec	Dist PWD Zip	Street	Wd	Prec Dist PWD Zip
1284 - 1376	7 02126 18 2 4 7			Blue Star Memorial Highway, W.R., from 320 Spring Street to the Boston and Dedham Boundary Line. Note; this was a portion of the Veterans of Foreign Wars Parkway, that was re-named, under Chapter 435 of the Acts of 1947.	
1323 - 1357	02126 14 8			Note; this highway, is under the care, control and custody of the MassDOT.	
1379 - 1473, 1410 - 1468	4 7 02126 18 3 5			20 16 6 6 02132	
1489 - 1537, 1510 - 1520	7 02126 18 21			*Blueview Circle, W.R., Private way, from 5 Blueview Road to approximately 330 feet southerly.	
1526 - 1680, 1539 - 1671	5 7 02126 18 4			20 3 6 6 02132	
	4 7 02126			*Blueview Road, W.R., Private way, from West Boundary Road to 74 Woodley Avenue.	
Blue Hills Parkway, Dor., from nea River Street at Mattapan Square to the H and Milton Boundary Line. Note; this is a park road, under the control and custody of the D.C.R.	Boston			20 3 6 6 02132	
18 4 4				Board Alley, B.P., Public way, from 237 Hanover to southeasterly.	
7 02126				3 3	
*Blue Jay Circle, W.R., Private way. West Main Street to West Main Street.	, from			1 1 02113	
14 9 4 7 02124				Boardman Street, E.B., Public way, from 2 Ford Street at 970 Saratoga Street to near and opposite 440 William F. McClellan Highway.	
*Blue Ledge Drive, W.R., Private way East Boundary Road to opposite Washington Street.				1 13 1 9	
18 11 5 6 02131				02128 Bobolink Street, W.R., Public way, from 40 La Grange Street to opposite 45 Pheasant Street.	
Blue Ledge Terrace, W.R., Private way Blue Ledge Drive to southeasterly.	, from			20 10 6 6	
10 11 5 6 02131				02132 Bodwell Street, Dor., Public way, from 92 Bird Street to 410 Columbia Road.	
-				15 1	

	Street	WdPrec	Dist PWD Zip	Street	Wd	Prec Dist PWD Zip
3 3 02125					Bonad Road, W.R., Public way, from 443 Weld Street to the Boston and Brookline Boundary Line.	
	Road, W.R., Public way, fro Street to approximately 785 for y.				20 19 6	
20 5					6 02132	
6 6 02132					Bonair Street, W.R., Public way, from 51 Dwinell Street to 741 Veterans of Foreigr Wars Parkway.	
	eet, Rox., Public way, fro Mozart Street to 10 Wym				20 17 6	
10 9					6 02132	
6 2 02130					*Bond Drive, S.B., Private way, from Courthouse Way to Marina Park Drive.	l
*Bolton Plac	ce, Chsn., Private way, from 1 to northeasterly.	33			6 1 2	
2 6					5 02210	
1 1 02129					Bond Street, B.P., Public way, from near 1 Hanson Street to 2A Milford Street.	
Dorchester Second Stree Note; the point approx	et, S.B., Public way, from Street to opposite 100 W et at A Street. portion of Bolton Street, from imately 325 southeast of oppos	est a ite			3 7 2 1 02118	
approximate	econd Street at A Street to a po ly 127 feet northwest of oppos et, has been discontinued as	ite			Border Street, E.B., Public way, from 5 Condor Street to 60 Sumner Street. 60 - 178, 61 - 177	l
	, 2 - 144	6				l
		2			02128	
	021	5			180 - 270, 219 - 265	
153 - 24	45, 156 - 194	6				
		3			00100	
		2 5			02128 273 - 399, 274 - 400	
	021	27				7
202 - 3	14, 253 - 317	6 4				
		2			02128	
	021	5			401 - 447, 402 - 448	
	021				8	
	I, Dedham, W.R., Private wa r East Street (in the Town				9)
	a point near the rear of 53				02128	;
	Street (in the City of Boston).				Boston Street, Dor., S.B., Public way, from 716 Columbia Road at Edward Everet	
20					Square to opposite 598 Dorchester Avenue a	
15 6					Andrew Square. 1 - 45	1
6					1-43	
02026						

Street	WdPrec	Dist PWD Zip	Street	Wd	Prec Dist PWD Zip
02 - 174, 79 - 215	5 127 7 8 2 3			*Private way, from Chapman Place to Province Street.	45
02 176 - 274, 221 - 273	125 7 9			1 1 02108	
02	2 3 125			Bothwell Road, Bri., Public way, from 2 Faneuil Street to 19 Hobson Street.	237
Boston Fish Pier , S.B., Private way, from a Northern Avenue to northeasterly.	212			22 10 9 4	
6 1				02135	
2 5 02110				Boulevard Terrace, Bri., Public way, fr opposite 196 Allston Street to 14 Commonwealth Avenue.	
Boston University Bridge, from Commonwealth Avenue (in the City Boston) to Memorial Drive (in the City Cambridge.	of			21 9 9	
Note; this bridge, is under the care, con	trol			4 02134	
and custody of the D.C.R. 21 2 8				Bourne Street, W.R., Public way, fr Neponset Avenue opposite 628 Canterb Street to 89 Walk Hill Street. 1 - 21. 2 - 216	
4 02215					7 6
Boston Wharf Road, S.B., Public way, fr Seaport Boulevard to approximately 300 southwest of 381 Congress Street at W Service Road.	feet			02	2 130 19 12 6
3				02	2 130
6 1 5 02210				Bournedale Road, W.R., Public way, fr Northbourne Road opposite 40 Bourne Str to opposite 259 Wachusett Street.	
Bostonia Avenue, Bri., Public way, from Breck Avenue to approximately 285 southeast of 12 Regal Street.				19 12 6	
22				2 02130	
4 9 4 02135				Bourneside Street, Dor., Public way, from Melville Avenue to 228 Park Street. 1 - 31. 2 - 40	114
*Boswell Lane, Chsn., Private way, from Bunker Hill Street to Concord Avenue.	146			1 - 51. 2 - +0	1 3 7
2 4 1 1 02129				43 02	124 17 3 4 7
Bosworth Street, B.P., from 45 Provi Street to 100 Tremont Street.				Boutwell Street, Dor., Public way, from 2 Neponset Avenue to 142 Train Street.	
Public way, from 100 Tremont Street Chapman Place.	to			16 7	

Street	WdPrec	Dist PWD Zip	Street	Wd	Prec Dist PWD Zip
3 7 02122				2 - 124	4 3 02124 14
Bow Street, H.P., Public way, fro 232 Dana Avenue to Garfield Aver				2 - 124	4 4
18 17 5 8 02136				13 - 91	3 02124 15 5 4 3
Bowditch Road, W.R., Public wa Moss Hill Road to approximatel northwesterly.				93 - 121	02124 15 5 4
19 2 6 2 02130				123 -153	3 02122 15 5 4
Bowdoin Avenue, Dor., Public wa junction of 2 Bowdoin Street Washington Street to 25 Eldon Street	and 352			130 - 244, 157 - 245	3 02124 15 2 4
14 4 4 3 02121				247 - 281	3 02122 15 7 3
Bowdoin Park , Dor., Public way Bowdoin Street to approximatel northwesterly.				248 - 316, 283 - 329	3 02122 15 3
15 2 4 3 02122				320 - 434, 331 - 431	3 3 02122 15 4 3
Bowdoin Street, B.P., Public wa Beacon Street to 106 Cambridge S					3 02122
1 - 49, 86 - 88	3 6 1 1			Bowen Street, S.B., Public way Street to 157 Dorchester Street. 141 - 192, 148 - 196	, from 183 D 6 2
2 - 72	02114 3 6 1			199 - 243, 201 - 242	2 5 02127 6
100 - 156	02114 3 6				3 2 5 02127
State House.	1 02108 5 3 8			252 - 298, 257 - 293	7 4 2 5 02127
	1 02133			Bower Street, Rox., Public wa Walnut Avenue to 158 Walnut A	
Bowdoin Street, Dor., Public way Hancock Street to 352 Washington 1 - 11				12 5 7	

	Street	WdPrec	Dist PWD Zip	Street	Wd	Prec Dist PWD Zip
3 02119					Boylston Place, W.R., Public way, from 156 Boylston Street to approximately 254 fee	
	B.P., Public way, fr w Chardon Street to Sudb				northeasterly. 11 4	
3 6					6 2 02130	
1 1					*Boylston Square, B.P., Private way, from 32	2
	Dor., Public way, from to 35 Chickatawbut Street				Boylston Street to opposite 660 Washington Street.	
16 10	to 55 Chickatawout Sheet				3 8 2	
3 7					1 02116	
Park Street to southwesterly.	, W.R., Public way, from 2 approximately 230 f				Boylston Street, B.P., Rox., Public way, from 200 Brookline Avenue near Park Drive to opposoite 636 Washington Street. Note; from Dalton Street to the southwesterly line of Massachusetts Avenue, is under the care, control and custody of the MassDOT.	,
20 11 6					Note; from Hemenway Street and Ipswich Street to Ipswich Street at 1241 Boylston	l
6 02132					Street opposite Park Drive, is under the care control and custody of the D.C.R. Note; from a point approximately 240 fee	
	or., Public way, from 1 101 Westville Street.	06			northeast of Brookline Avenue to Brookline Avenue, is under the care, control and custody of the D.C.R.	e
15 5					Boston Common and Public Garden.	
4 3 02124					8 1 02116	
	Dor., Public way, from to 71 Woodrow Avenue.	68			1 - 63, 2 - 64	3
14 10					02116 72 - 426	5
4 7 02124					1	
	hsn., Public way, from 52 Pleasant Street.	29			02116 351 - 535	
2 3					6 8 1	
1 1 02129					452 - 980 02116 2	ŀ
Boyle Way, S.B. Note; see Mary I	Rovle Way				2	2
*Boylston Place	, B.P., Private way, from 1	.24			537 - 691 02116	5
Boylston Street t	o southeasterly.				8	
1 2 1					02116 693 - 889	5 3
02116					c	

Street	WdPrec	Dist PWD Zip	Street	Wd	Prec Dist PWD Zip
	1				6
001 000	02116				2
891 - 999	5 9				02130
	8			Boynton Street, W.R., Public way, fro	om 103
	1			McBride Street to 136 South Street.	
000 1100	02115			11	
998 - 1130	4 6			10	
	8			6	
	1			2	
	02115			02130	
1005 - 1113	5 10			Brackett Street, Bri., Public way,	from
	8			opposite 357 Faneuil Street to Washington Street.	583
	1			washington Street.	
	02115			22	
1115 - 1361	5			7	
	2 8			9 4	
	1			02135	
	02215				0.1
1134 - 1154	4			Bradbury Street, Bri., Public way, fi Franklin Street to 52 Mansfield Street.	com 81
	7 8			Odd	22
	1				2
	02215				9
1240 - 1352	5				4
	2			Even	02134 22
	8 1			Even	1
	02215				8
1365 - 1399	21				4
	1				02134
	8 1			Braddock Park, B.P., Public way,	
	02215			Carleton Street to 437 Columbus Avenu	ue.
1385 - 1400	21			4	
	1			3	
	8 1			2	
	02215			1	
				02116	
Boylston Street, W.R., Public way Centre Street to 3161 Washington	Street.			Bradeen Street, W.R., Public way, fror Washington Street to approximately 9 southeasterly.	
1 - 27	19			Sourcestery.	
	3 6			19	
	2			11	
	02130			5 2	
2 - 56A	19			02131	
	1 6			Bradeen Street Footway, W.R., Publi	0. WOV
	2			from 60 Bradeen Street to Brookway T	
	02130				
31 - 107, 58 - 106	19			19	
	4			11	
	6 2			5 2	
	02130			02131	
119 - 219	11			Bradfield Avenue, W.R., Public way	from
	6			1540 Centre Street to 963 South Street.	, 10111
	6 2				
	02130			20	
120 - 220	11			7	
	4			6	

Street	WdPrec	Dist PWD Zip	Street	Wd	Prec Dist PWD Zip
2 02131				3 02124	
*Bradford Circle, W.R., Private way, fro between 979 and 987 South Street approximately 175 feet northerly.				Bradlee Street, H.P., Public way, from Meacham Street at 138 Bradlee Street near American Legion Highway to 54 Saffor Street.	ır
20 7 6 2 02131				18 8 5 8 02136	
Bradford Road, Dor., Private way, from 1 River Street to the rear of 168 River Street.	.50			Bradshaw Street, Dor., Public way, from 5 Esmond Street to opposite 128 Glenwa	
18 1 4 7 02126					4 6 4 3
Bradford Street, B.P., Public way, from 2 Shawmut Avenue to opposite 50 Walthe Street.					4 2 4
3 7 2 1 02118				,	3 1 4 7 4 3
Bradlee Court, H.P., Public way, from Bradlee Street to approximately 240 fr northeasterly.	81 eet			0212	1
18 8 5 8 02136				Bradston Street, Rox., from opposite 9 Atkinson Street to the junction of 85 Massachusetts Avenue and 70 Southampto Street. Note; this street, is under the care, control an	0 n
Bradlee Lane, H.P., Public way, from Bradlee Street to approximately 235 fr northeasterly.				custody of the MassDOT.	
18 8 5 8				2 3 02118	
02136				*Bradstreet Avenue, W.R., Private way, from 65 Mt. Hope Street to southwesterly.	n
Bradlee Park, H.P., Public way, from Bradlee Street to approximately 235 fr northeasterly.				18 7 5 2	
8 5 8 02136				02131 Bradwood Street, W.R., Public way, from 31 Belgrade Avenue to opposite 64 Colber Avenue.	
Bradlee Street, Dor., Public way, from School Street to between 389 and 4 Washington Street at Algonquin Square.				20 8 5	
17 1				6 02131	
4				Braeburn Road, H.P., Public way, from 7 Myopia Road to approximately 140 fee	

	Street WdP	rec Dist PWD Zip	Street	Wd	Prec Dist PWD Zip
southwest of Ches	stnut Street.			42 - 132, 83 - 123	21 8
18 12 5					9 8 02134
8 02136				Braintree Street, Bri., Public way Everett Street to 20 Franklin Street.	
Braemore Road, Chiswick Road Commonwealth A Odd				22 2 9 4 02134	
Even	4 02146 21 15 9 4			Branch Street, B.P., Public way, Charles Street to 2 Spruce Street. 5 3 8	from 17
Braewood Street,	02146 H.P., Public way, from 58			8 1 02108	
Austin Street to 38 18 12 5 8 02136	8 Braeburn Road.			Branchfield Street, Dor., Public y Butler Street at the M.B.T.A. Rail Medway Street.	
	Rox., Public way, from 114 003 Washington Street.			3 7 02124	
11 4 6 10 02119				*Brandywyne Drive, E.B., Private 864 Saratoga Street to 910 Saratoga 1 13	
Brahms Street, W Street to northwes Public way, from 4. Nikisch Avenue.	 A.R., from 4597 Washington at of 41 Nikisch Avenue. 597 Washington Street to 41 597 Mikisch Avenue to 			1 9 02128 Brannon-Harris Way, B.P., Private 589 Shawmut Avenue to northweste Note; this way, is under the care, c custody of the B.H.A.	erly.
20 9 5 6 02131				9 3 7 1 02118	
	H.P., Public way, from Cleveland Street to 253			Branton Street, Dor., Public way, Gallivan Boulevard to 134 Minot St	
18 12 5 8 02136				16 9 3 7 02122	
	Bri., Public way, from 227 o 244 Kelton Street. 21 5			Brattle Way, B.P., Public way, Cambridge Street to 40 Hawkins Str Note; this way, is a public footway.	
	9 8 02134			3 6 1	

:	Street	WdPrec	Dist PWD Zip	Street	Wd	Prec Dist PWD Zip
1 02114						9 02128
Babcock Street	, B.P., Private way, fro at the rear of 100 venue to 8 Harry Aggar	01			100 - 162	1 4 1 9 02128
21 2 8 4					165 - 311, 172 - 312	1 5 1 9 02128
	Public way, from 19 to 3025 Washington Stree				319 - 545, 320 - 550	1 10 1 9
11 4 6 10 02119					551 - 659, 552 - 664	02128 1 11 1 9
Brayton Road, Bri Kenrick Street to Boundary Line.	i., Public way, from 1 the Boston and Newt				Bremen Terrace, W.R., Public way Orchardhill Road to approximately northeasterly.	02128 y, from 50 y 180 feet
22 4 9 4 02135					11 8 6 2 02130	
	Public way, from opposite 610 Washington Street.	te 22 4			Brent Street, Dor., Public way, fror 28 Melbourne Street to 660 W Street.	
2 - 26	021	9 4			1 - 49, 2 - 46	17 6 4 7
	021	7 9 4 35			64 - 82, 65 - 101	02124 16 3 3
	B., at the junction Breed Street and Sarato					7 02124
Street.		-			Brenton Street, Dor., Public way, Glenway Street to opposite 124 C Street.	
12/13 1 9 02128					14 3 4	
	, Public way, from 10 o 176 Gladstone Street.	10			3 02121	
1 13					Brentwood Street, Bri., Public way Everett Street to 116 Franklin Street	
1 9 02128					22 2 9	
	., Public way, from Cur 30 and 239 Sumner Stree				4 02134	
1 - 161. 2 - 86		1 3 1			Brewer Street, W.R., Public way Burroughs Street to 21 Eliot Street.	, from 20
					19	

Street

Brighton Avenue, Bri., Public way, from 460 Cambridge Street to 1103 Commonwealth
Avenue. 1 - 59, 2 - 80 21 3
9 4 02134 61 - 261 21 4 9
4 02134 84 - 188 21 5
9 4 02134 190 - 264 21 6 9
4 02134
Brighton Square, Bri., at the junction of Academy Hill Road and Chestnut Hill Avenue. Note; also know as George A. Wilson Square.
22
3/9 9 4 02135
 Brighton Street, Chsn., from 89 Cambridge Street to Maffa Way. Public way, from 89 Cambridge Street to Perkins Street and after an interval, from a point approximately 310 feet southeast of Caldwell Street to Maffa Way.
*Private way, from Perkins Street to approximately 292 feet northerly.
2 7 1 1
02129
Brimmer Street, B.P., Public way, from 84 Beacon Street to 112 Pinckney Street.
5 5
8 1 02108
Brinsley Street, Dor., Public way, from 151 Columbia Road to 142 Washington Street.
14 4 3 02121

Street	WdPrec	Dist PWD Zip	Street	Wd	Prec Dist PWD Zip
Brinton Street, Rox., from 2856 Wash Street to approximately 165 feet southe Codman Park.	east of			9 4 02135	
Public way, from 2856 Washington Str approximately 75 feet southeast of Co Park.	odman			Brockton Street, Dor., from 770 C Highway to northeasterly. Public way, from 770 Cummins Hig	
*Private way, from a point approximate feet southeast of Codman Par approximately 90 feet southeasterly.	ely 75 k to			approximately 206 feet north Messinger Street. Private way, from the end of the publi	east of
11 3 7				northeasterly. 1 - 37, 6 - 38	18 21 5
3 02119					7 02126
Broad Street, B.P., Public way, from the F. Fitzgerald Expressway Surface Road State Street.	to 113			41 - 47, 42 - 52	18 3 5 7
1 - 77	3 6				02126
	1 1 02109			Bromfield Street, B.P., Public way, 1 Tremont Street to 369 Washington St	
2 - 70	3 6 1			3 6 1	
72 - 112, 79 - 149	02109 3			1 02108	
	6 1 1			Bromley Street, Rox., Public way, Heath Street to 38 New Heath Street.	
	02110			10 7	
*Broadlawn Park, W.R., Private way, point approximately 620 feet south Boston and Newton Boundary Line	of the			6 10 02130	
Boston and Newton Boundary Line.				Bronx Road, W.R., Public way, from 51 Birchland Avenue to 2253 Centre	Street.
20 6 6				1 - 29	20 5 6
02167					2 02132
Broadway , B.P., S.B., Public way, fr Piedmont Street to opposite 78 Charles	Street			2 - 48, 23 - 51	20 16
South and after an interval, from A Street across the Fort Point Chan Dorchester Avenue at West Broadway.					6 2 02132
50 - 100	5 1 2			Brook Avenue, Dor., Public way, fr Dudley Street to 571 Dudley Street.	
	5			1 - 61, 2 - 62	8 5
Broadway, from Albany Stre	02116 et to				7
Dorchester Avenue.	6				3 02119
	1 2			63 - 87	13 1
	5 02127				7 3
Brock Street, Bri., Public way, fro Oakland Street to 487 Washington Stree				64 - 136, 89 - 135	02125 13 2
22 10					7 3
					02125

*Brook Street, W.R., Private way, from 76 Mt. Hope Street to approximately 797 feet northeasterly.

18 7 5

2 02131

Brookdale Street, W.R., Public way, from 193 Florence Street to opposite 156 Sycamore Street.

> 1 - 23 19 13 02131 2 - 60, 29 - 59 19 10 02131

5

2

5

2

Brook Farm Road, W.R., Public way, from near 585 Baker Street to 330 Corey Street.

02132

Brookfield Street, W.R., Public way, from 830 South Street to 49 South Fairview Street.

02131

Brookford Street, Dor., Rox., Public way, from 188 Blue Hill Avenue to 77 Howard Avenue.

13 1

7 3

02125

Brookledge Street, Rox., Public way, from near and opposite 118 Elm Hill Avenue to 268 Humboldt Avenue.

12	
7	
7	

10

02121

Brookley Road, W.R., Public way, from 297 Forest Hills Street to between and opposite 3521 and 3553 Washington Street.

- 11
- 8

6

2

02130

Brookline Avenue, B.P., Rox., Public way, from 645 Beacon Street and 540 Commonwealth Avenue at Kenmore Square to the Boston and Brookline Boundary Line.

Note; from a point approximately 300 feet northeast of Park Drive to a point approximately 180 feet southwest of Riverway (this the portion of Brookline Avenue that goes across Park Drive), is under the care, control and custody of the D.C.R. Note; the bridge and its approaches over the

Massachusetts Turnpike between Lansdowne Street and Newbury Street, are under the care, control and custody of the MassDOT. 1 - 31 5

1 - 31	3
	10
	8
	10
	02215
48 - 126	5
	2
	8
	10
	02215
51 - 239, 140 - 240	21
	1
	8
	10
	02215
241 - 503, 242 - 482	4
	10
	8
	10
	02215
484 - 504	10
	4
	8
	10
	02215

Brook Marshall Road, Rox., Public way, from Melnea Cass Boulevard to Raynor Circle. Note; the portion of Brook Marshall Road at

Melnea Cass Boulevard has pedestrian access only.

9

- 4 7
- 10

Street	WdPrec	Dist PWD Zip	Street	Wd
Brooks Street, Bri., Public way, from Faneuil Street to near 460 North Be				Brookstone Street, W.R., Private way, from 3968 Washington Street to southeasterly.
Street. Note; the portion of Brooks Street, from 460 North Beacon Street to the Massach	usetts			19 11
Turnpike, is under the care, control custody of the D.C.R.	and			5 2
1 - 71, 2 - 58	22 11			02131 D. J. G. J. D. D. H
	9 4			Brookvale Street, Dor., Public way, from 2092 Dorchester Avenue to between 21 and 37
62 - 144, 87 - 147	2135 22			Hutchinson Street.
	7 9			16 11
C	4 2135			3 7 02124
Brooks Street, E.B., Public way, from Bremen Street to between 97 and 121 Co				02124 Brookview Street, Dor., Public way, from
Street. 1 - 69, 2 - 70	1			1059 Blue Hill Avenue to between 436 and 468 Harvard Street.
1 - 09, 2 - 70	5			14
ſ	9 2128			11 4
71 - 113, 74 - 112	1 6			7 02124
	1			Brookway Footpath, W.R., Public way, from
0 116 - 200, 141 - 155	2128			Brookway Terrace to 335 Hyde Park Avenue.
, .	7 1			11 5
C	9 2128			2 02131
125 - 139	1 9			Brookway Road, W.R., from Brookway
	1 9			Terrace near 173 Brookway Road to 3904 Washington Street.
0 157 - 231, 202 - 246	2128 1 8			Public way, from Brookway Terrace near 173 Brookway Road to a point approximately 95 feet southwest of Aldwin Road.
	1 9			*Private way, from 3904 Washington Street to
	2128			approximately 95 feet southwest of Aldwin Road. 1 - 39, 61 - 173 19
Brooksdale Road , Bri., Public way, from Parsons Street to 17 Ranelegh Road.	1 228			11 5
22 11				2 02131 40 - 60 19
9 4				7
02135 Brookside Avenue, W.R., from opposite	186			2 02131
Boylston Street to southwesterly. Public way, from opposite 186 Boylston S to 157 Green Street.				Brookway Terrace, W.R., Public way, from Brookway Footpath to 173 Brookway Road.
*Private way, from 157 Green Stree southwesterly.	et to			19 11
11 6				5 2 02121
6 2				02131 Brown Avenue, W.R., Public way, from near
02130				229 Florence Street at Ridge Street to 292

Brown Avenue, W.R., Public way, from near 229 Florence Street at Ridge Street to 292 Poplar Street.

Prec Dist PWD Zip

Street	WdPrec	Dist PWD Zip	Street	Wd	Prec Dist PWD Zip
19				approximately 270 feet northwes Warren Street.	st of 575
10				1 - 67, 20 - 68	12
5 2					2 7
02131					3/10
*Brown Terrace, W.R., Private way, fro Seaverns Avenue to southwesterly.	om 11			77 - 211, 78 - 210	02121 14 1
19					4 3/10
6 6					02121
2 02130				Brush Hill Terrace, H.P., from bet and 256 Dana Avenue to the B Milton Boundary Line.	
Brown Way, Dor. Note; see Louis D. Brown Way.				Public way, from between 232 and Avenue to 128 Neponset Avenue.	
Browning Avenue, Dor., Public way, between 37 and 45 Bernard Street to 116 Street.				*Private way, from 128 Neponset A the Boston and Milton Boundary Li	
Odd	14			18	
	7 4			17 5	
	3			8	
	02124			02136	
Even	14 2 4 3			*Brushwood Circle, H.P., Private 965 Metropolitan Avenue to appr 305 feet southwesterly.	
	02124			18	
Brownson Terrace, W.R., Public way, fro				16	
Allandale Street to approximately 500 southerly and northwesterly.) feet			5 8	
sourierry and northwesterry.				02136	
20 6				Bryant Road, W.R., Public way,	from 139
6				Stimson Street to approximately	
2				northeasterly.	
02130				20	
Bruce Street, Dor., Public way, from				15	
Ashmont Street to 61 Wrentham Street.				6 6	
16				02132	
6 3				Bryon Road, Newton, W.R., Private	way, from
7				between 200 and 300 La Grange	Street to
02124				between 200 and 300 La Grange S	treet, with
Brucewood Street, W.R., Public way, free Rickerhill Road to 530 Veterans of				a branch extending southwesterly. Note; the portion of Bryon Robetween 200 and 300 La Grange	
Parkway. 1 - 27	20			between 200 and 300 La Grange	
1 - 27	19			within the City of Newton and the Bryon Road, from 62 Bryon Road	
	6			southwesterly, is within the City of	
	6 02132			20	
2 - 76, 31 - 75	20			20 20	
	20			6	
	6 6			6 02167	
	02132				6 12(0
Brunswick Street, Dor., Rox., Public	way.			Buchanan Road, W.R., Public way, Centre Street to 25 Morey Road.	trom 1369
from 244 Columbia Road to approxim	nately			Contro Street to 25 Morey Road.	
316 feet northwesterly and after an int				20	
from between 43 and 61 Normandy Str	eet to			6	
				66	

	Street	WdPrec	Dist PWD Zip	Street	Wd	Prec Dist PWD Zip
6 6 02131					6 1	
	m Street, H.P., Public way, a ponset Valley Parkway to Street.				2 5 02210	
18 20 5					*Bumstead Court, B.P., Private w opposite 2 Boylston Street to northwo	
8 02136					3 8 2	
	Avenue, Rox., Private way, fro Avenue to northeasterly erly.				1 02116 *Burgelau Bood W.B. Drivete u	ou from
10 7					*Bungalow Road, W.R., Private w opposite 25 Camp Road to near 85 Road.	
7 10 02130					20 15 6	
Fisher Ave	Street, Rox., Public way, from enue to 11 Lawn Street. 7. 2 - 22	n 90 10			6 02132 Bunker Street, H.P., Private wa	v from
		6 6 10			Neponset Valley Parkway near 17. Street to southeast of Manila Avenue Odd	24 River
19 - 2		2120 10 5 8				19 5 8
		10 2120			Even	02136 18 20 5
	reet, B.P., Private way, from wealth Avenue to approximately easterly.					8 02136
21 3 9					Bunker Hill Court, Chsn., Public w between 314 and 322 Bunker Hill approximately 163 feet southwesterly	Street to
9 1 02215					2 5 1	
Chardon S	lace, B.P., Public way, from 15 street to opposite 15 Sudbury St street, is a public footway only.	reet.			1 02129	
3 6					Bunker Hill Street, Chsn., Public w Lowney Way to opposite 525 Main Medford Street.	Street at
1 1 02114					1 - 105, 2 - 112	2 2 1
	treet, Dor., Public way, from Avenue to opposite 105 Bow				113 - 219, 118 - 210	02129 2 4
14 4 4					212 220 222 225	1 1 02129 2
3 02121					212 - 330, 223 - 325	2 5 1
*Bullock Butler Stre	Street, S.B., Private way, a eet to D Street.	from				1 02129

Street	WdPrec	Dist PWD Zip	Street	Wd	Prec Dist PWD Zip
327 - 452, 370 - 460	2 7 1 1			Burke Street, Rox., Public way, from betw. 716 and 748 Columbus Avenue to 10 Tremont Street.	
0212 332 - 366 0212	2 6 1 1			9 4 7 10 02120	
Bunker Hill Industrial Park , Chsn., Publ way, from 420 Rutherford Avenue approximately 1,825 feet southwesterly an northwesterly.	ic to			Burke Street, S.B.Note; see Reverend Richard A. Burke StreetBurke's Court, E.B., Private way, from Everett Street to northeasterly.	
2 2 1 1 02129				1 2 1 9 02128	
Burard Street, W.R., Public way, fro opposite 152 Dent Street to 580 La Gran, Street.				Burley Street, W.R., Public way, from 76 D Street to 355 Metropolitan Avenue.	ale
20 12 6 6				18 9 5 8 02131	
02132				Burlington Avenue, B.P., Public way, fr	om
Burbank Street, Rox., Public way, fro Edgerly Road between Norway Street at Westland Avenue to 64 Hemenway Street. 1 - 41	4 5 7 10			121 Brookline Avenue to approximately 5 feet northwesterly. 21 1 8 1 02215	
	4 7 8 10			Burmah Street, Dor., Public way, from Edgewater Drive to approximately 341 f northwesterly.	
	4 6 8 10			18 4 4 8 02126	
021 Burgess Street, Dor., Public way, from 6. Dudley Street to 37 Leyland Street.				Burnett Street, W.R., from 3553 Washing Street to 3585 Washington Street. Public way, from 3553 Washington Street 3585 Washington Street.	to
8 5 7 3				*Private way, from 59 Burnett Street southwesterly.	to
02125 Burgoyne Street, Dor., Public way, from 36 Ashmont Street to 104 Beaumont Street.	55			8 6 2 02130	
16 8 3 7				Burney Street, Rox., from 1502 Trem Street to southwesterly. Public way, from between 59 and 73 De Avenue to 1502 Tremont Street.	
02124				Private way, from 56 Delle Avenue southwesterly.	to

Street	WdPrec Dist PWD Z	Zip Street	Wd	Prec Dist PWD Zip
			Odd	19
10				5
2 8				6 2
10			Essen	02130
02120			Even	19 8
Burnham Place, S.B., Public way, from 4 East Third Street to approximately 153				6
northerly.				2 02130
6			Burrwood Road, W.R., Public	
5			Gretter Road to 18 Morey Road	
2 5			20	
02127			6	
Burnside Avenue, W.R., Public way, from	27		6	
Peak Hill Road to 234 Weld Street.			02131	
20			Burt Street, Dor., Public wa	ay, from 101
6			Ashmont Street to 800 Washing Odd	
6 6			Odd	17 9
02131				3
Burr Street, W.R., Public way, from				7 02124
Boylston Street to opposite 55 Spring P Avenue.	ark		Even	17
				11 4
19 4				7
6				02124
6 02130			*Burton Avenue, Rox., Private	
			Copeland Street to southeasterly	Ι.
*Burrage Street, W.R., Private way, from Centre Street to northeasterly.	572		12	
			4 7	
19 5			10	
6			02119 De la Starta Dia 6 72	e 117 1 .
2 02130			Burton Street, Bri., from 72: Street to northeasterly.	5 Washington
Burrell Street, Dor., Public way, from	524		Public way, from 725 Washing	
Dudley Street to between 202 and 2			approximately 225 feet northea Street.	ast of Bellamy
Norfolk Avenue. 1 - 35	8		Private way, from the end of the	public way to
	5		northeasterly.	
	7 3		22	
	119		13 9	
2 - 106, 39 - 105	8 6		4	
	7		02135	
02	3 119		Burwell Road, W.R., Public w Church Street to 115 Theodore	
*Burrill Place, S.B., Private way, from 16	5 I		20	
Steet to westerly.			19	
7			6 6	
2			02132	
2 5			Bushnell Street, Dor., Public w	
02127			Dorchester Avenue to 25 Weyar 1 - 83, 2 - 82	noke Street. 16
Burroughs Street, W.R., Public way, from	597		1 05,2-02	8
Centre Street to 100 Pond Street.				3

Street	WdPrec	Dist PWD Zip	Street	Wd	Prec Dist PWD Zip
02	7 124			3	
84 - 100, 85 - 99	124			6	
	11 3			1 02109	
	3 7				•,
02	124			Butler Street, Dor., Public way, from oppose 98 Richmond Street to the Butler Str	
Business Street, H.P., Public way, from 1: River Street opposite Gordon Avenue to 1: River Street opposite Hillis Road.				Walkway and from the Butler Street Walkw to 46 Ventura Street.	
1 - 35, 2 - 40	18 18			17 13	
	5			3	
02	8 136			7 02124	
39 - 133, 44 - 136	18				
	19 5			*Butler Street, S.B., Private way, fr Cypher Street between D Street and E Str	
	8			to Fargo Street between D Street and E Street	
02	136			6	
*Business Terrace, H.P., Private way, from	68			1	
Business Street to southeasterly.				2 5	
18				02210	
19 5				Butler Street Walkway, Dor., Public w	ay,
8				from 68 Butler Street across the M.B.T	
02136				Railroad to Branchfield Street.	
Bussey Street, W.R. Note; now see Flora Way.				17 13	
Buswell Street, B.P., Public way, from Mountfort Street at 15 Arundel Street to St. Mary's Street (in the Town of Brookline	74 e).			3 7 02124	
1 - 17, 2 - 24	21 2 8 1			*Buttonwood Court, Dor., Private way, fr 45 Buttonwood Street to northeasterly.	om
	215			13 7	
21 - 55, 32 - 52	21 1			3	
	8			3 02125	
02	1 215			Buttonwood Street, Dor., Public way, from	10
				Crescent Avenue to 19 Locust Street.	
*Butland Court, S.B., Private way, from O Street to westerly.	141			1 - 51, 7 - 50	13 7
					3
6 8				021	3 25
2				72 - 162, 87 - 161	7
5 02127					8 2
	a				3
*Butler Row, B.P., Private way, from Bu Square to 100 State Street.	tler			021	
-				Bynner Street, Rox., W.R., Public way, from 20 Creighton Street to 218 Jamaicaway.	om
3 6				1 - 25, 91 - 121	10
1					8 8
1 02109					10
Butler Square, B.P., Public way, from Bu	tler			021	30 10
Row to 55 Chatham Street.					9
					6

Street	WdPrec Di	st PWD Zip	Street	Wd	Prec Dist PWD Zip
	10			8	
	02130			1	
Byrd Avenue, W.R., Public way, fro	m 79			02108	
Neponset Avenue to opposite 22 St	arbird			Byron Street, E.B., Public way,	from 138
Avenue.				Coleridge Street to near 121 W	√illiam F.
				McClellan Highway.	
18				41 - 114, 45 - 205	1
7					11
5					1
2					9
02131					02128
				140 - 210	1
*Byron Street, B.P., Private way, fro	om 70				12
Brimmer Street to 16 River Street.					1
					9
5					02128



Street

Sileet	wullet Dist i wD Zip	Succi	wu	110
	d o 6 2	2 7 1 1 0212 Caled	9 onian Avenue, W.R., from 14	140
2 - 330	6 1 2	Vete soutl Public Wars *Priv	rans of Foreign Wars Parkway neast of 3 Laurie Avenue. way, from 1440 Veterans of Forei Parkway to 3 Laurie Avenue. ate way, from 3 Laurie Avenue	to ign
0212 Cabot Street, Rox., Public way, from 100- Tremont Street near 110 Hammond Street to approximately 163 feet southwesterly and after an interval, from opposite 83 Ruggle Street to Whittier Street.	4 o d	20 16 6 6 0213	easterly. 2 Street, W.R., Public way, from 1	42
1 0212 2 - 76	0 9 3 7 0		lina Avenue opposite Williams Street 116 McBride Street. 0	to
	9 5 7 0	to Po Not and o	han Tunnel, B.P., E.B., from Cross Str orter Street. e; this tunnel, is under the care, cont custody of the MassDOT.	rol
Caddy Road, Dor., Public way, from 1 Monson Street to between 46 and 58 Sanfor Street.	7		nder Street, Dor., Public way, from 10 Hill Avenue to Tucker Street. 1 - 207, 2 - 176	14 10 4 7
17 14 3 7 02126			021	
*Cahners Place, B.P., Private way, from 219 Columbus Avenue to opposite 35 Stanhop Street.		25 U	021 a Road, Bri., Public way, from oppos Jndine Road to approximately 350 f herly.	site
2 2 1 02116		22 8 9 4 0213	5	
Calder Street, W.R., Public way, from 2: American Legion Highway to 829 Blue Hil Avenue. 14 9 4 7 02124		Park	5 net Street, Rox., Public way, from 2 er Hill Avenue to 724 Huntingt ue opposite 1643 Tremont Street. 1 - 131, 2 - 136 021	ton 10 3 8 10
Caldwell Street, Chsn., Public way, from Maffa Way to 71 Perkins Street.	n		133 - 213, 140 - 234	10 5 8

$ \begin{array}{c c c c c c c c c c c c c c c c c c c $	Street	WdPrec	Dist PWD Zip	Street	Wd	Prec Dist PWD Zip
*Cathin Place, S.B., Piviate way, from 44 314 - 450 2 50llings Street to 47 Thomson Street. 4 4 6 01134 314 - 450 21 9 0210 0134 4 1 cude*1 lane to 93 Westchester Road. 0134 400 - 616, 501 - 667 61 1 cude*1 lane to 93 Westchester Road. 624 - 630 21 6 2 cubris Kreet, Rev., Public way, from 1044 624 - 630 21 9 7 cubris Kreet, Rev., Public way, from 1044 632 - 780 21 9 8 697 - 717 21 9 9 6 632 - 780 21 9 9 6 632 - 780 21 9 9 6 697 - 717 22 9 10115 9 731 - 779 21 9 1115 9 731 - 779 21 9 1114 141 - 151, 155 - 191, 218 3 1 1 1 1 1215 9 1 1 1 1 1 1 1 1 1 1	02					
6 0214 2 331-450 21 331-450 40 2 0 4 10210 0 4 11 0 0 12 0 0 13 460-616,501-667 21 14 460-616,501-667 21 15 0 0 16 0 0 17 0 0 18 0 0 19 0 0 20130 0 0 Cambria Street, Bri, Public way, from 1044 0 0 District at 134 Massachasets /venue 032-780 21 02115 0 0 0 10 0 0 0 0 11 0 0 0 0 0 10 0 0 0 0 0 0 10 0 0 0 0 0 0 0 0 0 0 0 0 0 0		1 44			303 - 491	2 9
Calvin Road, W.R., Public way, from 84 $\begin{pmatrix} 02134\\ 460-616, 501-667 & 21\\ 9\\ 4\\ 2\\ 2\\ 20130 & & & & & & & & & & & & & & & & & & &$	1 2 5				334 - 450	02134 21 4 9
$ \begin{bmatrix} 19 \\ 2 \\ 2 \\ 2 \\ 2 \\ 2 \\ 2 \\ 2 \\ 2 \\ 2 \\ $	Calvin Road, W.R., Public way, from	84			460 - 616, 501 - 667	21 6
Cambridge Street, BP, Public way, from to beneath the Dation Street Bridge.02134 632 - 7804 6 6 8 1632 - 78021 9 4 6 6 6 94 6 6 8 1632 - 78021 9 4 6 6 6 	2 6 2				624 - 630	4 02134 21 9
$\begin{array}{c} & & & & & & & & & & & & & & & & & & &$	Boylston Street at 134 Massachusetts Ave	044 enue			632 - 780	02134 21 9
Cambridge Street, B.P., Public way, from Somerset Street at Charles Circle.31 - 135, 155 - 191, 21830111111111111111111111111111223011111112230111223112311124511252350 - 3625111<	6 8 1				697 - 717	4 02135 22 6
1Cambridge Street, Bri., Public way, from 1102114141 - 151, 199 - 3633521711222 - 3424021141222 - 3424021141222 - 34251021298*Cambridge Street Avenue, B.P., Private way from 309 Cambridge Street to Charles Street at Charles Circle.350 - 362513021143350 - 3625131125112511251125112511251125112121213511212121313131314131314141414141413141414141414141 <tr< td=""><td>Somerset Street and Sudbury Street to West Cedar Street at Charles Circle.</td><td>100 3</td><td></td><td></td><td>731 - 779</td><td>4 02135 22 3 9 4</br></td></tr<>	Somerset Street and Sudbury Street to West Cedar Street at Charles Circle.	100 3			731 - 779	4 02135 22 3 9
02114222 - 3422021141222 - 3424102129802114350 - 3625102114021143021143021143Cambridge Street, Bri., Public way, from the Boston and Cambridge Boundary Line to 288 Washington Street.3Note; the portion of Cambridge Street, from Lincoln Street to Soldiers Field Road, is under the care, control and custody of the MassDOT.221 - 295, 2 - 3302214		1 1 2114 3			Maffa Way at Sullivan Square Rutherford Avenue to the E Somerville Boundary Line.	e near 572
1* Cambridge Street Avenue, B.P., Private way from 309 Cambridge Street to Charles Street at Charles Circle.350 - 362513021143Cambridge Street, Bri., Public way, from the Boston and Cambridge Boundary Line to 288 Washington Street.3Note; the portion of Cambridge Street, from Lincoln Street to Soldiers Field Road, is under the care, control and custody of the MassDOT. 1 - 295, 2 - 3302212144		8 1 2114 5 4			7 1 1	
1 021145 8 1Cambridge Street, Bri., Public way, from the Boston and Cambridge Boundary Line to 288 Washington Street.5 8 02114Note; the portion of Cambridge Street, from Lincoln Street to Soldiers Field Road, is under the care, control and custody of the MassDOT. 1 - 295, 2 - 3305 22 2121 6 9 4		1 2114 5 5			way from 309 Cambridge Street Street at Charles Circle.	e.P., Private to Charles
Boston and Cambridge Boundary Line to 288 Washington Street.*Cambridge Terrace, Bri., Private way, from 542 Cambridge Street to 12 Imrie Road.Note; the portion of Cambridge Street, from Lincoln Street to Soldiers Field Road, is under the care, control and custody of the MassDOT.211 - 295, 2 - 3302214		1 2114			5 8 1	
1 - 295, 2 - 330 22 9 1 4	Boston and Cambridge Boundary Line to Washington Street. Note; the portion of Cambridge Street, f Lincoln Street to Soldiers Field Road under the care, control and custody of	288 rom I, is			*Cambridge Terrace, Bri., Privat 542 Cambridge Street to 12 Imrie 21	
		1			9 4	

Street	WdPrec	Dist PWD Zip	Street	Wd	Prec Dist PWD Zip
Camden Street, B.P., Public way, from Shawmut Avenue to approximately 398 northwest of 627 Columbus Avenue at M.B.T.A. Railroad. 1 - 239, 2 - 138	feet			6 1 1 02114	
1 - 239, 2 - 138	9 3 7 1			*Candor Place, W.R., Private wa Chestnut Avenue to northwesterly	
140 - 240	2118 9 4 7 1			19 6 6 2 02130	
0: *Camelia Road, H.P., Private way, from	2118			Canterbury Lane, W.R., Public Canterbury Street to Morton Street	e way, from
Birchcroft Road to Trelawney Street bety Blake Street and Laurel Avenue.				18 7 5	
18 6 5 8 02126				2 0213	
Camelot Court, Bri., Public way, from Gordon Street to 110 Warren Street.	n 79				
21 9 9 4 02135				Canterbury Street, W.R., Public opposite 500 Morton Street to 1 C opposite 363 Poplar Street. Franklin Park side only, fro Legion Highway to Morton	Grew Avenue m American
Cameron Street, Dor., Public way, from Hancock Street to approximately 165 southwest of Tovar Street.				300 - 478	7 2 02131 14
15 4 3 3 02125				301 - 625	8 4 2 02131 19 7
*Camp Road, W.R., Private way, from and opposite 221 Cottage Road to nea Spring Road at the rear and opposite Stimson Street.	r 25			570 - 924, 631 - 925	7 2 02131 18 7
20 15 6 6 02132				930 - 1004, 937 - 1001	5 2 02131 18 8 5
*Canaan Street, Dor., Private way, from Livermore Street to southeast of Savannah Street.				1008 - 1100	2 02131 18 9
18 21 5 7 02126				1011 - 1099	5 2 02131 18 10 5
Canal Street, B.P., Public way, from Causeway Street to New Chardon Street.	125				2 02131
3					

Street	WdPrec Dist PWD Zip	Street	Wd	Prec Dist PWD Zip
Capen Place, Dor., Public way, from 3 Street to approximately 18 southwesterly.	-		3 2 1 02116	
17 10 4 7 02124			Carlford Road, W.R., Public way, from Hyde Park Avenue to approximately 210 northwesterly at the M.B.T.A. Railroad.	
Capen Street, Dor., Public way, from 253 Norfolk Street to 12 Wilmington 1 - 121, 60 - 118			19 12 6 2 02130 Carlisle Street, Rox., Public way, from	a 504
2 - 50	02124 17 7 4 7		Warren Street to approximately 406 northeasterly. 12 6	
120 - 158, 123 - 157	02124 17 12 3 7		7 10 02121 Carlos Street, Dor., Public way, from Callender Street to opposite 146 Woo	
 Capital Street, W.R., from 488 Baker between 952 and 1100 Veterans of Wars Parkway. Public way, from 488 Baker S approximately 342 feet southwesterly * Private way, from the end of the put to between 952 and 1100 Veterans of the southwest of the south	Foreign treet to blic way		Avenue. 14 10 4 7 02124 Carlotta Street, Dor., Public way, from	355
Wars Parkway. 20 17 6 6 02132			Centre Street to approximately 221 southeasterly. 16 5 3 7 02122	Teet
Capstan Way, S.B., Private way, f Kennedy Avenue to South Jetty. Note; this way, is not for public use.	from Fid		Carlson Circle, W.R., Public way, opposite 174 Church Street to opposite Weld Street.	from 350
1 1 5 02210			20 19 6 6 02132	
Cardington Street, Rox., Public way Cobden Street to approximately northeasterly at Fenner Street.			Carlson Road, H.P., Public way, from Boston and Milton Boundary Lind approximately 75 feet southwesterly.	
11 3 7 3 02119			18 16 5 8	
Carleton Street, B.P., Private M Braddock Park to 34 Yarmouth Street Note; this street, is under the care, co custody of the M.B.T.A.			02136 Carmel Street, Rox., Public way, from ne. Delle Avenue to 1528 Tremont Street. 10	ar 73
4			2	

S	Street WdPree	e Dist PWD Zip	Street	Wd	Prec Dist PWD Zip
8 10 02120				*Carolina Place, W.R., Private way, from 111 Carolina Avenue to southeasterly.	
Carmela Lane, Do Bailey Street to 14 H	r., Public way, from 54 Burt Street.			11 9 6 2	
11 4 7				02130 *Carolina Square, W.R., Private way, from 7 Carolina Avenue to southeasterly.	
02124 Carmen Street, Do Norwell Street to 25	or., Public way, from 48 Vassar Street.			11 9	
14 2				6 2 02130	
4 3 02121				Carpenter Street, S.B., Public way, from 10 General William H. Devine Way to 15 Preble Street.	
Medford Street be and Polk Street to Monument Street an	Chsn., Private way, from etween Monument Street O O'Reilly Way between ad Polk Street. basses through a Housing			7 6 2 5 02127	
2 4 1				Carroll Street, W.R., Public way, from 293 Vermont Street to 886 Veterans of Foreign Wars Parkway.	1
1 02129				20 17	
Street between Me	Public way, from Allston Ivin Avenue and Summit nmonwealth Avenue.			6 6 02132	
21 10 9				Carrolton Road, W.R., Public way, from 30 Schiller Road to the Boston and Dedham Boundary Line.	
4 02146				20 15	
	, Public way, from 4959 to approximately 460 feet			6 6 02132	
20 10 6 6				Carruth Street, Dor., Public way, from 235 Ashmont Street to 410 Gallivan Boulevard. 1 - 41, 2 - 40	
	R., Public way, from Call reet and Williams Street to			43 - 81, 46 - 84 16	Ļ
62 South Street. 1 - 137	11 9 6			11 3 7 02124	
2 - 142	2 02130 19 6			Carson Street, Dor., Public way, from 44 Crescent Avenue to Sydney Street between Crescent Avenue and Moseley Street.	
	6 2 02130			13 7 3	

	Street	WdPrec	Dist PWD Zip	Street	Wd	Prec Dist PWD Zip
3 02125					10 3	
	Street, Chsn., Public way, from lge Street to opposite 40 R				3 02125	
Street.		onund			Cass Street, W.R., from 2205 Centre 92 Spring Street. Public way, from 2205 Centre Street	
2 7 1 1					Powell Street. *Private way, from opposite 20 Powe	
02129					to 92 Spring Street. 1 - 93	20
	Street, B.P., Public way, from n Street to approximately 100 y.					16 6 6
5 1					2 - 110, 95 - 111	02132 20 5
2 1 02116						6 6 02132
	Place, Chsn., Private way, fron reet to northeasterly and southeast				Cassnet Street, Dor., Public way, f Dickens Street to approximately 1 northerly.	
2 6 1 1					15 8 3	
02129					3 02122	
Hills Av	reet, W.R., Private way, from I renue to 16 Yale Terrace.	Forest			Castle Court, B.P., Public way, fro Berkeley Street between Shawmut and Tremont Street to Emerald Court.	om East Avenue
11 8 6 2					5 1	
02130					7 1	
	treet, Dor., Public way, from opp knoll Street to 1087 Morton Street				02118 *Castle Court, E.B., Private way, fr	om 166
17 14					Everett Street to southeasterly.	
3 7					1	
02126					1 9	
	ghway, W.R. see Monsignor William J. (Casey			02128 Castlegate Road, Dor., Public way, fi	rom 490
Caspar Addingt	Street, W.R., Public way, fro on Road to 790 Veterans of Fo				Blue Hill Avenue to opposite 190 No Street at 53 Washington Street.	
Wars Pa	rkway.				14 3	
20 17					4 3	
6 6					02121	
02132		17(Castle Rock Street, Dor., Public way, Caspian Way to 9 Grampian Way.	from 10
Savin H northeas	Way , Dor., Public way, from fill Avenue to approximately 56 st of 20 Rockmere Street at Savi	5 feet			13 10	
Park.					3 3	
13					02125	

Street WdPrec	Dist PWD Zip	Street	Wd	Prec Dist PWD Zip
Castleton Street, W.R., Public way, from 234 Jamaicaway to 351 South Huntington Avenue.			2 02131	
10			Caton Street, H.P., Public way Hollingsworth Street to 645 Rive	
9 6 2			18 5	
02130 Cataumet Street, W.R., from 215 Pond Street			5 8 02126	
at 5 Arborway to approximately 460 feet northeasterly.			Causeway Street, B.P., Public w Prince Street to 150 Stanifor	
Public way, from 215 Pond Street at 5 Arborway to approximately 270 feet northeasterly.			Lomasney Way. 1 - 141	3
*Private way, from the end of the public way to approximately 190 feet northeasterly.				6 1 1
19 2			2 - 250	02114 3 5
6 2				8 1
02130 Catawba Street, Rox., Public way, from			147 - 293	02114
Charlame Street to 10 Laurel Street.				4 1 1
5 7			294 - 298	02114 3 2
3 02119				1 1
*Catbird Court, W.R., Private way, from West Main Street to West Main Street.			Cawfield Street, Dor., Public	02114 way, from
14 9			opposite 10 Eastman Street to Elder Street.	opposite 23
4 7 00124			7 10	
02124 *Catenaccia Way, W.R., Private way, from			7 3 02125	
opposite and near 113 Morton Street to northwesterly.			Cazenove Street, B.P., Public w Chandler Street to approximate	
11 8			northwesterly at the M.B.T.A. Ra	
6 2 02130			5 1 2	
Cathedral Square, B.P., at the junction of			1 02116	
Union Park Street and Washington Street. 3/8 1/7			Cedar Avenue, Dor., Private wa Bowdoin Avenue at 303 Genew 120 Olney Street.	
2 1 02118			14 4	
Catherine Street, W.R., Public way, from 133 Bourne Street to opposite 70 Florian Street.			4 3 02124	
19 12 6			*Cedar Park, Rox., Private wa Cedar Street to 40 Highland Park Note; there is a branch to Cedar Cedar Park to northwesterly.	Street.

	Street	WdPrec	Dist PWD Zip	Street	Wd	Prec Dist PWD Zip
11 1 7					99 - 177, 104 - 178	11 1 7 10
/ 10 02119						02119
	Dor., Public way, from 6 69 Monadnock Street				*Cedarcrest Circle, W.R., Private v opposite 22 Cedarcrest R approximately 540 feet southwesterl	oad to
Odd		13 5 7			20 3	
_		3 02125			6 6 02132	
Even		15 1 7 3			*Cedarcrest Lane, W.R., Private v 41 Cedarcrest Road to West Bounda	
*Color Do	nd, W.R., Private way, fr	02125			20 3	
Chestnut Ro	ad to opposite 119 Dana Ro				6 6 02132	
20 15 6 6 02132					*Cedarcrest Road, W.R., Private w West Boundary Road to 82 Woodley	
Cedar Squa between and	tre, Rox., Private way, l opposite 7 and 21 Juniper 5 Thornton Street.				20 3 6 6 02132	
9 5 7 10 02119					*Cedarcrest Terrace, W.R., Priv from 70 Cedarcrest Road to appr 240 feet southwesterly.	
Bartlett Stree	t, Chsn., Public way, f et to 27 High Street.	rom 6			20 3 6 6	
2 3 1 1 02129					02132 Cedar Grove Street, Dor., Public wa Hill Top Street at Hallet-Davis Str Whitridge Street.	
Cedar Street	, Dor., Public way, from of ster Street to 101 River Str				16 12	
17 14 3					3 7 02124	
7 02126					Cedar Lane Way, B.P., Public way Chestnut Street to approximately northwest of 115 Pinckney Street.	
	t, Rox., Public way, fro et to 2665 Washington Stre 2 - 26				Note; from 115 Pinckney approximately 170 feet northwest public footway only.	
		7 10 02119			5 5 8	
28 - 102	2, 71 - 95	11 2 7			1 02108	
		10 02119				

Street	WdPrec	Dist PWD Zip	Street	Wd	Prec Dist PWD Zip
Cedarwood Road, W.R., Public way, from Hillcroft Road to 10 Moss Hill Road.	19			Cemetery Road, W.R., Public way, from opposite 297 Forest Hills Street to Mortor Street (southeast of the Forest Hills Rotary).	
19 2				11	
6				8	
2 02130				5 2	
02130				02130	
Cedric Street, Rox., Public way, fr opposite 63 Langdon Street to opposite Magazine Street.				Cenacle Road, Bri., Public way, from 185 Lake Street to 31 Willoughby Street.	
Odd	8			22	
	5 7			8 9	
	10			4	
Even 02	8			02135	
Lven	6			Centervale Park, Dor., Public way, from 31	
	7 10			Bourneside Street to between 5 and 13 Upland Avenue.	1
02				1 - 17 17	
Cedrus Avenue, W.R., Public way, from 1	74			3	
Walworth Street to approximately 628 f				7	7
southeast of Washington Street. 1 - 15, 2 - 20	20			2 - 18 02124	
,	9			2 - 18 10	
	5 6			3	
021				7 02124	
22 - 70, 25 - 67	18 10			Centola Street, Bri., Public way, from 60A	
	5			Leo M. Birmingham Parkway to	
02	6			approximately 150 feet easterly.	
021				22	
*Cefalo Road, W.R., Private way, from 16				5 9	
Centre Street to approximately 423 f northwesterly.	eet			4	
-				02135	
20 7				Central Avenue, Dor., Public way, from 70	
6				River Street to the Boston and Milton Boundary Line.	i.
6 02132				-	
Celia Road, W.R., Public way, from 2	200			17 14	
Bellevue Street to approximately 210 f				3	
northeasterly.				7 02126	
20				Central Avenue, H.P., Public way, from 655	1
14				Metropolitan Avenue, net., rubic way, non 055 Metropolitan Avenue and 71 Westminster	
6 6				Street to 1185 River Street. 1 - 17, 2 - 18 18	0
02132				1-17,2-18 16	
*Cemetery Lane, Dor., Private way, from 9	984			5	
Washington Street to the Dorchester So				8 02136	
Cemetery.				19 - 89, 20 - 90	3
17				13	
4 3				8	3
7				02136 94 - 150, 97 - 117 18	
02126				14	ł
				5	1
			I		

Street	WdPrec	Dist PWD Zip	Street	Wd	Prec Dist PWD Zip
121 - 149	8 136 18 15 5 8 136			*Centre Place, Dor., Private way Centre Street to northwesterly. 16 3 7	v, from 218
Central Square, E.B., at the junction Bennington Street, Border Street, Liver Street, Meridian Street, Porter Street Saratoga Street. Note; this square, is also called, Willian Kelly Square.	oool and			02122 *Centre Place, Rox., Private wa Centre Street to northwesterly. 11 1	y, from 61
1 4/6 1 9				7 10 02119 Centre Street, Dor., Public way	. from 411
02128 Central Street, B.P., Public way, from Atla Avenue (the remaining portion of Atla Avenue, at it's original location, before it relocated, in "1971") between Milk Street State Street to 36 Broad Street.	ntic was			Adams Street to opposite 607 Street at Codman Square and to o Talbot Avenue at Codman Square. 1 - 91, 2 - 170	Washington
3 6 1 1 02109				107 - 249, 192 - 260	02124 16 3 7 02124
Central Wharf , B.P., Private way, from Atlantic Avenue to Boston Harbor.	248			265 - 321, 272 - 356	02124 16 4 3 7
1 1 02110	107			339 - 399, 364 - 404	02122 16 5 3 7
Centre Avenue, Dor., Public way, from Centre Street to 1683 Dorchester Avenue.	19/			Centre Street, Rox., W.R., Public	02122 way, from
16 3 3 7 02124				50 John Eliot Square opposite 20 Street to Columbus Avenue at H and after an interval, from 1542 Avenue to the Boston and Dedhar Line.	05 Roxbury Ieath Street 2 Columbus
Centre Court, Dor., Public way, from Centre Street to approximately 220 northerly.				Note; the portion of Centre Stree Arborway to the Veterans of Fo Parkway, is under the care, c custody of the D.C.R. 1 - 45, 2 - 68	reign Wars
16 5 3 7 02122				47 - 249, 80 - 250	5 7 10 02119 11
*Centre Lane, W.R., Private way, from 2 Centre Street to approximately 379 southeasterly.					1 7 10 02119
20 5 6 6				251 - 309, 252 - 316	10 7 6 10 02130
02132					

Street	WdPrec Dist PWD Zip	Street	Wd	Prec Dist PWD Zip
315 - 339	10			6
	6 6		1886 - 1954, 1891 - 1965	02132 20
	2 02130			12 6
324 - 360, 341 - 399	10 9			6 02132
	6 2		1964 - 2084	20 14
364 - 456	02130 19			6 6
	1 6		1977 - 2257, 2088 - 2384	02132 20
	2		1977 - 2257, 2000 - 2504	5
401 - 515, 462 - 502	02130 19			6 6
	3 6		2261 - 2423	02132 20
	2 02130			16 6
512 - 534	19 4			6 02132
	6 2		2388 - 2680, 2425 - 2679	20 5
535 - 697, 542 - 620	02130 19			6 6
000 00,012 020	5 6			02132
	2		*Centre Street Terrace, Rox., Pri	
622 - 670, 674 - 754	02130 19		from opposite 137 Centre Stree Marcella Street.	et to 14/
	6 6		11	
	2 02130		1 7	
701 - 881	19 8		10 02119	
	6 2		Centre Terrace, W.R., Public way,	
762 - 880, 887 - 895	02130 19		Centre Street to approximately southeasterly.	604 feet
	9 6		20	
	2 02130		5 6	
902 - 1198, 911 - 1161	19 2		6 02132	
	6 2		Cerdan Avenue, W.R., Public way,	
1171 1440 1500 1622	02130		Weld Street to approximately southwest of 2 Peak Hill Road.	170 feet
1171 - 1449, 1509 - 1633	20 6		20	
	6 6		6 6	
1200 - 1518, 1453 - 1507	02131 20		6 02131	
	1 5		Cerina Road, W.R., Public way,	
	6 02131		Lamartine Street to between 9 Oakdale Street.	and 13
1520 - 1736, 1651 - 1735	20 7		19	
	6 6		6 6	
1741 - 1889, 1744 - 1884	02132 20		2 02130	
1/41 - 1007, 1/44 - 1004	18			
	6			

Cybin Street, Dor, Public way, from near 12B Bird Street, 53 (D Columbia Road 1 1 0216 12 Bird Street, 53 (D Columbia Road 1 0 0 33 - 105, 34 - 106 1 0 12 January 1 0 0 33 - 105, 34 - 106 1 0 14 6 1 1 0 0 25 Algonquin Street, Dor, Public way, from 25 Algonquin Street in 30 Harvard Street. P Channel Center Street, S.B., Private way, from 30 Harvard Street. 17 1 6 1 13 0 0 0 02124 2 0 0 17 1 6 1 14 6 1 0 02124 2 0 0 13 0 0 0 0 14 0 0 0 0 0 13 0 0 0 0 0 0 14 0 0 0 0 0 0 0 14 0 0 0 0 0 0
4 3 33-105,34-1064 3 3 02256 1 2 3 02256
7 *Channel Street 10 approximately 247 feet 02125 northwesterly. 33 - 105, 34 - 106 1 4 6 32 2 02125 5 02125 5 02125 5 02125 5 02125 5 02126 5 02127 5 0210 6 1 2 17 6 13 6 14 6 15 1 16 1 17 6 18 6 19 1 10 1 11 1 12 1 13 0210 Chamblet Street, Dor, Public way, from 38 02210 Rubret Street 10 approximately 165 7 1 14 1 15 1 16 1 17 1 18 5 19
3 Harbor Street to approximately 247 feet 33-105, 34-106 14 4 6 3 02125 Chamberlain Street, Dor, Public way, from 02210 *Chamberlain Street, Dor, Public way, from 02210 *Chamberlain Street, Dor, Public way, from 6 17 6 13 6 14 6 150 6 17 6 18 6 19 10 10 12 11 1 12 2 13 7 14 0 150 6 125 10 14 10 150 6 16 1 17 14 18 8 19 12 10 125 11 18 12 13 13 13 14 13 150 12 161 12 17 18 18 8 19 14 10 126 114 13 125 126 </td
02125 northwesterly. 33 - 105, 34 - 106 1 4 6 3 2 02125 02210 Chamberlain Street, Dor, Public way, from 25 Algonquin Street to 30 Harvard Street. *Chambel Center Street, S.B., Private way, from Binford Street to Iron Street. 17 1 1 6 2 2 02124 6 1 2 2 2 02124 6 1 2 1 6 2 2 02124 5 Chamblet Street, Dor, Public way, from 38 6 13 6 1 3 6 1 13 6 1 1 2125 02114 Chample Road, H.P., Public way, from 64 Farmar Avenue to opposite 125 Safford Street. Street southeasterly. 13 8 3 9 02124 Chample Street to approximately 150 feet southeasterly. 18 17 18 18 8 20 02136 Chample Street, BP, Private way, from 43
33 - 105, 34 - 106 14 4 1 3 02125 5 02210 *Chamberlain Street, Dor, Public way, from 25 Algonguin Street to 30 Harvard Street. *Channel Center Street, S.B., Private way, from 50 Harvard Street. 17 6 4 3 02124 6 Chambert Street, Dor, Public way, from 38 02210 Bartford Street to opposite 90 Magnolia 02210 Champlet Street, Dor, Public way, from 38 02210 Hartford Street to opposite 90 Magnolia 02210 Champlet Gree, Dor, Public way, from 38 02210 13 7 1 4 3 02114 Champlet Gree, Dor, Public way, from 43 3 7 1214 Chapel Read, H.P., Public way, from 64 Farmar Avenue to opposite 125 Safford Street. 17 18 8 3 5 8 02124 02136 Chapel Avenue, W.R., from opposite 458 La Grange Street to 20 Mt. Vernon Street. 17 18 8 8 3 10 12 20 1214 02136 Chapel Avenue, W.R., f
1 4 3 021256 1 3 02210Chamberlain Street, Dor., Public way, from 28 Algonquin Street to 30 Harvard Street.* Channel Center Street, S.B., Private way, from Binford Street to Iron Street.17 1 4 3 021246 1 2 3 02210Chamber Street, Dor., Public way, from 38 Hartford Street to opposite 90 Magnolia Street.6 1 2 3 6 1 3 6 1 1 3 6 1 1 1 4 3 02124Chamber Street, Dor., Public way, from 38 Hartford Street to opposite 90 Magnolia Street.Chapel Place, B.P., Private way, from 165 Friend Street to northeasterly.13 4 7 3 021253 6 1 1 1 4 3 0211418 8 8 8 0211417 14 4 3 0212418 8 8 8 0212418 19 19 19 19 19 19 19 19 19 10 10 10 10 10 10 10 10 10 10 10 10 10 10 10 10 10 10 10 11 11 11 12 13 14 13 14 13 14 13 14 13 14 13 14 13 110 11118 18 18 10 111 111 111 112 113 113 113 114 114 114 115 115 114 115 115 115 115 116 116 116 116 111 117 118 118 111 111 111 111 111 111 111 111 111 111 111 111 111 112 113 111 113 113 113 114111 114 114 115 115 115 115 111 115 111<
301232 50210Chamberlain Street, Dor, Public way, from 25 Algonquin Street to 30 Harvard Street.*Channel Center Street, S.B., Private way, from Binford Street to Iron Street.1761630021242Chamblet Street, Dor,, Public way, from 3802210Hartford Street to opposite 90 Magnolia02210Street.0212413343730212502114Champlain Circle, Dor, Public way, from 150 feet southeasterly.17118430212502114Champlain Circle, Dor, Public way, from 43Anderson Street to approximately 150 feet southeasterly.1718430212402136Champley Place, B.P., Private way, from 43 Anderson Street to westerly.1718430212402136Champley Street, Bri, Public way, from 43 Anderson Street to westerly.131314131561613171318131913191319131021413Champary Street to 23 Justin Road.1213136136136136136136136136 <td< td=""></td<>
021255 02210Chamberlain Street, Dor., Public way, from 25 Algonquin Street to 30 Harvard Street.6 1 2 2 3 1176 1 2 2 3 021246 1 2 2 5Chambet Street, Dor., Public way, from 38 Hartford Street to opposite 90 Magnolia Street.6 1 2 2 513 7 021253 6 1 1 0212413 7 021253 6 1 1 0212514 150 feet southeasterly.3 6 1 1 0211417 14 3 0212518 8 1 0211417 14 3 0212518 1 0211417 14 3 0212418 8 5 8 0213618 14 4 3 0212418 8 5 8 1 0213619 10 11418 8 5 8 0213610 114 114 4 3 0213620 116115 115 116 116 117 118 118 118 114 118 114 115 118 114 115 116 118 116 116 118 116 117 118 118 118 118 114 114 116 118 116 118 116 118 116 116 117 118 118 118 118 118 1116 118 118 1116
Chamberlain Street, Dor., Public way, from 25 Algonquin Street to 30 Harvard Street.0221017* * Channel Center Street, S.B., Private way, from Binford Street to Iron Street.17616312021242Chamblet Street, Dor., Public way, from 3802210Hartford Street to opposite 90 MagnoliaChapel Place, B.P., Private way, from 165Street.3133437110212502114Champlain Circle, Dor., Public way, from 130 feet southeasterly.171818532192126Chapper Place, B.P., Private way, from 4378354532126Chapper Place, B.P., Private way, from 43Anderson Street to approximately10212418Chapper Place, B.P., Private way, from 43Anderson Street to westerly.192011214Chapper Street, Bri., Public way, from 43112114Chapper Street, Bri., Public way, from 43121221321421421521621621742174217421742174217421752174217421742174217521742174 <tr< td=""></tr<>
Chamberian Street, Dor., Public way, from 25 Algonquin Street to 30 Harvard Street. 17 1 4 3 02124 Chamblet Street, Dor., Public way, from 38 Hartford Street to opposite 90 Magnolia Street. 13 4 7 302125 Champlain Circle, Dor., Public way, from 6 1 02124 Champlain Circle, Dor., Public way, from 0210 Champlain Circle, Dor., Public way, from 02114 Chample Road, H.P., Public way, from 64 Farrar 20124 Chample Road, H.P., Public way, from 64 Farrar 18 4 3 17 18 19 12 2124 Champler Nace, B.P., Private way, from 43 Anderson Street to westerly. 5 4 3 2124 Champler Place, B.P., Private way, from 43 Anderson Street to westerly.
17176132021242Chamblet Street, Dor., Public way, from 38Hatford Street to opposite 90 MagnoliaStreet.134713471347141516171819191011111213141515161718181919101011111213141515161718181910111112131415151617181819191010111112131415151617181919101011111213141515161718191910101011
17 6 3 02124 Chamblet Street, Dor, Public way, from 38 02210 Hartford Street to opposite 90 Magnolia 02210 Street. Chapel Place, B.P., Private way, from 165 13 1 4 1 02125 02114 Champlain Circle, Dor., Public way, from opposite 21 School Street to approximately 100 feet southeasterfy. 021214 Champlain Circle, Dor., Public way, from opposite 21 School Street to approximately 100 feet southeasterfy. 18 17 18 8 4 3 8 32 02126 02136 Chapel Read, H.P., Public way, from 64 Farrar Avenue to opposite 125 Safford Street. 18 17 18 8 4 8 8 32 02126 02136 Chapin Avenue, W.R., from opposite 458 La Grange Street to 20 ML Vernon Street to Preston Road. * Private way, from 20 ML Vernon Street to 21 Julie way, from 43 10 20 13 6 2114 20 13 6 2114 20 13 6 2114 20 13 6<
4 3 021242 2 3 5Chamblet Street, Dor., Public way, from 38 Hartford Street to opposite 90 Magnolia02210Chapel Place, B.P., Private way, from 165 Friend Street to northeasterly.3 6 1 1 02114Champlain Circle, Dor., Public way, from opposite 21 School Street to approximately 150 feet southeasterly.3 6 1 02114Champley Place, B.P., Private way, from 43 Anderson Street to westerly.18 8 5 8 1 02124Champney Place, B.P., Private way, from 43 Anderson Street to westerly.18 8 5 6 1 02136Champney Place, B.P., Private way, from 43 Anderson Street to westerly.Chapin Avenue, W.R., from opposite 458 La Grange Street to 20 Mt. Vernon Street to Preston Road.5 4 8 1 0211420 13 6 6 0136 1 1 2 1320 13 6 6 01327 14 1520 13 6 6 01327 15 1620 13 6 6 013216 16 17 18 18 1020 13 6 6 013217 19 11 11 11 12 13 1420 13 6 6 013218 10 11 12 13 1420 13 6 6 013219 13 1420 13 16 13 16 13 16 13 16 13 16 13 16 13 16 13 16 13 16 13 16 13 16 13 16 13 16 13 16 13 16 13 16 13 16 1410 1420 13 16 16 13 16 13 16 13 16 13 16 13 16 14110 121420 13
3 021241 2 5Chamblet Street, Dor., Public way, from 38 Hartford Street0221013 4 7 3 021253 6 1 1 02114Champlain Circle, Dor., Public way, from opposite 21 School Street to approximately 150 feet southeasterly.3 6 1 0211417 1 4 3 0212418 8 5 8 0212417 1 4 3 0212418 8 5 5 6 0213618 4 3 0212402136Champney Place, B.P., Private way, from 43 Anderson Street to westerly.18 8 5 5 6 021365 4 8 1 0211420 13 6 6 13 021346 5 4 8 1 0211420 13 6 6 6 021327 13 9 420 13 6 6 0213222 13 921 2422 13 924
021242 5 02210Chamblet Street, Dor., Public way, from 38 Hartford Street to opposite 90 Magnolia02210 Chapel Place, B.P., Private way, from 165 Friend Street to northeasterly.13 4 7 3 021253 6 1 1 02114Champlain Circle, Dor., Public way, from opposite 21 School Street to approximately 150 feet southeasterly.3 6 1 1 0211417 1 4 3 0212418 8 5 8 02124Champney Place, B.P., Private way, from 43 Anderson Street to westerly.18 8 5 8 021365 4 8 1 0211420 13 6 6 6 0213210 21 21 21 21 2122 22 1322 13 4 4 420 13 6 6 6 0213221 22 13 4 4 1420 13 6 6 6 0213222 13 4 4 4 4 4 420 13 6 <br< td=""></br<>
Chamblet Street, Dor., Public way, from 38 Hartford Street to opposite 90 Magnolia0221013 4 7 3 021253 6 1 1 021143 6 1 1 02114Champlain Circle, Dor., Public way, from opposite 21 School Street to approximately 150 feet southeasterly.3 6 1 1 0211417 1 4 3 0212418 8 8 3 0212418 8 8 8 1 0213617 1 1 4 3 0212418 8 8 8 1 02136Chapel Road, H.P., Public way, from 64 Farrar Avenue to opposite 125 Safford Street.17 1 4 4 3 0212418 8 8 8 1 021368 8 8 8 1 0213617 1 5 4 4 0211418 8 8 8 1 021368 8 8 1 0213618 6 6 1 0211413 6 6 6 02132210 211420 13 6 6 13 0213222 13 420 13 6 6 14 13 6 6 13 13 1422 13 4 420 13 6 6 13 13 142114 14 15 16 17 17 17 18 18 19
Hartford Street to opposite 90 Magnolia Street.Chapel Place, B.P., Private way, from 165 Friend Street to northeasterly.13 4
Street.Charlen Take, D.J., Hivde Way, Holl Hold13343710212502114Champlain Circle, Dor., Public way, from opposite 21 School Street to approximately 150 feet southeasterly.021141718145302124Champney Place, B.P., Private way, from 43 Anderson Street to westerly.18581002114Champney Street, Bri., Public way, from 431 Faneuli Street to 28 Justin Road.202213211321420413667136671366713861413151316131713181319131013111312131313141315131613171318131913113131141311513116131161311713118131191312913130141415151516151716171718<
43021251Champlain Circle, Dor., Public way, from opposite 21 School Street to approximately 150 feet southeasterly.Chapel Road, H.P., Public way, from 64 Farrar Avenue to opposite 125 Safford Street.1718145302124Champney Place, B.P., Private way, from 43 Anderson Street to westerly.Chapin Avenue, W.R., from opposite 458 La Grange Street to 20 Mt. Vernon Street.544205810211420Champney Street, Bri., Public way, from 431 Faneuil Street to 28 Justin Road.202132013204136671394
4 7 3 021256 1 1 02114Champlain Circle, Dor., Public way, from opposite 21 School Street to approximately 150 feet southeasterly.Chapel Road, H.P., Public way, from 64 Farrar Avenue to opposite 125 Safford Street.17 1 4 3 0212418 8 5 8 02136Champney Place, B.P., Private way, from 43 Anderson Street to westerly.6 1 1 8 8 02136Champney Place, B.P., Private way, from 43 Anderson Street to westerly.Chapin Avenue, W.R., from opposite 458 La Grange Street to 20 Mt. Vernon Street. Public way, from 20 Mt. Vernon Street to Preston Road.5 4 8 1 0211420 13 6 6 6 02132Champney Street, Bri., Public way, from 431 Faneuil Street to 28 Justin Road.20 13 6 6 13 6 6 13 6 6 13 6 6 13 6 6 13 1422 13 921 4Chapman Place, B.P., Public way, from Bosworth Street to 52 School Street.
3 021251 1 02114Champlain Circle, Dor, Public way, from opposite 21 School Street to approximately 150 feet southeasterly.Chapel Road, H.P., Public way, from 64 Farrar Avenue to opposite 125 Safford Street.17 1 4 3 0212418 8 5 8 02136Champney Place, B.P, Private way, from 43 Anderson Street to westerly.Chapin Avenue, W.R., from opposite 458 La Grange Street to 20 Mt. Vernon Street to Preston Road.5 4 8 0211420 136 6 6 136 6 6 6 02113211 0211420 13 0212412 13 9 420 1322 13 421 1422 13 413 1422 131423 414241425 1414 13 1426 13 1414 13 1427 1414 14 14 14 1528 1414 1429 141420 1421 15 1521 151422 13 151421 1522 131421 1421 1522 131421 1421 1522 1321 2222 1321 2222 1321 2222 1423 242425 2426 2427 2428 2429 2420 24
021251 02114Champlain Circle, Dor., Public way, from opposite 21 School Street to approximately 150 feet southeasterly.Chapel Road, H.P., Public way, from 64 Farrar Avenue to opposite 125 Safford Street.17 1 4 3 0212418 8 02136Champney Place, B.P., Private way, from 43 Anderson Street to westerly.02136Champney Place, B.P., Private way, from 43 Anderson Street to westerly.Chapin Avenue, W.R., from opposite 458 La Grange Street to 20 Mt. Vernon Street. Public way, from 20 Mt. Vernon Street to Preston Road.5 4 8 0211420 13 6 6 6 0213217 19 13 9 413 6 6 Chapman Place, B.P., Public way, from 431 Faneuil Street to 28 Justin Road.
Champlain Circle, Dor., Public way, from opposite 21 School Street to approximately 150 feet southeasterly.Chapel Road, H.P., Public way, from 64 Farrar Avenue to opposite 125 Safford Street.17 1 4 3 0212418 8 5 8 02136Champney Place, B.P., Private way, from 43 Anderson Street to westerly.18 8 5 8 021365 4 8 1 0211420 13 6 6 6 02132Champney Street, Bri., Public way, from 431 Fancuil Street to 28 Justin Road.20 13 6 6 6 0213222 13 9 421 14
opposite 21 School Street to approximately 150 feet southeasterly.Iter Fublic Way, from 64 and Avenue to opposite 125 Safford Street.17114302124Champney Place, B.P., Private way, from 43 Anderson Street to westerly.18586Chapin Avenue, W.R., from opposite 458 La Grange Street to 20 Mt. Vernon Street. Public way, from 20 Mt. Vernon Street. Public way, from 20 Mt. Vernon Street to Preston Road.54102011420125313666136221394
178430212402136Champney Place, B.P., Private way, from 43 Anderson Street to westerly.Chapin Avenue, W.R., from opposite 458 La Grange Street to 20 Mt. Vernon Street.5448102114Champney Street, Bri., Public way, from 431 Faneuil Street to 28 Justin Road.20 13 6 6 02132221394
13302124Champney Place, B.P., Private way, from 43 Anderson Street to westerly.021365Grange Street to 20 Mt. Vernon Street. Public way, from 20 Mt. Vernon Street to Preston Road.5*42012010211420Champney Street, Bri., Public way, from 431 Faneuil Street to 28 Justin Road.1322613694
4302124Champney Place, B.P., Private way, from 43Anderson Street to westerly.Chapin Avenue, W.R., from opposite 458 La Grange Street to 20 Mt. Vernon Street.544Private way, from opposite 458 La Grange Street to Preston Road.1201021142013202213230213214202413256260213227133944
3 021248 02136Champney Place, B.P., Private way, from 43 Anderson Street to westerly.Chapin Avenue, W.R., from opposite 458 La Grange Street to 20 Mt. Vernon Street. Public way, from 20 Mt. Vernon Street to Preston Road.5 4 8 1 0211420 13 6 6 0213222 13 9 420 13 6 6 02132
02124Champney Place, B.P., Private way, from 43 Anderson Street to westerly.Chapin Avenue, W.R., from opposite 458 La Grange Street to 20 Mt. Vernon Street. Public way, from 20 Mt. Vernon Street to Preston Road.5 4 8 1 02114*Private way, from opposite 458 La Grange Street to Preston Road.1 0211420 13 6 6 0213222 13 9 4Chapman Place, B.P., Public way, from Bosworth Street to 52 School Street.
Champney Place, B.P., Private way, from 43Anderson Street to westerly.54548102114Champney Street, Bri., Public way, from 431Faneuil Street to 28 Justin Road.221394
Anderson Street to westerly.Of ange street to 20 ML. Vernon Street.5445481021142013221394
5Preston Road.4*Private way, from opposite 458 La Grange Street to Preston Road.120102011420136602132130213213Chapman Place, B.P., Public way, from Bosworth Street to 52 School Street.
 S 4 8 1 02114 Champney Street, Bri., Public way, from 431 Faneuil Street to 28 Justin Road. 22 13 9 4 * Private way, from opposite 458 La Grange Street to Preston Road. 20 13 6 6 02132 Chapman Place, B.P., Public way, from Bosworth Street to 52 School Street.
8Street to Preston Road.1200211420136226130213224Chapman Place, B.P., Public way, from Bosworth Street to 52 School Street.
1 0211420 13Champney Street, Bri., Public way, from 431 Faneuil Street to 28 Justin Road.20 13 6 6 0213222 13 9 4Chapman Place, B.P., Public way, from Bosworth Street to 52 School Street.
1313Champney Street, Bri., Public way, from 431Faneuil Street to 28 Justin Road.221394
Champney Street, Bri., Public way, from 431 6 Faneuil Street to 28 Justin Road. 6 22 02132 13 Chapman Place, B.P., Public way, from 9 Bosworth Street to 52 School Street. 4 4
Faneuil Street to 28 Justin Road. 6 22 02132 13 Chapman Place, B.P., Public way, from 9 Bosworth Street to 52 School Street.
22 13 9 4 02132 Chapman Place, B.P., Public way, from Bosworth Street to 52 School Street.
22139441394
9 Bosworth Street to 52 School Street.
4
02135 3
6
Chandler Street, B.P., Public way, from 3121Columbus Avenue to approximately 400 feet1
northeast of Berkeley Street. 02108
1 - 87, 2 - 98 5
1 Chappie Street, Chsn., Public way, from 385
2 Bunker Hill Street to 478 Medford Street.
$1 \\ 02116 $ 2
101 - 139, 100 - 152 4 7
1 1
1

Street	WdPrec	Dist PWD Zip	Street	Wd	Prec Dist PWD Zip
1 02129				3 - 29	5 3
Charbonnier Street, Chsn., Public way, 436 Main Street to 472 Main Street.	from				8 1 02114
2 7 1 1				2 - 176, 31 - 175	5 5 8 1 02114
02129 Charlame Place, Rox., Public way, sopposite 140 Charlame Street approximately 172 feet southwesterly.	from to			183 - 401	3 5 8 1
12 5 7 10				From Beacon Street to Boylsto	3 8 1
02119 Charlame Street, Rox., Public way, from				Charles Street, Chsn., Public w	
Catawba Street to opposite 27 Laurel Stre	et.			opposite 411 Bunker Hill Street to and opposite 472 and 504 Main Stree	
12 5 7 10 02119				2 7 1 1 02129	
Charlemont Street, Dor., Public way, near 51 Delmont Street to 113 Minot Stree				Charles Street, Dor., Public way, f Dorchester Avenue to 462 Geneva A	
16 9 3 7 02122				15 8 3 3	
Charles Circle, B.P., at the junction Cambridge Street, Charles St Embankment Road and the Longfe Bridge. Note; this circle, is under the care, co	reet, llow			02122 Charles Street, H.P., Public way, Roxana Street to Town Street. 18	from 18
and custody of the D.C.R.	ittoi			19 5 8	
5 8				02136 Charles Street Footway, Dor., Pu	iblic way
1 02114				from 23 Charles Street to 7 Toledo 7 Note; this footway, goes around t Cleveland School.	errace.
*Charles Road, Dor., Private way, from Norfolk Street to northwesterly.	183			15	
17 7 4				8 3 3	
7				02122	
02124 Charles Street, B.P., Public way, a opposite 200 Boylston Street to Lev Circle.	erett			*Charles Street Place, Chsn., Pri from 461 Main Street to approxim feet northeasterly.	
Note ; from a point approximately 30 south of the southerly line of Silver Plac Leverett Circle, is under the care, control custody of the D.C.R.	e to			2 7 1 1 02129	

Street	WdPrec	Dist PWD Zip	Street	Wd	Prec Dist PWD Zip
Charles Street South, B.P., Public way, f 200 Boylston Street to 333 Tremont Street				8 10 02215	
5 1 2 1 02116				Charles Park Road, W.R., Public way, 99 Rivermoor Street at Gardner Street to Veterans of Foreign Wars Parkway.	
 Charlesbank Road, B.P., from 170 Charlesbank Road, B.P., from 170 Charlestreet to David G. Mugar Way. Note; this is a park road, is under the control and custody of the D.C.R. From Charles Street to the Longfel Bridge. 	are,			20 5 5 6 02132 Charles River Avenue, Chsn., Public from near 75 Constitution Road approximately 375 feet southeasterly. 2 1 1 1	
02 Charles Ernest Andrews Footbridge, E Public way, from 158 Wordsworth Street 175 Wordsworth Street.	8 1 2114 2.B.,			02129 Charles River Dam, B.P., Cambridge, Charles Street at Leverett Circle (in the of Boaton) to Land Boulevard (in the Ci Cambridge). Note; this dam, is under the care, contro custody of the D.C.R.	City ty of
1 11/12 1 9 02128 Charlesgate , B.P., Rox., the portion of Parkway, southwest of Massachus Avenue, from the Charles River to the E	setts			3 5 8 1 02114 *Charles River Square, B.P., Private from Embankment Road between	
Bay Fens. Note; this is a park road, is under the c control and custody of the D.C.R. 5 2/9/10 8	are,			Embankment Road and 141 Revere Stre approximately 200 feet easterly. Note; there is a branch to Charles F Square, from 16 Charles River Squar between 117 and 141 Revere Street.	River
10 02215 Charlesgate East, B.P., Rox., from 1	111			5 8 1	
Boylston Street to near 30 Ipswich Street after an interval, from near 425 Newl Street to Charlesgate. Note; this is a park road, is under the c control and custody of the D.C.R.	and oury			02114 Charlesview Street, Bri., Public way, 110 Bigelow Street to between 54 and Newton Street. Odd	120 22 11
5 9 8 10 02215				0 Even	9 4 2135 22 13 9
Charlesgate West, B.P., Rox., from Jame Storrow Memorial Drive at Charlesgate near 523 Newbury Street.	e to			0	4 2135
Note; this is a park road, is under the c control and custody of the D.C.R.	are,			Charlotte Street, Dor., Public way, from Blue Hill Avenue to opposite 50 Brads Street.	
5 10				14	
			87		

Street	WdPrec	Dist PWD Zip	Street	Wd	Prec Dist PWD Zip
7 4 3 02121				Chauncy Street, B.P., Public way, from 50 Essex Street to 55 Summer Street.)
Charme Avenue, W.R., Public way, from Neponset Avenue to opposite 60 Starb Avenue.	61 ird			8 2 1 02111	
18 7 5 6 02131				*Cheever Court, E.B., Private way, from 357 Sumner Street to southwesterly.	,
Charter Street, B.P., Public way, from 5 Commercial Street to 392 Hanover Street. 1 - 23, 2 - 24	56 3			1 1 9 02128	
021	1 1 1 13			Chellman Street, W.R., Public way, from 50 Addington Road to 760 Veterans of Foreign Wars Parkway.	
23 - 115, 26 - 114 021	3 2 1 1 13			20 17 6 6 02132	
Chase Street, Dor., Public way, from oppos 226 East Cottage Street to 17 Willis Street. Odd	ite 13 6			Chelmsford Street, Dor., Public way, from 722 Adams Street to opposite 19 Charlemon Street.	
021 Even	3 3 25 7 9 2			16 9 3 7 02122	
021	3			Chelsea Court, E.B., Private way, from 154 Chelsea Street to northwesterly.	ŀ
Chatham Row, B.P., Public way, fro between 55 and 61 Chatham Street to 1 State Street.	om 48			1 5 1 9	
6 1 1 02109				02128 Chelsea Street, Chsn., Public way, from New Rutherford Avenue at City Square to Termina Street.	
Chatham Street, B.P., Public way, from Commercial Street to 21 Merchants Row.	8				
3 6 1 1 02109				0212	2 2 3
Chaucer Street, E.B., Public way, from Moore Street to William F. McClell Highway.				02129 109 - 193, 112 - 192) 2 2
1 11 1 9 02128				02129 Chelsea Street, E.B., Public way, from 50 Maverick Square to the Chelsea Stree Bridge.)

Street	WdPrec	Dist PWD Zip	Street	Wd	Prec Dist PWD Zip
1 - 53	1 3			10 02120	
	1 9 02128			*Cherry Road, W.R., Private way, from and opposite 3 Cedar Road to Cottage Roa	near ud.
2 - 118, 55 - 119	1 4 1 9			20 15	
120 - 316, 121 - 291	9)2128 1 5			6 6 02132	
	1 9)2128			Cheryl Lane, H.P., Public way, from Stonehill Road to approximately 375 westerly and northerly.	
297 - 547, 318 - 464	1 10 1			18 19	
466 - 630	9 02128 1			5 8 02136	
	9 1 9			Chesbrough Road, W.R., Public way, 1 409 Baker Street to Tarleton Road. 1 - 29, 2 - 90	rom 20
549 - 597	02128 1 11				5 6 6
	1 9 02128			33 - 123	1132 20 13
*Chelsea Terrace, E.B., Private way, 138 Chelsea Street to northwesterly.	from				6 6 1132
1 5				94 - 116	20 17 6
1 9 02128				02 Cheshire Street, W.R., Public way, from	6 1132 0.74
Cheney Street, Rox., Public way, from Blue Hill Avenue to 74 Elm Hill Avenue 1 - 55, 2 - 98	12			Green Street to approximately 461 northeasterly.	
	7 7 10			19 6 6	
57 - 97)2121 12 2			6 02130	
	7 10 02121			*Chester Park, Dor., Private way, from Blue Hill Avenue to 76 Regis Road.	519
*Cheriton Road, W.R., Private way, fr Edgemere Road to 258 Grove Street.	om 5			18 21 5 7	
20 3 6				02126 *Chester Place, W.R., Private way, from	56
6 02132				Maple Street to southwesterly.	
Cherokee Street, Rox., Public way, fro Hillside Street to 44 Pontiac Street.	m 35			18 6 6	
10 5 8				02132	

Street	WdPrec Dist PWD Zip	Street	Wd	Prec Dist PWD Zip
Chester Street, Bri., Public way, Ashford Street to 1177 Commo Avenue.			Chestnut Place, Bri., Private way, from Winship Street to southeasterly.	n 48
1 - 83, 2 - 50	21		22	
,	3		3	
	9		9	
	4		2	
	02134		02135	
62 - 110, 89 - 103	21		*~~ ~~ ~~ ~	
	4		*Chestnut Place, W.R., Private way, from	n 221
	9		Chestnut Avenue to westerly.	
	4		10	
	02134		19	
Chesterfield Street, H.P., Public w	ay, from		4	
	between		6	
Buckingham Street and Milton Street			2 02130	
Vallaro Road.			02130	
1 - 61, 2 - 114	18		*Chestnut Road, W.R., Private way, fro	m 48
	20		Linden Road to Oak Road between Co	
	5		Road and Pond Road.	uuge
	8		ivoau anu i onu ivoau.	
	02136		20	
65 - 111	18		15	
	19		6	
	5		6	
	8		02132	
	02136			
Chesterton Street, Rox., Public wa	av from		Chestnut Square, W.R., from 202 Che	stnut
Allerton Street between Gerard St			Avenue to 226 Chestnut Avenue.	
Pompeii Street to 911 Massachusetts			Public way, from 202 Chestnut Avenu	
1			approximately 283 feet southwest Glenvale Terrace.	51 3
8				
6			*Private way, from the end of the public	way
7			to 226 Chestnut Avenue.	
10			10	
02119			19	
Chestnut Avenue, Rox., W.R., Pub	blic way		4	
from 278 Centre Street at Wyman Pl			6 2	
Green Street.			02130	
1 - 77, 2 - 74	10		02150	
,	7		Chestnut Street, B.P., Public way, from I	David
	6		G. Mugar Way to 21 Walnut Street.	
	2		1 - 57, 2 - 78	5
	02130			3
80 - 260, 165 - 269	19			8
	4			1
	6			2108
	2		57A - 115, 80 - 144	5 5
01 107	02130			8
81 - 107	10 9			8 1
			0	2108
	6 2			2100
	02130		Chestnut Street, Chsn., Public way,	
111 - 161	19		Lowney Way at 28 Adams Street	to 7
111 - 101	1		Monument Square.	
	6		1 - 21, 2 - 20	2
	2			1
	02130			1
268 - 312, 271 - 311	19			1
	6			2129
	6		22 - 72, 25 - 73	2 3
	2			1
	02130			1
			n n	2129

Street	WdPrec	Dist PWD Zip	Street	Wd	Prec Dist PWD Zip
Chestnut Street , H.P., Public way, fro Austin Street to 62 Braeburn Road.	om 40			230 - 340	21 16
Hustin Street to 02 Diacouri Roud.					9
18 12					4
3				350 - 374	02135 21
8					15
02136					9
Chestnut Street, W.R., from 203 P					4 02146
Street to the Boston and Brookline Bou	indary			351 - 381	21
Line. Note; this is a park road, under the	care				16
control and custody of the D.C.R.	eure,				9 4
Odd	19				02146
	3 6			392 - 402	21
	2				14 9
	02130				4
Even	10 9				02146
	6			Chestnut Hill Driveway, Bri., fror	n Beacon
	2			Street, going around the Chest	nut Hill
	02130			Reservoir to 1950 Commonwealth A	
*Chestnut Terrace, W.R., Private way 235 Lamartine Street to northwesterly.	, from			Note; this is a park road, under control and custody of the D.C.R.	the care,
255 Euniarine Suber to horarwesterry.				21	
19				16	
4 6				9 4	
2				02135	
02130				Cheverus Road, Dor., Public way,	from near
Chestnut Hill Avenue, Bri., Public way 360 Washington Street to the Bosto				1709 Dorchester Avenue to appro 378 feet southwesterly.	
Brookline Boundary Line. 1 - 31, 2 - 56	22			6	
1 51,2 50	3			3	
	9			3	
	4 02135			7 02124	
35	22				
	9			*Chickamauga Park, Rox., Private	
	9 4			153 Highland Street to approxim feet northwesterly.	ately 180
	02135			leet northwesterry.	
41 - 81, 66 - 184	21			11	
	13 9			2 7	
	4			10	
	02135			02119	
83 - 225	22 9			Chickatawbut Street, Dor., Public y	vay, from
	9			40 Glide Street to 361 Neponset Ave	nue.
	4			1 - 47, 2 - 30	16
	02135				10 3
190 - 210	21 15				7
	9				02122
	4			32 - 82 1/2, 49 - 81	16 9
229 - 348	02135 21				3
227 - 340	16				7
	9				02122
	4 02135			Chilcott Place, W.R., Public way, f Washington Street to approximately southeasterly.	

Street	WdPrec	Dist PWD Zip	Street	Wd	
11 5 7 2				18 10 5 6 02131	
02130 Child Street, H.P., Public way, from Chestnut Street to 215 Reservation Road.	12			Chisholm Terrace, W.R., Public way, from Chisholm Road to approximately 143 northwesterly.	
18 12 5 8 02136				18 10 5 6 02131	
Child Street, W.R., Public way, from 89 C Street to 90 South Street.	Call			Chiswick Road, Bri., Public way, fr opposite 122 Englewood Avenue approximately 94 feet northwest of Chisw Terrace. 1 - 61, 20 - 98	to
6 2 02130					15 9 4
*Children's Way, Rox., Private way, from Binney Street to Shattuck Street.	n 43			2 - 14	146 21 16 9 4
10 8 10 02115				63 - 153 02	146 21 13 9
Chilton Road, W.R., from 678 Veterans Foreign Wars Parkway to 625 Weld Street. Public way, from Maple Street between Ava Road and Corey Street to 625 Weld Street.	llon			02 100 - 150	4 146 21 15 9
*Private way, from Maple Street betw Avalon Road and Corey Street to o Veterans of Foreign Wars Parkway.				02 157 - 205, 158 - 204	4 135 22 9 9
20 20 6 6					4 135
02132 Chipman Street, Dor., Public way, from	68			Chiswick Terrace, Bri., Public way, from Chiswick Road to 45 Portina Road.	197
Norfolk Street to opposite 62 Torrey Street				22 9 9	
17 8 4				4 02135	
7 02124				Chittick Road, H.P., Public way, from Truman Parkway to approximately 435	
*Chisholm Lane, W.R., Private way, from Chisholm Road to 30 Highfield Road.	35			southeast of 96 Washington Street. 6 - 40, 15 - 49	18 18 5
18 10 5				02	8 136
6 02131				68 - 138, 71 - 139	18 17 5
Chisholm Road, W.R., Public way, from Cornell Street to opposite 438 Poplar Stree				02	8 136

Chmielinski Square, S.B.

Prec Dist PWD Zip

Street WdPre	e Dist PWD Zip	Street	Wd	Prec Dist PWD Zip
Note; see Reverend John M. Chmielinski Square.			Church Green, B.P., at the junction of Bedford Street, Lincoln Street and Summe	
Choice Way, Rox., Public way, from Ruggles Street to Whittier Street.			Street.	
9 4			6 1 1	
7 10			02111	
02120 Chopin Plaza, Rox., Public way, at the junction of Huntington Avenue and			Church Street, B.P., Public way, from opposite 27 Columbus Avenue to 35 Tremont Street.	
Massachusetts Avenue. Note; in front of Symphony Hall.			5 1 2	
4 8			2 1 02116	
8 10 02115			Church Street, Dor., Public way, from Adam Street at 339 Bowdoin Street at Eaton Squar to 23 East Street.	
Christopher Street, Dor., from 1534 Dorchester Avenue to northeast of 12 Sturtevant Street.			15 4	
Public way, from 1534 Dorchester Avenue to approximately 286 feet northeasterly and after an interval, from opposite 309 Adams Street			3 3	
to 11 Sturtevant Street. Private way, from 12 Sturtevant Street to			02122 Church Street, H.P., from 1557 River Street 1	0
northeasterly. 1 - 21, 2 - 20 16 1			66 Sunnyside Street. Public way, from 1557 River Street to 48 Hill Road.	
3 7 02122			*Private way, from 63 Hillis Road to 6 Sunnyside Street.	6
70 - 84, 71 - 85 2 3			18 19	
7 02122			5 8 02136	
*Christy Lane, H.P., Private way, from 110 Turtle Pond Parkway northwesterly.			Church Street, W.R., Public way, from opposite 1646 Centre Street to the Boston and Development Line.	
18 19			Brookline Boundary Line. 1 - 61 2	20 6
5 8				6 6
02136 *Church Avenue, S.B., Private way, from 357			0213 2 - 50 2	2 20 7
West Broadway to southwesterly.				6
6 3			,	20
2 5 02127			1	9 6 6
*Church Court, Chsn., Private way, from 109			0213	
Warren Street to northeasterly. 2			Churchill Road, W.R., Public way, from 6 St. Theresa Avenue to approximately 444 fe northeasterly.	
3			20 14	
1 02129			6	

S	treet	WdPrec	Dist PWD Zip	Street	Wd	Prec Dist PWD Zip
6 02132					5 02127	
	Anthony Ciao Footway				*City View Road, Bri., Private way, from opposite 269 Summit Avenue to approximately 298 feet southwesterly.	
*Circuit Avenue, H Commonwealth Road	I.P., Private way, fro d to Ruskin Road.	om			21	
18 8 5 8					10 9 4 02146	
02136		2.4			Clancy Road, Dor., Public way, from 14 Pleasant Hill Avenue to 935 Washington	
Circuit Square, Rox Circuit Street to oppo	., Private way, from osite 47A Circuit Street				Street.	
12 1 7 3 02119					17 4 3 7 02124	
Circuit Street, Rox. Walnut Avenue to op Street.	, Public way, from posite 2591 Washingt				Clapp Street, Dor., Public way, from 22 Boston Street to 1200 Massachusetts Avenue. Odd	7
1 - 23, 45 - 103		12 1 7			0212:	2 3
	021				Even	
2 - 48, 25 - 41		12 3 7				2 3
50 - 100	021	3 19 9 5 7 3			Clare Avenue, H.P., W.R., Public way, from opposite 969 Canterbury Street at Navarro Street to opposite 21 Collins Street.	1
City Square, Chsn. Street, Harvard Str Rutherford Avenue a	eet, Main Street, No	ea			8 5 8 02131	
2 1 1					Claremont Park, B.P., Public way, from Claremont Street to 535 Columbus Avenue.	1
1 02129					4 7 1	
City Hall Avenue, Court Square (at the at Pie Alley) to 31 Sc	rear of 45 School Stre				02118 Claremont Street, B.P., Private way, from	
3 6 1					Private Alley No. 536 to 29 Wellington Street. Note; this street, is under the care, contro and custody of the M.B.TA	
02108					4 4	
*City Point Court, near 881 East First St		om			4 7 1 02118	
6 7 2					Clarence Street, Rox., Public way, from 436 Dudley Street to 113 George Street.	Ĵ
				94		

	Street	WdPrec	Dist PWD Zip	Street	Wd	Prec Dist PWD Zip
8 5 7 3					Clark Street, B.P., Public way, from near 3 Commercial Street to 391 Hanover Street.	300
02119					1	
178 Metropolitan	, W.R., Private way, fro Avenue to 77 Whitfo				1 1 02109	
Street. 18 9					Clarken Court, Chsn., Public way, from 31 Bunker Hill Street to approximately 155 t southwesterly.	
5 6					2 5	
	e, B.P., at the junction nd Columbus Avenue.	of			1 1 02129	
					Clarkson Street, Dor., Public way, from	80
4/5 1 2					Barry Street to opposite 27 Hendry Street. 1 - 21, 2 - 20	15 4
1 02116						3
	, B.P., Public way, fro	m			02	3 125
James J. Storrow	Memorial Drive to 5				25 - 85, 28 - 88	15
Tremont Street.	n of Clarendon Street, fro	m				3 3
180 Beacon Stre	eet to James J. Storre	ow				3
Memorial Drive, and custody of the	is under the care, cont $D C R$	rol			02 87 - 195, 90 - 116	125 15
1 - 79	D.C.K.	5			07 - 175, 70 - 110	2
		1				4 3
		2 1			02	3 125
2 - 80	021	16 4			Clarkwood Street, Dor., Public way, fr	
		1 2			1268 Blue Hill Avenue to 495 Norfolk Stre	et.
		1			14	
125 - 209, 13	021	.16 4			4	
125 - 209, 15	0 - 208	4			7	
		2			02126	
	021				Claron Street, W.R., Public way, from a Beech Street to opposite 32 Hautevale Street	
211 - 285		5 6			18	
		8			11	
	021	1			5	
212 - 280	021	5			6 02131	
		7 8			Claxton Street, W.R., Public way, fr	om
		1			Brookway Road between Aldwin Road a	
	021	16			Elven Road to 3936 Washington Street. Odd	19
	Dor., Public way, from t to approximately 1					11 5 2
						131
17 8					Even	19 7
4						6
7 02124						2
02127					02	131

Street	WdPrec	Dist PWD Zip	Street	Wd	Prec Dist PWD Zip
*Clay Street, H.P., Private way, from Harvard Avenue to 1188 Hyde Park Avenue					3 3 02122
18 13 5 8				41 - 89, 50 - 90	15 8 3 3
02136				91 - 131, 92 - 132	02122 16
Claybourne Street, Dor., Public way, from Bowdoin Street to Park Street betwee Greenbrier Street and Washington Street.	een				2 3 3
1 - 105, 34 - 60	17 1				02122
021	4 3 24			Clearwater Drive, Dor., Public wa opposite 77 Maryknoll Street to 1111 Street.	
2 - 22	15 5 4 3			17 14 3	
021				7 02126	<u>.</u>
021	4 3			Clearway Street, Rox., from Belvider to 200 Massachusetts Avenue. Public way, from 200 Massachusetts A Dalton Street.	
Claymont Terrace, Dor., Public way, fro 145 Neponset Avenue to 21 Queen Street.	om			*Private way, from Dalton Street to B Street.	elvidere
16 5 3 7 02122				4 6 8 10 02115	
Claymoss Road, Bri., Public way, from 16 Commonwealth Avenue to opposite Monastery Road.				Cleary Square, H.P., at the junction Park Avenue and River Street.	of Hyde
1 - 27	21			18	
	10 9			12/18 5	
	4			8	
2 - 86, 31 - 91	35 21			02136	
	11 9 4			*Cleaves Street, W.R., Private wa 2037 Columbus Avenue to 4 Schoo Place.	
021	35				
Clayton Place, Dor., Private way, from Clayton Street to southeasterly.				11 5 7	
1 - 3	15 6			10	
	3			02119	
021				Clematis Street, Dor., Public way, fr Centre Street to opposite 29 Whitten S	
2	15 8			16	
	3			4	
021	3 22			3 7 02122	
Clayton Street, Dor., Public way, from Greenwich Street to 51 Park Street.	67			Clement Avenue, W.R., from 152 Part to 641 West Roxbury Parkway.	
1 - 39, 2 - 48	15 6			Public way, from 152 Park Street Anawan Avenue.	t to 73

Street	WdPrec	Dist PWD Zip	Street	Wd	Prec Dist PWD Zip
*Private way, from 74 Anawan Avenu West Roxbury Parkway.	ie to 641			10 02119	
20 11 6				Clevemont Avenue, Bri., Public way, from 1 Everett Street to approximately 202 fea southeasterly.	
6 02132				22 2	
Clementine Park, Dor., Public way, fi 168 Centre Stree to opposite 3 Dayton				9 4 02134	
17 6 4				Cliffmont Street, W.R., from between 100 and 1022 Canterbury Street to 60 Gree Avenue.	W
7 02124	6 51			Public way, from between 1002 and 102 Canterbury Street to approximately 1,183 fee southwesterly,	
Clermont Street , Dor., Public way, Bailey Street to opposite 38 Fuller Str				*Private way, from the end of the public wa to 60 Grew Avenue.	у
17 11 4 7				18 9 5	
02124				8 02131	
Cleveland Circle, Bri., at the jun Beacon Street, Chestnut Hill Ave Sutherland Road.				Clifford Street, H.P., Public way, from 22 Neponset Valley Parkway to approximatel 250 feet southwest of 59 Millstone Road.	
21 16 9 4				18 20 5	
02146				8 02136	
*Cleveland Park, Rox., Private way Cleveland Street to southeasterly.	y, from 4			Clifford Street, Rox., Public way, from 16 Blue Hill Avenue to 300 Warren Street.	5
12 1 7				12 4	
10 02119				7 10 02119	
Cleveland Place, B.P., Public way, Margaret Street to 17 Snow Hill Street					
3 3				Clifton Street, Dor., Rox., Public way, from 5 Shirley Street to 71 Clifton Street a Batchelder Street and from a poin	at
1 1 02113				approximately 350 feet east and south of 7 Clifton Street at Batchelder Street to opposit	1 e
Cleveland Street, H.P., Public way, Brainard Street to 1385 River Street.	from 37			675 Dudley Street at the Uphams Corner M.B.T.A. Railroad Station. 1 - 15, 21 - 121, 38 - 100	er 8
18 12					5 7 3
5 8				0211	
o 02136					6
Cleveland Street, Rox., Public way, Moreland Street to 37 Winthrop Street					7 3 9
12 1 7				Cliftondale Street, W.R., Public way, from 3 Kittredge Street to 24 Rosecliff Street.	5

Street	WdPrec Dist PWD Zip	Street	Wd	Prec Dist PWD Zip
18 10 5 6 02131			Cocoanut Grove Lane, B.P., Private from opposite 18 Piedmont Street Shawmut Street.	
*Clinton Place, Chsn., Private way, 1 83 Cambridge Street to 40 Perkins St Note; vehicular access from 40 Perk	reet.		1 2 1 02116	
only. 2 7 1			Codman Park, Rox., Public way, from Brinton Street to approximately 61 southwest of 15 Townsend Street.	
1 02129			11 3 7	
Clinton Street, B.P., Public way, John F. Fitzgerald Expressway to op North Street.			10 02119	
Odd	3 6 1		Codman Square, Dor., at the junction Centre Street, Norfolk Street, Talbot Av and Washington Street.	
Even	$ \begin{array}{c} 1 \\ 02109 \\ 3 \\ 1 \\ 1 \\ 1 \end{array} $		17 5 4 7 02124	
Clipper Ship Lane, E.B., Public w Monsignor Albert A. Jacobbe 1 opposite 156 Sumner Street.			Codman Street, Dor., Public way, from Gallivan Boulevard to Nevada Street betw and opposite Driscoll Drive and Fer Avenue.	ween
1 3 1 9 02128			17 4 3 7 02124	
Clive Street, W.R., Public way, Boylston Street to opposite 69 Spr Avenue.			Codman Hill Avenue, Dor., Public way, opposite 165 Milton Avenue to Washington Street.	
19 4 6 2			17 4 3 7 02124	
02130 Clover Street, Dor., Public way, f Gallivan Boulevard to 24 Minot Stree			Coffey Street, Dor., Public way, from 2 Neponset Avenue to 14 Newhall Street.	83A
16 10 3 7 02122			16 10 3 7 02122	
Cobden Street, Rox., Public way, 1 Walnut Avenue to opposite 2989 Wa Street.			Cohasset Street, W.R., Public way, from Albano Street to 27 Corinth Street.	n 73
11 3 7 3			20 2 5 6 02131	
02119				

Street	WdPrec	Dist PWD Zip	Street	Wd	Prec Dist PWD Zip
Colberg Avenue, W.R., Public way, from Belgrade Avenue to between 684 and West Roxbury Parkway. 1 - 153, 84 - 158				18 20 5 8	
2 - 64	5 6 02131 20			02136 Colebrook Street, S.B., Public way, from 13 H Street to approximately 223 feet westerly.	
	2 5 6 02131			7 3 2 5	
Colbert Street, W.R., Public way, from Centre Street to 87 Guernsey Street.	n 1680			02127 Coleman Street, Dor., Public way, from 11	18
20 7 6				Hamilton Street to 12 Hendry Street. 1 - 19, 2 - 20	15 4 3
6 02132 Colborne Path, Bri., Public way, fro	om 68			0212	3
Colborne Road to 111 Nottinghill Road. 21					3 3 3
11 9 4 02135				0212 Coleridge Street, E.B., from 1 Short Street approximately 200 feet northeast of 15	to
Colborne Road, Bri., Public way, fro Blenford Road to 1677 Common Avenue.				Wordsworth Street. 1 - 139, 2 - 138	1 11 1
21 11 9				0212	1 12
4 02135 Colburn Street, Rox., Private way, fro	m 872			0212	1 9 28
Huntington Avenue to approximately 12 southeasterly and from 40 South Hunt Avenue to approximately 168	25 feet			Coleus Park, Dor., Public way, from opposi 119 Intervale Street to 99 Lawrence Avenue	
northeasterly. 10 8 8				14 1 4 3 02121	
10 02130	1450			Colgate Road, W.R., Public way, from 396 Washington Street to approximately 461 fe	
Colby Road, W.R., Public way, from Centre Street to 160 Weld Street. 1 - 21, 22 - 26	20 6			northwesterly at the M.B.T.A. Railroad.	
2 - 20	6 6 02131 20			5 2 02131	
	1 5 6 02131			Collins Street, H.P., Public way, from 8' Hyde Park Avenue to approximately 330 fe northeast of 115 Bradlee Street.	
Colchester Street, H.P., Public way, fro Neponset Valley Parkway to approxin 240 feet southwest of 67 Millstone Road	m 237 mately			18 8 5	

Street	WdPrec	Dist PWD Zip	Street	Wd	Prec Dist PWD Zip
8 02136				Columbia Road, Dor., S.B., Public way, from 612 Blue Hill Avenue to Marine Park a Farragut Road and William J. Day Boulevard	ıt
Colliston Road, Bri., Public way, fro Kilsyth Road to 27 Lanark Road.	m 78			Note; from Edward Everett Square (th junction of Boston Street, Columbia Road East Cottage Street and Massachusett	e I,
21 12 9				Avenue) to Old Colony Avenue, is under th care, control and custody of the MassDOT.	
4 02146					3 4
Colonel Michael J. McDonough Way, Private way, from General Lawrence J. I Way between Monsignor Dennis	Logan s F.			0212	
O'Callaghan Way and Old Colony Aven Old Colony Avenue between General W H. Devine Way and General Lawren Logan Way.	illiam				4 3
Note; this street, passes through a Ho Development.	ousing				4 4 4
7 7 2				0212 165 - 295, 166 - 310 1	4
5 02127					1 4 3
Colonial Avenue, Dor., Public way, from England Avenue between Mallard Av and Southern Avenue to 287 Talbot Aven	venue				5 1
17 5 4					
7 02124					5 7 3
				1	7 0 7
				0212	3 5 7 9
Colorado Street, Dor., from 654 Cun	mina				2 3 5
Highway to 90 Mattapan Street. Public way, from 90 Mattapan Street Monterey Avenue and after an interval,	to 55 from				7 8 2 3
88 Messinger Street to approximately feet southwesterly.*Private way, from 56 Monterey Aver				0212 809 - 875 1	5 3
near 83 Messinger Street and from a approximately 480 feet southwest of Messinger Street to 654 Cummins Highy	point of 88				7 3 3 5
1 - 157, 20 - 158	18 3 7			900 - 916	7 8 2
161 - 273, 162 - 274	7 02126 18 21			0212 928 - 1180, 939 - 1297	7
	21 5 7				7 2 5
(02126			0212	7

Street	WdPrec Dist PWD Zip	Street	Wd	Prec Dist PWD Zip
1188 - 1238	7 6 2 5		195 - 389	1 02116 4 2
02 1240 - 1326	127 7 4 2		280 - 380	2 1 02116 4
02 1299 - 1519, 1328 - 1478	5 127 7 3 2		399 - 475, 400 - 450	1 2 1 02116 4
02 1482 - 1518	5 127 7 2			3 2 1 02116
02 1522 - 1812, 1523 - 1849	7		474 - 560, 479 - 559	4 4 7 1
02 1824 - 1890, 1851 - 1889	1 2 5 127 6		561 - 575, 564 - 574	02118 9 2 7 1
	9 2 5 127		576 - 622, 577 - 629	02118 9 3 7
Columbia Square, Dor., at the junction Columbia Road, Dudley Street and Stough Street.			630 - 734, 631 - 731	10 02118 9 4
7/13 5/10 7 3 02125			733 - 841, 736 - 834	7 10 02118 9 4 7
Columbia Street, H.P., Private way, fr opposite 980 American Legion Highway 104 Navarre Street.			1167 - 1499, 1206 - 1430	10 02120 11 1
18 8 5 8 02136			1432 - 1500	7 10 02120 11 1 7
*Columbia Terrace, Dor., Private way, fr 2 Richfield Street and 315 Columbia Road southeasterly.			1501 - 1573, 1502 - 1572	10 02120 11 1
15 1 3 3 02125			1574 - 1850	7 10 02119 11 2 7
Columbus Avenue, B.P., Rox., Public w from near 20 Park Plaza at Park Square Melnea Cass Boulevard and after an inter- from Malcolm X Boulevard at Tremont Str to 377 Walnut Avenue. 1 - 187, 2 - 262	to val,		1575 - 1963, 1852 - 1948	$ \begin{array}{r} 7 \\ 10 \\ 02119 \\ 11 \\ 4 \\ 6 \\ 10 \end{array} $
1 - 107, 2 - 202	1 2			10 02119

Street	WdPrec	Dist PWD Zip	Street	Wd	Prec Dist PWD Zip
1952 - 2080, 1965 - 2079 021	11 5 7 10 19			598 - 610	1 02109 3 3
Columbus Square, B.P., at the junction Columbus Avenue and Warren Avenue.					1 02109
4 3 2 1 02118				Commercial Wharf East, B.P., Pr from 104 Atlantic Avenue to souther 3 1	
 Colwell Avenue, Bri., Public way, from Portina Road to approximately 300 f southeasterly. 22 9 9 4 02135 Comet Place, B.P., Public way, from 1 Northampton Street to opposite 537 Shawr 	37			1 02110 Commercial Wharf West, B.P., P. from 79 Atlantic Avenue to 145 C Street. 3 1 1 1 02110	
Avenue. 9 3 7 1 02118	iut			*Commodore Terrace, H.P., Pri from 20 Perkins Avenue to approxi feet southwesterly. 18 12	
Commercial Court, B.P., Private way, fr 488 Commercial Street to southwesterly.	om			5 8 02136	
3 2 1 1 02109				Commodore Winslow Square, Re junction of Dudley Street and Warr 9/12 1/5	
Commercial Street, B.P., Public way, fr near 164 Prince Street to Cross Street a after an interval, from Clinton Street to 1 State Street. Note; the portion of Commercial Street, fr Clinton Street to 160 State Street, is under care, control and custody of the B.P.D.A. 38 - 376, 49 - 371	nd 60 om the 3 1 1 1			1 10 02119 Common Street, Chsn., Public wa Adams Street to 37 Winthrop Street 2 1 1 1 1 02129	
021 377 - 601, 440 - 594 021	3 2 1 1				
384 - 420	3 2 1 1				
426 - 438	09 3 1 1				

1/4

		612 - 728, 671 - 1005	02159 21 2 8
		732 - 1054, Town of Brookline.	4 02215 21 2 8
		1007 - 1123	4 02215 21 3 9
Commonwealth Avenue, B.P. Public way, from between Arlington Street to the Bostor Boundary Line.	11 and 15 and Newton	1056 - 1122	4 02215 21 3 9
Note; the portion of Commonw from Charlesgate East to Charles under the care, control and cu D.C.R. Note; the bridge crossing over	esgate West, is ustody of the er the Muddy	1124 - 1222	4 02215 21 3
River, is under the care, contro of the MassDOT. Note; the portion of Commonw from Essex Street to approxim northwesterly, is under the care	vealth Avenue, ately 403 feet	1125 - 1197	9 4 02134 21 3
custody of the MassDOT. Note; the portion of Commonw from between 11 and 15 Arlin Kenmore Street, is part of, the Road System. 1 - 89, 2 - 90	gton Street to	1201 - 1269, 1226 - 1322	9 4 02215 21 5 9
91 - 193, 92 - 192	6 8 1 02116 5	1277 - 1400	4 02134 21 7 9
	7 8 1 02116	1330 - 1386	4 02134 21 8
194 - 280, 195 - 277	5 8 8 1 02116	1396 - 1400	9 4 02134 21 9
281 - 387, 282 - 366	5 9 8 1 02116	1401 - 1427	9 4 02134 21 7
370 - 390, 425 - 661	5 10 8 1/4 02215	1402 - 1504	9 4 02135 21 9
389 - 419	5 9 8 1 02115	1429 - 1597	9 4 02135 21 9
392 - 596	02113 5 10 8		9 9 4 02135

Street	WdPrec	Dist PWD Zip	Street	Wd	Prec Dist PWD Zip
1516 - 1576, 1607 - 1619	21 10			4 02146	
1578 - 1700	9 4 02135 21			Como Road, H.P., Public way, from 11 Avenue to 137 Readville Street.	Ernest
1378 - 1700	12 9 4			18 20 5	
1625 - 1725	02135 21 11			8 02136	c
	9 4 02135			*Concord Avenue, Chsn., Private wa Jefferson Avenue at the rear of 9 ' Street to southeast of 3 Lexington Street	Frenton
1706 - 1782, 1729 - 1799	21 13 9 4			2 4 1	
1784 - 1860, 1807 - 1857	02135 21 15			1 02129 Concerd Place D.B. Private www.	from A
1863 - 1965, 1866 - 2200	9 4 02135 21			Concord Place, B.P., Private way, Concord Square to 109 Worcester Stree Note; there is a branch to Concord Pla the rear of 4 Concord Square to Priva	et. ice, from ite Alley
1803 - 1905, 1800 - 2200	16 9 4			No. 517 (at the rear of 42 Concord Squ 7 02118	are). 4 4 1
1995 - 2025	02135 22 9 9			Concord Square, B.P., Public way, fro Columbus Avenue to 719 Tremont Stree	
2029 - 2299	4 02135 22 8			4 4 7 1 02118	
	9 4 02135			Concord Street, Chsn., Public way, fr Bunker Hill Street to 29 Monument Sq	
Commonwealth Court, Bri., Public 1488 Commonwealth Aver approximately 128 feet southeasterly	nue to			2 4 1	
21				1 02129	
9 4 02135				Condor Street, E.B., Public way, fro Border Street to near and opposite 3 Eagle Street at Lexington Square.	17 East
Commonwealth Road, H.P., Priv from near 980 American Legion H 121 Ruskin Road.				1 - 187, 2 - 172	1 8 1 9
18 8				174 - 334, 193 - 331	02128 1 9
5 8 02136					1 9 02128
Commonwealth Terrace, Bri., Pu from opposite 208 Allston Street Commonwealth Avenue.				Congress Street, B.P., S.B., Public wa 295 Northern Avenue to 50 Sudbury St Note; the portion of Congress Stree	reet. t, from
21 9 9				Boston Wharf Road to Northern Ave under the care, control and custody M.P.A.	of the
~				1	3 6

Street	WdPrec Dist PWD Zip	Street	Wd	Prec Dist PWD Zip
	1		10 7	
	02114		3	
2 - 95	3 6		02125 Conry Crescent, W.R., Public way, from 30	15
	1 1		Pond Street to 14 Rockwood Street.	5
113 - 258	02109 3		19	
	6 1		2 6	
	1 02110		2 02130	
263 - 303	3		Constance Road, W.R., from 107 Baker Stree	et
	1		to 124 Spring Street. Public way, from 107 Baker Street t	0
	02210		approximately 466 feet northeasterly. *Private way, from the end of the public wa	v
308 - 384, 313 - 389	6		to 124 Spring Street.	5
	2 5		20 16	
	02210		6	
Congreve Street, W.R., Public way, from Centre Street to 931 South Street.			6 02132	
Odd	20 1		Constitution Plaza, Chsn., at 75 Constitutio Road opposite Joiner Street.	n
	5 6		Note; this Plaza is under the care, control an	
Even	02131 20		custody of the Constitution Plaza Associate	es
	7 6		2	
	6 02131		1 1	
Coniston Road, W.R., Public way, fro			1 02129.	
Selwyn Street to 84 Walter Street.			Constitution Road, Chsn., Public way, from	
20 4			Chelsea Street to Warren Avenue (under th North Washington Street Bridge).	le
5 6			2	
02131			1 1	
Conley Street, Dor., Public way, from T Street (the portion of Tenean Street, le	ocated		1 02129	
on the easterly side of the State Highwa Lawley Street) to 944 William T. Mor				
Boulevard. Note; the portion of Conley Street, fro	om 60		Constitution Road, Dor., Public way, from 4	
Tenean Street to Tenean Street (the port Tenean Street, located on the easterly s	tion of		Faunce Road to approximately 142 fee southeast of 19 Dania Street.	
the State Highway near Lawley Stre under the care, control and custody	eet, is			8 4
D.C.R.				4 7
16 10			0212 Even 1	.6 8
3				1 4
7 02122				7
Conrad Street, Dor., Public way, fro Sumner Street to approximately 220 northwesterly.			Constitution Wharf , B.P., Private way, from 409 Commercial Street to northeasterly.	
7			3 2	
		105		

	Street	WdPrec	Dist PWD Zip	Street	Wd	Prec Dist PWD Zip
1 1 02109					1 1 02114	
	Path, E.B., Public way, from et to 136 Gladstone Street.	51			Coolidge Place, S.B., Private way, from 11 Bolton Street to 217 West Second Street.	2
1 13 1 9 02128					6 1 2 5 02127	
	Street, Bri., Public way, from 1 Street to approximately 312 f rly.				Coolidge Road, Bri., Public way, from 4 Mansfield Street to 283 North Harvard Street 1 - 73, 2 - 54	
22 11 9 4 02135					62 - 70 0213 2	2 2
	treet, W.R., Public way, from Street to 805 South Street.	23				9 4 4
20 4 5 6 02131					Cooper Street, B.P., Public way, from 4 North Washington Street to 110 Salem Street	
Cook Stre	et, Chsn., Public way, from 2 Il Street to 330 Medford Street.	259			4 1 1 02113	
2 5 1 1 02129					Copeland Park , Rox., Public way, from 5 Copeland Street to approximately 126 fee southeasterly.	
20 Cook S	eet Court, Chsn., Private way, fro treet to northwest of Sheafe Street				4 7 10 02119	
2 5 1 1					*Copeland Place, Rox., Private way, from 6 Copeland Street to southeasterly.	9
02129					12 4	
to 10 Dani	v, from 98 Babson Street to				7 10 02119	
	vay, from 26 Merola Park to	10			Copeland Street, Rox., Public way, from 7 Moreland Street to 260 Warren Street a Waverly Street.	
18 4 4 7 02126					1 0211	
*Coolidge 120 Cam	Avenue, B.P., Private way, fr oridge Street to southeasterly a emple Street to northeasterly.					
3 6					Copenger Street, Rox., Public way, from 2 Parker Hill Avenue to approximately 195 fee	7

Street	WdPrec Dist PWD Zip	Street	Wd	Prec Dist PWD Zip
southwesterly.			1 02129	
10 8 8			Corbet Street, Dor., Public way, f Morton Street to 308 Norfolk Street.	rom 926
10 02120			17 10	
Copley Square, B.P., at the juncti Boylston Street, Dartmouth Huntington Avenue, St. James Avenu Trinity Place.	Street,		4 7 02124	
4			Corcilius Way, W.R. Note; see Teddy Corcilius Way.	
2 2 1 02116			Corcoran Drive, H.P., Public way, New Bedford Street to approxima feet southwesterly.	
Copley Street, Rox., W.R., Public way opposite 158 School Street to approxi 138 feet northeast of Atherton Street.			18 16 5 8	
11 4 6			02136 Cordis Street, Chsn., Public way, High Street to 91 Warren Street.	from 34
2 02119			2 3 1	
Coppens Square, Dor. Note; see Reverend Francis X. Co Square.	oppens		1 02129 Cordis Street Avenue, Chsn., Put	blic way.
*Coppersmith Way, E.B., Private way 71 Border Street to 62 Liverpool Street.			from 19 Cordis Street to 42 Pleasant	
1 4			3 1 1	
1 9 02128			02129 Corey Road, Bri., Public way, from	near 239
Copp's Hill Terrace , B.P., Public way 93 Charter Street to 536 Commercial St			Kelton Street to the Boston and H Boundary Line. 63 - 155, 64 - 158	Brookline 21
3 2 1				12 9 4 02146
1 02113			157 - 211, 160 - 212	02146 21 10
*Copp's Hill Terraces, B.P., Private bounded by Charter Street, Comr Street, Copp's Hill Terrace and Ja Avenue.	nercial		215 - 293, 216 - 294	9 4 02146 21 8
3 2				9 4 02146
1 1 02113			Corey Street, Chsn., Public wa Medford Street between Decatur S Tufts Street to Moulton Street 1	treet and
Coral Place, Chsn., Private way, from 92 Street to northwesterly.	2 Pearl		opposite 34 Vine Street.	
2 5 1			2 2 1	

	Street WdPred	Dist PWD Zip	Street	Wd	Prec Dist PWD Zip
1 02129				*Cornauba Street, W.R., Private way, fi 22 Brown Avenue to 23 Cornauba Street.	om
Corey Street, W.R., 117 Park Street to Boundary Line.	, Public way, from opposite the Boston and Newton			19 10	
1 - 201, 18 - 1	18			5 6 02131	
	6 6 02132			Cornauba Street Extension, W.R., Pu way, from 9 Cornauba Street to 278 Po	
2 - 16	20 12 6			Street.	
154 - 240	6 02132 20			10 5 6	
	12 6 6			02131 Cornelia Street, Rox., Public way, fi	om
209 - 425	02132 20 20			opposite 47 McGreevey Way to 43 Sr Street.	nith
	6 6 02132			10 1 8	
244 - 424	20 17 6			10 02120	
	6 02132			Cornell Street, W.R., Public way, from Colberg Avenue to 475 Poplar Street. 1 - 221, 2 - 220	84 18
	R., Public way, from 136 approximately 290 feet				10 5 6
20 18 6				02 222 - 358, 229 - 319	131 20 9 5
6 02132				02 321 - 389, 360 - 400	6 131 20
Falkland Street to 9	ri., Public way, from 48) Ranelegh Road.				8 5 6
22 11 9 4				02 395 - 401	131 20 2
02135 Corinth Street, W	R., Public way, from 22			02	5 6 131
20	o 4249 Washington Street.			Cornhill , B.P., Public way, from Frank Avenue to approximately 144 southeasterly.	klin feet
2 5 6				3 6	
	or., Public way, from 722 v to 32 Hallowell Street.			1 1 02108	
18 21				Cornwall Street, W.R., Public way, from Amory Street to 3251 Washington Street.	364
5 7 02126				11 6 6	

	Street	WdPrec	Dist PWD Zip	Street	Wd	Prec Dist PWD Zip
2 02130					18 12	
	eet, Dor., Public way, from Street to opposite 378 Ger				5 10 02136	
15 5					*Cottage Road, W.R., Private way, fi Centre Street to 48 Spring Road.	rom 2444
4 3 02124					20 15 6	
	Road, H.P., Public way, from 1 to 9 Osceola Street.	24			6 02132	
18 5 5					Cottage Street, E.B., Public way, 1 Marginal Street to near 191 Porter St 1 - 81	
8 02126						1 9
Arlington St	et, B.P., Public way, from treet to 119 Berkeley Street.	145			2 - 86	02128
5 1 2 1					85 - 183, 88 - 194	1 9 02128 1
02116	eet, Dor., Public way, from	17				2 1 9
	eet to near 261 Westville Street				*Cottage Street, S.B., Private way,	02128
	02	3 3 122			Old Colony Avenue to 169 West Nin	
Even	02	15 8 3 3			7 5 2 5 02127	
****		122			Cotting Street, B.P., Public wa	
	Circle, S.B., Private way, f ogers Way to Crowley-Rog				Lomasney Way to approximately northeasterly.	225 leet
6 1					3 5 8	
2 5 02227					1 02114 Cotton Street, W.R., Public way,	from 16
Costello Plac Note; see R	c e, Dor. everend Robert M. Costello Pl	ace.			Fairview Street to 109 Walter Street.	110111 40
	ourt, Rox., Private way, from eet to 30 Julian Street.	ı 17			20 4 5 6	
13 1					02131 *Cottrell Street, Dor., Private way,	From 94
7 10 02125					Mt. Vernon Street to the State location.	
	lace, H.P., Private way, from reet to southwesterly.	12			7 8 2	

s	treet	WdPrec	Dist PWD Zip	Street	Wd	Prec Dist PWD Zip
3 02125					Public way, from 90 Parklawn Road to 176 Russett Road at the Boston and Brookline Boundary Line.	
	, Public way, from 4 Barnes Street betwe Durant Street.				*Private way, from 176 Russett Road to southwesterly.	
20 17 6 6 02132					20 19 6 6 02132	
Coughlin Bypass Ro	a d, E.B. Coughlin Bypass Road				Coventry Street, Rox., Public way, from 752 Columbus Avenue to 1031 Tremont Street.	
opposite 1082 Morto 435 feet southwester 17	Dor., Public way, fro n Street to approximate ly.				9 4 7 10 02120	
14 3 7 02126					Covington Street, S.B., Public way, from 1326 Columbia Road to 53 Thomas Park. Odd 7	
Court Square, B.P., H	Public way, from oppos ound the Old City H 0 Court Street.				3 2 5 02127	
3 6 1 1					Even 7 4 2 5 02127	
02108 Court Street, B.P., Tremont Street to 20	Public way, from Washington Street	2			Cowan Avenue, W.R., Private way, from Amoret Road to High View Avenue.	
3 6 1 1					20 3 6 6 02132	
02108 Courthouse Way, S Liberty Drive to 12 N	S.B., Public way, fro Northern Avenue.	om			Cowing Street, W.R., from 156 La Grange Street to 4797 Washington Street. Public way, from 4797 Washington Street to 1 Franclaire Drive.	
6 1 2 5					*Private way, from 1 Franclaire Drive to 156 La Grange Street.	
02210		44 14			20 10 6 6 02132	
		11 4 7			Cowper Street, E.B., Public way, from near 116 Moore Street to approximately 200 feet northeast of 178 Wordsworth Street.	
2 - 30		14 14 4 7			93 - 135, 94 - 136 11 1 9 02128	
Courtney Road, W Road to southwest of	021 R., from 90 Parklav. f 176 Russett Road.				137 - 185, 138 - 186 12 1 9	
					02128	

Street	WdPrec	Dist PWD Zip	Street	Wd	
*Crab Alley, B.P., Private way, fro Batterymarch Street at 4 Liberty Squar Broad Street.				18 17 5 8	
6				02136	
1 1 02109				Cranston Street, W.R., Public way, fr Sheridan Street to 53 Sheridan Street.	rom 5
*Craft Place, W.R., Private way, fr Wenham Street to southeasterly.	om 47			19 1 6 6	
19				02130	
7 6 10 02130				Crawford Street, Rox., Public way, opposite 273 Walnut Avenue at Holy Street to 621 Warren Street. 1 - 39, 2 - 38	
*Craftsman Street, Bri., Private way 229 Brighton Avenue to 460 Can Street.				1 57,2 50	2 7 10
21 4 9				40 - 88, 41 - 77	02121 12 9 7
4 02134				81 - 165, 90 - 166	10 02120 12
*Craftson Way, Rox., Private way, fi Jamaicaway to 75 South Huntington Av					8 7 10
10					02121
8 8 10				Creek Square, B.P., Public way, fro Blackstone Street to 10 Marshall Street.	
02130				3	
Cragmere Terrace, Dor., Public way, f Gladeside Avenue to 40 Ridgeview Ave				6 1 1	
18				02108	
4 4 7 02126				Crehore Road, W.R., Public way, opposite 106 Leland Road to 260 Roxbury Parkway.	
Crandall Street, W.R., Public way opposite 15 Augustus Avenue to oppo Hillview Avenue.				20 6 6 6	
18 9				02167	
5 6				Creighton Street, Rox., Public way, fro Centre Street to 66 Day Street. 1 - 39, 2 - 20	10 om 367
02131	•.				9 6
Crane Street, H.P., Public way, from o 86 Bradlee Street to approximately 2 northeasterly.				24 - 60	2 02130 10
18 8					8 8 2
5 8					02130
02136				41 - 61	10 6
Cranmore Road, H.P., Public way, fro	m 127				6

Needham Road to 1080 Truman Parkway.

Prec Dist PWD Zip

6

Street	WdPrec	Dist PWD Zip	Street	Wd	Prec Dist PWD Zip
Crescent Avenue, Dor., Public way, from	2 02130 m 938			*Crestview Road, W.R., Private way, from 60 Augustus Avenue to approximately 245 feet southeasterly.	
Dorchester Avenue to 202 Sydney Stree				18 9	
13 7 3				5 6	
3 02125				02131 Crestway Road, E.B., Public way, from 113	i
Crescent Court, B.P., Private way, from Friend Street to southwesterly.	m 274			Faywood Avenue to 150 Waldemar Avenue.	
3 6				14 1 9	
1 1 02114				9 02128 Crestwood Park, Rox., Public way, from	
*Crescent Street, Chsn., Private way, near 56 Roland Street to the Bosto	n and			opposite 135 Townsend Street to opposite 171 Townsend Street.	
Somerville Boundary Line (at the rear Cambridge Street).	of 135			12 2 7	
2 7 1				10 02121	
1 02129				Cricket Lane, W.R., Public way, from 2 Ledgewood Road to 3 Ledgewood Road.	
Crest Street, W.R., Public way, from 20 Street to approximately 208 feet southw 26 Whittemore Street.				20 20 6 6	
20 12				02132	
6 6 02132				Crispus Attucks Place, Rox., Public way, from opposite 2613 Washington Street near Juniper Terrace to opposite 2665 Washington.	[
Cresthill Road, Bri., Public way, from Parsons Street to opposite 205 Parsons S				9 5 7	
22 11 9				10 02119	
4 02135				Crockers Lane, W.R., Public way, from 9 Shaw Street to opposite 191 St. Theresa Avenue.	
Creston Park , Rox., Public way, opposite 11 Creston Street to approxim 144 feet northeasterly.				20 10	
14 1				6 6 02132	
4 3 02121				Crockett Avenue, Dor., Public way, from 565 Gallivan Boulevard to 51 Hill Top Street.	
Creston Street, Dor., Rox., Public way 342 Blue Hill Avenue to 5 Normandy St				16 12	
14				3 7 02124	
4 3 02121				Croftland Avenue, Dor., Public way, from 48 Alicia Road to 892 Washington Street.	

	Street	WdPrec	Dist PWD Zip	Street	Wd
4 3 7	5				1 02129 Cross Street, H.P., Public way, from 128 Readville Street to approximately 150 feet
Ci Pu a Pr 6 i	romwell Road, H.P., from 463 Hunting Avenue to 17 Park Street. Iblic way, from 463 Huntington Avenue pproximately 260 feet northwesterly. ivate way, from the end of the public way i74 Metropolitan Avenue and after nterval, from 22 Laval Street to 17 P Street. 1 - 35, 2 - 34	e to an ark 18 14			southeasterly. 18 20 5 8 02136 Crossland Place, Bri., Private way, from 36 Winship Street to southeasterly. 22
	36 - 68, 37 - 69	5 8 136 18 15 5 8 136			3 9 4 02135 Crossman Street, Dor., Public way, from 72 Babson Street to 243 West Selden Street.
I	Crosby Square, W.R., Private way, from Everett Street to the M.B.T.A. Railroad.				18 2 4 7 02126
*) 2)2130 C ross Road, W.R., Private way, fr				Crosstown Avenue, Dedham, W.R., from opposite 2598 Centre Street to 216 Stimson Street. Public way, from 216 Stimson Street to the Boston and Dedham Boundary Line then after an interval, from 141 Salman Street to Vogel
2		65			 Street. *Private way, from the Boston and Dedham Boundary Line to 141 Salman Street and then after an interval, from Vogel Street to opposite 2598 Centre Street.
Ci Ci	2132 ross Street, B.P., Public way, from Atlantic Avenue to 45 North Washing Street at Cooper Street. 1 - 119, 28 - 116	ton 3			20 15 6 6 02132
	02 - 24	3 1 113 3 4 1			Crowell Street, Dor., Public way, from 97 Evans Street to 278 Norfolk Street. 17 10 4
	02 120 - 156, 123 - 151 02	1			7 02124 *Crowley-Rogers Way, S.B., Private way, from B Street between Gold Street and Silver Street opposite West Fourth Street to opposite 221 D Street.
	ross Street, Chsn., Public way, from Bartlett Street to 41 High Street.				1 - 38 6 1 2 5
~					02127

- 2 3 1

40 - 70


Prec Dist PWD Zip

6 2

Street	WdPrec	Dist PWD Zip	Street	Wd	Prec Dist PWD Zip
02	2 5 127			Cumberland Street, B.P., Public way, from 192 Huntington Avenue to approximately 266 feet southeast of 136 St. Botolph Street at the	,)
Crown Path, Dor., Public way, from Claybourne Street to 420 Washington Street				M.B.T.A. Railroad.	
17				5 7 1	
4 3 02124				02115 Cummings Road, Bri., Public way, from 1670	1
Crown Street, H.P., Public way, from Birchcroft Road to Trelawney Street betw and opposite Laurel Avenue and Orch Street.	een			Commonwealth Avenue to 64 Corey Road.	
18				4 02146	
6 5 8 02126				*Cummings Street, Rox., Private way, from 160 Southampton Street to opposite 70 South Bay Avenue.	
*Crown Point Drive, H.P., Private way, fr Margaretta Drive to Margaretta Drive. 18	rom			8 2 2	
23 5				10 02215	
8 02136				Cummins Highway, Dor., W.R., Public way, from opposite 530 River Street at Mattapar	
*Croydon Street, Dor., Private way, from I Itasca Street to near 110 Livermore Street.	255			Square to 4228 Washington Street. 1 - 257, 88 - 244 10)
18 21 5				2/6 02131 2 - 82 19	5
7 02126				13	3
Crystal Place, Chsn., Private way, from Mead Street to northwesterly.	20			2/6 02131 254 - 544 18	3
2 6 1				2/6	5
1 02129				02131 281 - 499 18	3
Cufflin Street, Bri., Public way, from Nonantum Street to 134 Tremont Street.	135			7/8	3
22 4				505 - 531	3
9 4 00125				7/8 02131	3
02135 Culbert Street, Dor., Public way, from near Woodhaven Street to approximately 369 northwesterly.				533 - 659 18 533 - 7/8	5
18 3				02126 548 - 870, 663 - 807 18 21	5
5 7 02126				7/8 02126	3
				1	

Street	WdPrec	Dist PWD Zip	Street	Wd	Prec Dist PWD Zip
817 - 915, 876 - 934	18 4 4			18 7 5	
	7/8 126			2 02131	
Cumston Place, B.P., Public way, from Cumston Street to 460 Shawmut Avenue.				*Currier Street, Dor., Private way, from 6 Itasca Street to Kennebec Street at the New	
9 2 7				Cavalry Cemetery.	
10 02118				57	
Cumston Street, B.P., Public way, from n 22 Rutland Street to opposite 78 W Concord Street.				02126 Curtis Street, E.B., Public way, from 51	
9 2 7				Bennington Street to 9 Chaucer Street an after an interval, from the northwesterly sid of the William F. McClellan Highway to nea 570 Chelsea Street.	e
10 02118				1 11	
Cunard Street, Rox., Public way, from Columbus Avenue to 1053 Tremont Street.				1 1 02128	
9 4 7				Cushing Avenue, Dor., Public way, fror opposite 572 Columbia Road to 45 Sawye Avenue.	
10 02120				1 - 65, 2 - 56 1	3 5
Cunard Way, E.B., Public way, from oppo 27 Havre Street to London Street betw Maverick Street and Sumner Street.					7 3
1					3 6 3
1 9 02128				0212 95 - 139, 114 - 140 1	
Cunningham Street, Dor., Public way, fr 55 Hartford Street to 180 Howard Avenue.					9 3 3
1 - 21, 2 - 40	13 4 7			0212 Cushman Road, Bri., from 38 Glencoe Stree	
23 - 39 02	3 125 13			to southeast of 81 Dustin Street. Public way, from 38 Glencoe Street to 8 Dustin Street.	
	1 7 3			*Private way, from 81 Dustin Street t southeasterly. 1 - 51, 2 - 68 2	
02 Curlew Street, W.R., Public way, from Maplewood Street to approximately 350					- 6 9 4
southwesterly.				0213Southeast of Dustin Street.2	
10 6					9 4 5
6 02132				Custer Street, W.R., Public way, from 18	
*Curley Street, W.R., Private way, from American Legion Highway to 89 Paine Str					9
					6

Street	WdPrec	Dist PWD Zip	Street	Wd	Prec Dist PWD Zip
2 - 58	2 02130 11 9 6 2 02130			22 5 9 4 02135	
Custom House Street, B.P., Publi 64 Broad Street to near 31 India S				*Cypher Street, S.B., Private way Street between Fargo Street and V Street to the South Boston Haul Roa	West First
3 6 1 1 02110				6 1 2 5 02127	
*Cuthbert Road, W.R., Private opposite 201 Bellevue approximately 206 feet northeaste	Street to			*Cypress Road, Bri., Private w opposite 237 Market Street to appr 205 feet southeasterly.	ay, from oximately
20 14 6 6 02132				22 6 9 4 02135	
Cutler Court, S.B., Public way, fr Fifth Street to approximately southerly.				Cypress Street, W.R., Public way, Baker Street to 200 Spring Street.	from 130
6 6 2 5 02127				20 16 6 02132	
Cutter Road, W.R., Public way Baker Street to 10 Dow Road.	y, from 333			Cypress Terrace, W.R., Public way Cypress Street to approximately southerly.	
20 5 6 6 02132				20 16 6 02132	
Cygnet Street, Bri., Public wa Antwerp Street to 49 Litchfield St					



Street

Street	WdPrec	Dist PWD Zip	Street	Wd	Prec Dist PWD Zip
 D Street, S.B., Public way, fror Dorchester Avenue to Northern Aven Seaport Boulevard. Note; the portion of D Street, from Co Street to Summer Street, is under th control and custody of the M.P.A. 	ue and ongress e care,			 *Dailey Way, Dor., Private v Washington Street to approxin northeasterly. 17 4 	
1 - 113, 2 - 94	7 5 2 5			3 7 02124	
100 - 254, 119 - 197	02127 6 2 2 5			Dakota Street, Dor., Public w Geneva Avenue to 378 Washing 1 - 25, 2 - 18	
199 - 309	02127 6 3 2			20 - 150	3 02124 15 5
256 - 350, 317 - 349	5 02127 6 1			39 - 149	4 3 02124 17
351 - 463, 352 - 464	2 5 02127 6 1				2 4 3 02124
	2 5 02210			*Dakota Terrace, Dor., Private Dakota Street to southeasterly. 17	way, from 101
Dabney Street, Rox., Public way, Fountain Street to 36 Regent Street.	from			2 4 3 02124	
1 7 10 02119				Dale Street, H.P., W.R., Public Metropolitan Avenue to oppos Street.	site 479 Poplar
Dacia Street, Rox., Public way, fro Brookford Street to 118 Quincy Street.	om 25			Odd	18 22 5 8
1 7 3 02125				Even	02131 18 9 5 8
*Dacy Street, H.P., Private way, fror Hyde Park Avenue to the M.B.T.A. Rai				Dale Street, Rox., Public wa Warren Street to opposite 269	02131 ay, from 301
18 18 5 3 02136				Street. 1 - 9	12 1 7 10
*Dade Street, Rox., Private way, fror Washington Street to 40 Williams Street				2 - 48	02119 12 5 7
9 4 7 8 02119				17 - 101, 50 - 74	10 02119 12 3 7

Street	WdPrec	Dist PWD Zip	Street	Wd	Prec Dist PWD Zip
0 111 - 139	10 2119 9			0212	3 7 22
	5 7 10 2119			Damon Place, H.P., Public way, from opposi 35 Readville Street to approximately 81 fe northeasterly.	te
128 - 140	11 2 7 10 2119			18 19 5 8	
Dalin Place, Rox., Public way, from opp 13 Julian Street to approximately 190 northwesterly.	osite			02136 Damrell Street, S.B., Public way, from 43 Dorchester Avenue to opposite 232 O Colony Avenue.	
13 1 7 3 02125				7 5 2 5 02127	
Dalkeith Street, Dor., Public way, from Howard Avenue to approximately 90 northwest of Balfour Street.				Dana Avenue, H.P., Public way, from Folso Street at the M.B.T.A. Railroad to the Bosto and Milton Boundary Line.	n
13 1 7 3 02125				,	8 8 5 8 6
Dalrymple Street, W.R., Public way, from Boylston Street to 17 Egleston Street.	166			,	8 7 5 8
11 4 6 2 02130				0213 Dana Avenue Footway, H.P., Public way, fro near and opposite 56 Dana Avenue to 2 Easton Avenue.	6 m
Dalton Street, Rox., Public way, opposite 941 Boylston Street to near Clearway Street. 1 - 31				18 18 5 8	
	5 7 1 2115			 02136 *Dana Road, W.R., Private way, from 24 Cottage Road to opposite 20 Linden Road. 	1
2 - 80	4 6 8 1			20 15 6	
33 - 79	2115 4 2 2			8 02132 Danbury Road, H.P., Public way, from 2 George Street to 280 Wood Avenue.	8
Daly Street, Dor., Public way, from 89	1 2199 King			18 6	
Street to 38 Rosselerin Road. 1 - 15, 2 - 16	16 5 3			5 8 02126	
0 17 - 53, 20 - 52	7 2122 16 7			*Danby Street, S.B., Private way, from Butl Street to D Street. 6	21

Street	WdPrec	Dist PWD Zip	Street	Wd	Prec Dist PWD Zip
1 2 5 02210				*Private way, from 127 Readville Street to opposite 7 Reynold Road and after an interval, from 36 Vallaro Road to 50 Sanford Street.	1
Dane Street, W.R., Public way, from 32 El Street to 35 Orchard Street.	iot			18 20	
19 8 6 2				5 8 02136	
2 02130 Danforth Street, Rox., W.R., Public way, fr 76 Boylston Street to 99 Wyman Street.	om			Danube Street, Dor., Public way, from opposite 38 Brookford Street to 38 Dewey Street.	
19 4				13 1 7	
6 2 02130				3 02125	,
Dania Street, Dor., Public way, from Cookson Terrace to 55 Faunce Road.	55			Danville Street, W.R., Public way, from 140 Bellevue Street to 53 Wren Street.)
2 - 14	18 4 4 7			20 14 6 6	
021 15 - 51, 16 - 36 021	18 1 4 7			02132 Darling Street, Rox., from opposite 41 Calumet Street at Pequot Street to opposite 125 Parker Hill Avenue. Public way, from opposite 41 Calumet Street a Pequot Street to 141 Hillside Street.	2
Dania Terrace, Dor., Public way, from Dania Street to approximately 110 f northwesterly.				*Private way, from 144 Hillside Street to opposite 125 Parker Hill Avenue. 1 - 41, 2 - 40)
18 1 4				10 02120	3)
7 02126				46 - 80 10)
Daniel Court, H.P., Public way, from oppose 15 Dietz Road to approximately 180 f southeasterly.				10 02120 51 - 79 10))
18 19 5 8				2 10 02120	3)
02136 Daniel Webster Square, B.P., at the junction of High Street and Summer Street.	on			Darlington Street, Dor., Public way, from opposite 100 Norfolk Street to opposite 91 Southern Avenue.	
3 6/8 1 2 02110				17 5 4 7 02124	
 Danny Road, H.P., from 127 Readville Str to 50 Sanford Street. Public way, from 7 Reynold Road to oppose 36 Vallaro Road. 				Dartmouth Place, B.P., Public way, from 65 Dartmouth Street to approximately 473 fee northeasterly.	
				4 1	

Street	WdPrec	Dist PWD Zip	Street	Wd	Prec Dist PWD Zip
2				Overland Street.	
1 02116				21	
 Dartmouth Street, B.P., Public way, James J. Storrow Memorial Drive at 1 Street to 607 Tremont Street. Note; the portion of Dartmouth Street, 234 Beacon Street to James J. Sto Memorial Drive at Back Street, is unde care, control and custody of the D.C.R. 1 - 97, 2 - 90 	Back from prow			1 8 1 02215 Davidson Avenue, Dor., Public Richfield Street to approximat southwesterly. 15	
0 96 - 240, 103 - 249	2 1 2116 4			2 4 3 02125	
	2 2 1			Davis Court, E.B., Private wa London Street to southeasterly.	ay, from 207
260 - 330, 261 - 321	2116 5 7 8 1 2116			1 6 1 9 02128	
Davenport Street, Rox., Public way, from Columbus Avenue to 971 Tremont Street.				Davis Street, Dor. Note; see Hallet-Davis Street.	
9 4 7 10 02120				Davison Street, H.P., Public w Arlington Street to 54 Fairmount 1 - 77, 2 - 78	
Davern Avenue, Dor., Public way, from Columbia Road to 28 Virginia Street.	530			84 - 110	02136 18 15
13 5 7					5 8 02136
3 02125 David Bood W/B. Bublic way	from			Davitt Street, Dor., Public wa Savin Hill Avenue to approxima northeasterly.	
David Road, W.R., Public way, Mossbank Footway at the rear of 55 Loue Lane to 186 Moss Hill Road.				13 10	
19 2 6				3 3 02125	
2 02130				Dawes Street, Dor., Public way, a Cottage Street to 31 Willis Street	
 David G. Mugar Way, B.P., from nea Beacon Street to 165 Mt. Vernon Street. Note; this is a park road, under the control and custody of the D.C.R. Note; David G. Mugar Way is a portion Embankment Road. 	care,			7 9 2 3 02125	
5 3/5 8 1				*Dawes Terrace, Dor., Private Dawes Street to approximate northwesterly.	
02108 David Ortiz Drive, B.P., Public way, from Brookline Avenue to Maitland Street				7 9 2	

Street	WdPrec	Dist PWD Zip	Street	Wd
3 02125 Dawson Street, Dor., Public way, from Mallet Street to 92 Monsignor Patrick				10 8 10 02215
Lydon Way.	L J.			Deady's Lane, S.B., Private way, from 397 K Street to westerly.
6 3 7 02124				7 1 2 5
Day Boulevard, Dor., S.B. Note; see William J. Day Boulevard.				02127 Dean Street, Dor., Public way, from 47
Day Square, E.B., at the junction Bennington Street, Chelsea Street Prescott Street.				Howard Avenue to 28 Judson Street. 1 - 17 7 3
1 10 1 9				02125 2 - 40, 21 - 41 1 7
02128				3 02125
Day Street, Rox., Public way, from 397 Cer Street to 148 Minden Street. 34 - 66	ntre 10 6			*Dean Way , S.B., Private way, from 924 East Fourth Street to northerly.
02 49 - 89, 68 - 96	6 10 130 10 8			6 9 2 5 02127
02 97 - 137, 98 - 138	8 10 130 10 9			Dearborn Square, Rox., at the junction of Albany Street, Dearborn Street and Mall Street.
	6 10 130			8 4 7 10
Dayton Street, Dor., Public way, from Nixon Street to approximately 222 is southwesterly at the M.B.T.A. Railroad Clementine Park.	feet			02119 Dearborn Street, Rox., Public way, from 256 Dudley Street to between 99 and 125 Eustis Street.
17 6 4 7				Odd 8 4 7 10 02119
02124 Deacon Street, B.P., Public way, from 76 V Concord Street to 15 Worcester Street.	Vest			Even 8 3 7
9 2 7 1 02118				10 02119 Deblois Street, B.P., Public way, from Deacon Street to 480 Shawmut Avenue.
Deaconess Road, Rox., Public way, fr opposite 454 Brookline Avenue to Pilg Road between Francis Street and Joslin Pla	rim			9 2 7 1 02118
4				02110

Prec Dist PWD Zip

Street	WdPrec	Dist PWD Zip	Street	Wd]
Decatur Street, Chsn., Public way, Medford Street between Chelsea Stree Corey Street to Vine Street between Ch Street and Hunter Street.	t and			10 8 1 02215	
2 2 1 1 20120				Deering Road, Dor., W.R., Public way, fro 1195 Blue Hill Avenue to West Main Street 1 - 119, 2 - 90	
02129 Decatur Street, E.B., Public way, between 75 and 139 Border Street to opp 79 Meridian Street near 90 Havre Street.				96 - 116	7
1 4				021	7
1 9 02128				Deforest Street, H.P., W.R., Public way, fro 566 Poplar Street to 295 West Street.	om
Deckard Street, Rox., Public way, from Humboldt Avenue to 471 Warren Street.	112			18 22 5 8 00126	
2 7 10 02121				02136 Degautier Way, Rox., Public way, from Eus Street between Bethune Way and 10 Harrison Avenue to near and opposite	010
Dedham Parkway, H.P., from the juncti Enneking Parkway and Turtle Pond Par to the Boston and Dedham Boundary Lir Note; this is a park road, under the control and custody of the D.C.R. 18	kway e.			Zeigler Street. 8 4 7 10 02119	
19 5 8 02136				*Delano Court, W.R., Private way, from Delano Park to northwesterly.	5
Dedham Street, H.P., Public way, from Reservation Road to approximately 1,32 southwesterly.				18 9 5 6 02131	
18 19 5 8 02136				Delano Park , W.R., Public way, from 2 Poplar Street to between 74 and 90 Whitte Street.	
Deer Island, Boston Harbor.				18 9	
1				5 6	
Deer Street, Dor., Public way, from opp 14 Roach Street to 17 Savin Hill Avenue				02131 *Delano Street, Dor., Private way, from	
15 4 2				Levant Street to approximately 130 for northwesterly.	eet
3 3 22125				15	
02125 Deerfield Street, B.P., Public way, from Commonwealth Avenue to James J. Sto Memorial Drive at Back Street.				2 4 3 02122	

5

***Delany Circle,** Bri., Private way, from 12 Mt. Vernon Street to approximately 170 feet

Prec Dist PWD Zip

Street	WdPrec Dist PWD Zip	Street	Wd	Prec Dist PWD Zip
southwesterly.			2	
22			8 10	
9			02120	
9 4			Dellmore Road, W.R., Public way, from 2	327
4 02135			Hyde Park Avenue to approximately 211 f	
	c		northwesterly at the M.B.T.A. Railroad.	
*Delaware Place, Bri., Private way, between 8 and 22 Arlington Stree			19	
southwesterly.			12 6	
22			2	
12			02130	
9 4			Delmont Street, Dor., Public way, from	598
4 02135			Adams Street to 64 Charlemont Street.	
Deldorf Street, W.R., Private way, fro	m 1		16	
Fensmere Road to 130 Westmoor Road.			9 3	
20			7	
3			02122	
6 6			*Delnore Place, Dor., Private way, from	
02132			Fremont Street to approximately 208 f	ieet
Delford Street, W.R., Public way,	from		southwesterly.	
between 37 and 51 Archdale Road	to		18	
approximately 275 feet southwesterly.			1 4	
19			7	
11 5			02126	
2			*Delore Circle, W.R., Private way, fr	
02131			opposite 21 Seymour Street to approximat 152 feet northeasterly.	ely
Delhi Street, Dor., Public way, from near opposite 9 Crossman Street to approximate				
405 feet northeast of Wooddale Avenue.	atory		19 10	
18			5	
2			6 02131	
4				50
7 02126			Delos Street, W.R., Private way, from near Grove Street to southwesterly.	59
Dell Avenue, H.P., Public way, from	82			
Central Avenue to 1128 Hyde Park Avenu			20 15	
18			6	
13			6 02132	
5 8			Denby Road, Bri., Public way, from 4	133
02136			Cambridge Street to opposite 40 Rugg Roa	
*Dell Terrace, H.P., Private way, from	n 71		22	
Central Avenue to southeasterly.	. , .		2	
18			9 4	
13			02134	
5				
8 02136			Dennis Street, Rox., Public way, from 4	457
Delle Avenue, Rox., Public way, from	739		Dudley Street to 25 Woodville Street. 1 - 13, 2 - 56	8
Parker Street to approximately 72			- ,	5
northwest of 17 Carmel Street.				7 3
10			02	119

Street	WdPrec	Dist PWD Zip	Street	Wd	Prec Dist PWD Zip
15 - 67 02	8 7 7 3			At the State House.	1)2114 5 3 8
Dennison Street, Rox., Public way, from 2 Walnut Avenue to approximately 353 f northwest of Haley Street.	.77			DeRoma Road, W.R., Public way, from	1)2114 1 near
11 3 7				185 St. Theresa Avenue to approximatel feet southwesterly.20	y 330
10 02119 Denny Street, Dor., Public way, from 1	73			5 6 6 02132	
Savin Hill Avenue to 44 Springdale Street the McConnell Park.	t at			Derry Road, H.P., Public way, from Safford Street to 150 Westminster Street.	
10 3 3 02125				18 8 5 8	
Dent Street, W.R., Public way, from 458 Grange Street to 290 Vermont Street. 1 - 109, 2 - 192	La 20 13			02136 Design Center Place, S.B., Private way, Black Falcon Avenue to Dry Dock Avenu	
021	6 6 .32			6 1 2 5	
02	20 12 6 6 22			02210 Desmond Road, Dor., Public way, from River Street to 18 Riverdale Road.	n 212
183 - 189	20 17 6 6			18 1 4 7	
021 Denton Terrace, W.R., Public way, from 2 Kittredge Street to 4420 Washington Street	19			02126 De Soto Road, W.R., Public way, from Washington Street to opposite 11 W	
18 10 5				Street.	
6 02131 *Denvir Street, Dor., Private way, from	20			3 6 6 02132	
Edwin Street to northeast of 32 Shep Street.				DeStefano Road, W.R., Public way, from Hyde Park Avenue to approximately 48 southeasterly.	
18 6 3 7 02124				18 7 5	
Derne Street, B.P., Public way, from near 4 Bowdoin Street to opposite 57 Hance Street.				2 02131 Devens Street, Chsn., Public way, from Main Street to 67 Rutherford Avenue.	n 100
2 - 32	3 6 1			2 1	

Street	WdPrec Dist PWD Zip	Street	Wd	Prec Dist PWD Zip
1 1 02129			Dewey Street, Dor., Rox., Public way, fr 218 Blue Hill Avenue to 103 Howard Aven	
Dever Street, Dor., Public way, fr Bowdoin Street to approximately 2 northwesterly.			13 1 7 3	
15 2 4 3			02125 *Dewey Terrace, Rox., Private way, from Dewey Street to northeasterly.	10
02122 Devine Way, S.B. Note; see General William H. Devine	Way		13 1 7	
Devon Street , Dor., Rox., from 578 Street to the M.B.T.A. Railroad.	-		3 02125	
Public way, from 578 Warren Stree Vaughan Avenue. Private way, from 67 Vaughan Avenu M.B.T.A. Railroad. 1 - 21, 2 - 22	12 2 7		Dewitt Drive, Rox., Public way, from oppo 712 Shawmut Avenue to opposite 8 Shawmut Avenue. 1 - 123, 2 - 126	
25 - 177, 26 - 178	3 02121 14 1 4 3		125 -149, 128 - 150	9 5 7 10 120
Devonshire Place, B.P., Private wa opposite 56 Devonshire Street Washington Street.			De Wolf Street, Dor., Public way, from Downer Avenue to 200 Hancock Street. 13 6	22
3 6 1			3 3 02125	
1 02109			Dexter Row , Chsn., Public way, from Church Court at Thompson Square to Gr Street at 169 Main Street at Thomp Square.	een
Devonshire Street, B.P., Public way, State Street to 84 Summer Street. 1 - 135	3 6 1 1 02109		2 3 1 1 02129	
136 - 297	3 6 1 1 02110		Dexter Street, Chsn., Public way, from 2 Alford Street to the Boston and Eve Boundary Line.	
Dewar Street, Dor., Public way, fro Dorchester Avenue to approximately southeast of 130 Auckland Street.	m 1188		2 7 1 1 02129	
15 6 3 3 02125			Dexter Street, S.B., Public way, from 3 Dorchester Avenue to opposite 7 Ell Street.	
Dewey Square, B.P. Note; see Admiral George Dewey Squ	iare.		7 6 2	

Street	WdPrec	Dist PWD Zip	Street	Wd	Prec Dist PWD Zip
5 02127				Dingley Place, B.P., from 19 Fayette Street 33 Fayette Street.	
Dickens Street, Dor., Public way, from Adams Street to near 77 Clayton Street.	248			Public way, from 33 Fayette Street approximately 90 feet northwesterly.	
15				*Private way, from the end of the public wa to 19 Fayette Street.	iy
8 3				5	
3 02122					
	402			1	
Dickinson Road, Bri., Public way, from Washington Street to approximately 471				02116	
southwesterly.				*District Avenue, Dor., Private way, from Ja Karski Way to Lucy Street.	3U
10				7	
9 4				8 2	
02135				3	
Dietz Court, H.P., Public way, from 28 I				02125	
Road to approximately 170 feet southeast	erly.			*Ditmus Court, B.P., Private way, fro Kendall Street to Lenox Street.	m
9				0	
5 8				9 3	
02136				7	
Dietz Road, H.P., Public way, from 16 A	lwin			1 02118	
Street to 137 Leighton Road opp Eastmont Road.				Ditson Street, Dor., Public way, from 3 Charles Street to 207 Westville Street.	31
18				15	
19 5				8	
8				3 3	
02136				02122	
Dighton Street , Bri., Public way, from Chestnut Hill Avenue and Eastburn Foot to 396 Washington Street.				Dix Street, Dor., Public way, from 377 Adan Street to 1616 Dorchester Avenue.	18
1 - 49, 32 - 50	22			Odd	16 5
	9 9				3
	4			0212	7
2 - 30	2135 22				16
2 30	3				4 3
	9 4				7
02	2135			0212	22
	from 2937			Dixfield Street, S.B., Public way, from a Covington Street to opposite 89 Old Harb Street.	
1 - 65	11			7	
	2 7			7 4	
	10			2	
0. 2 - 86, 71 - 85	2119 11			5 02127	
2 - 80, 71 - 85	4 6			Dixwell Street, W.R., Public way, from 199 Columbus Avenue to 69 School Street.)1
0	10 2119				
0.				75	
				6	

Street	WdPrec Dist PWD Z	ip Street	Wd	Prec Dist PWD Zip
2 02119			5 5 02113	
Dock Square, B.P., at the junct Congress Street, Faneuil Hall Squa Union Street.			Donna Terrace, H.P., Private way, from 14 River Street to southeasterly.	106
3 6 1 1 02109			18 19 5 8 02136	
				205
Dodge Road , H.P., Public way, from 3 Road to approximately 323 feet south 51 Joan Road.			Donnybrook Road, Bri., Public way, from 2 Faneuil Street to 53 Hobson Street. Odd	205
			ouu	11
18 19				9 4
5			021	
8			Even	22
02136				10 9
Dolphin Way , S.B., Private way, fro Kennedy Avenue to South Jetty. Note; this way, is not for public use.	om Fid		021	4 135
6			*Donovan Road, Bri. Note; see Lieutenant Pamela Donovan Roa	d.
1 2 5			Donwood Terrace, Dor., Public way, from Gladeside Avenue to 62 Ridgeview Avenue	
02210			18	
Don Street, Dor., Public way, fro Callender Street to 157 Woodrow Aver Odd			4 4 7	
	10		02126	
	4 7		Doone Avenue, Dor., from a po	oint
Even	02124 14 12		approximately 130 feet northwest of 49 Lo Road to approximately 86 feet southeast of Glenhill Road.	rna 14
	4 7 02124		Public way, from 48 Lorna Road approximately 86 feet southeast of Glenhill Road.	14
Donald Road, Dor., Public way, fro Blue Hill Avenue to 368 Harvard Stree	m 985 t.		*Private way, from 49 Lorna Road approximately 130 feet northwesterly.	to
14			18	
11 4			1 4	
7			7	
02124			02126	
Doncaster Street, W.R., Public way opposite 25 Dale Street to 289 Metro Avenue.				
18 9 5 8 02131				
Donegal Square, B.P., at the junction Endicott Street and 85 North Margin S			Dorchester Avenue, B.P., Dor., S.B., fr Congress Street to the junction of Ada Street and Washington Street at Pie	ms
18 19			Square. Public way, from Congress Street to Sumr Street and after an interval, from the southe	
		129		

Street	WdPrec	Dist PWD Zip	Street	Wd	Prec Dist PWD Zip
side of the Fort Point Channe junction of Adams Street a Street at Pierce Square. Private way, from Summer southerly side of the Fort Bridge.	nd Washington Street to the			1246 - 1444	3 3 02125 15 6 3
1 - 11	3 6 1 5 02205			1289 - 1441	3 02125 15 9 3
19 - 51	3 8 2 5 02127			1443 - 1473, 1446 - 1474	3 02122 15 8 3
55 - 263, 56 - 284	6 1 2 5 02127			1476 - 1620, 1477 - 1605	3/7 02122 16 1 3
265 - 489, 304 - 508	7 5 2 5 02127			1607 - 1698	7 02122 16 3 3
510 - 622, 525 - 581	7 6 2 5 02127			1622 - 1700	7 02122 16 4 3
601 - 825, 648 - 674	7 8 2 5 02127			1700 - 1899	7 02122 16 3 3
626 - 636	7 7 2 5 02127			1702 - 1756	7 02124 16 4 3
827 - 907	7 9 2 3 02125			1764 - 1892	7 02124 16 6 3
894 - 974, 911 - 969	13 7 3 02125			1894 - 2012	7 02124 16 8 3
971 - 1051, 978 - 1032	13 8 3 3			1907 - 1959	7 02124 17 11
1034 - 1100, 1053 - 1099	9 3 3			1961 - 2123	4 7 02124 17 4
1103 - 1285	02125 15 4 3 3			2014 - 2210	3 7 02124 16 11
1106 - 1246	02125 15 6				3 7 02124

Street	WdPrec	Dist PWD Zip	Street	Wd	Prec Dist PWD Zip
2131 - 2297, 2214 - 2286	17 13				10)2119
02	3 7 124			Dorrance Street, Chsn., Public way, fro Arlington Avenue to near 635 Main Stre	m 78
Dorchester Square, Dor., at the junction Adams Street, Bowdoin Street, Church Str and Winter Street.	of eet			1 Mystic Avenue.	
Note; this is the Park Land, at these junction	115.			1 1 02129	
4 3 3 02122				Dorset Street, Dor., Public way, from Boston Street to between 785 and Dorchester Avenue.	
Dorchester Street , S.B., Public way, from n and opposite 426 East First Street to junction of Boston Street, Dorchester Aver Preble Street and Southampton Street Andrew Square.	the ue, at			7 8 2 3 02125	
1 - 117, 30 - 124	6 4 3			Douglas Street, S.B., Public way, from Columbia Road to 455 East Eighth Street	
02 - 20	5 127 6 5 3 5			7 3 2 5 02127	
02 126 - 172, 133 - 169				Douglass Court, B.P., Private way, from Endicott Street to northeasterly.	1 147
02 171 - 351, 174 - 310	7 5			3 4 1 1 02113	
02 320 - 400, 363 - 405	7 6 2			*Douglass Park, Rox., Private way, Columbus Avenue between Camden S and Davenport Street to Tremont S between Camden Street and Davenport S	Street Street
02 Doris Street, Dor., Public way, from Auckland Street to 15 Treadway Road.	5 127 41			9 4 7 10	
13 9				02118 Douglass Square, Rox. Note; see Frederick Douglass Square.	
3 3 02125				*Dove Court, Rox., Private way, from 5 Street to southwesterly.	Dove
Dorr Street, Rox., Public way, from Highland Street to opposite 64 Lamb Avenue.				13 1	
Odd	11 2 7			7 3 02125	
02 Even	10 119 9			Dove Street, Rox., Public way, from 252 Hill Avenue to 32 Dacia Street.	Blue
	5 7			13 1 7	

3 02125 Dow Road, W.R., Public way, from a point approximately 65 feet southeast of 9 Cutter Road to approximately 750 feet northwesterly.				7 7 2	
approximately 65 feet southeast of 9 Cutter Road to approximately 750 feet				2	
				5 02127	
				Dracut Street, Dor., Public way Bruce Street to 1872 Dorchester A	y, from 16 Venue.
20 5 6 6				16 6 3	
02132				7	
Downer Avenue, Dor., Public way, from 129 Pleasant Street to 76 Sawyer Avenue.				02124 *Drake Place, E.B., Private wa	v from 98
Odd 13 9 3				Chelsea Street to Paris Place. Note: there is a branch to Drake Pl Drake Place to northeasterly.	
3 02125				1	
Even 13 6				4	
3				1 9	
3 02125				02128	
*Downer Court, Dor., Private way, from 388 Bowdoin Street to northwesterly.				*Draper Road, H.P., Private way Neponset Valley Parkway to Nep- Reservation at the rear of 123	onset River
15				Parkway.	
4 3				18 20	
3 02122				5	
Downer Square, Dor., at the junction of				8 02136	
Hancock Street and Pleasant Street.				Draper Street, Dor., Public way, fr Arcadia Street to 261 Bowdoin Str	
13 4/6 3				1 - 15, 2 - 16	15 8 3
3 02125					3 02122
Downey Court, Dor., Public way, from 95				20 - 36	15
Brook Avenue to approximately 175 feet southeasterly.					5 4 3
13				21 - 73	02122 15
2 7				21 - 75	9
3 02125					3 3
				20 154 77 155	02122
*Dr. Mary Moore Beatty Circle, Dor., Private way, from opposite 168 River Street to approximately 1,750 feet northwesterly.				38 - 154, 77 - 155	15 7 3
18					3 02122
1 4 7				Draper's Lane, B.P., Private Ivanhoe Street between 46 Upton 111 West Dedham Street to southea	Street and
02126 Dr. Michael Cavin Way, S.B. Dublic way				9	
Dr. Michael Gavin Way , S.B., Public way, from General Lawrence J. Logan Way near 391 Old Colony Avenue to Monsignor Dennis				1 2 1	
F. O'Callaghan Way.				02118	

Street	WdPrec	Dist PWD Zip	Street	Wd	Prec Dist PWD Zip
Drayton Avenue, Dor., Public way, from Bodwell Street to 268 Quincy Street.	14			Druid Street, Dor., Public way, from 67 Gallivan Boulevard to 1110 Morton Street.	,
15 1				17 12	
3 3				3 7	
02125 Drasdan Street W.P. Dublic way from	55			02126 Drumlin Road, E.B., Public way, from	
Dresden Street , W.R., Public way, from Boylston Street to 78 Spring Park Avenue.	33			opposite 101 Beachview Road at 63 Montmorenci Avenue to 165 Orient Avenue.	
19 4				1	
6 2 02130				14 1 9	
Dresser Street, S.B., Public way, from				02128	
Dorchester Street to E Street between 3 West First Street and 314 West Second Stre				Drummond Street , Dor., Public way, from 51 Glenway Street to 32 McLellan Street.	
6 4				14 6	
2 5				4 3	
02127 Driftwood Road, W.R., Public way, from	20			02121 Drury Road, H.P., Public way, from 45	5
Mossdale Road to 70 Mossdale Road.	20			Sunnyside Street to approximately 197 fee northwesterly.	
19 2 6				18 19	
2 02130				5	
Driscoll Drive, Dor., Public way, from Neva				02136	
Street at and opposite 130 Gallivan Bouleva to 919 Washington Street.	ard			Dry Dock Avenue, S.B., Private way, from Summer Street between and opposite Farge Street and Pappas Way to approximately)
17 4 3				3,580 feet easterly.	
7 02124				1	
Drohan Square, Dor., at the junction of				5 02210	
two branches of Edison Green near Po Street.	nd			Dubois Street, Rox., Public way, from	
7				opposite 134 Hampden Street to Orchard Park Street.	
9 2 3				83	
02125				7 10	
Dromey Street, Dor., from 36 Brookfe Street to opposite 43 Judson Street.				02119	
Public way, from 36 Brookford Street opposite 43 Judson Street.*Private way, from opposite 19 Dromey Str				*Dudley Place, Rox., Private way, from 46 Dudley Street to northeasterly.	
(at the bend in Dromey Street) southeasterly.				9 5	
13				7 10	
1 7				02119	
3 02125				Dudley Street, Dor., Rox., Public way, from 2 Centre Street at John Eliot Square to Guild	

Street	WdPrec	Dist PWD Zip	Street	Wd	Prec Dist PWD Zip
Row and after an interval, from Washington Street to 594 Columbia Road 1 - 109, 2 - 148				10 7 3 02125	
111 - 217	7 10 02119 12 1 7				4
150 - 256, 219 - 253	10 02119 8 4 7 10			4	
255 - 305, 258 - 306)2119 8 3 7 10			02120 Duke Street Footway, Dor., Public way, from 37 Duke Street to approximately 100 fee northeasterly.	1
312 - 416, 317 - 409	02119 8 7 7			14 14 4 7	
413 - 551, 420 - 498	10)2119 8 5 7			02126 Dumas Street, Dor., Public way, from 52 Mascot Street to 50 Willowwood Street.	3
500 - 516	3)2119 8 6 7			14 13 4 7 02124	
522 - 552	3)2119 8 5 7			Dunbar Avenue, Dor., Public way, from 71 Washington Street to opposite 38 Wentworth Terrace.	l n
554 - 688	3 02119 8 5 7			17 8 4 7 02124	
555 - 687	3 02125 13 2 7			*Dunbarton Road, W.R., Private way, from 12 Cheriton Road to approximately 539 fee southeasterly.	
690 - 788	3 02125 7 10 7			20 3 6 6 02132	
691 - 781	3 02125 13 5 7			Dunboy Street, Bri., Public way, from 183 Bigelow Street to 351 Faneuil Street. 22 7	3
(Dudley Terrace, Dor., Public way, fron Dudley Street to approximately 134	3 02125 n 728			9 4 02135	-
northeasterly.	*			*Duncan Place, Dor., Private way, from 15 Duncan Street to southwesterly.	>
				15	

Street	WdPrec	Dist PWD Zip	Street	Wd	Prec Dist PWD Zip
6 3				7 02124	
3 02122				Dunmore Street, Rox., Public way, fro	
Duncan Street, Dor., Public way, from Greenwich Street to 38 Leonard Street.	9			opposite 395 Dudley Street to 10 Magazi Street.	le
15				8 7	
6 3 2				7 10	
3 02122				02119 *Dunn Street, Dor., Private way, from 1	
*Duncan Terrace, Dor., Private way, from Duncan Street to southwesterly.	31			Pleasant Street to southeasterly.	10
15				15 4	
6 3 2				3 3	
3 02122				02125 *Dunn's Terrace, Dor., Private way, from 2	
Duncklee Street, Bri., Public way, from Harriet Street to opposite 39 Madeline Street Odd				Minot Street to southeasterly.	50
	12 9			16 10	
021	4			3 7	
Even	22 11			02122	-
	9			*Dunning Way, W.R., Private way, from 4 Arborway to southeasterly.	5
021	35			11	
Dunford Street, Rox., Public way, from Cobden Street to Fenner Street.	19			8 6	
11				2 02130	
3 7 10				Dunreath Street, Rox., Public way, from Aspen Street to 230 Warren Street.	3
10 02119				12	
Dungarven Road, W.R., Public way, from Kenton Road to 74 Williams Street.	39			1 7	
11				10 02119	
7 6				Dunstable Street, Chsn., Public way, from 24 Main Street to 300 Main Street.	80
2 02130				1 - 47, 2 - 34	2 6
Dunkeld Street, Dor., Public way, from Fayston Street to 191 Quincy Street.	76			021	1 1
13				36 - 58, 49 - 59	2
1 2 3					1
02121				021	
Dunlap Street, Dor., Public way, from 5 Washington Street to 85 Whitfield Street.	27			Dunster Road, W.R., Public way, from 8 Centre Street to 122 Pond Street.	11
17 3				19 8	
4				6	

	Street	WdPrec	Dist PWD Zip	Street	Wd	Prec Dist PWD Zip
2 02130					Duval Street, Bri., Public way, from 62 Antwerp Street to opposite 56 Waverly Street	
	et, W.R., Public way, from to 11 Heldun Street.	240			and opposite 64 South Waverly Street.	
20					5	
5 6					4 02135	
6 02132					Duxbury Road, Dor., Public way, from 224	Ļ
	et, W.R., Public way, from to Barnes Street.	428			River Street to Riverdale Road.	
	to Barnes Street.				18 1	
20 17					4 7	
6 6					02126	
02132 Durham Stre	et, B.P., Public way, from 116	St			Dwight Street, B.P., Public way, from 225 Shawmut Avenue to 520 Tremont Street.	•
Botolph Str	eet to approximately 266 at the M.B.T.A. Railroad.				3	
4	at the Wild. T.A. Rainoud.				7 2	
5 7					1 02118	
1					Dwinell Street, W.R., Public way, from 15	
02115 Durland Str	eet, Bri., Public way, from	30			Addington Road to 266 Corey Street.	
	treet to approximately 200				20 17 6	
22					6 02132	
7 9					Dyer Avenue, S.B., Private way from 324	Ļ
4 02135					Athens Street to 291 West Third Street.	
	ue, W.R., Public way, from				6 3	
	reet to 4379 Washington Stree 5, 61 - 145	20			2 5	
		2 5			02127	
		6 131			*Dyer Court, Dor., Private way, from 17 Capen Street to southwesterly.	,
153 - 21	3	20 9			17	
		5 6			10 4	
		131			7 02124	
Cambridge S	t , Bri., Public way, from treet to 116 North Beacon Str	eet.			Dyer Street, Dor., Public way, from 28 Capen	
Odd		21 6			Street to 47 Evans Street. Note; there is a branch to Dyer Street, from	
		9 4			10 Dyer Street to Ufford Street (this is part of the Public way).	İ
Even	02	135 22			17	
		6 9			7 4	
	02	4 135			7 02124	



Street

Street	WdPrec	Dist PWD Zip	Street	Wd	Prec Dist PWD Zip
E Street, S.B., Public way, from Fargo to 190 Old Colony Avenue. 147 - 191, 152 - 192	Street			*Earl Street, S.B., Private way, from opposite 163 Old Colony Avenue to 141 West Ninth	e 1
	5 2 5 02127 6 2			Street. 7 5 2 5 02127	
223 - 361, 280 - 372	2 5 02127 6 3			Earnshaw Street, W.R., Public way, from 32 Miami Avenue to approximately 187 fee southeasterly.	
363 - 449	2 5 02127 6 4			20 16 6 02132	
380 - 448	2 5 02127 6 1			East Street, B.P., Public way, from betweer 695 and 711 Atlantic Avenue to between 60 and 86 South Street.	1
450 - 582	2 5 02127 6 1			3 8 2 1 02111	
451 - 575	2 5 02210 6 4			East Street, Dor., Public way, from 34 Adams Street to 1259 Dorchester Avenue.	5
	2 5 02210			4 3 3 02122	
Eagle Square, E.B., at the junction of C Street and East Eagle Street.	helsea			*East Street Place, B.P., Private way, from 9 East Street to southwesterly.)
1 9 1 9 02128				3 8 2 1 02111	
Eagle Street, W.R., from 82 Maplewood to southwest of Willet Street. Public way, from 82 Maplewood Str- Willet Street.	eet to			East Berkeley Street, B.P., Public way, from between 275 and 363 Albany Street to between 494 and 512 Tremont Street. 1 - 273)
*Private way, from Willet Stree southwesterly.	et to				2 I
20 10 6 6 02132				02118 2 - 68	5 1 2 1
Earhardt Road, W.R., Private way, fro Clarendon Park to southeasterly.	om 60			02118 72 - 284	3 3
18 9 5 6				02118	
02131					

Street	WdPrec	Dist PWD Zip	Street	Wd	Prec Dist PWD Zip
East Boston Expressway, E.B., from Porta Street near Havre Street to the William I McClellan Highway at Chaucer Street. Note; there is a branch to the East Bosto Expressway, from the East Bosto Expressway to the Logan Internationa Airport. Note; this expressway, is under the card control and custody of the MassDOT.	F. n n al			Avenue and Washington Stre northeasterly. Note; these gardenz, are under th control and custody of the B.H.A. 8 1 2 1 02118	
1 5 1 9 02128				East Brookline Street, B.P., Public wa 609 Albany Street to opposite Washington Street. Odd	
East Boundary Road, H.P., W.R., from nea and opposite 4635 Washington Street throug the Stony Brook Reservation to Ennekin Parkway. Note; this is a park road, under the card control and custody of the D.C.R.	h g			Even	2 1 02118 8 1 2 1
18 11/12 5 6				Eastburn Footway, Bri., Public way, f Dighton Street to 14 Eastburn Street.	02118 rom 45
02131 Eastbourne Street, W.R., Public way, from 744 West Roxbury Parkway to approximatel 477 feet northeast of 236 Beech Street.				22 9 9 4 02135	
20 9 5 2 02131				Eastburn Place, Bri., Private way, fr Eastburn Street to 41 Mt. Vernon Stree Note; there is a branch to Eastburn from 6 Eastburn Place to northeasterly.	t. Place,
,	0 6 4 2			22 9 9 4 02135	
0212 604 - 752, 613 - 751	5 7 6 5 2			Eastburn Street, Bri., Public way, fi Mt. Vernon Street to 424 Washington S	
0212	5			9 9 4 02135	
0212	5 7 6 8			Eastburn Terrace, Bri., Private way, f Eastburn Street to southeasterly.	rom 24
0212 871 - 969, 928 - 970	6 9			9 4 02135 East Canton Street, B.P., Public wa	
	у,			595 Albany Street to 660 Harrison Ave 8 1 2	nuc.

Street	WdPrec	Dist PWD Zip	Street	Wd	Pre
1 02118				East Eighth Street, S.B., Public 1780 Columbia Road to 232	
East Concord Street, B.P., from Biosqu Drive to 1638 Washington Street. Public way, from 1638 Washington Street 715 Albany Street.				Street. 224 - 288, 225 - 289	7 5 2
 *Private way, from opposite 715 Albany Str to Biosquare Drive. 	eet			293 - 307	5 02127 7
8 2 2 1 02118				294 - 374, 313 - 367	6 2 5 02127 7 4
East Cottage Street, Dor., Public way, fr 949 Dorchester Avenue to 554A Dud					2 5 02127
Street. 1 - 59, 2 - 40	8 5 7			376 - 500, 381 - 499	7 3 2
42 - 56	3			501 - 643, 502 - 658	5 02127 7 2
62 - 98, 63 - 187	7 3 125 7			660 - 788, 661 - 769	2 5 02127 7
	10 7 3				1 2 5 02127
021 104 - 238, 193 - 221	125 7 9 2 3			Eastern Avenue, B.P., Public v opposite 266 Commercial approximately 407 feet southeaster	Street to
021				3 1 1 1 02109	
021 247 - 279, 252 - 280				East Fifth Street, S.B., Public way Farragut Road to 64 G Street. 390 - 446, 391 - 477	7 3
021 East Dedham Street, B.P., Public way, fr between 540 and 587 Albany Street between 642 and 660 Harrison Avenue.	om			480 - 676, 501 - 673	2 5 02127 6 6 2
8 1 2 1 02118				675 - 779, 680 - 778	5 02127 6 8 2
East Eagle Street, E.B., Public way, from ⁴ Chelsea Street to 48 Putnam Street.	460			780 - 880, 781 - 879	5 02127 6 9
1 9 1 9					2 5 02127
02128					

Street	WdPrec Dist l	PWD Zip	Street	Wd	Prec Dist PWD Zip
East First Street, S.B., Public way, Farragut Road to 370 West First Street.	from			02	5 127
464 - 598, 465 - 599	6				
	5			East India Row, B.P., Public way, fi	
	2			Atlantic Avenue between and opposite Br	
	5			Street and India Street to Milk Street oppo	osite
	02127			Old Atlantic Avenue.	
603 - 895, 620 - 936	6			2	
	7			3	
	2			6	
	5			1	
	02127			02110	
From Farragut Road to P Street, O				02110	
	9			Eastland Road, W.R., Public way, from	16
	2			Bourne Street to 114 Bourne Street.	
	5				
	02127			19	
From Dorchester Street to West Street.	6			7	
Sileet.	4			6	
	2			2	
	5			02130	
	02127			East Lenox Street, B.P., Rox., Public v	vay,
				from 21 Fellows Street to between 1854	
East Fourth Street, S.B., Public way				1888 Washington Street.	
124 Dorchester Street to approximate					
feet east of I Street and after an interval				8	
a point approximately 269 feet west	of K			3	
Street to 85 Farragut Road. 463 - 491	7			7	
403 - 491	7 4			10	
	2			02118	
	5			*East Main Street, W.R., Private way, f	rom.
	02127			Austin Street to Kingbird Road.	loin
464 - 616	6			Austin Street to Kingonu Road.	
	4			14	
	2			9	
	5			4	
	02127			7	
493 - 595	7			02124	
	3			Eastman Street, Dor., Public way, from	664
	2 5			Columbia Road to 34 Elder Street.	001
	02127				
601 - 727	6			7	
	6			10	
	2			7	
	5			3	
	02127			02125	
622 - 728	6			Eastmont Road, H.P., Public way, from	53
	5			Dietz Road to opposite 53 Leighton Road.	
	2 5				
	02127			18	
729 - 763, 730 - 764	6			19	
12) 103, 130 101	7			5	
	2			8	
	5			02136	
	02127			East Newton Street, B.P., from Biosqu	iare
765 - 853, 766 - 854	6			Drive to 1562 Washington Street.	
	8			Public way, from 1562 Washington Stree	t to
	2			635 Albany Street.	
	5			*Private way, from opposite 635 Albany St	reet
	02127			to Biosquare Drive.	
855 - 941, 858 - 940	6 9			-	
	2			8	
	-			2	
				2	

Street	WdPrec	Dist PWD Zip	Street	Wd	Prec Dist PWD Zip
1 02118				399 - 455, 400 - 480	7 3
East Ninth Street, S.B., Public way, fror Dorchester Street to Mercer Street bet East Eighth Street and Reverend Richa Burke Street.	ween rd A.			480 ½ - 620, 481 - 617	2 5 02127 7 2
	7 5 2 5 02127			632 - 678	2 5 02127 6 6
265 - 301	7 6 2 5 02127			633 - 809	2 5 02127 7 1
Easton Avenue, H.P., Public way, fro Dana Avenue to approximately 650 southwesterly.	m 61 feet			680 - 776	2 5 02127 6
18 18 5 8 02136				778 - 830	8 2 5 02127 6
Easton Street, Bri., Public way, fror Franklin Street to 263 North Harvard Str					9 2 5 02127
22 1 9 4 02124				East Sixth Street, S.B., Public way, Farragut Road near Columbia Road to Street. 409 - 479, 418 - 470	
02134 East Pier Drive, E.B., Private way, Lewis Street to Piers Park Lane. Note; this drive, is under the care, contro- custody of the M.P.A.					3 2 5 02127 7
1 3 1 9					2 2 5 02127 6
02128 East Second Street, S.B., Public way, opposite 11 Dorchester Street to 23 M and after an interval, from 40 N Street	Street				6 2 5 02127
Farragut Road. 501 - 687, 502 - 688	6 5 2 5			682 - 778, 685 - 770	6 8 2 5 02127
(701 - 899, 706 - 900	02127 6 7 2 5			780 - 900, 781 - 885	6 9 2 5 02127
(908 - 950, 909 - 949	02127 6 9 2			East Springfield Street, B.P., Public from near 817 Harrison Avenue to Washington Street.	
(East Seventh Street, S.B., Public way, 1812 Columbia Road to 108 G Street.	5)2127 from			8 2 2	

	Street	WdPrec	Dist PWD Zip	Street	Wd	Prec Dist PWD Zip
1 02118					15 3/4	
700 and 710	on Street, B.P., from betw Albany Street to Biosqu				3 3 02122	
Drive. 8 2 2 1 02118					 Eatonia Street, Bri., from 316 North Harvard Street to opposite 27 West Sorrento Street. Public way, from of opposite 27 West Sorrento Street to approximately 180 fee southwesterly. Private way, from 316 North Harvard Street to northeasterly. 	t
Dorchester Str	reet, S.B., Public way, from eet to 45 M Street and after 56 N Street to 47 Farra	an			22 1 9	
401 - 441	, 402 - 422	6 4 2			4 02134	
428 612	, 463 - 611 02	1 127			Eden Street, Chsn., Public way, from opposite 338 Main Street to 74 Russell Street.	
428 - 012		6 5 2 1 127			2 6 1 1	
613 - 807	, 614 - 810	6 7 2 1			02129 Edgar Street, Rox., Public way, from opposite 20 Annunciation Road to 520 Parker Street.	,
816 - 860	, 819 - 859	127 6 9 2 1			4 9 7 10 02120	
	02 uit, W.R., Public way, from to opposite 68 Laurie Aven	19			Edgebrook Road, W.R., Public way, from 10 Bonad Road to 165 Russett Road.)
20 16 6 6 02132					20 19 6 6 02132	
Eastwood Cou	rt, W.R., Private way, from suit to southwesterly.	23			Edge Hill Street, Rox., Public way, from 18 Gay Head Street to 62 Round Hill Street.	3
20 16 6 6 02132					10 6 6 2 02130	
*Eastwood Pla	ace, W.R., Private way, from cuit to approximately 212				Edgemere Road, W.R., Public way, from 5140Washington Street to approximately 90 feesoutheast of 5 Willers Street.1 - 95, 2 - 10220	t)
20 16 6 6 02132					6 6 02132 110 - 154 18 23	
Eaton Square,	Dor., at the junction of Ada in Street and Church Street.	ms			02132	5

Street	WdPrec Dist PWD	Zip Street	Wd	Prec Dist PWD Zip
Edgemont Street, W.R., Public wa Ainsworth Street to 1021 South St			Edgewood Street, Rox., Public way Blue Hill Avenue to 344 Warren Str 12	
20 7 6			7 10 02119	7
6 02131			Edinboro Street, B.P., Public way Beach Street to between 83 and 1	
*Edgerly Place, B.P., Private opposite 39 Winchester southeasterly.	way, from Street to		Street. 3 8	
5 1 2			2 1 02111	
1 02116	6 17		Edison Green, Dor., Public way, from 905 and 921 Dorchester Avenue to Street.	
Edgerly Road, Rox., Public way Haviland Street to opposite 14 Avenue.	Westland		Odd	7 9 2
Note; there is a portion of t Edgerly Road location remainin Burbank Street to approximate	g, from 49		_	3 02125
northeasterly, this portion is still a 1 - 65, 2 - 44			Even	13 7 3
	8 10			3 02125
48 - 64	02115 4 5		Edith Street, H.P., Public way, Beacon Street to 854 Metropolitan A	
	7 10 02115		18 16 5	
Edgewater Drive, Dor., H.P., from Street to 51 Mattakeeset Street. Public way, from 540 River St			8 02136 Edna Road, Dor., Public way, from 6	62 Granita
Mattakeeset Street. Private way, from 51 Mattakeese southwesterly.			Avenue to approximately 3 northwesterly.	350 feet
18 1			16 11 3	
4 8 02126			7 02124	
Edgeway Terrace, H.P., W.R., F from 71 Dale Street to approxim			Edson Street, Dor., Public way, fror 53 Milton Avenue to 142 Norfolk St Odd	
feet southwesterly. Note; this terrace, is a public footw	/ay.			7 4 7
18 12 5 8			Even	02124 17 8 4
02131 *Edgewood Park, Rox., Private	way, from			7 02124
opposite 3 Edgewood Street to nor			Edson Street, H.P., Public way, Norton Street to approximately southwest of 88 Chesterfield Street.	179 feet
4 7 10			1 - 11, 6 - 18	18 19 5
02119				

Street	WdPrec	Dist PWD Zip	Street		Wd	Prec Dist PWD Zip
27 - 31	8 02136 18 20 5 8			4 6 2 02130 Egremont Roa	1d, Bri., Public way, from	
*Edson Terrace, H.P., Private way, fi Edson Street to approximately 9	02136 rom 11			opposite 44 Washington Str 21 12	Cummings Road to 30	
northwesterly. 18 19 5				9 4 02146		
8 02136				"Egret Way, W Road to West M	R., Private way, from Deering fain Street.	
Edward Everett Square, Dor., at the j of Boston Street, Columbia Road Cottage Street and Massachusetts Aver 7	l, East			14 8 4 7 02126		
9/10 2/7 3 02125				Eighth Street,	Chsn., Public way, from near nue to approximately 240 feet agship Avenue.	
Edwardson Street, H.P., Public way near 92 Ayles Road to 283 Wood Aven 18				2 2 1 1		
15 5 8 02136				02129 Eileen Circle, Heath Street to	Rox., Private way, from 285 northeasterly.	
Edwin Street, Dor., Public way, from Dorchester Avenue to opposite 66 Street.	n 1818 Florida			10 8 8 10		
16 6 3 7 02124					, Dor., Private way, from 294 to northwesterly.	
Egan Way, Bri., Public way, from 19 Road to opposite 31 Oakland Street.	Malbert			15 3 3 3		
22 10 9 4 02135					ox., Public way, from opposite Street to between and opposite boldt Avenue.	
Egleston Square, Rox., at the junc Atherton Street, Columbus Avenu Washington Street.				12 6 7		
11 4/5 6/7 2					, E.B., Private way, from 18	
02119 Egleston Street, W.R., Public way, fr	om 200			Chelsea Street 1	to 23 Meridian Street.	
Boylston Street to 100 School Street.	Jin 200			4 1		
11						

Street	WdPrec	Dist PWD Zip	Street	Wd	Prec Dist PWD Zip
9 02128				and North Beacon Street to 225 Par Street.	sons
Elder Street, Dor., Public w Columbia Road to 8 Humphrey				22	
Columbia Road to 6 Humphrey	s succi.			11 9	
7				4	
10 7				02135	
3				Elene Street, Dor., from 19 Alabama Stre	eet to
02125 Eldon Street, Dor., Public way,				the New Cavalry Cemetery. Public way, from 19 Alabama Stree opposite 3 Wabash Street.	t to
4 Rosseter Street to 198 Washir	igton Street.			*Private way, from opposite 3 Wabash S	treet
14 4				to the New Calvary Cemetery.	
4				18 3	
3 02121				5	
Eldon Street, W.R., Private	way from 15			7	
Robken Road to Selwyn S Hazelmere Road and Robken R	treet between			02126	
20				Elgin Street, W.R., Public way, from	
1				Centre Street to approximately 140 northwest of Hillcrest Street at the M.B	feet T A
5 6				Railroad.	
02131				20	
Eldora Street, Rox., Public w	vay, from 162			5	
Hillside Street to 8 Sunset Street				6 6	
10				02132	
4				Elinor Road, W.R., Private way, from	n 62
8 10				Grove Street to northeasterly. Odd	20
02120				Odd	20
Eldridge Road, W.R., Public v					6
Hyde Park Avenue to oppose Street.	site 70 Patten			0	6 2132
1 - 9, 2 - 68	19			Even	20
	7 6				5 5
	2				6
11 65	02130				2132
11 - 65	19 12 6			Eliot Place, B.P., Private way, from 71 S Street to northeasterly.	tuart
	2			3	
	02130			8	
Eleanor Street, Bri., Public w Cambridge Street to opposite				2	
Street.	38 Ridgemont			02116	
Odd	21 9			*Eliot Place, W.R., Private way, from 39	Eliot
	9			Street to northeasterly.	
	4			19	
Even	02134 21			8	
	6			6	
	9 4			2 02130	
	02134			Eliot Square, Rox.	
Electric Avenue, Bri., Publi				Note; see John Eliot Square.	
Goodenough Street between					

Street	WdPrec Dist PWD Zip	Street	Wd	Prec Dist PWD Zip
Eliot Street, B.P., Public way, from Columbus Avenue to Park Plaice.	4		5 8 02136	
5 1 2 1 02116			*Ellerton Road, W.R., Private way, from Cheriton Road to approximately 306 southwesterly at the Cemetery.	
Eliot Street, W.R., Public way, from 7 Centre Street to Pond Street betwe Burroughs Street and Dunster Road.			20 3 6 6	
19 8 6 2			02132 *Ellery Court, S.B., Private way from Ellery Street to northeasterly.	40
02130 *Eliot Terrace, Rox., Private way, from Centre Street to southeasterly.	. 4		7 6 2 5	
9 5 7 10			02127 Ellery Street, S.B., from 25 Boston Stree approximately 153 feet north of 29 Dec Street.	xter
02119 Elizabeth Street, Dor., from 472 Norfo Street to the M.B.T.A. Railroad. Public way, from 472 Norfolk Street to Astoria Street.			 Public way, from 25 Boston Street to 29 Des Street. *Private way, from 29 Dexter Street approximately 153 feet northerly. 	
*Private way, from 50 Astoria Street to t M.B.T.A. Railroad.	ihe 18 2		7 6 2 5 02127	
021 Even	14 5 4 7		Ellet Street, Dor., Public way, from Adams Street to approximately 95 a northeasterly and after an interval, from point approximately 91 feet southwest 1345 Dorchester Avenue to 1345 Dorches Avenue.	feet n a of
021 *Elkins Street, S.B., Private way, from 72 Street to Summer Street between East Fi Street and Power House Street.	К		15 9 3 3	
6 5 2 5 02127			02122 Ellington Street, Dor., Public way, from Blue Hill Avenue to near 15 Greenwy Street. 1 - 61, 2 - 60	00d 14
Elko Street, Bri., Public way, from 7 Cambridge Street to 10 Sparhawk Street.	47			3 4 3
22 3 9 4 02135			64 - 152, 65 - 143	121 14 6 4 3 121
Ellard Road, H.P., Public way, from betwee 64 and 76 Ayles Road to 253 Wood Avenue			Ellingwood Street, Rox., Public way, from Estey Street to northwesterly.	n 4
18 15			10 8	

	Street	WdPrec	Dist PWD Zip	Street	Wd	Prec Dist PWD Zip
8 10 02120					43 - 125, 76 - 130	02129 2
Ellis Street, Road to 153	H.P., Public way, from 24 Hi 39 River Street.	llis				4 1 1
18 19 5 8 02136					Elm Street, Dor., Public way, from Street to approximately 276 feet 9 Ashland Street at the M.B.T.A.	southwest of
	Rox., Public way, from opposion or Street to opposite 1 reet.				16 2 3 7	
11 2 7 10 02119					02122 Elm Street, H.P., Public way Arlington Street to 67 West Street Odd	t. 18 15
	nue, Dor., Public way, from 1 pulevard to 1162 Morton Street.	01			F	5 8 02136
17 12 3 7 02126					Even	18 14 5 8 02136
	reet, W.R., Public way, from 4 eet to approximately 320 f				Elm Street, W.R., Public way, from Street to opposite 93 Sedgwick St 1 - 73, 2 - 96	
20 17 6 6 02132					83 - 95	2 02130 19 9 6
	Street, Dor., Public way, fr 26 and 1342 Dorchester Avenue Street.					2 02130
15 6					Elmdale Street, Dor., Public wa Adams Street to 72 King Street.	iy, from 416
3 3 02122					16 5 3 7 02122	
to 7 Putnam Public way approximate	, from 7 Putnam Street ely 214 feet northeasterly.	to			Elmer Road, Dor., Public way Adams Street to 10 Carruth Street	
*Private wa to 20 Adam 2	y, from the end of the public w s Street.	vay			16 8 3 7	
1 1 1 02129					02124 Elm Hill Avenue, Rox., Public w Seaver Street to 545 Warren Stree 1 - 81	
	Chsn., Public way, from 69 H ar 256 Medford Street. 2 - 74	igh 2 5 1			1 - 01	12 9 7 10 02121
		1				

Street	WdPrec	Dist PWD Zip	Street	Wd	F
2 - 76	12 2 7 10			2 4 3 02121	
78 - 124, 85 - 129	121 12 7 7 10 121			Elmore Street, Rox., Public way, from Walnut Avenue to 2806 Washington Stre 1 - 59	
 Elm Hill Entrance, W.R., from opposite Seaver Street at Elm Hill Avenue to Old 7 Road (within Franklin Park). Note; this entrance, into Franklin Park under the care, control and custody of Boston Parks and Recreation Department. 	Trail c, is			2 - 22	02119 11 2 7 10 02119
12 7 7 3 02121					12 3 7 10 02119
Elm Hill Park, Rox., Public way, from Warren Street to approximately 505 southeasterly.				Elmwood Street, Rox., Public way, fr Malcolm X Boulevard to 291 Roxbury S Odd	treet. 9 5 7
12 2 7 10 02121				Even	10 02120 9 4 7 10
Elmhurst Street , Dor., Public way, from Norfolk Street to 108 Southern Avenue.	103			Elton Street, Dor., Public way, from	02120 1078
17 5 4 7 02124 Elmira Street, Bri., Public way, from	274			Dorchester Avenue to 22 Sagamore Stree 13 9 3 02125	×t.
Market Street to 68 Murdock Street. Odd	22 3 9			Elven Road, W.R., Public way, from nea Brookway Road to 3952 Washington Str	
02 Even	4 135 22 6 9			19 11 5 2 02131	
02 Elm Lawn, Dor., Public way, from oppo 291 Centre Street to approximately 237 northeasterly.				Elwell Road, W.R., Public way, from nea Allandale Street to approximately 308 northwesterly. 19 2	
16 4 3 7				6 2 02130 Elwyn Road, Dor., Public way, from 525	5 Park
02122 Elmont Street, Dor., Public way, from Vassar Street to 7 Waterlow Street.	30			Street to approximately 103 feet northw 41 Kenberma Road.	
14				17 1	

Prec Dist PWD Zip

Street	WdPrec	Dist PWD Zip	Street	Wd	Prec Dist PWD Zip
4 3				Emerson Street, S.B., Public way, Dorchester Street to 99 M Street.	
02124 Ely Road, Dor., Public way, from opposite	19			1 - 117	6 4 2
Frederika Street to Kenmare Road.					5 02127
16 11 3 7 02124				2 - 212, 133 - 199	6 5 2 5
Embankment Road, B.P., from 100 Bead Street to 160 Charles Street. Note; this is a park road, under the ca				225 - 275, 234 - 324	02127 6 7 2 5
control and custody of the D.C.R. Note; the portion of Embankment Road, fronear 96 Beacon Street to 165 Mt. Verr Street, was name changed to David G. Mu, Way.	ion			281 - 323	02127 6 6 2 5
5 5 8 1				*Emery Road, Bri., Private way, f Cambridge Street to near 32 Rugg Ro	
02114 Embassy Road, Bri., Public way, from 1 Chestnut Hill Avenue to opposite 5 Chisw Terrace.				22 2 9 4 02134	
22 9 9 4 02135				Emmet Place, E.B., Private way, Everett Street to 37 Everett Street.	from 17
Emelia Terrace, W.R., Public way, fropposite 103 Willow Street to approximat 250 feet southwesterly.				3 1 9 02128	
20 18 6				*Emmet Street, H.P., Private way, Hale Street to northwesterly.	from 30
6 02132 Emerald Court, B.P., Public way, fro	om			18 12 5	
Shawmut Avenue between East Berke Street and Millicent Way to approximate 350 feet northwesterly and northeasterly.	ley			8 02136 Emmet Street, S.B., Public way, fi East Second Street to 524 East Third	
5 1 2 1				6 5 2	
02118 Emerson Place, B.P., Private way, fro Blossom Street to northerly.	om			5 02127	6 20
Note; this place, is not for public use.				Emmons Street, E.B., Public way, Chelsea Street to 75 Paris Street.	110111 28
3 5 8				1 4	
8 1 02114				1 9 02128	

Street	WdPrec	Dist PWD Zip	Street	Wd	Р
Emmonsdale Road, W.R., Public way, 34 Linnet Street to 81 Martin Street. 1 - 39, 2 - 66	from 20 14			Enfield Street, W.R., Public way, from 9 Robinwood Avenue to 47 Spring Pa Avenue.	
43 - 87, 66 - 86	6 6 2132 20 10			19 4 6 2 02130	
0. Empire Street, Bri., from 5 Hooker Stre approximately 271 feet northeast of N Harvard Street. Public way, from near 510 Lincoln Stre approximately 271 feet northeast of N Harvard Street. *Private way, from 5 Hooker Street to 510 Lincoln Street.	North et to North			021: 101 - 117, 116 - 140	nd he 21 14 9 4
22 1 9 4 02134				0212	9 4
Emrose Terrace, Dor., Public way, from Magnolia Street to approximately 190 northwesterly. 13 4 7 3 02125				021: Enneking Parkway, H.P., W.R., from & Gordon Avenue through the Stony Broc Reservation to Washington Street opposite La Grange Street and also to opposite 46: Washington Street at the West Roxbu Parkway. Note; this is a park road, under the car	82 ok 2 35 ry
*Endicott Court, B.P., Private way, from Endicott Street to southwesterly.	178			control and custody of the D.C.R. 18 19 5 8 02136	
02113 Endicott Street, B.P., Public way, from Causeway Street to near 28 Cross Street. 1 - 67, 2 - 50	283 3 1			Ennis Road, W.R., Public way, from 26 Sch Street to approximately 370 feet southwester 11 7 02119	
52 - 220, 73 - 225	1 1 2113 3 4 1 1 2113			Enterprise Street, Dor., Public way, from 19 Boston Street to 79 Clapp Street. 7 8 2 3)5
*Endicott Terrace, Dor., Private way, 1653 Dorchester Avenue to northwesterly				02125 Epping Street, Dor., Public way, from 2 Norfolk Street to opposite 622 Washingto Street.	
3 3				17	

02122

Wd

17 8

Street	WdPrec Dist PWD Zip	Street	Wd	Prec Dist PWD Zip
7 02124				8 02136
Eric Road, Bri., Public way, from Adamson Street to 274 Lincoln Street.	65		33 - 49, 34 - 50	18 19 5
22 2				8 02136
9 4 02134			Ernst Street, Rox., Public way, from be 60 and 70 Bragdon Street to 61 West W Park.	
Ericsson Street, Dor., Public way, fro opposite 74 Lawley Street to 192 Waln Street.			11 4 6	
16 10			10 02119	
3 7 02122			Errol Street, Dor., Private way, fron Harvard Street to 39 Westmore Road.	1 606
*Erie Place, W.R., Private way, from School Street to southwesterly.	70		14 8 4 7 02126	
5 7 2 02119			Eskridge Street, Dor., Private way, fro Maryknoll Street to northwest of 28 Fro Street.	
Erie Street, Dor., Public way, from near Glenway Street to 181 Washington Street.			18 1	
1 - 23	14 4 4		4 7 02126	
021	3 21 14 2		Esmond Street, Dor., Public way, from Blue Hill Avenue to 183 Harvard Street.	n 750
021	4 3		14 7 4	
	14 7		3 02121	
021			Essex Street, B.P., Public way, from nea Atlantic Avenue to 622 Washington Stre	
93 - 143 021	14 3 4 3 21		3 8 2 1 02111	
Erie Street, H.P., Private way, from betwe and opposite 490 and 570 Truman Parkway between and opposite 490 and 570 Trum Parkway.	to		Essex Street, Chsn., Public way, from Main Street to Rutherford Avenue be Baldwin Street and West School Street.	
18 16 5			2 6 1 1	
8 02136			02129	
Ernest Avenue , H.P., Public way, from 19 River Street to 2 West Milton Street.			Estabrook Road, Rox., Public way, Dewitt Drive between Ruggles Street an Shawmut Avenue to 759 Shawmut Avenue	d 759
	18 20 5		9	

	Street	WdPrec	Dist PWD Zip	Street	Wd	Pr	ec Dist PWD Zip
5 7 10 02120					1 - 87, 2 - 88	22 6 9 4	
	et, Dor., Public way, from betweet, Dor., Public way, from betweet to 607 Mor				93 - 107, 94 - 108	02135 22 3 9 4	
14 11 4 7 02126					Euclid Street, Dor., Public way, f Washington Street to opposite 31 W Street.	02135 From 659	
	nue, Dor., Private way, from eet to northeasterly.	50			17 8		
15 1					4 7 02124		
3 3 02121					Euclid Street, H.P., Private way, Poydras to Neponset River Reservation		
Fisher Aver	t, Rox., Public way, from 1 nue to 103 Lawn Street.	70			18 5 5		
10 8 8					8 02126 Eugene Circle, Rox., Private wa	av. from	
10 02120	id, W.R., Public way, from	3			between 251 and 283 Heath S northeasterly.		
Greaton R	oad to approximately 165 f 25 Russett Road.				10 8 8		
20 7 6					10 02130	from 250	
6 02132					Eugenia Road, W.R., Public way, # Beech Street to 181 Walworth Street.		
Centre Stre	eet, Rox., Public way, from 2 et to opposite 47 Priesing Street				20 9 5 6		
10 7 7					02131		
10 02130					Eulita Terrace, Bri., Public way, f Union Street near 56 Chestnut Hill A opposite 56 Winship Street.		
Augustus A Public way	et, W.R., from opposite 1 venue to southeasterly , from opposite 121 Augus approximately 70 feet southeast	tus			22 3 9 4		
*Private wa	y, from the end of the public v	vay			02135		
to southeast 18 10	erly.				Eunice Street, Dor., Public way, f Bowdoin Street to approximately northwesterly.		
5 6 02131					15 2 4		
	Bri., Public way, from 156 No.				3 02122		
	reet to approximately 208 f f Elmira Street.	eet			Eustis Square, Rox.		

Street	WdPrec Dist PWD Zij	p Street	Wd	Prec Dist PWD Zip
Note; see Governor Eustis Square.			21	
Eustis Street, Rox., Public way, fror	n 24		12 9	
Magazine Street to 2128 Washington Street	eet.		4	
1 - 111, 2 - 100	8 4		02146	
	7		Evans Street, Dor., Public way, fro	om 83
ſ	10 02119		Milton Avenue to 884 Morton Street. 1 - 67	17
116 - 306, 117 - 173	8		1-07	7
	3			4
	7 10			7 02124
	02119		2 - 130, 71 - 137	17
185 - 305	8 7			10 4
	7			7
	10			02124
	02119		Evans Way, Rox., from near 230 Fen	way to
Euston Path , Bri., Private way, from Euston Road to 93 Nottinghill Road.	n 38		near 555 Huntington Avenue. Note; this is a park road, under th	e care
Euston Roud to 95 Rounighin Roud.			control and custody of the Boston Par	
21 11			Recreation Department.	
9			4	
4			10	
02135			8 10	
Euston Road, Bri., Public way, from			02115	
Commonwealth Avenue to 108 Washin Street.	ligion		Evelyn Street, Dor., Public way, fron	n 1282
1 - 85, 2 - 100	21		Blue Hill Avenue to 529 Norfolk Street	
	11 9		Odd	18 2
	4			4
91 - 99	2135 21			7 02126
91 - 99	10		Even	14
	9			14
C	4)2135			4 7
Eutaw Street, E.B., Public way, from bet				02126
315 and 327 Border Street to 85 White S			Everdean Street, Dor., Public way, fro	om 333
1 - 99, 2 - 98	1 7		Freeport Street to 110 Victory Road.	
	1		16	
	9		2	
100 - 124, 101 - 145	02128 1		3 7	
	8		02122	
	1		Everett Avenue, Dor., Public way, fr	om 26
C	2128		Jerome Street to 75 Stoughton Street.	12
Evandale Terrace, Dor., Public way, fron	n 257		Odd	13 5
Savin Hill Avenue to approximately 285				7
northeasterly.				7 02125
13			Even	13
10 3				6 3
3				3 7
02125				02125
Evans Road, Bri., Public way, from 63 C	Corey		*Everett Court, E.B., Private way, fro	om 248
Road to the Boston and Brookline Bound Line.	ndary		Everett Street to northeasterly.	
			,	
			1	

Street	WdPrec Dist PWD Zip	Street	Wd Prec Dist PWD Zip
1 1 9 02128		22 1 9 4	
*Everett Place, E.B., Private w Everett Street to northeasterly.	ay, from 240	02135 From Soldiers Even.	s Field Road to Western Avenue,
1 1 1		22 5 9	
9 02128		4 02135	
*Everett Square, Bri., Private westford Street to northeasterly.	vay, from 38		eet, Dor., Public way, from Mill Street to opposite 17 Park
22 2		16	
9		23	
4 02134		7	
Everett Square, Dor.		02122	
Note; see Edward Everett Square			et, E.B., Public way, from 17 et to 81 Orleans Street.
Everett Square, H.P., at Fairmount Avenue, Central Aven		1 - 59	1 3
Street.			1
18			9 02128
13/18		2 - 150	1
5 8			2 1
02136			9 02128
Everett Street, Bri., Public w North Beacon Street to 1200 S Road.		61 - 265	5, 152 - 264 1
Note; there is a portion of E from near 33 Everett Street, that			9
with the other portion of Evere	tt Street (the	E44 Stars	02128
portion of Everett Street that a Massachusetts Turnpike) an	d ends at		et, H.P., Public way, from 26 nue to 1220 Hyde Park Avenue.
Braintree Street. It is also the sa on the northerly side of the M		18	
Turnpike. This portion of Evere runs parallel, with the other porti		13 5	
Street (the portion of Everett Str	eet that goes	8	
over the Massachusetts Turnpil from near 171 Everett Street to		02136	
Street. Note; the portion of Everett Stre Soldiers Field Road to 293 Wes	et, from 1200	Carolina Ave	et, W.R., Public way, from 142 enue and Williams Street to Elm Seaverns Avenue.
is under the care, control and c D.C.R.	ustody of the	19	
1 - 287, 140 - 286	22	6	
	2 9	2	
	4	02130	
2 - 128	02134 22 5 9		treet, Rox., Public way, from 99 246 South Huntington Avenue. 10 8
	4		8
From Soldiers Field Road to Wes	02135 tern Avenue,		2 02130
Odd.		Even	10
			9

Street	WdPrec Dist PWD Z	Zip Street	Wd	Prec Dist PWD Zip
Street Everton Street, Dor., Public way, fr Geneva Avenue to 92 Olney Street. 15 2 4 3 02121 *Ewer Street, S.B., Private way, fr	6 2 02130 rom 280	Zip Street	Wd 5 7 8 1 02116 Exeter Street, B.P., from Back Str Dartmouth Street and Fairfield S Huntington Avenue. Public way, from 282 Beacon S Huntington Avenue. *Private way, from Back Stree Dartmouth Street and Fairfield S	eet between Street to 51 Street to 51 et between
Damrell Street to 135 West Ninth Stre 7 5 2 5 02127			Dartmouth Street and Fairfield S Beacon Street. 1 - 29 2 - 44	5 8 8 1 02116 5
Exchange Place, B.P., Public way, Congress Street to Kilby Street betwee Street and Water Street.			45 - 101, 46 - 102	7 8 1 02116 4 2 2 1 02116
Exeter Plaza, B.P., at the junction of I Street and Exeter Street.	Boylston			



Street

Street	WdPrec Dist PWD Zip	Street	Wd	Prec Dist PWD Zip
F Street, S.B., Public way, from 200 Eighth Street to 361 West First Street. 1-75	7		3 7 02124	
	5 2 5		Fairfield Place, B.P., Private way, from Harris Street to northeasterly.	10
2-38	02127 6 2 2 5		3 1 1 1	
46-184	02127 6 3 2 5		02109 Fairfield Street, B.P., from Back St between Exeter Street and Gloucester St to 795 Boylston Street. Public way, from 332 Beacon Street to	reet
77-111	02127 7 4 2 5		 *Private way, from Back Street betw Exeter Street and Gloucester Street to Beacon Street. 	veen
115-221, 186-222	02127 6 4 2 5 02127		5 8 8 1 02116	
Fabyan Street, Dor., Public way, from Blue Hill Avenue to 400 Harvard Street	n 1029		Fairland Street, Rox., Public way, from Moreland Street to opposite 94 Mt. Plea Avenue.	a 66 sant
14 11 4 7 02124			1 - 15 02	8 4 7 3 2119
*Factory Street, H.P., Private way, from Hyde Park Avenue to the M.B.T.A. Rai			2 - 30	8 7 7 3
18 18 5 8 02136			19 - 37	2119 12 1 7 3
Fairbanks Street, Bri., Public way, fro Faneuil Street to 533 Washington Stree			Fairlane Road, W.R., Public way, from 2 Centre Street to 54 New Haven Street.	2119 473
22 7 9 4 02135			20 15 6 6 02132	
Fairbury Street, Rox., Public way, fro Blue Hill Avenue to opposite 38 Rand S			*Fairlawn Avenue, Dor., Private way, f opposite 15 Bismarck Street to 61 Greenf Road.	
7 3 02125 Fairfax Street, Dor., Public way, fr	om 23		18 21 5 8 02126	
Beaumont Street to 34 Carruth Street. 16 8			Fairmount Avenue, H.P., Public way, f 1178 River Street at Everett Square to Boston and Milton Boundary Line.	

Street	WdPrec Dist PWD Zip	Street	Wd	Prec Dist PWD Zip
1 - 169	18 18 5 8		4 4 7 02126	
021			*Falcon Lane, W.R., Private way, Deering Road to east of West Main Stree	
021	8		14 9	
124 - 310, 173 - 311	18 16 5		4 7 02124	
021			Falcon Street, E.B., Public way, from Border Street to between 6 and 24 Gle Street.	
*Fairmount Court, H.P., Private way, fr between and below 99 and 165 Fairmo Avenue to southeasterly and southwesterly. From southeast of Fairmount Avenue.	unt 18		1 - 135, 2 - 136	1 8 1 9
021	16 5 8 36		137 - 207, 138 - 208)2128 1 9
From southwest of Fairmount Avenue			(1 9 02128
021			Falkland Street, Bri., Public way, from Brooksdale Road to 187 Faneuil Street.	m 42
Fairmount Street, Dor., Public way, from 9 Morton Street to 871 Washington Street. 1 - 93, 2 - 98	17		22 11 9	
021	4 3 7 24		4 02135	
97 - 209, 102 - 210	24 17 12 3 7		*Fall Road, W.R., Private way, from bet and opposite 201 and 221 Cottage Road Overlook Road.	
021	24		20 15	
Fairview Avenue, H.P., Public way, fro River Street near Alvarado Avenue oppos 75 Turtle Pond Parkway to the Fairvi Cemetery.	tite		6 6 02132	
18 19			Faneuil Street, Bri., Public way, from Market Street to 639 Washington Stree Oak Square.	eet at
5 8 02136			1 - 93, 2 - 148	22 12 9 4
Fairview Street, W.R., Public way, from Arnold Arboretum opposite 2 Mendum Str to 817 South Street.			95 - 205, 164 - 188)2135 22 11 9
20 4 5 6 02131			(192 - 288, 211 - 413	4)2135 22 10 9
Fairway Street, Dor., Public way, from 16 Blue Hill Avenue to opposite 885 Cumm Highway.			294 - 406	4)2135 22 7
18				9

Street Street 415 - 431 Farnham Street, Rox., from 68 Hampden Street to 100 Magazine Street. Public way, from 68 Hampden Street to near 73 Reading Street. *Private way, from near and opposite 73 Faneuil Hall Marketplace, B.P., bounded by Reading Street to 100 Magazine Street. Chatham Street, Clinton Street, Commercial 1 - 63, 2 - 62 Street, Faneuil Hall Square and North Street. 66 - 100, 67 - 111 Faneuil Hall Square, B.P., bounded by Chatham Street, Clinton Street, Congress Street, Dock Square, Faneuil Hall Farnsworth Street, S.B., Private way, from Marketplace and North Street. 344 Congress Street to northeasterly. *Fan Pier Boulevard, S.B., Private way, from Farguhar Street, W.R., Public way, from 1480 Seaport Boulevard to Waterside Avenue. Centre Street to 893 South Street. Faraday Street, H.P., Public way, from 880 Farragut Road, S.B., Public way, from Columbia Road at East Sixth Street to Truman Parkway to the Boston and Milton Boundary Line. opposite 940 East First Street. Fargo Street, S.B., Public way, from 437 D *Farragut Street, W.R., Private way, from Street to Summer Street between D Street and 460 Baker Street to approximately 440 feet Pappas Way. southwesterly. 1 - 69, 2 - 70 73 - 149, 74 - 150 Farrar Avenue, H.P., Public way, from 83 Tacoma Street to 129 Wood Avenue. Farmington Road, W.R., Public way, from 560 Veterans of Foreign Wars Parkway to opposite 100 Westover Street. Farrin Street, H.P., Public way, from 102 Chesterfield Street to approximately 254 feet southwesterly.

	Street	WdPrec	Dist PWD Zip	Street	Wd	Prec Dist PWD Zip
19					1 - 47	18
18 20						4 4
5 8						7 02126
02136					20 - 60	18 2
	Avenue, Bri., Public way, from venue to 29 Linden Street.	m 58				4
21						7 02126
4					53 - 55	18 1
9 4						4 7
02134						02126
Milton Ave	enue, H.P., Public way, from enue to 54 Summit Street.	143			Favre Street, Dor., Public way Cummins Highway to approxima northeast of 19 Messinger Street.	
18 16					1 - 69, 2 - 70	18
5 8						21 5
02136						7 02126
	thony Songin Way, S.B., P				73 - 89, 74 - 90	18 3
way, from Avenue.	38 Boston Street to 635 Dorch	ester				5
7						7 02126
8 2					Fawndale Road, W.R., Public w	vay, from 49
5					Stellman Road to 4062 Washingto Odd	on Street. 19
02127 Eathar Era	nois I Cilday Streat D.D. D.	ublic				13 5
way, from	ncis J. Gilday Street, B.P., P 30 East Concord Street to 11					2
Newton St 1 - 87	reet. , 2 - 86	8			Even	02131 19
		3 7				11 5
		1				2 02131
89 - 1	23, 108 - 134	2118 8			*Faxon Street, Rox., Private way	
		4 7			Tremont Street to approximate	
	0	1 2118			northeasterly.	
* 5 11					10 2	
	Circle, Dor., Private way, fro treet to the M.B.T.A. Railroad.				8	
16					10 02120	
1 3					Fay Street, B.P., Public way, fro	
7					Berkeley Street to 409 Harrison A	Avenue.
02122	terret Den Dellis error form	1401			3 7	
	treet, Dor., Public way, from Avenue to near 24 Freeman S				2	
16					1 02118	
1 3					Fayette Street, B.P., Public wa	
7					Charles Street South to Ma between Arlington Street and Tre	
02122	ad Dor Dublic C	- 19			5	
Fremont S	bad, Dor., Public way, from Street to 2 Merola Park and				1	
West Selde	en Street.				2	

	Street	WdPrec	Dist PWD Zip	Street	Wd	Prec Dist PWD Zip
1 02116					9 7	
	eet, Dor., Rox., Public way, fr Hill Avenue to between 7 and				10 02115	
Mascoma S Odd		14 1			Fendale Avenue, Dor., Public way, opposite 8 Nevada Street to 913 Wash Street.	
Even	02	4 3 121 13			17 4 3	
Even		1 7 3			7 02124	from
	02 venue, E.B., Public way, from nue to near 255 Orient Avenue.				Fenelon Street, Dor., Public way, opposite 14 Merrill Street to 163 Wash Street.	
1 14					14 4 4 3	
1 9 02128					02121	
*Federal C	ourt, B.P., Private way, from eet to Milton Place.	115			Feneno Terrace, Bri., Public way, fr Brainerd Road to the Boston and Bro Boundary Line. Odd	
3 6 1						8 9 4
1 02110					Even	02134 21 5
	eet, B.P., Public way, from 75 M Summer Street near 265 Purch					9 4 02134
3 6 1 1					*Fenner Street, Rox., Private way, f Cardington Street to northwest of 6 D Street.	
02110					11 3	
10 Northau	eet, B.P., Rox., Public way, fr mpton to approximately 64 f of East Lenox.	om `eet			7 10 02119	
8 3 7 1					Fenno Street, Rox., Public way, from op 69 Walnut Avenue to approximately 2 southeasterly.	
02119					12 1	
Adams Stre	Street, Dor., Private way, from 9 eet to 1 Milton Street.	951			7 3 02119	
16 11 3 7					Fensmere Road, W.R., Public way, Deldorf Street at the rear of 166 W Avenue to opposite 35 Willers Street.	
02124					20 3	
between 21	Street, Rox., Private way, fr 18 and 238 Hemenway Street 3 and 407 Huntington Avenue.				6 6 02132	
4						

Street	WdPrec	Dist PWD Zip	Street	Wd	Prec Dist PWD Zip
Fenton Street, Dor., Public way, from oppos 18 Clayton Street to 14 Duncan Street.	iite			4 02134	
15 6 3 3 02122				Fernald Terrace, Dor., Public way, from Quincy Street to approximately 415 northeasterly.	
	4			4	
Fenway, Rox., from 1154 Boylston Street near 274 Brookline Avenue. Note; this is a park road, under the ca				7 3 02125	
control and custory of the D.C.R. 2 - 114	4 7			Fernboro Street, Dor., Public way, f opposite 89 Intervale Street to 55 Lawre	
022	8 10 15			Avenue. 14	
120 - 238	4 9			1 4 3	
	7 10			02121	
022 274 - 450	215 4 10			Ferncroft Road, W.R., Public way, from Corey Street to opposite 20 Kirk Street.	182
022	8 10 215			20 12 6	
Fenwick Place, Rox., Public way, from Circuit Street to approximately 120 f				6 02132	
westerly.				Ferndale Street, Dor., Public way, from Norfolk Street to 124 Southern Avenue.	119
5 7 10 02119				17 5 4 7	
Fenwood Road, Rox., Public way, fr Brookline Avenue between Francis Street a Riverway to 747 Huntington Avenue.				02124 Fernwood Road, W.R., Public way, from La Grange Street to 32 Landseer Street.	295
1 - 57, 2 - 24	10 3			-	
	8			20 14	
021	10 15			6 10	
30 - 114, 63 - 113	10			02132	
02	4 8 10 15			Ferrin Street, Chsn., Public way, from Bunker Hill Street to approximately 445 southeasterly and after an interval, from point approximately 140 feat parthuse	feet m a
Fermoy Heights Avenue, W.R., Public w from Franklin Hill Avenue to Franklin F Avenue.				point approximately 140 feet northwes Lowney Way to Lowney Way. 2	1 01
14				2/4	
14 9				1 1	
4 7				02129	
02124				Ferrin Way , Chsn., Public way, from Ferrin Street to Hickory Avenue at the rea	
Fern Street, Bri., Public way, from 1 Franklin Street to opposite 8 Holton Street.	16			86 Bunker Hill Street.	1 01
22				2 4	
2 9				1	

	Street	WdPrec	Dist PWD Zip	Street	Wd	Prec Dist PWD Zip
1 02129					4 7	
	treet, Dor., Public way, from 129 venue to 557 Norfolk Street.	4			02126 Fifield Street, Dor., Public way, from 1	.2
18 2					Church Street to 7 Winter Street.	
4 7 02126					4 3 3	
	y, Bri., Private way, from 154	-2			02122	
Street.	ealth Avenue to 135 Washingto				Fifth Avenue, Chsn., Public way, fro opposite 114 Sixteenth Street to 6 Thirteen Street.	
Odd	2	:1 9 9			2	
	0213	4 5			2 1 1	
Even		1 0 9			02129	
	0213	4			Fifth Street, Chsn., Public way, from 9 Chelsea Street to First Avenue.	'3
	y Avenue, S.B., Private way, from a y to approximately 2,450 fee				2 2 1 1	
6 1 2 5 02210					02129 *Filomena Road, W.R., Private way, from 1 Hayes Road to approximately 215 fe northeasterly.	
Street and I	er, Dor., at the junction of Adam Dorchester Avenue.	IS			20 2 5	
15 6/9 3					6 02131	
3/7 02122					*Finch Street, W.R., Private way, fro Warbler Way to West Main Street.	n
	urt, Dor., Private way, from 6 art to northeasterly.	5			14 8 4	
7 8 2					7 02126	
3 02125					First Avenue, Chsn., from Fifth Street sixteenth Street. Public way, from Fifth Street to Thirteen	
	Street, H.P., Public way, from 0 Bradlee Street to approximatel theasterly.				Street. Private way, from Thirteenth Street Sixteenth Street.	
18 8 5					2 2 1	
8 02136					1 02129	
	rrow Way, W.R., Private wa Main Street to West Main Street.	у,			Firth Road, W.R., Public way, from opposi 137 Florence Street to 4140 Washingto Street.	
14 8					19 13	

	Street	WdPrec	Dist PWD Zip	Street	Wd	Prec Dist PWD Zip
5 2 02131					1 02129	
Fish Lane,	S.B., Private way, from 535 I to southerly.	East			*Flaherty Way, S.B., Private way, fre Street to 200 D Street. 14 - 74	om 59 B 6
6 5 2 5 02127					111 - 175	1 2 5 02127 6 2
Parker Stree	ue, Rox., Public way, from a to 83 Parker Hill Avenue.	841 10				2 5 02127
	02	5 8 10 120			Flavia Street, Dor., Public way, f Chickatawbut Street to 73 Oakton Ave	
94 - 16	56	10 6 6 10			16 9 3 7 02122	
174 - 2	230	120 10 8 8 10 120			Fleet Street, B.P., Public way, fr Commercial Street to 361 Hanover St 1 - 7	
	, W.R., Private way, from oppo Street to northeasterly.				2 - 32, 9 - 29	1 02113 3
20 3 6 6 02132					31 - 61, 34 - 66	1 1 02113 3 1
	ice, Bri., Public way, from oad to the Boston and Brook ine.					1 1 02109
21 5 9 4					 *Fleet Street, H.P., Private way, 1 Milton Street to 166 Readville Street. 18 20 	from 55
	arf, B.P., Private way, from 4	455			20 5 8 02136	
3 2 1 1 02109					Fletcher Street, W.R., Public way, Montclair Avenue to 909 South Street 1 - 129, 2 - 106	20 1 5
	xpressway, B.P. ohn F. Fitzgerald Expressway.				110 - 130	2 02131 20
Eight Stre	enue, Chsn., Public way, from et to approximately 555 ly and southeasterly.					6 6 2 02131
2 2 1					*Flint Place, S.B., Private way, fr Marine Road to northerly.	
					7	

Street	WdPrec	Dist PWD Zip	Street	Wd	Prec Dist PWD Zip
1 2 5 02127				1 - 49, 2 - 52, 201 - 231	19 10 5 2
Flint Street, Dor., Public way, from Norfolk Street to approximately 416 southeasterly at the M.B.T.A. Railroad.				60 - 220, 63 - 195	02131 19 13 5
14 5 4 7 02126				From Hyde Park Avenue to M.B.T.A. Railroad.	2 02131 the 19 12 6
Flood Square, S.B., at the junction of Broadway, Emerson Street and I Street.	East				2 02131
6 4/5 2 5 02127				Florian Street, W.R., Public way, fror Hyde Park Avenue to 25 Southbourne R 7 - 75	oad. 19 12 6
Flora Way, W.R., Public way, from betw 380 and 563 South Street to Walter St between 1200 Centre Street and 2 V Street. Note; this street, passes through the Ar Arboretum.	treet Veld			79 - 99	2 02131 19 12 6 2 02131
Note; formerly Bussey Street.				Florian Way, W.R., Public way, fro Florian Street to approximately 300 southwesterly.	m 37
6 2 02131				19 12 6	
*Floral Place, H.P., Private way, from Williams Avenue to southwesterly.	43			2 02131	
18 18 5 8 02136				Florida Street, Dor., Public way, from Ashmont Street to opposite 24 King Stree 1 - 39, 2 - 38	
				40 - 134, 43 - 129	02124 16 6 3 7 02124
				Floyd Street, Dor., Public way, from 986 Hill Avenue to opposite 140 Callender S 1 - 51, 2 - 58	
Florence Street, W.R., from 415 Hyde I Avenue to the M.B.T.A. Railroad and after interval, from 179 Brown Avenue a Blakemore Street to opposite 79 Po Street.	er an t 2 plar			55 - 109, 62 - 110	02124 14 10 4 7
 Public way, from 179 Brown Avenue a Blakemore Street to opposite 79 Pc Street. *Private way, from 415 Hyde Park Avenu the M.B.T.A. Railroad. 	plar			Follen Street, B.P., Public way, from Botolph Street to approximately 266 southeasterly at the M.B.T.A. Railroad.	

Street	WdPrec	Dist PWD Zip	Street	Wd	Prec Dist PWD Zip
Odd	4 5 7			Ford Street, E.B., Public way, from opposite 15 Breed Street to 972 Saratoga Street.	;
Even	1 02116 4 2 2 1 02116			1 13 9 02128 *Fordham Court, W.R., Private way, from	
*Folsom Avenue, Rox., Private Parker Street to northwesterly.	way, from 777			218 South Street to northeasterly.1110	
10 5 8 10				6 2 02130	
Folsom Street, Dor., Public opposite 630 Dudley Street to 1	way, from 7 Robin Hood			Fordham Road, Bri., Public way, from 48 Brighton Avenue to 1161 Commonwealth Avenue.	
13 2 7 3	, 100011 1100 0			21 3 9 4 02134	
02125 Folsom Street, H.P., Private way Avenue to southwesterly.	y, from 3 Dana			*Forest Place, Chsn., Private way, from 26 Eden Street to northeasterly. 2	
18 18 5 8				6 1 1 02129	
02136 Folsom Street, W.R., Private Florian Street to 8 Neponset Ave				*Forest Place, Rox., Private way, from 62 Forest Street to northeasterly.	
19 12 6 2				8 7 7 10 02119	
02131 Foodmart Road, Rox., Publi Widett Circle to Widett Circle.	c way, from			Forest Street, Rox., Public way, from 12 Mt Pleasant Avenue to opposite 143 Mt. Pleasant Avenue.	t
7/8 2/5 2 5 02118				1 - 41, 2 - 26 3 7 10 02119 30 - 86, 45 - 85 8	3 7)
Forbes Street, Rox., W.R., Pub 362 Centre Street to 107 Chestn Odd	ut Avenue. 19			77 77 10 02119	7 7)
Even	1 6 2 02130 10 9 6 2 02130			Forest Hills Avenue, W.R., Private way, from near 131 Morton Street to the Forest Hills Cemetery. 11/19 7/8 6 2 02130	

Street	WdPrec	Dist PWD Zip	Street	Wd	Prec Dist PWD Zip
Forest Hills Square, W.R., at the junction Morton Street and Washington Street.	of			7/8 10 02115	
11 7/8 6 2 02130				Forsyth Street, Rox., Public way, from Hemenway Street to approximately 1,000 south of 416 Huntington Avenue. Odd	feet 4
Forest Hills Street, W.R., Public way, fr near and opposite 113 Morton Street to 33 Washington Street. 1 - 31, 2 - 32	11 5 7 2			Even	9 7 10 115 4 8 7 10
021 34 - 180, 81 - 245 021	11 7 6 2			02 Forsyth Way, Rox., from Fenway at the of 465 Huntington Avenue to near Huntington Avenue. Note; this is a park road, under the c	409
35 -79	11 6 7			control and custody of the Boston Parks Recreation Department.	
021 250 - 300, 255 - 399	11 8 9			4 9 7 10 02115	
021 At Franklin Park, east side. 021	12 7 7 2			Fort Avenue, Rox., Public way, from oppo 111 Centre Street to 143 Highland Street. 11 1 7 10	osite
Forest Hills Entrance Drive, W.R., from a junction of Forest Hills Street and Mort Street to the Jewish War Veterans Drive. Note; this is a park road, under the car control and custody of the Boston Parks a Recreation Department.	ton ire,			 02119 Fort Avenue Terrace, Rox., Private way, f opposite 17 Fort Avenue to southwesterly. 11 1 	rom
13 12 7				7 10 02119	
2 02130				Fossdale Road, Dor., Public way, from Beaumont Street to opposite 40 Elmer Road	
*Forestvale Road, H.P., Private way, fro opposite 9 Lawton Street to 247 Nepon Valley Parkway.				16 8 3 7 02124	
18 20 5 8 02136				Foster Court, B.P., Private way, from oppo 16 Foster Street to southeasterly.	site
 Forsyth Park, Rox., from 114 Fenway to 1 Hemenway Street. Note; this is a park road, under the ca control and custody of the Boston Parks a Recreation Department. 	ire,			3 2 1 1 02109	47
4 7/9				Foster Street, B.P., Public way, from Charter Street to 474 Commercial Street.	4/

	Street	WdPrec	Dist PWD Zip	Street	Wd	Prec Dist PWD Zip
3 2 1 1					1 1 1 02113	
02109					Fountain Street, Rox., Public way, from Circuit Street to 38 Regent Street.	19
	Street, Bri., Public way, from 20 nwealth Avenue to opposite 83 Surr				12 1 7	
Street.					10	
1 -		22 10 9			02119 Fourth Avenue, Chsn., Public way, fr Ninth Street to 149 Thirteenth Street.	om
2 -	44	4 35 22 3			2 2	
	021	9 4			1 1 02129	
50 -		22 9 9			*Fourth Street Place, S.B., Private way, fi 531 East Fourth Street to southerly.	om
147	021	4 35 22 8 9 4			7 3 2 5 02127	
	021 Cerrace, Bri., Private way, from 1 treet to southeasterly.	35			Fowle Street, W.R., Public way, from oppo 85 Rowe Street to approximately 202 southeasterly at the M.B.T.A. Railroad.	
22 9 9 4 02135					19 10 5 2 02131	
Hazletor	Road, Dor., Public way, from n Street to 80 Hiawatha Road.				Fowler Street, Dor., Public way, from Greenwood Street to 52 McLellan Street.	
2 -	14, 3 - 11	14 8 4 7			1 - 25, 2 - 102	14 6 4 3
25 -	- 57, 44 - 50				31 - 101 02	121 14 2
	021	5 7			02	4 3 121
	Street, S.B., Public way, fro				Fox Street, Dor., Public way, from 53 Ada Street to 34 Mt. Ida Road.	
	Vest Fourth Street between Dorches and the Fort Point Channel.	ter			Odd	15 3 3
6 1 2 5 02127					02 Even	3 122 15 9 3
Fountain	Place, B.P., Private way, from 4 r Street to northwesterly.	24				3 122
3					*Fox Point Road, Dor., Private way, from 2 Savin Hill Avenue to 401 William	

Street	WdPrec	Dist PWD Zip	Street	Wd	Prec Dist PWD Zip
Morrissey Boulevard.				*Francis J. Murray Way, S.B., Private way from Henry Sterling Square to Dr. Michae	
13 10 3				Galvin Way and General Lawrence J. Logar Way.	
7 02125				7 7	
Francesca Street, W.R., Public way, from 1 Keith Street to 351 Vermont Street.	01			2 5 02127	
20 17 6				Francis Parkman Drive, W.R., from the Jamaicaway opposite 200 Pond Street to opposite 329 Perkins Street.	
6 02132				Note; this is a park road, under the care, control and custody of the D.C.R.	
Francis Street, Rox., Public way, from 7 Huntington Avenue to near 334 Riverway.	33			19	
1 - 135, 106 - 120	4 10			2/3 6	
	8			2	
021	10			02130	
	10 3			*Franclaire Drive, W.R., Private way, from 79 Cowing Street to 111 Cowing Street.	I
	8 10			20	
021	15			10	
54 - 94	10 4			6 6	
	8			02132	
021	10 15			Franconia Street, Dor., Public way, from 710 Adams Street to 60 Charlemont Street.)
Francis B. Johnson Square, B.P., at junction of Stuart Street and Tremont Street				16 9	
3				3	
8 2				7 02122	
2					
02116				Frankfort Street , E.B., Public way, from 451 Bennington Street to approximately 335 feet	
Francis G. Hanlon Square, Rox., at				southwesterly and after an interval, from a	
junction of Francis Street, Huntington Aven and Tremont Street.	iue			point approximately 255 feet northeast of Neptune Road to Neptune Road and after an interval, from near and opposite 156 Porter	L
4/10				Street to 200 Maverick Street.	
3/10 8				Note; the portion of Frankfort Street, from a point approximately 300 feet southwest of	
10 02115				Neptune Road to Prescott Street, is under the care, control and custody of the MassDOT.	
Francis J. Mitchell Bridge, Dor., from no	ear			1 - 91, 2 - 92	
159 Granite Avenue and crossing over t				2	
Neponset River to the Town of Milton.	1			ç)
Note; this bridge, is under the care, cont and custody of the D.C.R.	roi			02128 372 - 444, 373 - 455	3
-				572 - +++, 575 - +55 10)
16 12				l	
3				02128	
7 02124				Franklin Avenue, B.P., Public way, from Cornhill to 17 Court Street.	I
				3	
				6	
				1	
			172		

	Street	WdPrec	Dist PWD Zip	Street	Wd	Prec Dist PWD Zip
1 02108 Franklin C	ourt, Dor., Private way, from 3	าา			85 - 201, 204	4 02134 22
Norfolk Av	venue to northeasterly.	22				1 9 4
7 9 2 7 02125					Franklin Street, Chsn., Public way, High Street to 301 Main Street.	02134 from 132
	Garden, Rox., Private way, fr	m			2	
194 Humbo	oldt Avenue to southeasterly.	5111			6 1 1	
12 9					02129	
7 10 02120					*Franklin Street, Dor., Private w near 83 Walnut Street to 36 Water Str	
between Highway te	ill Avenue, W.R., Public way, fr 86 and 156 American Leg o Harvard Street between Blue F d Wilbert Road.	on			16 10 3 7 02122	
14 9 4 7					 Franklin Street, H.P., from 20 Dedht to opposite 18 Sunnyside Street. Public way, from opposite 18 Sunnys to 24 Thompson Street. 	
02124 *Franklin	Place, W.R., Private way, fro	om			*Private way, from 23 Thompson Str Dedham Street.	reet to 20
	ington Street at 6 Brookway Ro				18 19	
19 7					5 8 02136	
6 2 02131					Franklin Terrace, H.P., Public way, Warren Avenue to approximately	
	quare, Bri., at the junction of For Franklin Street.	ern			northeasterly.	
22					16	
2 9					5 8	
4					02136	
	treet, B.P., Public way, from In he John F. Fitzgerald Expressw				Frawley Street , Rox., Public way, Hillside Street to 804 Huntington Av	
	oad to opposite 369 Washing				10 4 8	
3 6					10 02115	
1 1 02110					*Frazer Street, Dor., Private way Marsh Street to 200 Milton Street.	, from 5
Cambridge	treet, Bri., Public way, from 3 Street to 4 Braintree Street a	nd			16 12	
	nterval, from 320 Lincoln Street Harvard Street.	. 10			3 7	
1 - 81		22			02124	
		2 9			Frazer Street, H.P., Public way, Reddy Avenue to 311 Wood Avenue.	

Street	WdPrec	Dist PWD Zip	Street	Wd	1
18				1 02108	
15 5 8				Freeman Street, Dor., Public wa Charles Street to near 33 Faulkner 1 - 7, 2	
02136 Frederick Street, S.B., Public way, from				1 - 7, 2	8 3
Lark Street to opposite 182 West Ninth Str	eet.			18 - 24	3 02122 16
5 2 5 02127				10-24	1 3 02122
Frederick Douglass Square, Rox., at junction of Cabot Street, Hammond St and Tremont Street. 9				Freeport Street, Dor., Public way, Dorchester Avenue to 730 Morrissey Boulevard and after from opposite 944 William T. Boulevard to 248 Neponset Avenue	William T. an interval, Morrissey
3 7 10 02120				Note; the portion of Freeport Stree William T. Morrissey Bouleva William T. Morrissey Boulevard, care, control and custody of the D.	rd to 730 is under the C.R.
Frederika Street, Dor., Public way, from Gallivan Boulevard to 280 Minot Street.	440			1 - 159, 2 - 160	15 6 3
16 11 3 7 02124				162 - 508, 163 - 519	3 02122 16 2 3 3/7
*Fredonia Street, Dor., Private way, from Westville Street to southeasterly.	n 79			516 - 626	02122 16 10
15 5 4 3 02124				525 - 603	3 7 02122 16 7 3
Freeland Street, Dor., Public way, from Standard Street to approximately 151					7 02122
northwest of Eskridge Street.				Freeport Way, Dor., Public way Freeport Street to approximatel northeasterly.	
1 4 7 02126				15 6	
Freeman Avenue, W.R., Public way, fit opposite 171 Grove Street to 5				3 3 02122	
Washington Street.				Fremont Street, Dor., Public opposite 1525 Blue Hill Avenue t	
3 6 6 02132				Street. 1 - 69, 50 - 72	18 4 4
Freeman Place, B.P., Private way, from Beacon Street to northwesterly.	15			2 - 18	7 02126 18 21
3 6 1					5 7 02126

Prec Dist PWD Zip

Street	WdPrec Dist PWD Zip	Street	Wd	Prec Dist PWD Zip
24 - 48	18 2 4 7 02126		14 13 4 7 02124	
French Street, Dor., Public way, fr Delhi Street to 15 Violet Street.	rom 216		Frost Avenue, Dor., Public way, from 2 Boutwell Street to opposite 87 Westglow Street.	
18 2 4 7 02126			16 7 3 7	
*French Terrace, Rox., Private way, Gore Street to approximately 1 southwesterly.			02122 *Fruean Place, Dor., Private way, from 5 Church Street to 233 Hancock Street.	2
10 5 8 10 02120			14 4 3 6 02122	
Fresno Street, W.R., Public way, fro Street at the rear of 106 Walworth 111 Durnell Avenue.			Fruit Street, B.P., Public way, from 21 Charles Street to 36 North Grove Street.	5
20 2 5 6 02131			3 5 8 1 02114	
Friend Street, B.P., Public way, fr Causeway Street to Market Street, M Street and New Chardon Street.			 Fulda Street, Rox., Public way, from 6 Elli Street to opposite 219 Highland Street. 11 2 7 	S
6 1			10 02119	
02114 Friendship Road, H.P., Public way,	from 50		Fuller Street, Bri., Public way, from 111- Commonwealth Avenue to the Boston and Brookline Boundary Line.	
Belnel Road to 25 Osceola Street. 18 5 5 8			21 3 9 4 02146	
02126 Frontage Road, B.P., Rox., fro Southampton Street to West Fourt between Albany Street and Do Avenue.	h Street orchester			7 1 4
Note; this road, is under the care, concustody of the MassDOT.	ntrol and		0212 2 - 210 1	7
8 1/2 2 5				4 3 7 4
02118			117 - 341 1 1	7
Frontenac Street, Dor., Public way, fr Blue Hill Avenue to 137 Lucerne Stre				4 7

	Street	WdPrec	Dist PWD Zip	Street	Wd	Prec Dist PWD Zip
Brookline Avenue Public way, from Avenue to a northwesterly. Private way, from the M.B.T.A. Rail 21 1 8 1 02215 Fulton Place, B.	021: B.P., from opposite 14 to the M.B.T.A. Railroad opposite 148 Brookli pproximately 450 fe the end of the public way	48 ne set to 49			 *Fulton Street, H.P., Private way, from 10 A Street to northeast of 20 Margin 18 18 5 8 02136 Furbush Road, W.R., from 370 Conto 819 La Grange Street. Public way, from 370 Corey 9 approximately 75 feet southwest Street and after an interval, from approximately 402 feet northeast Grange Street to 819 La Grange Street to 819 La Grange Street * Private way, from a point approximately 402 feet northeast or Grange Street. 20 17 6 6 02132 	ey Street Street to of Banks a point 819 La et. nately 75 o a point
	P., Public way, from Cro ommercial Street and Nor ewis Street.				Furnival Road, W.R., Public w. opposite 24 Parkside Drive to 3 Street. 19 2 6 2 02130	



Street

Street	WdPrec	Dist PWD Zip	Street	Wd	Prec	Dist PWD	Zip
G Street, S.B., Public way, from 1406				Gallups Island, Boston Harbor.	1		
Road to opposite 402 East Third Dorchester Street. 1 - 41, 2 - 44	6 4			Galty Avenue, Dor., Public way, from 60 Mer Avenue to approximately 63 feet southeast o Barna Road.			
	2 5				7		
43 - 165, 46 - 166	02127 7			02124	22		
45 - 105, 40 - 100	3 2 5			Gannett Street, Rox., Public way, from Gaston Street to opposite 18 Holborn Street.			
~ ~ ~ ~ ~ ~ ~ ~ ~ ~	02127			02121			
Gage Street, B.P., Public way, from on Northampton Street to Trask Street at 699 Massachusetts Avenue.	the rear of 8 22			Garden Court Street, B.P., Public way, from Fleet Street to 3 North Square. Odd	m 7 3 3		
02118	1				1 1		
Gainsborough Street, B.P., Rox., P from 120 Hemenway Street to app 215 feet southeast of St. Botolph St M.B.T.A. Railroad.	roximately			02 Even	2113 3 1 1 1		
02115	10				.113		
02115 Gallivan Boulevard, Dor., from op Morton Street to 415 Neponset Av				Garden Street, B.P., Public way, from Cambridge Street to 63 Myrtle Street.	240 5 48 1		
Neponset Circle. Note; this boulevard, is under the ca	ire, control			02114	1		
and custody of the MassDOT. 1 - 121, 2 - 80	17 12			*Garden Street Arch, B.P., Private way, fi 19 Garden Street to westerly.	5		
	3 7				48 1		
84 - 306, 123 - 281	02124 17 4 3			02114 Gardena Street, Bri., from 248 Market Street southeast of 61 Dustin Street. Public way, from 248 Market Street to 60 Du			
299 - 497, 310 - 500	7 02124 16 11			Street. *Private way, from 61 Dustin Street southeasterly.			
	3 7			1 - 99, 2 - 100	22 6		
503 - 815	02124 16 12			02 Southeast of Dustin Street.	9 4 135 21		
512 - 710	3 7 02124 16				6 9 4		
	9 3 7			02 Gardenside Street, W.R., Public way, from Brown Avenue to opposite 80 Sherwood Stre			
712 - 720	02124 16 9			10	19 56		
	3 7			02131			
726 - 816	02122 16 10			Gardner Place, S.B., Private way, from 170 W Broadway to northeasterly.	Vest 6 12 5		
	3 7 02122			02127	3		

Street	WdPrec	Dist PWD Zip	Street	Wd	Prec Dist PWD
*Gardner Place, W.R., Private way, f Gardner Street to northeasterly.	from 131 20			021	8 36
y.	56			Garner Road, Dor., from 472 Ashmont Street	to
02132 Gardner Street, B.P., Bri., Public way,	6 from 278			35 Auriga Street. Public way, from 472 Ashmont Street approximately 432 feet northwest of	to
Babcock Street to 84 Harvard Avenue. 1 - 53, 2 - 98	21			Westglow Street. *Private way, from the end of the public way	to
,	4 9			35 Auriga Street.	16 73
	4				7
64 - 174, 104 - 180	02134 21			02122	
,	3 9			Farmington Road to 545 Weld Street.	28 20 20
	4 02134				6
				02132	
Gardner Street, Rox., Public way, Centre Street to 288 Roxbury Street. Odd	from 45 9 5			Garrison Street, B.P., Public way, from 1 Huntington Avenue to approximately 102 fe southeast of 56 St. Botolph Street.	eet 4
	7				22 1
	10 02119			02116	-
Even	11			Garth Road, W.R., Public way, from 135 Cor Street to opposite 113 Willow Street.	ey 20
	7				18
	10 02119			-	6
	02119			02132	
Gardner Street, W.R., from 115 Spring Millennium Park. Public way, from 115 Spring Stree					
M.B.T.A. Railroad.				02130	-
*Private way, from the M.B.T.A. Ra Millennium Park.				Gaston Square, Rox., at the junction of Boylst Street and Charlesgate West.	on 5
1 - 289, 2 - 302	20 5				28
	6			1/10	
	6 02132			02215	
305 - 353, 318 - 350	20 17			Gaston Street, Rox., Public way, from 327 Bl Hill Avenue to 524 Warren Street.	ue
	6			1 - 27	12
	6 02132				2 7
					3
*Gardner Terrace, Bri., Private way,				021	
Gardner Street to approximately 2 southwesterly.	201 feet 21			2 - 48, 31 - 47	12 6
south esterily.	39				7
02124	4			021	3
02134				021	
Garfield Avenue, H.P., Public wa Cranmore Road at 127 Needham Roa Truman Parkway.	d to 830				7 42
2 - 38, 15 - 41	18 18			02127	5
	5				
	8 02136			Galvin Way, S.B. Note; see Dr. Michael Galvin Way.	
51 - 227, 52 - 270	18 17 5			Gay Street, Rox., Public way, from opposite Malcolm X Boulevard to between 149 and 2 Roxbury Street.	

Zip

Street	WdPrec	Dist PWD Zip	Street	Wd	Prec Dist PWD	Zip
	57 10			General Lawrence J. Logan Way, S.B., way, from opposite 32 General Willi		
02119				Devine Way to near 391 Old Colony Aver		
Gay Head Street, Rox., Public way, fror Centre Street to opposite 83 Minden Street				02127	5	
02130	2			General William H. Devine Way, S.B., way, from 622 Dorchester Avenue to 3-		
Gayland Street, Rox., Public way, from op 14 Judson Street to 90 West Cottage Street				Colony Avenue. Odd	7 6	
	17 3				2 5	
02125				_	02127	
Gaylord Street, Dor., Public way, from op 21 Chamberlain Street to 369 Washi Street.				Even	7 7 2	
Succi.	14				5 02127	
02124	3			Geneva Avenue, Dor., Rox., Public way		
*Gem Avenue, Bri., Private way, from	n 109			476 Blue Hill Avenue to 213 Park Street.		
Academy Hill Road to northwesterly.	22			1 - 111	14 3	
	99 4				4 3	
02135				2 222	02121	
Gene Street, Dor., Public way, from 48 E Street to opposite 29 Humphreys Street.	Belden 7 10			2 - 232	14 1 4	
7	3				3 02121	
02125				135 - 295	14 4	
					4 3	
General Casimir Pulaski Skyway, Dor.,	Rox.,			236 - 294	02121 15	
S.B., from its connection with the Jo Fitzgerald Expressway in the vicinit Massachusetts Avenue and Southampton	hn F. y of				2 4 3	
to its connection with the Sargent Willia Walsh Memorial Expressway at Nep	ım G.			300 - 394, 305 - 429	02121 15	
Circle. Note; this skyway, is under the care, controcustody of the MassDOT.	ol and				5 4 3	
General Casimir Pulaski Square, S.B.,				414 - 490	02122 15	
junction of Al Zwiercan Way and Boston S	treet. 78 25			414 - 470	8 3	
	23				3 02122	
02127	·			433 - 489	17	
General Heath Square, Rox., at the junct Heath Street, New Heath Street, Parker and Wensley Street.					2 4 3	
5	76 10			491 - 531, 492 - 536	02122 16	
02130	10			191 351, 192 350	1	
General Jozef Pilsudski Way, S.B., Public from James O'Neill Street to Reverend R	chard				3 7/3 02122	
A. Burke Street.	7 62			*Geneva Street, E.B., Private way, fro	om 254	
02127	5			Maverick Street to northeast of 168 Gove	Street.	
					12 19	
				I		

Street	WdPrec	Dist PWD Zip	Street	Wd	Prec	Dist PWD	Zip
02128				Georgia Street, Rox., Public way, from 455 B Hill Avenue to 62 Elm Hill Avenue.	lue		
George Street, H.P., Public way, from 21	lovce			1 - 95, 70 - 96	12		
Road to 829 River Street.	18				2 7		
	65				10		
02126	8				121		
	1.50			2 - 68	12 7		
George Street, Rox., Public way, from Hampden Street to 50 Shirley Street.	152				7		
1 - 75, 2 - 80	8				3		
	3			02	121		
	7 10			Geraghty Terrace, H.P., Public way, from 2			
)2119			Wood Avenue to approximately 199 f northeasterly.	teet 18		
77 - 141, 82 - 122	8			northeasterry.	65		
	5 7				8		
	10			02136			
	02119			Gerald Road, Bri., Public way, from 20			
124 - 146	8 6			Commonwealth Avenue to opposite 56 Greyc Road.	22		
	7			Koau.	89		
	10				4		
	02119			02135			
George R. Visconti Road, E.B., Public from near 184 Bremen Street to near				Gerard Street, Rox., Public way, from Howard Street to 875 Massachusetts Avenue.			
London Street. Note; this road, runs parallel with the nor	herly			1 - 157	8 3		
side of the State Highway.	literry				7		
Note; the portion of George R. Visconti					10		
from London Street to Paris Street, is und care, control and custody of the MassDOT.	er the			2 - 130	119 8		
cure, control and custory of the mussbor.	41			2 150	6		
00100	9				7		
02128				02	10 119		
George A. Wilson Square, Bri., at the jun				140 - 158	8		
of Academy Hill Road and Chestnut Avenue.	пш				5		
Note; also know as Brighton Square.	22				7 10		
2/0	94			02	119		
3/9	94			Germania Street, W.R., Public way, from 2	207		
02135				Boylston Street to 22 Brookside Avenue.	11		
Georges Island, Boston Harbor.	1				66 2		
				02130	2		
				Gerrish Street, Bri., Public way, from oppos	cita		
Georgetowne Drive, H.P., W.R., from opp	oosite			62 Brooks Street to approximately 820 f			
50 Dedham Parkway to 23 Willers Street. Public way, from 23 Willers Street	t to			northwesterly.	22		
approximately 95 feet southeasterly.	1 10			9	11 4		
*Private way, from the end of the public w	av to			02135	4		
opposite 50 Dedham Parkway.	18			Gertrude Road, W.R., Public way, from 2	75		
5	23			Park Street to opposite 117 Wren Street.	20		
5 02136	6				14		
Georgetowne Place, H.P., W.R., Private	way			6 02132	6		
from near 681 Georgetowne Drive							
southwesterly.	18			Gibson Street, Dor., from 1568 Dorches Avenue to Sturtevant Street between Christop			
5	23			Street and Parkman Street.	1101		
5 02136	6			Public way, from 1568 Dorchester Avenue to 3	329		
-				Adams Street.			

*Private way, from 326 Adams Sturtevant Street between Christopher Parkman Street. 1 - 79, 2 - 78	r Street and 16 1 3 7	02130 Gladeside Av River Street of Donwood 1 - 111, 2
83 - 101, 84 - 100	02122 16 2 3 7 02122	24 - 112
*Gifford Place, S.B., Private way, fro Street to northeasterly. 02127	om 16 Ward 7 62 5	Gladeside Ter 68 Gladeside westerly.
Gilday Street, B.P. Note; see Father Francis J. Gilday Str	eet.	02126
*Gillespie's Lane, Dor., Private way River Street to the M.B.T.A. Railroad		Gladstone Str near and op Highway. Public way, approximately
02126	_	Street.
Gillette Park, S.B., Private way, from Avenue between the Fort Point Cl West Second Street opposite Found southeasterly.	hannel and	*Private way, near and op Highway.
00105	5	1 02128
02127		Gleason Stree
Gilman Street, W.R., Public way, Canterbury Street to 73 Mt. Calvary F		15 Bradshaw Street.
02131	2	02121
Gilmer Street, Dor., Public way, Wellington Hill Street to 62 Westmore		Glen Lane, V Blue Hill Ave Note; this l under the c:
02126		Boston Parks
Gilmore Bridge, Chsn., Cambridge. Note; see John F. Gilmore Bridge.		
Gilmore Terrace, W.R., Public way	r. from 221	02130
Park Street to approximately southwesterly.	200 feet 20 11	Glen Road, V within Frankl
6 02132	6	7
	272 0	02130
Ginita Street, Dor., Public way, from Street to approximately 171 feet south	neasterly. 16	Glen Street, I Street to 19 T
5	37	
02122		02125
Glade Avenue, W.R., Public way, fro Road to approximately 358 feet south		Glenarm Stre Seaver Street 1 - 35, 2

62

Gladeside	Avenue,	Dor.,	Public	way,	from 349
River Stre	eet to app	oroxin	nately 8	5 feet	northeast
of Donwo	od Terrac	e.			

1 - 111, 2 - 18	18
	4
	4
	7
	02126
24 - 112	18
	1
	4
	7
	02126
deside Terrace, Dor., Public Gladeside Avenue to approx	2,

Avenue to approximately 152 feet 18 14 7

- reet, E.B., from 10 Walley Street to posite 440 William F. McClellan
- from 10 Walley Street to y 508 feet northwest of Breed

^e Priva	ate w	ay, from t	the er	nd of the	pul	olic way to
near	and					McClellan
High	way.					1
						13

	9)
0100		

et, Dor., Public way, from opposite Street to opposite 152 Harvard 14 24

3

Hen Lane, W.R., from near and opposite 640
Blue Hill Avenue to 91 Glen Road.
Note; this lane, is within Franklin Park, it is
under the care, control and custody of the
Boston Parks and Recreation Department. 12
77
2
02130
Glen Road, W.R., Public way, from Glen Lane within Franklin Park to 3346 Washington Street.
11
7 62
02130
Glen Street, Dor., Public way, from 34 Glendale
Street to 19 Trull Street. 15
13
3
02125
lenarm Street, Dor., Public way, from 408

et to 139 Washington Street. 1 - 35, 26 - 34 14 6

Street	WdPrec	Dist PWD Zip	Street	Wd	Prec	Dist PWD	Zip
	4			80 - 220, 85 - 215	20		
	3				15		
2 - 22	02121				6 6		
2 - 22	14 4				02132		
	4			Glenham Street, W.R., Public way	from		
	3 02121			opposite 741 La Grange Street to 914 V			
				of Foreign Wars Parkway at 543 Baker S	treet. 20		
Glenburne Street, Rox., Public way, fr Holborn Street to approximately 230				6	17 6		
northeasterly.	12			02132	0		
	67			Glenhaven Road, W.R., Public way, fro	m 2335		
02121	10			Centre Street to 18 Joyce Kilmer Road.	20		
	from			6	16 6		
Glenburnie Road, W.R., Public way, opposite 7 Burnside Avenue to 35 (02132	0		
Avenue.	20			Glenhill Road, Dor., Public way, fr	om 35		
	66 6			Tiverton Road to approximately 37			
02131	0			southwest of 25 Doone Avenue.	18		
Glencliff Road, W.R., Public way, from 3	7 Dale				14 7		
Street to 496 Poplar Street.	18 18			02126	/		
-	22			Glenley Terrace, Bri., Public way, fr	om 60		
5 02131	8			Brayton Road to approximately 52			
	NT41-			westerly.	22		
Glencoe Street, Bri., Public way, from 182 Beacon Street to approximately 173					49 4		
southwest of 31 Elmira Street.				02135			
1 - 75, 2 - 76	22 6			Glenmont Road, Bri., Public way, fro	m 143		
	9			Foster Street to 181 Lake Street.	22		
	4			1 - 23	22 9		
79 - 91, 80 - 92	02135 22				9		
	3				4 02135		
	9 4			2 - 70, 27 - 69	22		
	02135				8		
Glendale Street, Dor., Public way, from 7	8 Bird				9 4		
Street to 61 Hancock Street.	15				02135		
	13			*Clamman Studet Day Drivets way t			
02125	3			*Glenmore Street, Dor., Private way, f Groveland Street to 5 Standard Street.	18		
Glendon Street, E.B., Public way, from ne	or 255				14		
Condor Street, E.S., Fublic way, non-ne Condor Street to 280 East Eagle Street.	ai 255 1			02126	7		
	91						
02128	9			Glenrose Road, Dor., Public way, fro Adams Street to 55 St. Marks Road.	om 519 16		
				rading broot to 55 St. Marks Road.	43		
Glendower Road, W.R., Public way, fro Kittredge Street to 485 Poplar Street.	111 514			02124	7		
	10			02124			
5 02131	6			Glenside Avenue, W.R., Public way, f Glen Road to approximately 35.			
02131				southwesterly.	11		
					76		
Glenellen Road, W.R., Public way, f	rom 8			02130	2		
Glenhaven Road to 185 Stimson Street.	20				from		
1 - 55, 4 - 78	20 16			Glenvale Terrace, W.R., Public way opposite 9 Chestnut Square to 239 La			
	6			Street.	19		
	6 02132				46 2		
	02132			02130	2		
				1			

Street	WdPrec	Dist PWD Zip	Street	Wd	Prec Dist PWD Zip
Glenville Avenue, Bri., Public way, Allston Street to 179 Harvard Avenue.	from 114			*Glines Avenue, W.R., Private way, from School Street to southwesterly.	n 64 11
1 - 33, 2 - 36	21			Sensor Succe to Southwesterry.	57
	5 9				2
	4			02119	
	02134			Gloria Road, W.R., Public way, from	
37 - 137, 38 - 132	21 7			Centre Street to approximately 372	feet 20
	9			southeasterly.	20 76
	4				2
	02134			02132	
*Glenville Terrace, Bri., Private way, Harvard Avenue to approximately				Gloucester Street , B.P., from Back Street to Boylston Street.	
northeasterly.	21			Public way, from 401 Beacon Street to Boylston Street.	885
	59			*Private way, from Back Street to 401 Be	
02134	4			Street.	acon
	. 1			1 - 51	5
Glenway Street, Dor., Public way, from 640 and 682 Blue Hill Avenue to opp					8
Harvard Street.	00100 1 10				8
1 - 127, 48 - 70	14			0	2115
	6 4			2 - 52	5
	3				9
	02121				8 1
2 - 44	14			0	2115
	3 4			Glover Court, S.B., Public way, from	35
	3			Woodward Street to approximately 189	
	02121			southwesterly.	7
74 - 194, 131 - 195	14 2				62 5
	4			02127	5
	3			*	
02121				*Glover Place, Dor., Private way, from 6	
Glenwood Avenue, H.P., Public way,				Church Street to northeasterly.	15 43
Washington Street to 858 Truman Parl after an interval, from Glenwood	2				3
Footway at the Neponset River Reser				02122	
approximately 150 feet northwest of				*Goddard Street, Bri., Private way, from	n 24
Street at the M.B.T.A. Railroad.	10			Seattle Street to approximately 127	
1 - 115, 2 - 120	18 18			southwesterly.	22
	5				19 4
	8			02134	4
127 - 155, 132 - 148	02136 18			Goethe Street, W.R., Public way, from	10
127 155, 152 140	17			Schiller Road to Boston and Dedham Boundary	
	5			Line.	20
	8 02136			6	15
				6 02132	6
Glenwood Avenue Footway, H.P., Public way, from 54 Glenwood Avenue at the Neponset					141
River Reservation to opposite 858				Goff Street , H.P., from 5 Asheville Road to Sherrin Street.	141
Parkway.	18			Public way, from 141 Sherrin Street to	50
-	18			Lodgehill Road.	
5 02136	8			*Private way, from 50 Lodgehill Road	to 5
				Asheville Road.	18 22
Glide Street, Dor., Public way, from Street to 51 Oakton Avenue.	99 Minot 16			5	8
Sheet to 51 Oakton Avenue.	93			02136	
	7			Gold Street, S.B., Public way, from	137
02122				Dorchester Street to 209 D Street and after	

Street	WdPrec I	Dist PWD Zip	Street	Wd	Prec Dist PWD Zip
interval, from 50 B Street to the So Haul Road.	outh Boston				56 2
1 - 53, 2 - 50	6			02130	
	1 2			Goodridge Alley, B.P., Private way, from Charter Street to northeasterly.	om 39 3
	5			charter street to northeasterry.	21
151 - 239, 152 - 238	02127 6				1
,	3			02113	
	2 5			Goodridge Court, B.P., Private way,	
	02127			Goodridge Alley to northwesterly.	3 21
241 - 287, 244 - 286	7				1
	4 2			02113	
	5			Goodway Road, W.R., Public way, fro	om 87
	02127			Bourne Street to 99 Florian Street.	19
	C			6	12 2
*Goldfinch Court, W.R., Private West Main Street at Deering Road to				02130	2
Street at Field Sparrow Way.	14				
1 5	84			*Goodwin Court, S.B., Private way, fr	
02126	7			Ward Street at Preble Street to northeaster	ly. 7 62
02126					5
*Goldsmith Place, W.R., Private wa	y, from 526			02127	
Centre Street to southeasterly.	19			Goodwin Place, B.P., Private way, fro	om 73
	46 2			Revere Street to northerly.	5
02130	2				48 1
Goldsmith Street, W.R., Public way				02114	1
Centre Street to between 47 and 60 Street.	-			Gordon Avenue, H.P., from near 1319 Street to northwesterly.	River
1 - 13, 2 - 46	19 9			Public way, from near 1319 River Str	
	6			approximately 140 feet northwest of Street.	Horton
	2			*Private way, from the end of the public	way to
45 - 51, 48 - 50	02130 11			northwesterly.	18
45 - 51, 48 - 50	9			norm westerry.	12
	6			5	8
	2			02136	
	02130			*Gordon Place, Dor., Private way, from a	near 32
Goodale Road, Dor., Public way, from 1215 and 1243 Blue Hill Aven				Leonard Street to northwesterly.	15
Wellington Hill Street.	14				63 3
5	14			02122	5
4 02126	7			Gordon Street, Bri., Public way, from	1427
Goodenough Street, Bri., Public way	y, from 290			Commonwealth Avenue to 58 North I Street.	
North Beacon Street to approximate	ely 297 feet			1 - 47, 2 - 44	21
southeast of 5 Barker Street. 1 - 43	22				6
1 15	11				9 4
	9				02134
	4 02135			48 - 98	21
2 - 108, 53 - 105	02135 22				7 9
,	12				4
	9				02134
	4 02135			51 - 107	21
					9 9
Goodrich Road, W.R., Public way Centre Street to approximately					4
northwesterly.	19				02135

Street	WdPrec	Dist PWD Zip	Street	Wd	Prec	Dist PWD	Zip
Gordon Street, W.R., Public way, from ne opposite 500 Amory Street to Elm Street	et at 2			02	9 128		
Everett Street.	19 66 2			Governor Eustis Square, Rox., at the junctio Eustis Street and Harrison Avenue.	8		
02130					47 10		
Gore Street, Rox., Public way, from 716 Street to 30 Terrace Street.	Parker 10			02119			
02120	58 10			Governor Shirley Square, Rox., at the junc of Dudley Street, Dunmore Street and Hamp Street.			
Gorham Street, Bri., Public way, from of 42 Brainerd Road to 1284 Common				02119	77 10		
Avenue.	21 59 4			*Grace Court, S.B., Private way, from 788 I Third Street to northerly.	East 6		
02134	4			Third Street to normerry.	72 5		
*Gould Street, Bri., Private way, fro Litchfield Street to Telford Street.	om 99			02127	5		
1 - 10	22 2			Grace Street, Dor., Public way, from 18 Ro Street to 15 Walton Street.	17		
	9 4				94 7		
	02135			02124			
11 - 20	22 5 9			Grafton Street, Dor., Public way, from Buttonwood Street to 908 Dorchester Avenue			
	4 02135			02125	3		
Could Street W.P. from 50 Pollo Avenue				02125			
Gould Street, W.R., from 59 Belle Avenue Spring Street. Public way, from 276 Spring Stree approximately 152 feet southeast of Avenue.	et to			*Graham Court, Dor., Private way, ff Enterprise Street at the rear of 68 Willow Co to northwesterly.	ourt 7 82		
*Private way, from the end of the public v 59 Belle Avenue.	-			02125	3		
6	20 16 6			Graham Terrace, W.R., Public way, from Maple Street to approximately 198			
02132	0			southwesterly.	20 18		
Gouldville Terrace , Dor., Public way, opposite 92 Brook Avenue to approximate feet southwesterly.				6 02132	6		
	11 3			Grampian Way , Dor., Public way, from Savin Hill Avenue to 184 Savin Hill Avenue.			
02125	midion			3	3		
Gove Street, E.B., Public way, from 89 Me Street to Reverend Anthony Ciao Footw from Reverend Anthony Ciao Footw approximately 80 feet southeast of C	ay and ay to			02125 Granada Avenue, W.R., Public way, fropposite 39 Ethel Street to 181 Metropol			
Street.	1			Avenue.	18 10		
1 - 47, 2 - 66	1 4 1			5 02131	6		
	1 9			Granada Park, W.R., Public way, from	46		
51 - 63	02128			School Street to approximately 438 southwesterly.			
	1 9			02110	2		
67 - 199, 68 - 200	02128 1 2			02119 Granby Street, B.P., Public way, from B Street to 675 Commonwealth Avenue.	ack		
	1						

Street	WdPrec	Dist PWD Zip	Street	Wd	Prec Dist PWD	Zip
Odd	5 10 8 1			*Grant Road, Dor., Private way, from Rosseter Street to southwesterly.	49 14 44	
	02215			02121	3	
Even	21 2 8 1 02215			Grant Street, Dor., Public way, from 31 Cresc Avenue to 20 Harbor View Street.	2001 13 73 3	
Grandview Street, W.R., Public way, from	m 465			02125		
Beech Street to approximately 450 southwesterly.	feet 18 11 6			*Grant's Court, Chsn., Private way, from North Mead Street to southeasterly.	2 51	
02131	0			02129	1	
Granfield Avenue, W.R., Public way, Fawndale Road to opposite 4085 Wash Street. 5 02131				Grantley Street, H.P., Public way, from 1- Hyde Park Avenue to the Neponset Ri Reservation.		
Granger Street, Dor., Public way, fro Clayton Street to opposite 31 Duncan Stree Odd	et. 15 8			Granville Street, Dor., Public way, from oppo 472 Gallivan Boulevard to 80 Milton Street.		
	3 3 02122			02124 Grassmere Road, H.P., Public way, from		
Even	15 6 3 3			Deforest Street to 60 Hallron Street. 5 02136	18 22 8	
Granite Avenue, Dor., Public way, from Gallivan Boulevard to the Boston and I Boundary Line.				Gravel Lane, Chsn., Private way, from Harvard Square to 18 Main Street.	25 2 11	
Note; the portion of Granite Avenue, f				02129	1	
Milton Street to the Boston and I Boundary Line, is under the care, contro- custody of the MassDOT. 1 - 165, 2 - 172	ol and 16			Gray Street, B.P., Public way, from 40 Berke Street to 35 Clarendon Street.	eley 5 12 1	
	12 3			02116	1	
At the Neponset River.	7 02124 17			Grayfield Avenue, W.R., Public way, from Corey Street to opposite 182 Mt. Vernon Stre		
	13 3			12	66	
	7 02124			02132		
*Grant Place, Dor., Private way, from Washington Street to northwesterly.				Grayson Street, Dor., Public way, from betw 607 and 625 Gallivan Boulevard to 176 Mil Street.		
02124				02124 Creater Bood W.B. Dublic way from 1	701	
*Grant Place, H.P., Private way, from Hyde Park Avenue to Providence Street. 5	1231 18 13 8			Greaton Road, W.R., Public way, from 1 Centre Street to 528 Weld Street. 1 - 61, 2 - 60	20 7	
02136	0				6 6	
				02	132	

Street	WdPrec	Dist PWD Zip	Street	Wd	Prec Dist PWD	Zip
62 - 152, 63 - 149	20				3	
	19			75 117 02 114	02124	
	6 6			75 - 117, 92 - 114	17 3	
	02132				4	
Green Street, Chsn., Public way,	from 190				3	
Bunker Hill Street to 169 Main Street.					02124	
1 - 17	2			Greenbrook Road, H.P., Public way, fr		
	1			Austin Street to 8 Chestnut Street.	18 12	
	1			5	2	
2 54	02129			02136		
2 - 56	2 3			Greendale Road, Dor., Public way, fr		
	1			Courtland Road to opposite 159 Wellingt		
	1			Street and at the rear of 663 Morton Street	t. 14 14	
21 - 57	02129 2			4	7	
21 37	5			02126		
	1			Greenfield Road, Dor., Public way, fro		
	1 02129			Cummins Highway at Weybosset Str		
61 - 91, 64 - 98	2			Greenfield Road Footway at and und M.B.T.A. Railroad.	ier the	
	4			57 - 145	18	
	1				21 5	
	02129				8	
Green Street, W.R., Public way, from 6	40 Centre				02126	
Street to 3345 Washington Street.				62 - 86	18 5	
1 - 141, 2 - 140	19 6				5	
	6				8	
	2			92 - 210, 149 - 207	02126 18	
147 - 217	02130 11				6	
	7				5 8	
	6 2				02126	
	02130			Greenfield Road Footway, Dor., Public	c way	
154 - 210	11			from opposite 57 Greenfield Road		
	6 6			Hollingsworth Street.	mirroto	
	2			Note; this street, runs parallel, with the portion of Rector Road, as it exits, from	n under	
	02130			the tracks of the M.B.T.A. Railro	ad to	
Greenbaum Street, S.B., Public v				Hollingsworth Street.	18 44	
Dorchester Avenue opposite 1 West to opposite 71 Foundry Street.	Broadway 6				8	
to opposite (11 cultury Street.	12			02126		
02127	5			Greenhalge Street, Dor., Public way, fro		
	0			Columbia Road to 47 Roseclair Street.	7 92	
Greenbrier Street, Dor., Public way, 23 Bowdoin Street to opposite 388 Par					3	
1 - 29, 2 - 28	15			02125		
	5			Greenheys Street, Dor., Public way, fro		
	4 3			Magnolia Street to opposite 21 Mascoma	Street. 14	
22 (5	02124			1	43	
33 - 67	17 1			02121		
	4			02121		
	3			Green Hill Street, Dor., from 40 Mill Steasterly.	treet to	
34 - 90	02124 17			Public way, from 40 Mill Street to 14 B	lanche	
	2			Street.		
	4					

Street	WdPrec	Dist PWD Zip	Street	Wd	Prec	Dist PWD	Zip
*Private way, from 14 Blanche Street to east	erly. 16			Greenville Park , Rox., Private way, fro Greenville Street to southwesterly.	m 7 12		
2	37				17 10		
02122				02119			
Greenley Place, W.R., Public way, from Green Street to approximately 346 northeasterly.				Greenville Street, Rox., Public way, opposite 210 Dudley Street to 40 Wint Street.	hrop		
	66 2			Odd	12 1 7		
02130				0	10 2119		
*Greenmount Place, Dor., Private way, fro Greenmount Street to southwesterly.	m 16 15 43			Even	8 4 7		
02125	3			0	10 2119		
Greenmount Street, Dor., Public way, from Dorchester Avenue to 152 Pleasant Street.	1187 15 43 3			Greenwich Court, Rox., Public way, from Greenwich Street to approximately 100 southwesterly.			
02125 Creanach Street Der Dublie weg from	1000			02120	10		
Greenock Street, Dor., Public way, from Blue Hill Avenue to 390 Harvard Street.	1009 14 11 7			Greenwich Park, B.P., Public way, Claremont Street to 511 Columbus Avenue.	from 4		
4 02124	/				47 1		
Greenough Avenue, W.R., Public way,				02118	1		
opposite 763 Centre Street to 73 Elm Street Odd	19 9			Greenwich Street, Dor., Public way, from Dorchester Avenue to 139 Freeport Street.	1396 15 63		
	6 2			02122	3		
Even)2130 19			02122 Greenwich Street, Rox., Public way, from	. 27		
	6 6 2			Warwick Street to opposite 12 Westmi Street.	nster 9		
(2130				37 10		
Greenough Lane, B.P., Public way, from	m 23			02120			
Charter Street to 438 Commercial Street. Odd	3 1			Greenwood Avenue, H.P., from opposite Metropolitan Avenue at Greenwood Squa 109 Providence Street.			
(1 1)2113			Public way, from opposite 630 Metropo Avenue at Greenwood Square to 994 Hyde Avenue and 2 Thatcher Street.			
Even	3 2 1			*Private way, from 989 Hyde Park Avenu 109 Providence Street.	18		
(1)2113			5 02136	14 8		
*Greenough Park, W.R., Private way, fro Greenough Avenue to northeasterly.	m 18 19 66 2			Greenwood Circle, H.P., Public way, from Greenwood Avenue to approximately 270 southwesterly and northwesterly.			
02130				5 02136	8		
Greenview Avenue, W.R., Public way, from Centre Street to 10 Warren Square abuttin Greenview Avenue.				*Greenwood Park, Dor., Private way, opposite 120 Park Street to northwesterly.	from 16 13		
02130	2			02122	7		

Street	WdPrec	Dist PWD Zip	Street	Wd	Prec	Dist PWD	Zip
Greenwood Square, H.P., at the junc Central Avenue, Greenwood	ction of Avenue,			02122	3		
Metropolitan Avenue and Westminster St	14			Griggs Place, Bri., Private way, from 47	Allston		
5 02136	8			Street to Higgins Street. Odd	21 6		
Greenwood Street, Dor., Public way opposite 15 Erie Street to 139 Harvard St					9 4		
1 - 23	14 6			Even	02134 21		
	4			Even	21 7		
	3				9		
2 - 150, 25 - 149	02121 14				4 02134		
,,	2			Griggs Street, Bri., Public way, from 59 B			
	43			Road to 1302 Commonwealth Avenue.	21		
	02121				59		
Gretter Road, W.R., Public way, from 34	4 Morev			02134	4		
Road to 237 Weld Street.	20				A West		
	66 6			Grimes Street, S.B., Public way, from 18 Eighth Street to 179 West Seventh Street.			
02131	0				22		
*~	C.			02127	5		
*Grew Avenue, H.P., W.R., Private wa 1084 Canterbury Street to southwest							
Mansur Street.	18			Groom Street, Dor., Public way, from o 19 Hillsboro Street to 21 Humphreys Street			
	95				10		
02131	8			7 02125	3		
Grew Hill Road, W.R., Public way, f	from 45				two at to		
Alpheus Road to opposite 4 Jeffers Stree				Grotto Glen Road, Rox., from 49 Day St northwesterly.			
5	8			Public way, from 49 Day Street to approxi 261 feet northwesterly.	matery		
02131				*Private way, from the end of the public			
Greycliff Road, Bri., Public way, from Commonwealth Avenue to 289 Foster St				northwesterly.	10 88		
	89				10		
02135	1			02130			
	0.0			*Grouse Street, W.R., Private way, fr	om 51		
Greylock Road, Bri., Public way, fi Allston Street to 43 Glenville Avenue.	rom 80 21			Heron Street to 4895 Washington Street.	20		
	79			6	10 6		
02134	1			02132			
	500			Grove Place, B.P., Private way, from 17	Grove		
Greymere Road, Bri., Public way, fro Washington Street to approximately 3				Street to westerly.	5		
southwesterly.	22				48 1		
9	10 1			02114			
02135	1			Grove Road, W.R., Private way, from 203	Grove		
Gridley Street, B.P., Public way, from 1	17 High			Street to 30 Overlook Road.	20		
Street to 169 Purchase Street.	3				56 6		
	61 1			02132			
02110	1			Grove Square, B.P., Public way, from 108	Myrtle		
Grieco Terrace, E.B.				Street to approximately 58 feet southerly.			
Note; see Anthony J. Grieco Terrace.					48 1		
*Griffin Court, Dor., Private way, f	rom 38			02114			
Clayton Street to approximately 8				Grove Street, B.P., Public way, from	m 310		
southeasterly.	15			Cambridge Street to 109 Myrtle Street.	5		
	63				48		

Street	WdPrec	Dist PWD Zip	Street	Wd	Prec	Dist PWD	Zip
	1				20		
02114				7	66		
Grove Street, W.R., Public v and opposite 2383 and 2403	Centre Street to the			02131			
Boston and Dedham Boundar 1 - 381	zu 20			Guest Street, Bri., Public way, from E Street to opposite 135 Market Street.	verett 22		
	15				59		
	6 6			02125	4		
	02132			02135			
2 - 56	20			Guild Row, Rox., Public way, from 6 Malco Boulevard to opposite 2430 Washington Str			
	5			Boulevaru to opposite 2430 washington Su	95		
	6				7		
	02132			10 02119			
62 - 382	20						
	3 6			Guild Street, Rox., Public way, from 46 Lan Avenue to opposite 2574 Washington Street			
	6			Avenue to opposite 2374 washington Street	t. 9 57		
	02132				10		
*Grove Terrace, W.R., Priv	vate way from 63			02119			
Grove Street to southwesterly				Guilford Street, Bri., Public way, fro			
	15			Pomeroy Street to 21 Saunders Street.	21		
6 02132	6				69 4		
				02134			
Groveland Street, Dor., H opposite 233 Manchester S				Gurney Street, Rox., Public way, from	660		
Street.				Parker Street to Station Street opposite	133		
Odd	17			Halleck Street and also to near 1427 Tre Street.	mont		
	14			Note; this street, goes in two diff	ferent		
	7			directions, one to Station Street and or	ne to		
	02126			Tremont Street.	9		
Even	18 1				47 10		
	4			02120			
	7 02126			Gustin Street, S.B., Public way, from 220 Colony Avenue to approximately 174			
Grovenor Road, W.R., Pub				northeasterly.			
Centre Street to 14 Pond Street				Note; there is a branch to Gustin Street, f point approximately 32 feet southeast of			
	56 2			Colony Avenue to approximately 45			
02130	2			southeasterly.	7		
Grover Avenue, W.R., Priv	rate way from 71				52 5		
Wyvern Street to southwester				02127	5		
<i>(</i>	12			Gwinnett Street, H.P., Public way, from n	aar 7		
6 02131	2			Marston Street to near 193 West Street.	18 18		
	D-111: C				22		
Guernsey Street, W.R., H opposite 1569 Centre Street to				5 02136	8		
sposite 1969 Contro Subort in	s 2 . colocit buot.			02130			



Street

194

Street W	dPrec Dist PWD Zip	Street	Wd	Prec Dist PWD
H Street, S.B., Public way, from 1482 Columb Road to opposite 462 East First Street.			Line.	2 71
1 - 29, 2 - 56	6 5		02129	1
41 - 71, 60 - 84	2 5 27 6 4		Hadwin Way, W.R., Public way, from Harding Road to between 580 and 598 H Park Avenue.	yde 18 75
	2 5		02131	6
94 - 138	27 6 6 2		Hagar Street, W.R., Public way, from 11 E Street to 16 Thomas Street.	19 86
021	5		02130	2
95 - 209	27 7 3 2		Halborn Street, Dor., Public way, from Delhi Street to 181 West Selden Street.	174 19 24
021	5		02126	7
146 - 210 021	7 2 2 5		 Hale Street, H.P., from 103 Gordon Avenue the Stony Brook Reservation. Public way, from 103 Gordon Avenue to Emi Street. *Private way, from Emmet Street to the Store 	met
*H Street Place, S.B., Private way, from 47			Brook Reservation.	18
	6 42 5		5 02136	12 8
02127			Haley Street, Rox., Public way, from opposit	te 4
5	ely 20		Dennison Street to 160 Harrishof Street.	11 37 10
	66 6		02119 Half Moon Place, B.P., Private way, from 2	207
02167 Hackensack Court, W.R., Public way, from Hackensack Road to approximately 350 fe southeasterly.			Franklin Street to opposite 85 Wendell Street.	
-	66 6		Half Moon Street, Dor., Public way, from Lingard Street to 65 Magnolia Street.	13
Hackensack Road, W.R., Public way, from Crehore Road to the Boston and Brookli	ne		02125	47 3
	20 66 6		Halford Road, W.R., Public way, from Church Street to 87 Theodore Parker Road.	20 19
Hackensack Terrace, W.R., Public way, from	90		6 02132	6
Hackensack Road to approximately 316 fe southerly.			Halifax Street, W.R., Public way, from oppo 15 Pond View Avenue to 409 South Hunting Avenue.	gton 19
02167	-			36 2
	5 12		02130 *Hall Place, S.B., Private way, from 645 E	
02116	1		Fifth Street to southerly.	6 62
Hadley Street, Chsn., Public way, from 35 Park Street to the Boston and Somerville Bounda			02127	5

Street	WdPrec	Dist PWD Zip	Street	Wd	Prec Dist PWD) Zip
Hall Street, W.R., Public way, from 53 Street to 146 South Street.	11			5 02126	7	
6 02130	10 2			Hallron Street, H.P., Public way, from Deforest Street to approximately 175 feet n	orth	
Hallam Street, Dor., Public way, from				of MacDonald Street.	18 22	
26 Auckland Street to 1064 Dorchester	13			5 02136	8	
9 02125	33			Halsey Road, H.P., Public way, from opposit Cranmore Road to 5 Van Brunt Street.	18	
				5	17 8	
Halleck Street, Rox., Public way, from				02136		
Street between Mindoro Street and Park to Station Street between Mindoro S Parker Street.				Hamblen Street, Chsn., Private way, from Arlington Avenue to southwesterly.	1 90 2 71	
i unter street.	47			02120	1	
02120	10			02129	Douls	
Hallet Street, Dor., Public way, from 4 Street to approximately 214 feet south Hill Top Street at the Southeast Express	east of 4			Hamilton Park, H.P., bounded by Hyde I Avenue, Clifford Street, Parkson Street Stanbro Street. Note; this park, is under the care, control	and	
1 - 35	16			custody of the D.C.R.	18	
	9 3			5	20 8	
	7 02122			02136		
2 - 30	16			*Hamilton Place, B.P., Private way, f		
	10 3			between 110 and 125 Tremont Street southeasterly.	3	
	7 02122				61 1	
34 - 72, 37 - 151	16 12			02108		
	3 7			Hamilton Street, Dor., Public way, from Columbia Road to 132 Homes Avenue.		
	02124			1 - 67, 2 - 68	15 1	
Hallet-Davis Street, Dor., from 1 Hill T to opposite 24 Marsh Street.	op Street				3 3	
Public way, from 1 Hill Top Street to 20 Street.	4 Milton			69 - 160 02	2125 15	
*Private way, from opposite 24 Marsh	Street to			09 - 100	2	
204 Milton Street.	16 12				4 3	
3	12 7			02 70 - 138	2125 15	
02124				/0 - 156	3	
Halliday Street, W.R., Public way, from 149 and 167 Bourne Street to betwee					3 3	
100 Neponset Avenue.	19 12			02 158 - 234, 187 - 229	2125 15	
6	2			130 - 234, 107 - 227	7	
02131					3 3	
*Halloway Street, Rox., Private wa Alliance Way to Amory Street.	ay, from 11			02 162 - 185	2122 15	
Amanee way to Amory Succe.	46			102 103	2	
02119	2				4 3	
Hallowell Street, Dor., Public way, f				02	2122	
Cummins Highway to approximately northeast of 2 Newcastle Street.				Hamilton Street, H.P., Public way, from Neponset Valley Parkway to 16 Stanbro St and after an interval, from 14 Parkson Stree	treet et to	
				approximately 240 feet southwest of	4/	

Street	WdPrec	Dist PWD Zip	Street	Wd	Prec	Dist PWD	Zip
Millstone Road.	18				1		
5	20 8			59 - 77 and the State House.	02114 5		
02136	0			39 - 77 and the state House.	3		
Hamlet Street, Dor., Public way, from 33	Belden				8 1		
Street to 622 Columbia Road.	7				02114		
7	10 3			Hancock Street, Chsn., Public way, from	n 61 Elm		
02125				Street to 77 Green Street.	2		
Hamlin Street, S.B., Public way, from					41 1		
Columbia Road to 467 East Eighth Street.	7 32			02129			
00107	5			Hancock Street, Dor., Public way, f			
02127	2			Columbia Road to 1245 Dorchester Ave 1 - 21, 2 - 92	enue. 13		
Hammond Street, B.P., Rox., Public way Shawmut Avenue between Kendall Stre					5		
Windsor Street to 958 Tremont Street.	9				7 3		
	37 1			27. 82	02125		
02120				27 - 83	15 1		
					3		
Hampden Street, B.P., Rox., Public way	/ from				3 02125		
850 Albany Street to opposite 385				85 - 319, 240 -296	15		
Street. 1 - 191, 2 - 182	8				4 3		
1 171,2 102	3				3 02125		
	7 10			96 - 218	13		
	02119				6 3		
188 - 208, 193 - 207	8 7				3		
	7				02125		
	10 02119			Hancock Street Stairs., Dor., Public w 58 Downer Avenue to 134 Hancock Str			
Hampstead Footway, W.R., Public way, fi	rom 15			58 Downer Avenue to 154 Hancock Su	63		
Hampstead Road to 185 South Street.	11			02125	3		
6	10 2			Hanlon Square, Rox.			
02130				Note; see Francis G. Hanlon Square.			
Hampstead Lane, W.R., Public way, fr				Hannon Street, Dor., Public way, f	rom 854		
Hampstead Road to 56 Hampstead Road.	11 10			Morton Street to 368 Norfolk Street.	14 54		
6 02130	2				7		
	200			02124			
Hampstead Road, W.R., Public way, fro Arborway to approximately 173 feet not				Hano Street, Bri., Public way, from be and 120 Braintree Street to 461 C			
of Hampstead Lane.	11			Street.	22		
6	10 2				29 4		
02130				02134	-		
Hancock Square, Chsn., at the junction of Street Main Street and Tibbett's Town W				Hanover Avenue, B.P., Public way, 1			
Street, Main Street and Tibbett's Town Wa	ay. 2 61			Hanover Street to 372 North Street.	3 11		
02129	1				1		
	m 156			02109			
Hancock Street, B.P., Public way, from Cambridge Street to 31 Mt. Vernon Street				Hanover Place, B.P., Private way, f Hanover Street to northwesterly.	from 212 3		
1 - 57, 2 - 40	3 6			Tunovol Succe to northwesterly.	31		
	1			02113	1		

Street	WdPrec	Dist PWD Zip	Street	Wd	Prec Dist PWD
Hanover Street, B.P., Public way, from C Street between North Street and Sudbur	y Street			Drive.	13 33
to approximately 213 feet northeast Commercial Street. 139 - 153, 140 - 158	of 409 3			02125	3
137 - 133, 140 - 138	6 1 1			*Harbor Shore Drive, S.B., Private v Northern Avenue to approximately northeasterly and southeasterly.	
155 - 209, 160 - 196	02108 3				12 5
	3 1			02210	
198 - 352, 211 - 357	1 02108 3 3			Harborview Lane, S.B., from Congress Northern Avenue. Note; this lane, is under the care, cc custody of the M.P.A.	
	1 1			02210	5
354 - 464, 361 - 445	02113 3			02210 Harbor View Street, Dor., Public way,	from 078
	1			Dorchester Avenue to opposite 159 Street.	
	1 02113			Odd	13 8
453 - 541, 466 - 500	3 2				3
	1 1			_	02125
	02113			Even	13 7
Hansborough Street, Dor., Public wa 1071 Blue Hill Avenue to 468 Harvard S					3 3
10/1 Blue fill Avenue to 408 Harvard S	11 11				02125
4 02124 Hansford Street, Rox., Public way opposite 150 Warren Street to approx				Harcourt Street, B.P., Public way, from Huntington Avenue to approximately southeast of 38 St. Botolph Stree M.B.T.A. Railroad.	266 feet t at the 4
155 feet westerly.	12 17				22 1
	10			02116	
02119 Hanson Street, B.P., Public way, fre Shawmut Avenue to 540 Tremont Street.				Harding Road, W.R., from 290 Highway to approximately 360 feet a southeast of 10 Stella Road. Public way, from 290 Cummins Highw Stella Road.	north and
02118	1			*Private way, from 10 Stella	Road to
Harbell Terrace, Dor., Public way, from 38 Leonard Street to approximately southwesterly.				approximately 360 feet north and south 7	18 56
,	83 3			02131	
02122	3			Hardwick Street, Bri., Public way, from	
Harbor Street, S.B., Private way, from D Avenue to Northern Avenue.	6			80 Bigelow Street to 70 Dunboy Street.	22 79 4
	12 1			02135	
02210				Hardwick Terrace, Bri., Public way, Hardwick Street to approximately	
Harbor Crest Court, Dor., Private wa Peninsula Place to Peninsula Place.	ny, from 13 33			northeasterly.	22 79
02125	3			02135	4
Harbor Point Boulevard, Dor., Priva from 270 Mt. Vernon Street to Sout				Hardy Street, S.B., Public way, from 724 East Eighth Street to 164 Marine R	

Street	WdPrec	Dist PWD Zip	Street	Wd	Prec Dist PWD Zip)
00107	5			2 - 50	12	
02127 Harlem Place, B.P., Private way, from	522				5 7	
Washington Street to northwesterly.	3				10 02119	
	82 1			52 - 88	12 2	
02111					7	
Harlem Street, Dor., Public way, from Glenway Street to 49 Greenwood Street.	n 106 14				10 02119	
	24 3			53 - 87	12 8	
02121	3				7 10	
Harleston Street, Rox., Public way, from					02119	
Calumet Street to 220 Parker Hill Avenue.	58			90 - 164	12 2	
02120	10				7 10	
Harley Street, Dor., Public way, from 58	Roslin			166 209	02121	
Street to 31 Welles Avenue.	17 94			166 - 208	12 8	
02124	7				7 10	
Harlow Street, Dor., Public way, from 15 F	alsom			210 - 250	02121 12	
Street to approximately 220 feet northw	vest of			210 230	9	
opposite 32 Howard Avenue.	13 27				7 10	
02125	3				02121	
Harmon Street, Dor., Public way, fron				Harriet Street, Bri., Public way, Faneuil Street to 78 Parsons Street.		
Cummins Highway to 117 Greenfield Road	d. 18 21			1 - 65, 2 - 82	22 12	
5 02126	8				9 4	
Harmony Street, E.B., Public way, from	n near			(0, 0)	02135	
519 Bennington Street to opposite 2 H	Iorace			69 - 81	22 11	
Street.	1 11				9 4	
1 02128	9			86 - 98, 87 - 99	02135 22	
Harold Park, Rox., Public way, from 30 H				00 - 70, 07 - 77	10	
Street to approximately 200 feet southeaste	erly. 12				9 4	
5 10	7				02135	
02119				*Harrington Avenue, Rox., Private between 47 and 59 Centre		
				northwesterly.	11	
					17 10	
Harold Street, Rox., from Harold Park Martin Luther King Jr. Boulevard to betwee				02119		
and 56 Seaver Street. Public way, from Harold Park near Martin 1	Luther			Harris Avenue, W.R., Public way, Alveston Street to 726 Centre Street.	19	
King Jr. Boulevard to opposite 46 Hol Street and after an interval, from 100 Wau	lander				66 2	
Street to between 32 and 56 Seaver Street.				02130		
Private way, from 46 Hollander Street Waumbeck Street.				Harris Street, B.P., Public way, Hanover Street to 346 North Street.	from 415 3	
1 - 49	12 3				11	
	7 10			02109	1	
	02119			Harris Way, B.P.		

Street	WdPrec	Dist PWD Zip	Street	Wd	Prec Dist P	WD Zip
Note; see Brannon-Harris Way.				971 - 1191, 998 - 1192	8	
Harrishof Street, Rox., Public wa between 81 and 112 Humboldt Av approximately 89 feet northwest of Street	renue to				4 7 10 02119	
Street. 81 - 131, 82 - 120	12 2 7 10			1195 - 1211, 1196 - 1214	12 1 7 10 02119	
128 - 140, 133 - 147	02121 12 8 7			Harrison Avenue Extension, B.P., P from 7 Avenue De Lafayette to 44 Ess		
150 - 186, 151 - 185	10 02121 11 3			02111	21	
	7 10 02119			Harrison Place, Chsn., Private way, Russell Street to northeasterly.	r, from 55 2 51 1	
Harrison Archways, B.P., Private w				02129	1	
opposite 660 Harrison Avenue to northw Note; these archways, are under the control and custody of the B.H.A.	he care, 8 12			*Harrison Street, W.R., Private way, Florence Street to 28 Marion Street. 1 - 77, 2 - 62	19	
02118	1				13 5	
Harrison Avenue, B.P., Rox., Public w 45 Essex Street to 78 Warren Street. 2 - 260, 5 - 261	ay, from 3 8			66 - 78	2 02131 19 11 5	
	8 2 1				2 02131	
262 - 400, 263 - 397	02111			Harrow Street, Dor., Public way, from Street to 41 Humphreys Street.	n Beckwith 7	
202 - 400, 205 - 577	8 2 1			7 02125	10 3	
403 - 561, 406 - 560	02118 3 7 2			Harry Agganis Way, B.P., fr Commonwealth Avenue to MassDOT. Public way, from 925 Commonwealth approximately 220 feet northerly.		
570 - 710, 587 - 681	1 02118 8 1 2			Private way, from the end of the pub MassDOT.	lic way to 21 28 4	
	1			02215		
697 - 853, 712 - 870	02118 8 2 2			Hart Place, S.B., Public way, from Eighth Street to approximately northerly.	124 feet 7	
	1/10 02118			02127	22 5	
865 - 943, 874 - 960	8 3 7 10			02127 Hartford Court, Dor., Public way, Hartford Street to approximately southeasterly.	151 feet 13	
962 - 996	02118 8				47 3	
	3 7			02125	·,	
	10 02119			Hartford Street, Dor., Public way, from 77 Howard Avenue to 23 Wayland Street		

Street	WdPrec	Dist PWD Zip	Street	Wd	Prec	Dist PWD	Zip
1 - 67, 30 - 72	13				24		
	4 7			02121	3		
2 - 16	3 02125 13			Harvard Avenue, H.P., Public way, fr Hyde Park Avenue to 1213 River Street 1 - 29, 2 - 30			
	2 7 3 02125			1 - 29, 2 - 50	18 18 5 8		
se				31 - 89, 32 - 96	02136 18		
*Hartford Terrace, Dor., Private way, Hartford Street to northeasterly.	from 6 13			51 - 69, 52 - 90	13		
	27				5 8		
02125	3				02136		
Hartland Street, Dor., Public way, fr Saxton Street to 98 Sydney Street. Odd	rom 83 13 10 3 3			Harvard Bridge, from James J. Memorial Drive (in the City of Bo Memorial Drive (in the City of Cambrid Note; this bridge, is under the care, co custody of the D.C.R.	oston) to lge).		
E.	02125			02115	1		
Even	13 8 3 3			Harvard Park, Dor., Public way, Harvard Street to approximately	150 feet		
	02125			southeasterly.	17 14		
Hartlawn Road, W.R., Public way, fro Baker Street to opposite 6 Constance Roa				02124	3		
6	16 6			Harvard Place, B.P., Private way, f Washington Street to northwesterly.	from 311		
02132					61 1		
Hartley Terrace, Bri., Public way, fr Ashford Street to opposite 24 Wadsworth	Street.			02108	-		
4	21 94			*Harvard Place, Chsn., Private way, Harvard Street to southwesterly.	2		
02134					11 1		
Hartwell Street, Rox., Public way, fr Georgia Street to 13 Schuyler Street.	rom 36 12 77			02129 *Harvard Place, H.P., Private way,			
02121	10			Harvard Avenue to northeasterly.	18 18		
Harvard Avenue, Bri., Public way, fro Cambridge Street to the Boston and Br				5 02136	8		
Boundary Line. 1 - 91, 2 - 94	21 4 9			Harvard Square, Chsn., Public way, Harvard Street to approximately 80 fee and after an interval, from 25 Harvard 47 Harvard Street.	t easterly Square to 2		
	4 02134				11 1		
101 - 243, 112 - 194	21			02129	-		
	5 9 4			Harvard Street, B.P., Public way, from 136 and 150 Harrison Avenue to near 7 Street.			
202 - 230	02134 21				82		
	3 9			02111	1		
	4			Harvard Street, Chsn., Public way, fro	m 1 City		
W 1 1 1 1 1 1 1 1 1 1	02134			Square to 92 Main Street.	2 11		
Harvard Avenue, Dor., Public way, fi Harvard Street to 285 Washington Street.					11		

Street	WdPrec	Dist PWD Zip	Street	Wd	Prec Dist PWD	Zip
02129	1			02	7	
Harvard Street, Dor., Public way, fro Cummins Highway to 345 Washington St 1 - 139	14 14 2			Harvard Terrace, Bri., Public way, from Harvard Street to approximately 285 to westerly.	67 čeet 21 49	
	4 3			02134	4	
2 - 112	02124 17 1 4 3			Harvard Way, Bri., Private way, from No Harvard Street near Soldiers Field Road southeasterly.		
114 - 190, 141 - 167	02124 14			02134	4	
114 - 170, 141 - 107	2 4 3			Harvest Street, Dor., Public way, from Boston Street to 825 Dorchester Avenue.		
171 211 102 249	02124			Odd	7 8	
171 - 211, 192 - 248	14 7				2 3	
	4 3			02 Even		
215 227 210 222	02124			Even	9	
215 - 337, 310 - 332	14 9				2 3	
	4 3/7			02	125	
341 - 537, 342 - 538	02124 14 11 4			Harvest Terrace, Dor., Public way, from Harvest Street to approximately 147 f northeasterly.		
	7			02125	3	
541 - 739, 556 - 654	02124 14 8 4			Harvester Street, Bri., Public way, from Everett Street to 1 Sinclair Road.	22	
	7				59 4	
544 - 552	02126 14			02134		
674 - 942	14 4 7 02126 18			*Harvey Steel Road, Bri., Private way, fr opposite 95 Everett Street (lower section) approximately 72 feet northwesterly.	to 22 54	
012-2	3			02134	4	
759 - 1145	5 7 02126 18 7			Harwood Street, Dor., Public way, from betwee 106 and 116 Lucerne Street to 9 Willowwo Street.		
	5 7			4 02124	7	
944 - 1060	02126 18 21 5				20 22 19	
	7 02126			02134	4	
Austin Farm, Boston State Hospital.	14 11 4			Haslet Street, W.R., Public way, from 14 Meters Street to 95 Roslindale Avenue.	calf 20 25	
	7 02124			02131	6	
Prendergast Camp.	18 21 5			Hastings Street, W.R., Public way, from betwee 4 and 28 Corey Street to 26 Montview Street.	een	

Street	WdPrec	Dist PWD Zip	Street	Wd	Prec	Dist PWD	Zip
Odd	20 18			Haven Street, B.P., Public way, from R Street between Cumston Street and Wash	nington		
	6 6			Street to 446 Shawmut Avenue.	9 12		
Even	02132 20			02118	1		
	12 6 6			Haverford Street, W.R., Public way, free Cornwall Street to 2 Germania Street.	11		
	02132				61 2		
Hatch Street, S.B., Public way, from 62 Eighth Street to 78 Marine Road.	5 East 7			02130			
	22 5			Haverhill Street, B.P., Public way, from At "Rip" Valenti Way between Beverly Street Canal Street to Causeway Street be	eet and		
02127				Beverly Street and Canal Street.	hween		
Hathaway Street, W.R., Public way, fro				Odd	3		
Bardwell Street to 790 Centre Street.	19 96				4 1		
	2				1		
02130				_	02114		
Hatherly Road, Bri., Public way, from be	etween			Even	3		
149 and 163 Chestnut Hill Avenue to op					1		
21 Portina Road.	22 99				1		
	4				02114		
02135 *Hathon Square, Chsn., Private way, fro				Havey Street, W.R., Public way, from op 11 Alder Street to 139 Durnell Avenue.	20		
Main Street to northeasterly.	201				25 6		
	11			02131			
02129	1			Haviland Street, Rox., Public way, fro Hemenway Street to 151 Massachusetts A			
*Hatton Footway, Dor., Private way, fr	om 20				46		
Frost Avenue to northeasterly.	16 10 7			10 02115	8		
02122	/			Haviland Terrace, Rox., Private way,	from		
Haul Road, S.B.				Haviland Street between Massachusetts A and Public Alley No. 909. Note; Haviland Terrace, is a 5 foot passa	Avenue		
Note; see South Boston Haul Road. Hautevale Street, W.R., from 519 Poplar	Street			running parallel, with a portion of Public No. 909.			
to northwesterly.					68		
Public way, from 519 Poplar Stree approximately 209 feet northwest of 15 Street.				02115	10		
*Private way, from the end of the public northwesterly.	way to 18			Havre Street, E.B., Public way, from Bennington Street to 152 Sumner Street. 1 - 37, 2 - 38	n 123 1		
-	11				3		
5 02131	6				1 9		
	270				02128		
Havana Street, W.R., Public way, from Beech Street to approximately 446				42 - 164, 51 - 165	1		
northeasterly.	20				4		
	95				1 9		
02131	6				02128		
	. 1117			171 - 309	1		
Havelock Street, Dor., Public way, from Blue Hill Avenue to 640 Morton Street.	n 1117/ 14				5 1		
	11				9		
4 02124	7			174 - 290	02128		
02124				1/4-270	1 6		
				I	-		

Street	WdPrec	Dist PWD Zip	Street	Wd	Prec Dist PWD	Zip
	1 9			02120	10	
	02128			Haydn Street, W.R., from 4581 Washing	gton	
Hawes Street, B.P., Public way, free Congress Street to opposite 44 Kilby Stree				Street to northwest of 31 Nikisch Avenue. Public way, from 4581 Washington Street opposite 31 Nikisch Avenue.	t to	
02109	1			*Private way, from 31 Nikisch Avenue	to 20	
Hawkins Street, B.P., Public way, from	Bowker			northwesterly.	20 95	
Street to 25 New Chardon Street.	3 61			02131	6	
02114	1			Hayes Road, W.R., Public way, from 140 B Street to 4357 Washington Street.	irch 20	
*Hawley Place, B.P., Private way, from	n Arch				25 6	
Street between Franklin Street and Mil to Hawley Street.	k Street			02131	0	
	61 1			Hayes-Joyce Way, S.B. Note; see Joyce-Hayes Way.		
02110				Haymarket Square, B.P., at the junction		
Hawley Street, B.P., Public way, from 2 Street to approximately 124 feet southy	vesterly			Blackstone Street, New Chardon Street, New Washington Street and Sudbury Street.	orth 3	
and after an interval, from a point approx 143 feet northeast of 40 Franklin Stree					61 1	
Summer Street.	3			02111	1	
02110	68 1			Haynes Street, E.B., Public way, from Marginal Street to 11 Orleans Street.	1	
Hawthorne Place, B.P., Private way	, from				31 9	
William Cardinal O'Connell Way near E Street to northeasterly.				02128		
Note; not for public use.	3 58			Hayward Place, B.P., Public way, from Harri Avenue Extension to 600 Washington Street.	3	
02114	1				82 1	
Hawthorne Street, Rox., Public way, f	rom 46			02111		
Cedar Street to 174 Highland Street.	11 27			Hazelmere Road, W.R., from 95 Knoll Stree Selwyn Street. Public way, from 95 Knoll Street		
02119	10			approximately 330 feet east of Robken Road.		
				*Private way, from the end of the public way		
Hawthorne Street, W.R., from 37 F	lorence			Selwyn Street.	20 15	
Street to approximately 287 feet south opposite 28 Heathcote Street.				02131	6	
Public way, from 37 Florence Street to c 28 Heathcote Street.	pposite			Hazelwood Court, Rox., Public way, fi		
*Private way, from opposite 28 Heathcot	e Street			opposite 42 Hazelwood Street to approximate 144 feet northwesterly.	tely	
to approximately 287 feet southeasterly.	19 10			Odd	12 5	
5	6				7	
02131				02	10 119	
*Hawthorne Terrace, W.R., Private wa near 8 Ashland Terrace to 102 Hawthorne				Even	12 6 7	
10	56				10	
02131					119 2007	
Hayden Street, Rox., Public way, fro	om 136			Hazelwood Street, Rox., Public way, from r 228 Townsend Street to 401 Warren Street.		
Fisher Avenue to 225 Heath Street.	10 66			10 - 52, 43 - 45	12 6	
	00				7	

Street	WdPrec	Dist PWD Zip	Street	Wd	Prec	Dist PWD	Zip
	10 02119			Public way, from 83 Mariposa Street to Y Road at 201 Hebron Street.	uletide		
All odd numbers, (except 43 - 45).	12 5 7 10 02119			*Private way, from Yuletide Road at 201 F Street to approximately 200 feet northe Canaan Street and after an interval, from a approximately 180 feet southwest of Mes Street to Currier Street.	east of a point		
Hazleton Street, Dor., Public way, from Blue Hill Avenue to 652 Harvard Street.	14 84			1 - 79, 2 - 78	18 3 5 7		
02126	7				02126		
*Head Place, B.P., Private way, from o 40 Boylston Street to between 178 a Tremont Street.				82 - 184, 83 - 185	18 21 5 7		
Tenion breet.	82			192 - 284, 193 - 285	02126 18		
02116	1			172 - 204, 175 - 205	6		
Heath Square, Rox. Note; see General Heath Square.					5 7 02126		
Heath Street, Rox., Public way, from Co Avenue between Centre Street and New Street to 100 South Huntington Avenue.	Heath			Hecla Street, Dor., Public way, from 68 A Street to 1283 Dorchester Avenue.	15 43		
1 - 11	11 1			02122	3		
2 - 12	7 10 02130 11 4 6			Heldun Street, W.R., Public way, fro Gardner Street to approximately 57 northeast of Long Terrace.			
	10			02132			
16 - 130, 17 - 65	02130 10 7 6			Helen Street, Dor., Public way, from 59 B Street to 130B Talbot Avenue.	14 24		
	10 02130			02124	3		
69 - 105	10 5 8			Helena Road, Dor., Public way, from 671 A Street to opposite 26 Burgoyne Street.	16 87		
	10 02130			02122	7		
107 - 249, 136 - 212	10 6 6			Hemenway Street, Rox., Public way, from Boylston Street to between 409 and Huntington Avenue.			
214 - 288, 249A - 287	10 02130 10 8			1 - 149, 70 - 110	4 7 8		
	8 10 02130			2 - 64	10 02115 4		
Heathcote Street, W.R., from 220 Popla to northeast of 78 Hawthorne Street. Public way, from 220 Poplar Street	r Street				6 8 10 02115		
Hawthorne Street. Private way, from 78 Hawthorne St northeasterly.	reet to 19			114 - 198	4 8 7		
5	10 6				10 02115		
02131				151 - 253, 204 - 246	4 9		
Hebron Street, Dor., H.P., from Currier S 83 Mariposa Street.	street to				7		

Street	WdPrec	Dist PWD Zip	Street	Wd	Prec	Dist PWD	Zip
	10			02127	5		
	02115			02127			
*Hemenway Terrace, Rox., Private way, 143 Hemenway Street to northwesterly.	from 4 78 10			Henshaw Street, Bri., Public way, Cambridge Street between Elko Stree Washington Street to 386 Market Street.	t and 22 39		
02115				02135	4		
Hemlock Road, W.R., Public way, from op	posite						
51 Caledonian Avenue to 41 Gould Street.	20			*Henshaw Terrace, W.R., Private way, fro			
6	16 6			Corey Street to southwesterly.	20 18		
02132	0			6	6		
Hemman Street, W.R., Public way, from n	ear 25			02132			
Highfield Road to 230 Kittredge Street.	18			Herald Street, B.P., Public way, from near	ar 217		
5	10 6			Albany Street to 400 Tremont Street. 36 - 69, 40 - 70	3		
02131	0			50 - 09, 40 - 70	8		
Henchman Street, B.P., Public way, fro	m 35				2		
Charter Street to 450 Commercial Street.	3				1 02118		
	21			87 - 157, 88 - 156	5		
02113	1				1		
					2 1		
*Henderson Avenue, S.B., Private way, 496 East Sixth Street to northerly.					02118		
496 East Sixth Street to northerly.	6 62			Herbert Street, Dor., Public way, from 536	6 Park		
	5			Street to 39 West Tremlett Street.	17		
02127					34 7		
*Henderson Road, Dor., Private way, from	n 780			02124	/		
Adams Street to northeast of Ross Rd.	16			Herbert P. Shaughnessy Square, Rox.,	at the		
	93 7			junction of Walnut Avenue and Warren Stre			
02122					27 10		
Hendry Street, Dor., Public way, from	i 348			02119	10		
Bowdoin Street to approximately 114	feet			Herbertson Road, W.R., Public way, fro	m 19		
northwest of 3 Clarkson Street.	15 43			Eldridge Road to 30 Northbourne Road.	19		
	3			6	12 2		
02122				6 02130	Z		
Henley Street, Chsn., Public way, from no				Hereford Street, B.P., from Back Street t	o 941		
Harvard Square to the junction of 30 Park and 34 Warren Street.	Street 2			Boylston Street.	0 741		
and 54 warren Succi.	11 1			Public way, from 433 Beacon Street to Boylston Street.	941		
02129	1			*Private way, from 448 Beacon Street to Street.	Back 5		
*Henrici Street, Dor., Private way, from 59	West			Succi.	98		
Selden Street to approximately 109				02115	1		
northwesterly.	18 24			02115			
	7			*Herman Street, Rox., Private way, fro			
02126				Circuit Street to opposite 57 Regent Street.	12 17		
Henry Street, E.B., Public way, from					10		
Maverick Square to 11 Paris Street.	1 31			02119			
	9			*Heron Street, W.R., Private way, from 2	Eagle		
02128				Street to 4907 Washington Street.	20		
*Henry Sterling Square, S.B., Private	way.				10		
from General Lawrence J. Logan W	ay to			6 02132	6		
Monsignor Denis F. O'Callaghan Way.	7 72						
	72						

Street	WdPrec	Dist PWD Zip	Street	Wd	Prec Dist PWD	Zip
Herrick Street, Bri., Public way, from c 50 Hichborn Street to 97 North Beacon S				02134	4	
5	22 94			Higginson Circle, Rox., at the junction Avenue Louis Pasteur, Fenway and Park Dri		
02135				4/21		
Hesston Terrace, Dor., Public way, fi Pleasant Street to approximately 24 southwesterly.	4 feet 13 93			1/10 10 02215	8	
02125	3			*High Road, W.R., Private way, from 7 C Road to Fall Road opposite 19 Overlook Ro		
*Hester Street, Bri., Private way, fr Beechcroft Street to 47 Turner Street.	22 10			15 02132	66	
9 02135	4			High Street, B.P., Public way, from Atl Avenue opposite Rowe's Wharf to opposite Summer Street.		
*Hestia Park, Rox., Private way, fr Walnut Avenue to northwesterly.	om 67 12 37 10			02110	61 1	
02119	10			High Street, Chsn., Public way, from	36	
Hewes Street, Rox., Public way, fro Regent Street to opposite 24 Wakullah St				Monument Square to between 21 and 27 Wa Street. 17 - 53, 24 - 54	alker 2 3	
02119					1	
Hewins Street, Dor., Public way, fr Columbia Road to opposite 58 Erie Stree	14 64			02 55 - 103A	2129 2 5	
02121	3				1 1	
Hewlett Street, W.R., Public way, from Centre Street to 6 Walter Street.	n 1468 20 15 6			56 - 76	2129 2 1 1	
02131	0			0	1 2129	
Hiawatha Road, Dor., Public way, from c 1372 Blue Hill Avenue to 50 Fottler Road				80 - 142, 105 - 143	2 6 1 1 2129	
Hichborn Street, Bri., Public way, fro	um 123			High Street, Dor., Public way, from 40 Ch		
North Beacon Street to approximately southeast of Arthur Street.	97 feet 22 59			Street to 201 Hancock Street.	15 43 3	
00125	4			02122		
02135 *Hickory Avenue, Chsn., Private way, f	rom 85			Highcrest Road, W.R., Private way, from Ledge Drive to southeast of Blue Ledge Driv		
Ferrin Street to southeast of Ferrin Way.	2 21			11	56	
02129	1			02131		
Higgins Street, Bri., from 23 Allston S 222 Brighton Avenue.				Highcrest Terrace, W.R., Private way, Highcrest Road to southeasterly.	from 18 11	
Public way, from 23 Allston Street Brighton Avenue. Private way, from the end of the public wa				5 02131	6	
27 Higgins Street) to Griggs Place.	21 69			Highfield Road, W.R., Public way, fron Hemman Street to 215 Metropolitan Avenue		

Street	WdPrec	Dist PWD Zip	Street	Wd	Prec	Dist PWD	Zip
5	10 6			Public way, from 31 Fort Avenue to 38 Highl Park Avenue.	and		
02131	-			*Private way, from 38 Highland Park Avenue	e to		
*Highfield Terrace, W.R., Private way, f	rom 7			14 Cedar Park.	11		
Highfield Road to approximately 156					17		
northwesterly.	18			02119	10		
	10						
5 02131	6			High Rock Way, Bri., Public way, from Gordon Street to 42 Imrie Road.	44		
Highgata Streat Dri Dublia way from ba	twoon			Odd	21		
Highgate Street, Bri., Public way, from be 334 and 372 Cambridge Street to 14 Farr					6		
Avenue.	21				9 4		
	49			02	134		
00104	4			Even	21		
02134					7		
Highland Avenue, Rox., Public way, fr					9		
Alvah Kittredge Park to 26 Centre Street.	9			02	4		
	57 10						
02119	10			High View Avenue, W.R., from 4995 Washing Street to northwest of Cowan Avenue.	gton		
Highland Street, H.P., Public way, from Metropolitan Avenue to 36 Williams Avenue				Public way, from 4995 Washington Street approximately 565 feet northwesterly.	; to		
1 - 9	18 17			*Private way, from the end of the public way northwest of Cowan Avenue.	y to		
	5			Odd	20		
	8				10		
	02136 18				6		
12 - 134, 15 - 131	16			02	6 132		
	5			Even	20		
	8				3		
	02136				6		
Highland Street, Rox., Public way, from 162 Centre Street to 48 John Eliot Square.	near			02	6 132		
1 - 43, 2 - 70	9			*Hilary Street, Chsn., Private way, from	26		
	5			Cedar Street to 29 Cross Street.	2		
	7				31		
	10 02119			02129	1		
59 - 307, 260 - 308	11			02129			
,	1			*Hilburn Place, W.R., Private way, from	320		
	7			Poplar Street to northeasterly.	19		
	10			E CONTRACTOR OF	10		
72 - 254	02119 11			5 02131	6		
, 2 23 1	2				•••		
	7			Hilburn Street, W.R., Public way, from Metropolitan Avenue to 309 Poplar Street.	220 18		
	10			Weitopontali Avenue to 509 Popiai Street.	95		
	02119				6		
*Highland Terrace, Rox., Private way, fro	om 24			02131			
Highland Avenue to southwesterly.	9			Hildreth Street, Dor., Public way, from	20		
	57			Wildwood Street to approximately 384			
02110	10			southeasterly.	14		
02119					54		
Highland Park Avenue, Rox., Public way 87 Fort Avenue to opposite 17 Highland				02124	7		
Street.	11			Hill Street, Chsn., Public way, from opposite	31		
	17			Cook Street to 27 Sackville Street.	51		
02110	10			Note; this street, is a dead end street at	the		
02119				Sackville Street end.	2		
Highland Park Street, Rox., from 14 Ceda to 31 Fort Avenue.	r Park				51		

Street	WdPrec	Dist PWD Zip	Street	Wd	Prec Dist PWD	Zip
	1			Hillsdale Street, Dor., Public way, from near 9	973	
02129	-			Adams Street to approximately 490 f		
Hillcrest Street, W.R., Public way, from 30	Elgin			northwest of 5 Richview Street.	16	
Street to 39 Temple Street.	20			3	11 7	
	56			02124	,	
02132	6			*****	•	
				*Hillside Avenue, W.R., Private way, from Crandall Street and 29 Hillview Avenue to 2		
Hillcroft Road, W.R., from 925 Centre Str approximately 784 feet northwesterly				Poplar Street.	18	
southwesterly.	anu			T	95	
Public way, from 925 Centre Stree				02120	6	
approximately 706 feet northwesterly	and			02130		
southwesterly. *Private way, from the end of the public w	are to			*Hillside Avenue, W.R., Private way, from	81	
approximately 78 feet southwesterly.	19 ay to			Wenham Street to southeasterly.	19	
approximately / o reet southwesterry.	26				76 2	
	2			02130	2	
02130				Hillside Street, Rox., Public way, from 7	780	
Hillis Dood H.D. Dublic way from 1502	Divor			Parker Street, Kox., Fublic Way, Holl P	09	
Hillis Road, H.P., Public way, from 1503 Street to approximately 220 feet southwest				1 - 67, 2 - 140	10	
Church Street.	18				5 8	
-	19				8 10	
5 02136	8			02	120	
02150				69 - 151	10	
Hillock Street, W.R., Public way, from	347				3 8	
Cornell Street to 105 Walworth Street.					10	
2 - 34	20 9				120	
	5			144 - 210, 155 - 209	10 4	
	6				8	
11 - 35)2131 20			00	10	
11 - 55	20				120	
	5			Hill Top Street, Dor., Public way, from		
	6)2131			Granite Avenue to Hallet Street at Hallet-Da Street at Hallet Square.	16	
38 - 68, 43 - 67	20				12	
	8			3 02124	7	
	5 6					
()2131			Hillview Avenue, W.R., Public way, from Crandall Street at Hillside Avenue to oppos		
Hillsboro Road, Dor., Public way, from	119			49 Whitford Street.	18	
Hazleton Street to opposite 145 Ormond St					95	
1 - 15, 2 - 16	14			02131	6	
	8 4					
	7			Hilton Street, H.P., Public way, from Arlington Street to 111 West Street.	112 18	
	02126			Annigion Succe to 111 West Succe.	14	
19 - 69, 20 - 70	14 14			5	8	
	4			02136		
	7			*Hilton Terrace, Rox., Private way, fr	om	
()2126			Walnut Avenue to northwesterly.	11	
*Hillsboro Street, Dor., Private way,	from				37 10	
Beckwith Street at 9 Harrow Street	et to			02119	10	
approximately 156 feet northwest of 19 C Street.	room 7			Hinckley Street, Dor., Public way, from oppor	site	
Succi.	10			11 Bakersfield Street to 19 Pleasant Street.	13	
7	7				63	
02125				02125	3	

Street	WdPrec	Dist PWD Zip	Street	Wd	Prec	Dist PWD
Hobart Street, Bri., Public way, from 56 Street to 16 Falkland Street.				02121	10	
17 - 93, 18 - 86	22 11			*Holbrook Avenue, Dor., Private way, from	308	
	9			Neponset Avenue to northeasterly.	16	
	4				10	
88 - 100	02135 22			3 02122	7	
88 - 100	7					
	9			Holbrook Street, W.R., Public way, from Centre Street to opposite 1 Dane Street.	793 19	
	4 02135			Centre Street to opposite i Daile Street.	86	
					2	
Hobson Square, Dor., at the junction of Avenue and Woodrow Avenue.	Milton 17			02130		
Avenue and woodrow Avenue.	17			Holden Court, B.P., Private way, from		
5/7	47			Commercial to southwesterly.	3 21	
02124					1	
	207			02109		
Hobson Street, Bri., Public way, fro Faneuil Street to 77 Hobart Street.	om 297			*Holden Row, Chsn., Private way, from Sa	lem	
1 - 55	22			Hill Court to Wesley Street.	2	
	10				61	
	9 4			02129	1	
	02135					
2 - 76	22			Holden Street, Dor., Public way, from oppo 48 Belden Street to 644 Columbia Road.	osite 7	
	7 9			48 Beiden Sueet to 044 Columbia Road.	10	
	4			7	3	
	02135			02125		
59 - 77	22 11			Holiday Street, Dor., Public way, from		
	9			Bowdoin Street to 67 Topliff Street.	15 54	
	4				3	
	02135			02122		
*Hobson Street, W.R., Private way, fro	om 762			Hollander Street, Rox., Public way, from	151	
West Roxbury Parkway to northeasterly.	20			Crawford Street to Holworthy Street.		
	95 6			1 - 45, 2 - 48	12 2	
02131	0				7	
Hodgdon Terrace, W.R., from 12 Garth	Road to				10	
8 Midvale Road.	Road to			49 - 69, 52 - 66	121 12	
Public way, from 8 Midvale Ro	oad to			19 09,02 00	8	
approximately 235 feet southeasterly.					7	
*Private way, from the end of the public 12 Garth Road.	way to 20			02	10 121	
12 Gartii Road.	18					
6	6			Hollingsworth Street, Dor., H.P., from Cummins Highway to approximately 86		
02132				southwest of 30 Caton Street.		
Hoffman Street, Rox., Public way, fi				Public way, from 821 Cummins Highway to	o 30	
Chestnut Avenue to 83 Lamartine Street.	10 76			Caton Street.		
	2			*Private way, from 30 Caton Street approximately 86 feet southwesterly.	to	
02130				1 - 119, 2 - 120	18	
*Holborn Park, Rox., Private way	from				4	
opposite 25 Holborn Street to northeaster					4 8	
	67			02	126	
02121	10			121 - 161, 128 - 162	18	
					5 5	
Holborn Street, Rox., Public way, from 3 Hill Avenue to 468 Warren Street.	15 Blue 12				8	
	67			02	126	

Street	WdPrec	Dist PWD Zip	Street	Wd	Prec Dist PWD Zip
*Hollis Place, Bri., Private way, from 38 . Street to southeasterly.	21 69			*Holtzer Street, Rox., Private w Alliance Way to Amory Street.	11 46
02134	4			02119	2
Holly Road, W.R., Public way, from 46 Street to approximately 330 feet southeast				Holworthy Street, Rox., Public way,	from 25
7	18 52			Hollander Street to 165 Crawford Street Walnut Avenue.	et and 286
02131				1 - 55, 2 - 66	12 2
	from				7
Hollywood Road, W.R., Public way, opposite 93 Willowdean Avenue to the					10 02121
and Brookline Boundary Line at 208	Church			65 - 85, 68 - 84	12
Street.	20 19				8
6	6				7 10
02132					02121
Holman Street, Bri., Public way, fro	om 38			Holyoke Street, B.P., Public way, from	1 Carleton
Coolidge Road to opposite 5 Hooker Stree	et. 22			Street to opposite 418 Columbus Avenu	
	19 4				32
02134	4			02116	1
Holmes Alley, B.P., Private way, from 7	Smith			Homer Street, E.B., Public way, from 1	60 Duron
Court to northerly.	3			Street to 107 Moore Street.	109 By1011
	61				11
02114	1			1 02128	9
Holmes Street, Bri., Private way, fro	um 76				from 105
Raymond Street to northeasterly.	22			Homes Avenue, Dor., Public way, Bowdoin Street to 87 Mt. Ida Road.	
	29			1 - 67, 2 - 68	15
02134	4				5 4
Holmfield Avenue, H.P., Public way, fro	m 688				3
River Street to the Neponset River Reserv					02122
	18			70 - 156, 73 - 147	15 7
5	58				3
02126					3
***	C			149 - 159	02122 15
*Holston Street, Chsn., Private way, Cedar Street at the rear of 6 Bartlett St					9
opposite 34 Cross Street.	2				3
	31				3 02122
02129	1			Homestead Street, Rox., Public way,	
Holton Street, Bri., Public way, from	n 100			Elm Hill Avenue to 360 Walnut Avenue 1 - 39, 2 - 38	
Franklin Street to 83 Litchfield Street. 1 - 47, 2 - 48	22				8
1 17,2 10	22				7
	9				10 02121
	4 02134			42 - 200, 43 - 99	12
49 - 121, 50 - 122	22				9
	2				7 10
	9 4				02121
	02135			109 - 199	12
125 - 145, 128 - 146	22				7 7
	5 9				10
	4				02121
	02135				

Street	WdPrec	Dist PWD Zip	Street	Wd	Prec Dist PWD	Zip
Homewood Road, W.R., Public way, from the Theresa Avenue to approximately 351	feet			4 02124	7	
northeasterly.	20 14 6			Horace Street, E.B., from near 6 Harmony St to northeast of 140 Wordsworth Street. Public way, from near 6 Harmony Stree		
02132				opposite 150 Byron Street.		
*Hood Park Drive, Chsn., Private way, 480 Rutherford Avenue to approximately feet southwesterly.				*Private way, from 140 Wordsworth Stree northeasterly. 1 - 97, 2 - 98	t to	
	71 1			1 - 77, 2 - 70	11 1	
02129				02	9 2128	
Hooker Street, Bri., Public way, from opp 30 Royal Street to approximately 378 northeast of 40 North Harvard Street.	feet 22			99 - 137, 100 - 140	1 12 1	
	19 4			02	9 2128	
02134				Horadan Way, Rox., Public way, from		
Hooper Street, Dor., Public way, from Melville Avenue to 25 Tremlett Street.	17 34			Parker Street to 34 St. Alphonsus Street. 1 - 55, 2 - 56	10 2	
02124	7			00	8 10 2120	
*Hooten Court, E.B., Private way, from Everett Street to southwesterly.	171 1 11			61 - 123, 62 - 110	10 1 8	
02128	9				10	
Hopedale Street, Bri., Public way, from	326				2120	
North Harvard Street to approximately 120 northeast of Windom Street.				*Horan Way, Rox., Private way, from Bick: Street between Heath Street and Parker Street opposite 19 Walden Street.		
02134	4			1 - 49	10 7	
Hopestill Street, Dor., Public way, from	n 24				6	
Aspinwall Road to 17 Southern Avenue.	17			02	2 2130	
	34 7			2 - 60, 51 - 67	10 6	
02124					6	
Hopewell Road, H.P., Public way, from opp 67 Belnel Road to 39 Osceola Street.	oosite 18			02	2 2130	
or Bener Road to 57 Osecola Silver.	55			*Horton Street, H.P., Private way, from	106	
02126	8			Gordon Avenue to the Stony Brook Reservat	ion.	
*Hopkins Place, Dor., Private way, from	n 19			12	18 58	
Faunce Road to southeasterly.	18			02136		
	44 7			Hosmer Street, Dor., Public way, from 1	248	
02126				Blue Hill Avenue to 481 Norfolk Street.		
Hopkins Road, W.R., Public way, from 456 Street to the Boston and Brookline Bou Line at St. Paul's Avenue (in the Tow	ndary			Odd	14 14 4	
Brookline).	19 26			02 Even	7 2126 14	
02130	2			Lyon	5	
Hopkins Street, Dor., Public way, fror	n 29				4 7	
Corbet Street to 123 Evans Street.	17			02	2126	
	10			Houghton Street, Dor., Public way, from Pope's Hill Street to opposite 50 Victory Roa		

Street	WdPrec Dist PWD Zip	Street	Wd	Prec Dist PWD Zip
5	16 37		Howell Street, Dor., Public way, from Boston Street to 749 Dorchester Avenue.	120 7
	51		Boston Street to (4) Borenester Avenue.	82
02122			02125	3
Houston Street, W.R., Public way, from oppo 65 Grayfield Avenue to 57 Montview Street.	20			0.00
6 02132	12 6		Howes Street, Dor., Public way, from Dorchester Avenue to 8 Pleasant Street. Odd	13
			ouu	7
Howard Avenue, Dor., Public way, for opposite 616 Dudley Street to opposite				3
Quincy Street.	105		ſ	3 02125
1 - 49, 2 - 76	13		Even	13
	2 7			8
	3			3 3
	2125		C	2125
51 - 103	13 1		Howitt Road, W.R., Public way, from	
	7		Bellevue Street to 140 St. Theresa Avenue.	175
	3		1 - 79, 2 - 30	20
	2125			14
78 - 130	13 4			6 6
	7		C	02132
00	3		32 - 64	20
02 105 - 199, 140 - 174	2125 13			10 6
	1			6
	7			2132
02	3 2125		64 - 80	20 5
178 - 214	13			6
	4			6
	7 3			02132
	2125		Howland Street, Rox., Public way, from Harold Street to 615 Warren Street.	
*Howard Place, Chsn., Private way, from			1 - 23, 2 - 24	12 2
Elm Street to southeasterly.	2 51			7
	1			10
02129			25 - 99, 26 - 100)2121 12
Howard Place, Dor., Public way, from 5 How	vard		25 77,20 100	9
Avenue to approximately 205 feet northwest				7
2	13 73		ſ	10 02121
-	15		102 - 128, 103 - 129	12
02125				8
Howard Street, Rox., Public way, from	148			7 10
Gerard Street to 134 Hampden Street.	8 37		C	2121
	37 10		Hoyt Street, Dor., from 1246 Dorchester Av	/enue
02119			to approximately 327 feet southeasterly.	
Howe Street, Dor., Public way, from	117		Public way, from 1246 Dorchester Avenu	ue to
Hancock Street to Howe Terrace.	15		approximately 327 feet southeasterly. *Private way, from the rear of 1246 Dorch	. a a tau
	43 3		Avenue to approximately 46 feet southeaste	
02125	J		Then to approximately to reet southeast	15
			6	33
, , , , , , , , , , , , , , , , , , , ,	rom		02125	
opposite 45 Howe Street to southeasterly.	15 43			190
	3		Hubbard Street, W.R., Public way, from Chestnut Avenue to 207 Lamartine Street.	180
02125			~~~~~~~~~~~~~~~~~~~~~~~~~~~~~~~~~~~~~~~	

Street	WdPrec	Dist PWD Zip	Street	Wd	Prec Dist PWD
	46				7
02120	2				10
02130				43 - 67	02119 12
Hubbardston Road, Dor., Public way, from Savin Hill Avenue to approximately 396					5
southwesterly.	13				7 10
2	10				02119
3 02125	3			69 - 79	12
Huckins Street, Rox., Public way, from 30	Blue				2 7
Hill Avenue to opposite 14 Dennis Street.	Diuc				10
Odd	8			81 - 153A, 98 - 160	02119 12
	5 7			01 - 13574, 70 - 100	2
	3				7
Even)2119 8				10 02121
Lvch	7			155 - 209	12
	7				8 7
(3)2119				10
Hudson Street, B.P., Public way, from 67 H					02121
Street to opposite 249 Harrison Avenue.	3			162 - 224, 211 - 249	12 9
	82				7
02111	1				10 02121
	01			226 - 294, 257 - 293	12
Hulbert Street, Rox., Public way, from Regent Street to 113 Regent Street.	9				7
5 5	57				7 10
02119	10				02121
Hull Street, B.P., Public way, from Commercial Street to 178 Salem Street. 1 - 73, 2 - 54	600 3			Humboldt Court, Rox., Public way opposite 65 Humboldt Avenue to approx 215 feet southeasterly and northeasterly.	imately 12
	2				57 10
	1 1			02119	
	02113			Humboldt Place, S.B., Private way	v, from
58 - 80	3 3 1 1			opposite 542 Dorchester Avenus southwesterly.	7 62
()2113			02127	5
Hull Street Court, B.P., Private way, from 4	Hull			Humes Road, Dor., Public way, fro	m 495
Street to southwesterly.	3 21 1			Ashmont Street to 50 Nahant Avenue.	16 93 7
02113				02122	/
*Humarock Way, H.P., Private way, from	220			*Hummingbird Lane, W.R., Private wa	v from
Wood Avenue to northeasterly.	18 65 8			West Main Street to northwest of Lark D	rive. 14 94
02136	0			02124	7
Humboldt Avenue, Rox., Public way, from	n 108			Humphreys Place, Dor., Public way, f	rom 49
Seaver Street to 132 Walnut Avenue. 1 - 41, 2 - 36	12			Humphreys Frace, Doil, Fublic way, F Humphreys Street to approximately 3 northwesterly.	50 feet 7
	3 7			7	10 3
	10			02125	5
38 - 90	12 12 6			Humphreys Street, Dor., Public way opposite 693 Dudley Street to 83 East Street.	

	Street	WdPrec	Dist PWD Zip	Street	Wd	Pre	c Dist PWD	Zip
		10				10		
7 02125		3			0 690 - 782, 727 - 779	2115 10		
					090 - 782, 727 - 779	3		
	ue, Bri., from 14 Char on and Newton Boundary					8 10		
Public way, from	14 Champney Street				0	2115		
Burton Street.		4			783 - 929, 784 - 834	10		
	om 32 Burton Street t on Boundary Line.	o the				4 8		
	on Doundary Line.	13				10		
9 02135		4			836 - 926	2115 10		
					830 - 920	8		
	hsn., Public way, from ne reet to Vine Street be					8		
	d Moulton Street.	2			0	10 2115		
		21						
02129		1			Huntington Avenue, H.P., Public way, from Collins Street to between 961 and 977 H Street.			
	W.R., Private way, fro	m 36			216 - 396, 219 - 387	18		
Florian Street to 3	370 Hyde Park Avenue.	19 12				8 5		
6		2				10		
02131						2136		
Huntington Aver	nue, B.P., Rox., Public	way,			404 - 500, 405 - 495	18 15		
	outh Street to the Bosto	n and				5		
Brookline Bounda 1 - 53, 2 - 14		4				10		
1 00,2 1		2				2136		
		2 1			Huntington Road, Bri., Private way, opposite 5 Glenley Terrace to the Boston			
		02116			Newton Bounday Line.	22		
55 - 149		4				49		
		2 2			02135	4		
		1			Huntoon Street, Dor., from 18 Medway Stre	et to		
150 - 242, 1		02199 4			northeast of 40 Butler Street.	CI 10		
130 - 242, 1,	51 - 245	5			Public way, from 18 Medway Street to 43 B	utler		
		7			Street.			
		1/10 02115			*Private way, from 40 Butler Stree northeasterly.	17		
244 - 370, 24		4				13		
		8 7			3 02124	7		
		10				20		
207 505 1		02115			Hurd's Lane, Chsn., Public way, from Harvard Square to 58 Main Street.	39		
387 - 505, 40	06 - 576	4 9				11		
		7			02129	1		
		10				2005		
511 - 721, 58		02115 4			Hurlcroft Avenue, Dor., Public way, from Dorchester Avenue to approximately 282			
, - · ·		10			northwesterly.	17		
		8 10				43 7		
		02115			02124	7		
636 - 672		10			Huron Circle, Dor., Public way, from	372		
		1 8			Gallivan Boulevard to 372 Gallivan Boulevard			
		10				16		
682		02115 10			11	37		
002		2			02124			
		8						
					1			

Street	WdPrec Dist PWD Zi	ip Street	Wd	Prec Dist PWD Zip
Huron Path , Dor., Public way, from oppo Huron Circle, running parallel wi M.B.T.A. Railroad to 27 Beale Street.			2 - 36	2 02130 11 8
3 02124	7			6 2
Hutchings Street, Rox., Public way, from Hill Avenue to 250 Harold Street.			303 - 335, 306 - 336	02130 19 12
1 - 107, 2 - 10	12 7 7			6 2 02130
109 - 137, 112 - 134	10 02121 12		337 - 439, 338 - 410	19 12 6
	9 7 10		416 - 604, 441 - 593	2 02131 18
Hutchinson Street, Dor., from 329 C Boulevard to approximately 139 feet so			,	7 5 2
of 36 Brookvale Street. Public way, from 329 Gallivan Boulevar Brookvale Street.			597 - 749, 610 - 748	02131 18 8
*Private way, from 36 Brookvale St approximately 139 feet southeasterly.	reet to 16 11		750 877 750 870	5 8 02131
3 02124	7		750 - 873, 752 - 872	18 8 5 8 0212(
			875 - 1103, 878 - 1104	02136 18 14 5 8
			1110 - 1234, 1111 - 1265	02136 18 13 5
			1236 - 1772, 1269 - 1743	8 02136 18 18
Hyde Park Avenue , H.P., W.R., Public wa 3724 Washington Street at Tower St	reet to		1751 - 1939, 1784 - 1940	5 8 02136 18
approximately 290 feet southwest Millstone Road. Note; the portion of Hyde Park Avenu Milton Street to Wolcott Square, is un	e, from			20 5 8 02136
care, control and custody of the D.C.R. 1 - 299, 38 - 300	19 7 6			02150
		I		

Street

218

Street	WdPrec	Dist PWD Zip	Street	Wd	Prec Dist
I Street, S.B., Public way, from 1520 Road to 485 East First Street.) Columbia			Boston and Brookline Boundary Line.	20 20
1 - 69, 2 - 102	6 5			6 02167	6
81 - 95	2 5 02127 6			India Street, B.P., Public way, from Avenue at East India Row to 131 State S 1 - 5	
61 - 93	4 2 5				6 1 1 02110
101 - 149, 104 - 146	02127 6 6 2 5			21 - 47	3 6 1 1 02110
151 - 225, 154 - 212	02127 7 2 2 5			48	3 6 1 02109
Ida Street, E.B., Public way, from Street to Ruth Street at the rear of Street.				49 - Out.	3 6 1 02109
02128	9			Industrial Drive, H.P., Private way, from	
Idaho Street, Dor., Public way, fro 213 Manchester Street to 121 River S				Milton Street, near its junction with N Valley Parkway and Sprague Street Boston and Dedham Boundary Line.	
3 02126	7			5 02136	8
Iffley Road, W.R., Public way, from Avenue to 3190 Washington Street.	451 Walnut 11 57 2			Ingleside Street, Rox., Public way, fr Blue Hill Avenue to between 86 and 10 Street.	08 Dacia 13 17
02130				02125	3
Imbaro Road, H.P., Public way, from Valley Parkway at the rear of 1724 I to approximately 400 feet southy Norton Street.	River Street vest of 34			*Inman Street, S.B., Private way, from Street to southeasterly.	n 451 D 6 12
Note; the portion of Imbaro Road, fi Street to Neponset Valley Parkway, i access only.				02127	5
5 02136	19 8			Intervale Street, Dor., Rox., Public w. 284 Columbia Road to 570 Warren Stree 1 - 27, 2 - 22	ay, from et. 12
Imrie Road, Bri., Public way, Cambridge Street to approximate southeast of 2 High Rock Way at the	ly 60 feet			1 27,2 22	2 7 3 02121
Ringer Playground. 1 - 7, 2 - 42	21 6 9 4			30 - 220, 35 - 219	14 1 4 3 02121
17 - 49	02134 21 7 9 4 02134			*Intervale Terrace, Dor., Private way, f Intervale Street to northeasterly.	from 102 14 14 3
Independence Drive, W.R., Public				02121	opposito
685 Veterans of Foreign Wars Park				Inwood Street, Dor., Public way, from 10 Norton Street to 15 Olney Street.	opposite 15

Prec Dist PWD Zip

Street	WdPrec D	ist PWD Zip	Street	Wd	Prec	Dist PWD	Zip
	24				5		
	3			02210	U		
02125				Iroquois Street, Rox., Public way, fro	m 149		
Iona Street, W.R., Public way, from 106	6 Beech			Calumet Street at Judge Street to Sachen	n Street		
Street to 330 Belgrade Avenue.	20 85			at Waymount Street opposite Wait			
	6			between Hillside Street and Parker Hill A 1 - 79, 2 - 76	10 10		
02131				,	5		
Iowa Street, Dor., Public way, from 116	Dakota				8 10		
Street to 109 Westville Street.	15				02120		
	54 3			80 - 88, 81 - 87	10		
02124	5				4 8		
*Ipswich Place, E.B., Private way, fro					10		
Everett Street to southwesterly.	1				02120		
	11			Irving Street, B.P., Public way, from	n 218		
02128	9			Cambridge Street to 45 Myrtle Street. Odd	5		
02128				Odd	4		
					8		
					1 02114		
Ipswich Street, B.P., Rox., Public wa				Even	3		
1091 Boylston Street to 1249 Boylston S 2 - 30	treet. 5				6		
2 30	10				1		
	8				02114		
	10 02215			Irving W. Adams Park, W.R., bound	led by		
105 - 203, 134 - 160	5			Poplar Street, South Street and Wash	nington		
	2 8			Street.	20 25		
	10				6		
	02215			02131			
Irena Road, Dor., Public way, from betw				*Irwin Avenue, H.P., Private way, fr	om 55		
and 1001 Adams Street to approximat feet northwesterly.				Farrar Avenue to Ruskin Road.	18		
leet northwesterry.	16 11				85 8		
3	7			02136	0		
02124				Irwin Avenue, Rox., Public way, from 10	9 Blue		
Irene Lowney Lane, H.P., Public way, fro				Hill Avenue to approximately 31			
Hyde Park Avenue to approximately 1 northeasterly.	45 1661			northwesterly.	12		
Odd	18				47 3		
	13 5			02119	-		
	8			Isabella Street, B.P., Public way, fro	m 131		
-	02136			Arlington Street to 200 Columbus Avenue	e. 5		
Even	18 18				12 1		
	5			02116	1		
	8			Island Street, Rox., Public way, fro	m 895		
	02136			Massachusetts Avenue to Reading Street.			
Irma Street, Dor., Public way, fro Callender Street to 195 Woodrow Avenue.				1 - 63, 2 - 74	8 3		
Callender Street to 195 woodrow Avenue.	14				3 7		
4	7				10		
02124				65 - 155, 76 - 154	02119 8		
*Iron Street, S.B., Private way, from A				00 100,70 101	6		
between Mt. Washington Way and F					7		
Street to Medallion Avenue.	6 12				10 02119		
					-		

Street	WdPrec	Dist PWD Zip	Street	Wd	Prec	Dist PWD	Zip
Island View Place, Dor., Private way, from Point Drive to Peninsula Place. 02125	n North 13 33 5			179 - 279, 180 - 280	18 21 5 7 02126		
 Islington Street, Bri., Public way, from of 20 Armington Street to 254 Brighton Ave 02134 Islington Terrace, Bri., Private way opposite 26 Armington Street to northeas 6 02134 	nue. 21 69 4			 *Ivanhoe Street, B.P., Private way, from Upton Street to 111 West Dedham Street. 02118 Ivory Street, W.R., Public way, from 20 Street to opposite 92 Temple Street. 6 02132 	9 14 1		
Itasca Street, Dor., Public way, fro Cummins Highway to 78 Mattapan Street 1 - 173, 2 - 174				*Ivy Lane, Bri., Private way, from Harvard Street to South Campus Drive.	North 22 19 4		

Street

Street	WdPrec	Dist PWD Zip	Street	Wd	Prec Dist PWD
*Jackson Avenue, B.P., Private way, Charter Street to 500 Commercial Street				02130	2
Charter Street to 500 Commercial Street	1 1			Jamaica Street, W.R., Public way, fro	om 97 South
02113				Street to 97 South Street. 1 - 97, 18 - 104	11
Jackson Avenue, Bri.					9
Note; see William Jackson Avenue.					6 2
*Jackson Place, B.P., Private way,	from 10			2 - 16	02130
Winter Street to southwesterly.	3			2 - 16	11 10
···	8 2				6
	1				2
02108					02130
Jackson Square, Bri., at the junction of Hill Avenue, Union Street and Winship S				Jamaicaway, Rox., W.R., from 914 Avenue to 116 Prince Street.	Huntington
13	21 9 4			Note; this is a park road, under the and custody of the D.C.R.	care, control
				2 - 220	10
02135					8
Jackson Square, Bri., at the junction of	Dunboy				8
Street and Perthshire Road.	22				2
Silver und Perubinie Roud.	79				02130
	4			224 - 252	10
02135					9 6
Jackson Street, H.P., Private way,	from 21				2
Factory Street to northeasterly.	18				02130
ractory street to northeasterry.	18			From Lochstead Avenue to Pe	
5	8			Odd.	19
02136					3
Leash Street Dor. Public way from one	osita 126				6
Jacob Street, Dor., Public way, from opp Ballou Avenue to 32 Jones Avenue.	14				2
Banou Avenue to 32 jones Avenue.	13			222 414	02130
4	7			332 - 414	19 3
02124					6
Jacobbe Road, E.B.					2
Note; see Monsignor Albert J. Jacobbe F	Poad				02130
· •				From Burroughs Street to	Lochstead
Jacqueline Road, W.R., Public wa				Avenue, Odd.	19
opposite 49 Ansonia Road to opp					5
Birchland Avenue.	20				6
6	16 6				2 02130
02132	0			424 - 480	19
				121 100	5
Jaeger Terrace, W.R., Public way, from 2					6
Street to approximately 353 feet north northeasterly.	19				2
normeasterry.	2 6				02130
	2 0			From Burroughs Street to Orc	
02130				Even.	19
Luiser Chart HD Drives from					8 6
Jalleison Street, H.P., Private way, from opposite 940 American Legion Highw					2
Navarre Street.	ay 10 72 18				02130
nuture Broot.	8 5			From Orchard Street to Prince S	
	8			19	9
02136	-				6
					2
*Jamaica Place, W.R., Private way, f	rom 224				02130
Arborway to 55 Jamaica Street.				North side only, Odd.	19
Note; there is a branch to Jamaica Plac					3
Jamaica Place to southwesterly.	11				6 2
	96				02130
					02100


*Jamaicaway Court, W.R., Private way, from between 434 and 476 Jamaicaway to opposite 31 Lakeville Road. 19 5 6 2 02130	James J. Storrow Memorial Drive, B.P., from David G. Mugar Way to Soldiers Field Road near University Road. Note; this is a park road, under the care, control and custody of the D.C.R. 5/21
*James Street, W.R., Private way, from between 427 and 495 Cummins Highway between Mt. Calvary Road and Pleasantview Street to southwesterly.	James O'Neill Street, S.B., Public way, from Columbia Road between Mercer Street and Old Colony Avenue to Patterson Way. 7 6 2
Note; this street, is an entrance to Oak Lawn	02127 5
Cemetery. 18 8 5	Jamestown Terrace, Dor., Public way, from 27
02131	Dania Street to approximately 130 feet southeasterly. 18 1 4 7
	02126
	Jan Karski Way, S.B., Public way, from Enterprise Street to Frontage Road at the Southeast Expressway. 7 8 2 3
	02125
	*Jarvis Place, Rox., Private way, from 106 George Street to northeasterly. 8 5 7
	02119
	*Jason Terrace, S.B., Private way, from 123 G Street to westerly. 7 3 2
	02127 5
	Jay Street, S.B., Public way, from 534 East Fifth Street to approximately 85 feet northerly. 6 6 2 5
	02127
	*Jeanne Drive, Dor., Private way, from 22 Beechwood Street to opposite 209 Geneva Avenue. 14 1 4
	3
	02121 Jeffers Street, W.R., Public way, from 25 Alpheus
	Road to 2 Bateman Street. 18
	5 02131
	*Jefferson Avenue, Chsn., Private way, from 3 Bartlett Street to 166 Bunker Hill Street. 2 4 1
	02129
	Jefferson Street, B.P., Public way, from 8 Fayette Street to opposite 350 Tremont Street at Charles Street South. 5 1 2

Street	WdPrec Dist PWD Zip Street	Wd	Prec Dist PWD Zip
02116	1	Jess Street, W.R., Public way, from 9 Porter approximately 229 feet southwesterly.	11 6
*Jeffrey Street, B.P., Private way, from op		6 02130	2
79 East Canton Street to near 75 East D Street.	edham 8 1 2 1	Jette Court, Bri., Private way, from oppos Fidelis Way to opposite 34 Fidelis Way.	ite 12 21 9 9
02118	1	02135	4
Jeffries Street, E.B., Public way, from Marginal Street to 389 Maverick Street.	n 300 1 1 1 9	Jewett Street, W.R., Public way, from oppos Mt. Hope Street to 29 Neponset Avenue.	ite 15 18 7 5
02128	7	02131	2
Jenkins Street, S.B., Public way, from Dorchester Street to 287 Old Colony Aven		Jewish War Veterans Drive, W.R., from H Hills Entrance Drive to Forest Hills Ent Drive.	rance
02127	5	Note; this is a park road, under the care, co and custody of the Boston Parks and Recre	
Jennett Avenue, W.R., Public way, from a Grange Street to opposite 76 Potomac Street		Department.	12 7 7 2
6 02132	6	02130	2
*Jenton Way, B.P., Private way, fro Batterymarch Street to 274 Franklin Street		Jimmy Fund Way, Rox., Public way, opposite 43 Binney Street to 440 Broc Avenue. 8	
02110		02215	Dadaa
Jerome Street, Dor., Public way, from op 26 Everett Avenue to 26 Hancock Street. 1 - 11, 2 - 26	pposite 13	Joan Road, H.P., Public way, from 19 I Road to 5 Leighton Road.	18 19
1 - 11, 2 - 20	5 7	5 02136	8
13 - 27	3 02125 13 6 3 3	Jo-Anne Terrace, Dor., Public way, from Adams Street to approximately 300 southwesterly.	
	02125	02124 John A. Andrew Street, W.R., Public way,	from
Jersey Street, B.P., Public way, from oppo Brookline Avenue to 95 Park Drive.	site 65 5 2 8	opposite 113 Carolina Avenue to 11 New Street.	
02215	1	02130	6
Jerusalem Place, B.P., Private way, fro Salem Street to southwesterly.	m 112 3 4 1 1	John Alden Road, W.R., Public way, from 2 Grange Street to St. Theresa Avenue ber Howitt Road and Myles Standish Road.	
02113	Crows	02132	6
 Jeshurun Street, W.R., from opposite 321 Street to southeasterly. Public way, from opposite 321 Grove St approximately 646 feet northeasterly. *Private way, from the end of the public southeasterly. 	reet to way to 20 3 6	John Eliot Square, Rox., at the junction Bartlett Street, Centre Street, Dudley S Highland Street and Roxbury Street. I within John Eliot Square, is the Vet Memorial Circle Safety Island.	Street, Note; terans 9 5 7
02132	6	02119	10
		John F. Fitzgerald Expressway, B.P., C Rox., from the vicinity of City Squar	

Casimir Pulaski Skyway in the vicinity of Massachusetts Avenue and Southampton Street, also with a connection north of Causeway Street	4 7 02124
to David G. Mugar Way and another connection from the vicinity of City Square (in Charlestown) to the Tobin Bridge.	Johnston Road, Dor., Public way, from 1089 Blue Hill Avenue to 492 Harvard Street. 14 11
Note; portions of the John F. Fitzgerald Expressway are surface roads, from New	4 7 02124 7
Chardon Street to High Street. Note; this expressway, is under the care, control and custody of the MassDOT.	Johnswood Footway, W.R., Public way, from opposite 44 Johnswood Road at the rear of 144 Cummins Highway to 7 Sherwood Street. 19
John F. Gilmore Bridge, from Austin Street (in the City of Boston) to Monsignor McGrath Highway (in the City of Cambridge).	5 10 02131
Note; this bridge, is under the care, control and custody of the D.C.R. 2 1 1	Johnswood Road, W.R., Public way, from 14 Prospect Avenue to 14 Prospect Avenue. 19 10
02129	5 2 02131
John F. Lindsay Square, B.P., at the junction of Causeway Street, Lomasney Way, Merrimac Street and Staniford Street 3	Joiner Street, Chsn., Public way, from opposite 75 Constitution Road to 23 Park Street. 2 1 1
6 1 1 02114	02129
John T. Marr Bridge, Dor., from 120 Savin Hill	Jones Avenue, Dor., Public way, from 27 Ballou Avenue to 16 Mascot Street.
Avenue near Sydney Street to 126 Savin Hill Avenue near Hubbardston Road. Note: this bridge, is under the care, control and	1 - 31 14 10 4
custody of the MassDOT. 13 10 3 3	7 02124
02125	2 - 54, 33 - 35 13 4
Johnny Court, B.P., Public way, from 219 Harrison Avenue to Maple Place. 3 8 2	7 02124
02111	Jones Avenue Footway, Dor., Public way, from 28 Ballou Avenue to 197 Norfolk Street.
Johnray Road, H.P., Private way, from 713 River Street to northwesterly. 18 5 5 8	From Ballou Avenue to the M.B.T.A. Railroad. 14 13 4
02126	7 02124
*Johnson Avenue, Rox., Private way, from opposite 8 Buckley Avenue to 306 Centre Street. 10	From Norfolk Street to the M.B.T.A. Railroad. 17 7
7 6 10 02130	4 7 02124
Johnson Square, B.P. Note; see Francis B. Johnson Square.	Jordan Road, Bri., Public way, from 249 Corey Road to the Boston and Brookline Boundary Line. 21
Johnson Street, W.R., Public way, from 67 Baker Street to 85 Baker Street. Note; there is a branch to Johnson Street, from	8 9 4 02146
56 Johnson Street to Miami Avenue.2016666021326	*Joseph Court, Rox., Private way, from 6 Bickford Avenue to northwesterly. 10 6 6
Johnson Terrace, Dor., Public way, from 40 Woodrow Avenue to approximately 186 feet southeasterly at the M.B.T.A. Railroad. 14	02120

Street	WdPrec Dis	t PWD Zip	Street	Wd	Prec	Dist PWD	Zip
Joseph Street, Dor., Public way, from 89	Brent				8		
Street to 100 Welles Avenue.	10			02136			
	33 7			*Joyce-Hayes Way, S.B., Private way,	from		
02124	/			Flaherty Way to opposite 51 West Seventh St			
Joseph Agri Street, S.B., Public way	from			Odd	6		
opposite 267 Old Colony Avenue to Re					2		
Richard A. Burke Street between Dor	chester				2 5		
Street and Patterson Way.	7 5/6				2127		
2	5			Even	6		
02127					1 2		
Joseph F. Sullivan Square, Bri., at the junc	ction of				5		
Blenford Road, Colborne Road, Meltor				0.	2127		
and Nottingham Road.	21			Joyce Kilmer Road, W.R., Public way, from			
3/11	94			Baker Street to 65 Northdale Road.	20 16		
00105				6	6		
02135				02132			
Joseph Warren Square, Rox., at the junc				*Judge Street, Rox., Private way, from	149		
Regent Street, St. James Street an Warren	12			Calumet Street to 210 Parker Hill Avenue.	10		
1	7				58		
10				02115	10		
02119					20		
Josephine Street , Dor., Public way, fr Ditson Street to 450 Geneva Avenue.	om 14 15			Judson Street, Dor., Public way, from Brookford Street to 46 West Cottage Street.	28 13		
Ditson Street to 450 Geneva Avenue.	83				17		
	3			02125	3		
02122							
Joslin Place, Rox., Public way, from oppos				Julian Street, Rox., Dor., Public way, from Blue Hill Avenue to 63 Howard Avenue.	156 13		
Brookline Avenue to Pilgrim Road b Deaconess Road and Longwood Avenue.	etween 3			Blue IIII Avenue to 05 Howard Avenue.	17		
-	10				3		
8 02215	10			02125			
				Juliette Street, Dor., Public way, from 12 Street to Linden Street at Ronan Park.			
*Joy Place, B.P., Private way, from opp				Street to Linden Street at Konan Park.	15 93		
Joy Street to northeasterly.	5 3 8				3		
	1			02122			
02108				June Street, W.R., from 437 Beech Street to	Blue		
Joy Street, B.P., Public way, from 34	Beacon			Ledge Drive. Public way, from 437 Beech Street	to		
Street to 172 Cambridge Street.	5			approximately 426 feet southwesterly.	10		
1 - 7, 2 - 6	5 3			Private way, from the end of the public wa	-		
	8			Blue Ledge Drive.	18 11		
	1 02108			5	6		
8 - 24, 9 - 25	5			02131			
	3			Juniper Street, Rox., Public way, from betwee			
	8 1			and 16 Cedar Street to 12 Thornton Street.	9 5 7		
	02114				10		
32 - 90, 33 - 91	3			02119			
	6 8			Juniper Terrace, Rox., Public way, fron	n 29		
	1			Juniper Street to 2609 Washington Street.	9		
	02114				57 10		
Joyce Road, H.P., Public way, from n				02119			
George Street to opposite 247 Wood Aven				Justin Road, Bri., Public way, from 41 A	tkins		
	65			Street to 30 Bigelow Street.	22		
					13		

9 02135	4
*Justinian Way, Bri., Private way, Litchfield Street to Telford Street.	from 115
1 - 10	22
	2
	9
	4
	02135
11 - 20	22
	5
	9
	4



Street	WdPrec Dist PWD Zi	p Street	Wd	Prec Dist PWD Zip
K Street, S.B., Public way, from Columbia Road to Power House Street. 1 - 247, 2 - 246	6		7 10 02121	
	5 2 5 2127		Keane Road, W.R., Public way, from Corey Street to opposite 670 Veteran Foreign Wars Parkway.	
258 - 308, 267 - 305	6 6 2 5		20 20 6	
0. 311 - 383, 312 - 384	2127 7		6 02132	
	2 2 5 2127		Keany Square, B.P., at the junction Causeway Street, Endicott Street and N Washington Street.	
389 - 417, 390 - 410	7 1 2 5 2127		3 2 1 1 02114	
*K Street Place, S.B., Private way, from K Street to easterly.			Kearsarge Avenue, Rox., Public way, from Warren Street to 20 Winthrop Street.	m 90
6 5 2 5 02127			12 1 7 10 02119	
*Kalada Park, Rox., Private way, from Holborn Street to northeasterly.	n 30		Keegan St. Rox., Public way, from Hampden Street to approximately 590 northwest of 10 Adams Street.	
12 6 7 10			8 3 7 10	
02121			02119	
Kane Street, Dor., Public way, from Bellevue Street to 52 Stanley Street.	n 51		Keenan Road, Bri., Public way, from Market Street to 32 Ryan Road.	265
15 1 3 3 02125			22 12 9 4 02135	
Kardon Road, H.P., Public way, from opp 5 Dietz Road to approximately 300 southeasterly.			Keith Street, W.R., Public way, from Baker Street to 672 La Grange Street.	447
18 19 5 8 02136			20 17 6 6 02132	
Karski Way, S.B. Note; see Jan Karski Way.			Kelly Square, E.B. Note; see William C. Kelly Square.	
Kavanaugh Way, Rox., Public way, fro Holborn Street to approximately 138 southwesterly.			Kelley Court, Bri., Public way, from Western Avenue to approximately 270 southeasterly.	
12 6			22 5 9	


Street	WdPrec Dist PWD Zip	Street	Wd	Prec Dist PWD Zip
4 02135			17 1 4	
*Kelley Court, Chsn., Private way, from Hill Street to 340 Medford Street.	n 10		4 3 02124	
2 5 1 1 02129			Kendall Street, B.P., Public way, fro Shawmut Avenue between Hammond Stre and Lenox Street to Lenox Street no Tremont Street.	eet
Kelton Street, Bri., Public way, from 1 Commonwealth Avenue to the Boston Brookline Boundary Line. 141 - 165, 148 - 178			9 3 7 1 02118 Kenilworth Street, Rox., Public way, from	27
184 - 264, 193 - 263	4 134 21 8 9 4 134		Dudley Street to 69 Dudley Street. 9 5 7 10 02119	
*Kemble Place, S.B., Private way, from 1 Street to westerly.			Kenmare Road, Dor., Public way, from 4 Gallivan Boulevard to 236 Minot Street.	78
6 7 2 5			16 11 3 7 02124	
02127 Kemble Street, Rox., Public way, from Gen Street between Farnham Street and Nor. Avenue to 100 Magazine Street. 66 - 110, 67 - 111			Kenmore Square, B.P., at the junction Beacon Street and Commonwealth Avenue. 5 10 8 10 02215	
02 Kemp Street, S.B., Public way, from Dorchester Avenue to Monsignor Denni O'Callaghan Way.	.119 690		Kenmore Street, B.P., Public way, from 4 Commonwealth Avenue to 545 Newbu Street.	
Odd	7 8 2 5 127		5 10 8 10 02215	
Even 02	7 7 2 5 127		Kennebec Street, Dor., H.P., from near a opposite 59 Currier Street to 69 Maripo Street. Public way, from 69 Mariposa Street to 6 Cummins Highway.	osa
Kempton Street, Rox., Private way, from Fenwood Road to Mission Park Drive. 10 4 8 10 02115	n 44		 *Private way, from 610 Cummins Highway approximately 200 feet northeast of Cana Street and after an interval, from a po approximately 548 feet southwest of Curr Street to near and opposite 59 Currier Street 1 - 81, 2 - 80 	an int ier
Kenberma Road, Dor., Public way, from Elwyn Road to 443 Washington Street.	n 7		021	7

Street	WdPrec Dist PWD Zip	Street	Wd	Prec Dist PWD Zip
84 - 210, 85 - 205	18 21 5 7/8 2126		Odd	11 2 7 10 02119
220 - 274, 223 - 275	18 6 5 7 2126		Even	12 3 7 10 02119
Kenneth Street, W.R., Public way, from Beech Street to 64 Stratford Street.	n 59		Kenton Road, W.R., Public way, Washington Street to approximate southeast of Shurland.	
20 11 6 6			11 7 6	
02132	2		2 02130	
Kenney Street, Rox., Public way, from 83 Street to approximately 498 northwesterly.	feet		Kenwood Street, Dor., Public wa Allston Street to 570 Washington S	
10 8 8 2 02130			17 6 4 7 02124	
Kenrick Street, Bri., Public way, from Lake Street to the Boston and New Boundary Line.	wton		Kerna Road, W.R., Public way, fro	m 14 Tobin 369 feet
1 - 57 2 - 200	22 10 9 4 2135 22 8 9		20 15 6 02132 Kerr Place, Rox., Public way, fr Drive to Sojourner Truth Court.	rom Dewitt
71 - 199	4 2135 22 4 9 4 2135		9 4 7 10 02120	
Kensington Park, Rox., Public way opposite 10 Rockland Street near Sher Street to approximately 228 northwesterly and from opposite 10 Rock Street near Sherman Street to approxima 210 feet southeasterly.	from man feet tland		Kershaw Road, W.R., Private way Washington Street to northwesterly 20 3 6 6 6 02132	
3 7 10			Kerwin Street, Dor., Public way Bernard Street to 112 Talbot Avenue	
02119 Kensington Street, Rox., Public way, from Elmore Street to Martin Luther King Boulevard between Walnut Avenue Washington Street.	g Jr. and		14 2 4 3 02124	
Note; this street, for vehicular traffic does not pass through to Martin Luther J. Jr. Boulevard.			Keswick Street, B.P., Public way Beacon Street to opposite 18 Medf	

21 Kinaseweek Sorest, F.P., Public way, from 15 02215	Street	WdPrec	Dist PWD Zip	Street	Wd	Prec Dist PWD Zip
Kevin Road, Dor, Public way, from 78 02215 Summer Street is approximately 170 feet easterly. 2 13 02215 Coll 0215 Street Place, W.R., Private way, from 100 0215 Viewer Street Place, W.R., Private way, from 100 0215 Street Street Place, W.R., Private way, from 100 10 Mechan Street on encheasterly. 2 11 71 - 115, 74 - 158 21 12 02146 23 13 02146 21 14 123 - 161 21 15 71 - 115, 74 - 158 21 14 9 21 15 02146 214 16 Kiksyth Terrace, Dri, Public way, from 13 14 17 - 7, 2 - 78 20 02146 18 02132 20 02146 19 11 124 14 19 124 14 14 10 124 14 14 10 124 14 14 11 125 124 14 15 <tr< td=""><td>1 8 1</td><td></td><td></td><td></td><td>148 Brookline Avenue to 151 Park I</td><td>Drive. 21 1</td></tr<>	1 8 1				148 Brookline Avenue to 151 Park I	Drive. 21 1
10 0215 02125 Kilmer Road, WR. Keyes Street Place, W.R., Private way, from mean 26 Rossmore Road, running parallel with Meshan Street to northeasterly. Note see Joyce Kilmer Road. 11 12 02130 123 - 161 12 14 02130 123 - 161 12 14 02130 123 - 161 13 12 14 12 15 6 16 6 17, 7, 7, 7 16 18 02122 19 02146 10 12 10 02146 Kisyth Terrace, Bri, Public way, from 143 Kisyth Road to approximately 20 Feet southwesterly. 16 14 17 14 18 14 19 14 10 02146 Kirema Road, W.R., from 25 Furbash Road 02146 10 02146 Kirema Road, W.R., from the mod of the public way 15 10 14 10 14 14	Sumner Street to approximately 17				Even	02215 5 2
02125 Note; see Joyce Kilmer Road. Keyes Street Place, W.R., Private way, from hear 26 Rossmer Road, running parallel with Mechan Street to northeasterly. Kilsyth Road, Bri, Public way, from 16 Lanark Road to the Boston and Brookline Boundary Line. 11 8 6 02130 123-161 21 9 4 4 02130 12 8 02130 123-161 21 9 4 4 02146 1-77, 2-78 20 16 6 6 02132 02146 1-77, 2-78 20 02126 02146 1 6 02132 14 9 02132 82-138, 83-137 20 02132 21 6 6 02132 Kirsyth Terrace, Bri, Public way, from 143 Kirsyth Road to approximately 269 feet southwesterly. 10 6 21 14 9 02132 11 7 12 14 9 02132 12 82-138, 83-137 20 15 6 11 4 13 82-138, 83-137 20 12 14 14 9 2146 15 82-138, 83-137 20 132 16 6 18 Book Farm Road. 15 10 14 17 16 6 13 13 10 12 12 10 11 18 Book Farm Road. 15 15 10 12 10 11 19 10 11 11 11 10 11 11 12 11 10 11 13 12 12 12 14 11 12 14 14 14 14 14 14 14 14 14 14 14 14 14 1	6 3					10
near 26 Rossmore Road, running parallel with Mechan Street to northeasterly. 11 8 6 21 20 20 20 20 20 20 20 20 20 20	-					
11 12 8 4 202130 123 - 161 Keystone Street, W.R., Public way, from 43 1 - 77, 2 - 78 20 6 14 1 - 77, 2 - 78 20 02146 02146 82 - 138, 83 - 137 20 02132 21 82 - 138, 83 - 137 15 02132 21 6 14 6 9 02132 4 02132 4 02132 4 02132 4 02132 4 02132 4 02132 4 02132 4 02146 5 Kiernan Road, W.R., from 25 Furbush Road 5 02132 4 Public way, from 785 Vetrams of Foreign Wars 5 9 Frivate way, from 170 For northwest 15 0 5 Eurbush Road. 15 0 2120 14 Kiby Place, B.P., Public way, from 44 Kilby 1 3 6 102122	near 26 Rossmore Road, running parall				Lanark Road to the Boston and Boundary Line.	Brookline
02130 123 - 161 21 Keystone Street, W.R., Public way, from 43 4 4 1 - 77, 2 - 78 20 6 6 6 4 02132 6 02146 82 - 138, 83 - 137 20 21 6 14 9 9 2132 20 6 14 9 9 2132 20 6 14 9 9 213 20 6 14 9 9 213 20 6 14 9 9 213 20 6 14 9 9 02132 4 02146 02146 02146 Kirshall Street, Dor., Public way, from 1358 02146 7 15 6 6 3 3 10 25 Furbush Road 15 6 10 21 20 14 14 14 14 14 12120 14 14	8				/1 - 113, /4 - 138	12 9 4
Keystone Street, W.R., Public way, from 43 9 1 - 77, 2 - 78 20 6 6 6 (kityth Terrace, Bri., Public way, from 143 82 - 138, 83 - 137 20 6 21 6 21 6 21 6 21 6 21 6 21 7 20 6 21 7 20 6 21 7 20 6 21 7 20 7 20 7 20 7 20 7 20 7 20 7 20 7 20 7 20 7 20 7 20 9 2146 8 20 9 2146 10 20 17 15 8 20 17 14 10					123 - 161	
16106666661213614915101491511151214121513151414141415151615171518141914101410141114111511151214121413151414151616131716181419111011101111111111111112111311141115111611171118111911	Fairlane Road to 36 Glenhaven Road.					9 4
82 - 138, 83 - 137 20 15 6 6 14 9 9 02132 4 Kiernan Road, W.R., from 25 Furbush Road to 785 Veterans of Foreign Wars Parkway. 02146 Public way, from 785 Veterans of Foreign Wars Parkway. 02146 Parkway to approximately 270 feet northwest of 81 Brook Farm Road. 15 * Private way, from the end of the public way to 25 Furbush Road. 15 20 17 7 6 6 3 20132 02122 Kilby Place, B.P., Public way, from 44 Kilby 14 Kilby Place, B.P., Public way, from 44 Kilby 1 Street to approximately 63 feet northeasterly. 3 3 02121 Kilby Street, B.P., Public way, from near 100 1 Milk Street to 67 State Street. 7 7 7 3 02122 6 1 1 1 1210 16 13 11 14 3 15 7 16 1 17	,	16 6 6			Kilsyth Road to approximately	from 143
Kiernan Road, W.R., from 25 Furbush Road to 785 Veterans of Foreign Wars Parkway.Kimball Street, Dor., Public way, from 1358 Dorchester Avenue to 111 Freeport Street.Public way, from 785 Veterans of Foreign Wars Parkway to approximately 270 feet northwest of 81 Brook Farm Road.15*Private way, from the end of the public way to 25 Furbush Road.620 17 6 6 10213214Kilby Place, B.P., Public way, from 44 Kilby Street to approximately 63 feet northeasterly.13 6 11 1216Kilby Street, B.P., Public way, from near 100 Milk Street to 67 State Street.161 113 6 1123 6 1124 1123 6 1123 1124 1123 1124 1124 1125 1126 1 1127 11011211211211211211311411415161317 17 1818 1912191210121012111212141314141515141617151819121919	82 - 138, 83 - 137	20 15 6 6			21 14 9	
320176602132 Kilby Place , B.P., Public way, from 44 Kilby14336021321444336111 <t< td=""><td>to 785 Veterans of Foreign Wars Parkw Public way, from 785 Veterans of Foreig Parkway to approximately 270 feet nor</td><td>ay. n Wars</td><td></td><td></td><td>Kimball Street, Dor., Public way, f Dorchester Avenue to 111 Freeport S</td><td></td></t<>	to 785 Veterans of Foreign Wars Parkw Public way, from 785 Veterans of Foreig Parkway to approximately 270 feet nor	ay. n Wars			Kimball Street, Dor., Public way, f Dorchester Avenue to 111 Freeport S	
20176602132Kilby Place, B.P., Public way, from 44 KilbyStreet to approximately 63 feet northeasterly.33616102109Kilby Street, B.P., Public way, from near 100Milk Street to 67 State Street.336111		ic way			3 3	
Kilby Place, B.P., Public way, from 44 Kilby Street to approximately 63 feet northeasterly.13 6 1 0210902121King Square, Dor., at the junction of Adams Street and Neponset Avenue.1 0210916 1 3 7 02122Kilby Street, B.P., Public way, from near 100 Milk Street to 67 State Street.16 3 7 021223 6 1 11688 and 1712 Dorchester Avenue to 119 Neponset Avenue.	17 6 6				Kineo Street, Dor., Private way, Magnolia Street to 6 Mascoma Street	
5King Square, Dor., at the junction of Adams1Street and Neponset Avenue.116Kilby Street, B.P., Public way, from near 1001Milk Street to 67 State Street.33021226King Street, Dor., Public way, from between11688 and 1712 Dorchester Avenue to 119Neponset Avenue.19	Kilby Place, B.P., Public way, from 44				1 4 3	
Kilby Street, B.P., Public way, from near 1001Milk Street to 67 State Street.33021226King Street, Dor., Public way, from between11688 and 1712 Dorchester Avenue to 1191Neponset Avenue.					King Square, Dor., at the junction	of Adams
6King Street, Dor., Public way, from between11688 and 1712 Dorchester Avenue to 1191Neponset Avenue.	Kilby Street, B.P., Public way, from ne Milk Street to 67 State Street.	ear 100			1 3 7	
	6 1 1				King Street, Dor., Public way, from 1688 and 1712 Dorchester Avenu	

Street	WdPrec	Dist PWD Zip	Street	Wd	Prec Dist PWD Zip
1 - 67, 2 - 60	16 4			4 02134	
021 62 - 134, 71 - 173	16 5 3 7			Kingston Street, B.P., Public way, fro opposite 27 Edinboro Street to 79 Summ Street.	
62 - 134, 71 - 173 021 King Street, Rox., Public way, from Malcolm X Boulevard to 227 Roxbury Stree 9 5 7 10 02119 *Kingbird Road, W.R., Private way, from American Legion Highway to Sandpip Lane. 14 9 4 7 02124 Kingsboro Park, W.R., Public way, from 4 Centre Street to approximately 528 fr southeasterly. 19 3 6 2 02130 Kingsdale Street, Dor., Public way, fr between 9 and 37 Standish Street to 92 Wa Street. 1 - 29, 2 - 24 021 30 - 86, 31 - 89	5 3 7 22 1 et. om per 888 eet 14 2 4 3 24 14 7 4 3			3	te et 25
Kingsland Road, W.R., Public way, from Lasell Street to 840 Veterans of Foreign W Parkway. 20 17 6 6 6 02132	96			18 10 5 6 02131 Kittredge Park , Rox. Note; see Alvah Kittredge Park. Kittredge Street , W.R., Public way, from 44	14
 Kingsley Street, Bri., Public way, from 2 North Harvard Street to 25 Travis Street. 22 1 9 	222			Beech Street to 4278 Washington Street.	

	Street	WdPrec	Dist PWD Zip	Street	Wd	Prec Dist PWD Zip
6 02131					5 2 5	
	e Terrace, W.R., Private way, froge Street to westerly.	om			5 02127	
18 10 5	ge ou ee to motion y.				Knox Street, B.P., Public way, from 20 Church Street to approximately 133 fee southwesterly.	
6 02131					5 1 2	
Beach Stre Note; the	reet, B.P., Public way, from bet to 18 Kneeland Street. re is a branch to Knapp Street, fro Street to 83 Harrison Avenue.				1 02116 Kosciuszko Circle, Dor., at the junction o	
3 8					Columbia Road, William J. Day Boulevard and William T. Morrissey Boulevard.	1
2 1					13 3 3	
	Street, B.P., Public way, from 7	69			3 02125	
Atlantic A	venue to 702 Washington Street.				Kovey Court, H.P., Public way, from opposit 11 Kovey Road to approximately 145 fee northeasterly.	
2 1					18 19	
	t reet, H.P., Private way, fro 37 Readville Street to near 16 et.				5 8 02136	
18 19 5 8 02136					Kovey Road, H.P., Public way, from 2 ⁴ Raldne Road to approximately 940 fee northeasterly and southeasterly.	
Knoll Stre	et, W.R., Public way, from 14 eet to 60 Walter Street.	20			18 19	
1 - 45		20 4 5			5 8 02136	
2 - 11	8, 57 - 95	20 1			*Kreson Terrace, Chsn., Private way, from 15 Park Street to northwesterly.	3
	021	5 6 31				
	Street, Bri., Private way, from et to southwesterly.	n 4			8 02129	
22 8	-				Kristin Court, H.P., Public way, from 6 Dodg Road to approximately 155 fee southwesterly.	
9 4 02135					18 19	
	Street, S.B., Public way, from 2 h Street to 25 Telegraph Street.	60			5 8 02136	
7						



Street Wd	Prec Dist PWD Zip	Street	Wd	Prec Dist PWD Zip
L Street, S.B., Public way, from 1662 Columbia Road to between 687 and 701 East Second			1 - 235, 2 - 198	20 10
Street.				6
	5			6 02132
	2		200 - 246	20
:	5			5
35 - 81				6
35 - 81				6 02132
	2		237 - 397, 250 - 396	20
0212				14
	5			6 6
	5			02132
			409 - 439, 410 - 442	20
0212	5			5 6
139 - 233	7			6
			452 401 450 540	02132
			453 - 481, 458 - 548	20 13
0212				6
,	7			6
	2		487 - 643, 554 - 632	02132 20
			487 - 045, 554 - 052	12
0212	7			6
Laban Pratt Road, Dor., Public way, from 32				6 02132
Boutwell Street to 76 Westglow Street.	5		640 - 776, 651 - 913	20
7: 7	3			17
02122				6
La Fayette Avenue, B.P., Public way, from 18:	:			6 02132
Endicott Street to 138 Prince Street.			1100 - 1400	20
4	1			17
02113				6 6
				02167
	1 5		Lake Street, Bri., Public way Commonwealth Avenue to 480	
31	3		Street. 1 - 219, 2 - 174	22
02111			1 219,2 174	8
				9
Lafield Street, Dor., Public way, from 334 Centry Street to 41 Dix Street.				4 02135
43			180 - 260, 223 - 261	22
7				10
02122				9 4
*La Grange Place, Rox., Private way, from	1			02135
opposite 30 Blue Hill Avenue to northwesterly.	7		St. John's Seminary.	22
8 7				8 9
	•			4
02119				02135
83 1	3		*Lake Shore Court, Bri., Private Lake Shore Road to approxima northwesterly.	
02116				4
La Grange Street, W.R., Public way, from nea 4765 Washington Street to the Boston and Newton Boundary Line.			02135	

Street	WdPrec	Dist PWD Zip	Street	Wd	Prec Dist PWD
Lake Shore Road, Bri., from 150 Kenrick to 138 Lake Street. Public way, from 138 Lake Stree approximately 1,245 feet southwesterly.				Lambert Avenue, Rox., Public way, from Cedar Street to Kenilworth Street at 27 Duo Street. 1 - 45, 2 - 90	
 *Private way, from the end of the public v 150 Kenrick Street. 	22 89				5 7 10 2119
02135	4			55 - 73	11 2
*Lake Shore Terrace, Bri., Private way, 144 Lake Shore Road to approximately 26 southwesterly.	0 feet 22 89			02 Lambert Street, Rox., Public way, from	7 10 119 36
02135	4			Highland Street to 27 Lambert Avenue.	9 57
*Lakeside Avenue, H.P., Private way, fro Sprague Street to the Boston and De				02119	10
Boundary Line.	18 20 8			Lamson Court, E.B., Public way, from Lamson Street to approximately 180 northwesterly.	feet 1 11
Lakeville Road, W.R., Public way, fro				02128	9
Beaufort Road to opposite 572 Centre Stre 02130	56 2			Lamson Street, E.B., Public way, from Maverick Street to opposite 199 Webster Stree 1 - 75, 2 - 26	
Lamartine Place, W.R., Public way, from Lamartine Street to Lawndale Terrace.	n 266 19 66			02	1 1 9 128
02130	2			32 - 80	1 2 1 9 128
Lamartine Street, Rox., W.R., Public way	, from			Lanark Road, Bri., Public way, from 30 Kin Road to the Boston and Brookline Bound Line.	
Heath Street opposite Bromley Stree approximately 700 feet southerly and ther an intervale, from 270 Centre Street to 92 Street.	et to after			1 - 15, 2 - 14, in the Town of Brookline. 16 - 64, 19 - 85	21 12
1 - 107, 2 - 206	10 7			02	9 4 146
112 - 252, 113 - 291	7 2 02130 19 4			80 - 84	21 14 9 4 146
252 - 340, 297 - 339	6 2 02130 19			86 - 128, 97 - 127	21 13 9 4
	6 6				146
_	2 02130			Lancaster Street, B.P., Public way, from Causeway Street to near 107 Merrimac Stree	
*Lamartine Terrace, W.R., Private way, 269 Lamartine Street to northwesterly.	19			02114	
02130	46 2			Landing Street, E.B., Public way, from Bo Street between Maverick Street and Sun Street to Liverpool Street between Mave Street and Sumner Street.	nner

Street	WdPrec Dist PWD Zip Street	Wd	Prec Dist PWD Zip
	41		4
00100	9	02135	
02128		Lansdowne Street, B.P., Public way, from	
Landor Road, Dor., Public way, from 1200 Hill Avenue to 15 Leston Street.	5 Blue 14	Brookline Avenue to 145 Ipswich Street.	5 28
Thin Avenue to 15 Leston Street.	54		10
	7	02215	
02126		Lantern Lane, W.R., Public way, from oppo	
Lands Court, B.P., Private way, from near North Street to southeasterly.	ar 227 3	234 Weld Street to approximately 275 northeasterly.	feet 20
North Street to southeasterry.	11	normeasterry.	66
02112	1	02121	6
02113		02131	
Landseer Street, W.R., Public way, from Bellevue Street to 2048 Centre Street.	n 119 20	Larch Place, W.R., Public way, from 375 H Park Avenue to approximately 185	Iyde feet
Denovae Succe to 2010 Contro Succe.	14	northwesterly at the M.B.T.A. Railroad.	19
6	6		12
02132		6 02131	2
Landseer Terrace, W.R., Public way, from Landseer Street to approximately 133		Larch Street, Bri., Public way, from 79 Ken	rick
southwesterly.	20	Street to 19 South Crescent Circuit.	lick
<i>,</i>	14	1 - 17	22
6 02132	6		10 9
Lane Park, Bri., Public way, from 249	Foster		4
Street to 257 Foster Street.	22	02 - 82, 19 - 75	2135 22
	89	2 - 62, 19 - 75	4
02135	4		9 4
_	с.	02	2135
*Lanesville Terrace, W.R., Private way, opposite 22 Arboretum Road to		Larchmont Street, Dor., Public way, from	90
Washington Street.	19	Greenbrier Street to 62 Waldeck Street.	
	76 2	Odd	17 2
02131	2		4
Š I anglas D I an D Daiasta	for m		3
*Langdon Place, B.P., Private way, opposite 220 North Street to southeasterly.		Even 02	2124 17
11 5	11		3
02113	1		4 3
	nosito	02	2124
Langdon Street, Rox., Public way, from op 457 Dudley Street to 173 Norfolk Avenue.	posite	Laredo Street, Dor., Public way, from	107
1 - 43, 2 - 68	8	Devon Street to 120 Stanwood Street.	14
	5 7		14 3
	3	02121	
45 - 85, 70 - 86	02119 8	*Lark Drive, W.R., Private way, f	rom
+5 - 65, 70 - 60	6	Hummingbird Lane to approximately 156	
	7	westerly.	14 94
	3 02119		94 7
Langford Park, Rox., Public way, fro		02124	
Copeland Street to approximately 203		Lark Street, S.B., Public way, from 210	
southeasterly.	12 47	Colony Avenue to near 10 Frederick Street after an interval, from 179 West Eighth Street	
	47	184 West Ninth Street.	7
02119			52
Langley Road, Bri., Public way, from 14		02127	5
Avenue to 530 Washington Street.	22 79		
	12		

Street	WdPrec Dist PWD Zip	Street	Wd	Prec Dist PWD Zip
Larkhill Road, W.R., Public way, from Bellevue Street to 123 La Grange Street. 6 02132	287 20 10 6		Laurie Avenue, W.R., Public way, from Baker Street to 80 Caledonian Avenue. 6 02132	104 20 16 6
 Larose Place, Bri., Public way, from Monastery Road to approximately 354 northwesterly. 6 			Lauten Place, S.B., Private way, from 874 Second Street to northerly. 02127	East 6 72 5
02135 Lasell Street, W.R., Public way, from Addington Road at Bonair Street to 485 F Street.	101		Laval Street, H.P., Public way, from Arlington Street to 142 Central Avenue.	103 18 14 8
6 02132 Lathrop Place, B.P., Private way, from	17 6 309		02136 Lawley Street, Dor., Public way, from oppo 12 Ericsson Street to opposite 36 Water Stre Franklin Street near Tenean Street.	
Hanover Street to southeasterly. 02113	3 31 1		3 02122 Lawn Avenue, E.B., Private way, from	10 7
Latin Road, W.R., Public way, from near 10 Theresa Avenue to approximately 380 northeasterly.			Lawn Avenue, E.B., Thvate way, from Leverett Avenue to 20 Palermo Street.	1 12 9
6 02132 *Lattimore Court, B.P., Private way,	6 from		Lawn Street, Rox., Public way, from 163 H Street to 251 Heath Street. 1 - 97, 2 - 110	leath
Kendall Street to opposite 85 Lenox Street.	9 37 1		02	6 6 10 2120
02118 Laurel Avenue, H.P., Private way, from Trelawney Street to northeasterly.	1 15 18 65 8		101 - 111	10 8 8 10 2120
02126 Laurel Street, Chsn., Public way, from opp 20 Cedar Street to 31 Monument Square.	2 31		Lawndale Terrace, W.R., Public way, from Lamartine Street to 9 Oakdale Street.	260 19 66 2
02129 Laurel Street, Rox., Public way, from 48 Street to 12 Humboldt Avenue. Odd	12		02130 Lawnwood Place, Chsn., Public way, from Main Street to approximately 222 northeasterly.	feet 2 61
C	3 7 10 2119		02129 Lawrence Avenue, Dor., Public way, from	
Even	11 5 7 10 2119		Blue Hill Avenue to 239 Magnolia Street. 02121 Lawrence Court, S.B., Private way, from	14 14 3
Lauriat Street, Dor., Public way, from opp 49 Callender Street to 49 Woodrow Avenue 4	oosite		West Third Street to southwesterly.	6 12 5
02124			*Lawrence Place, Bri., Private way, f between 200 and 214 Market Street	

Street	WdPrec	Dist PWD Zip	Street	Wd	Prec Dist PWD	Zip
southeasterly.	22 69			Public way, from 30 Magnolia Street to nea Alexander Street.	r 31	
02135	4			*Private way, from near 26 Alexander Streethe M.B.T.A. Railroad.	et to	
Lawrence Street, B.P., Public way, f	rom 62			Odd	13	
Berkeley Street to 87 Dartmouth Street.					4	
1 - 27, 2 - 26	5				7 3	
	1 2			02	2125	
	1			Even	13	
	02116				2	
28 - 50, 29 - 49	4				7 3	
	1 2			02	2125	
	1					
	02116			*Ledge Way, W.R., Private way, from		
Lawrence Street, Chsn., Public way, from	1 Phinns			Ledge Road to East Boundary Road.	18	
Street to West School Street and a				5	11 6	
interval, from 26 Austin Street to 26	5 Union			02131	0	
Street.	2			Ladgebreak Dead Der Dublie way from	- 41	
	11 1			Ledgebrook Road, Dor., Public way, from Meadowbank Avenue to 296 River Street.	1 41 18	
02129	1				14	
					7	
*Lawson Place, E.B., Private way, fr				02126		
Princeton Street to southeasterly.	1			Ledgedale Road, W.R., Public way, from	n 80	
1	10 9			Buchanan Road to 127 Weld Street.	20	
02128)				66 6	
Lawton Street, H.P., Public way, from o	opposite			02131	0	
17 Colchester Street to approximately				Ledge Hill Road, W.R., from 250 Spring S	treet	
southeasterly.	18 20			to Walnut Street.		
5	20 8			Public way, from 250 Spring Street to opposit	te 95	
02136	0			Laurie Avenue.		
Lawton Terrace, H.P., Public way, f	rom 24			*Private way, from 95 Laurie Avenue to Wa		
Lawton Street to approximately 22				Street.	20 16	
northeasterly.	18			6	6	
-	20			02132		
5 02136	8			Ledgewood Road, W.R., Public way, from	361	
				Corey Street to opposite 47 Cricket Lanen.	20	
Leahaven Road, Dor., Public way, f					20	
Meadowbank Avenue to between 260 a River Street.	and 280 18			6	6	
River Succe.	14			02132		
	7			Lee Street, W.R., Public way, from 95 Care		
02126				Avenue to 96 McBride Street.	11 96	
Leamington Road, Bri., Public way, fro	om 1725				2	
Commonwealth Avenue to 21 Wal	lingford			02130	-	
Road.	21			Lee Hill Road, W.R., Public way, from	675	
1 - 9	21 11			South Street at 4155 Washington Stree		
	9			approximately 269 feet northwesterly.		
	4			Odd	19	
	02135				11	
2 - 52, 11 - 67	21 13				5 2	
	13			02	2131	
	4			Even	20	
	02135				2	
Lebanon Street, Dor., from 30 Magnoli	a Street				5 2	
to the M.B.T.A. Railroad.				01	2131	
					-	

Street	WdPrec	Dist PWD Zip	Street	Wd	Prec Dist PWD	Zip
Leeds Street, S.B., Public way, from Dorchester Avenue to 51 Woodward Street.	558 7 62 5			*Lena Terrace, Dor., Private way, from a poi approximately 155 feet southeast of 90 Lon Road to northwest of 85 West Selden Street.	na 18	
02127					14 7	
Leedsville Street, Dor., Public way, from Adams Street to 1331 Dorchester Avenue.	124 15			02126		
	93 3			Leniston Street, W.R., Public way, from 32 Beech Street to 165 Walworth Street at 20 Cornell Street.		
02122					95 6	
*Legends Way, B.P., Private way, from Causeway Street to approximately 365 northwesterly.				02131 Lennoco Road, W.R., Public way, from		
02114	58 1			Orchardhill Road to approximately 232 fe northeasterly.		
					2	
*Legion Place, W.R., Private way, from Canterbury Street to approximately 228				02130		
northwest of 809 American Legion Highway				*Lennon Court, S.B., Private way, fro Columbia Road between Farragut Road and Street to northerly.		
02131	2			(92	
Leicester Street, Bri., Public way, from Washington Street to approximately 613				02127	5	
northeast of 25 Arlington Street.				Lenox Street, B.P., Public way, from near 89		
1 - 59, 2 - 80	22 3			Tremont Street to 1855 Washington Street.	9 37	
	9 4			02118	1	
	2135			Lenoxdale Avenue, Dor., Public way, from 52	25	
63 - 125, 84 - 126	22 12 9			Gallivan Boulevard to Hill Top Street betwee Granite Avenue and Myrtlebank Avenue.	en 16	
0	4 2135			3	12 7	
Leighton Road, H.P., Public way, from 26 A	lwin			02124		
Street to 56 Dietz Road.	18 19			Leo M. Birmingham Parkway, Bri., from Nor Beacon Street at 1850 Soldiers Field Road		
5 02136	8			near 530 Western Avenue. Note; this is a park road, under the care, contr and custody of the D.C.R.	ol	
Leland Road, W.R., Public way, from a	point			1 - 273, 130 - 274	22	
approximately 86 feet southeast of 47 Cre Road to the Boston and Brookline Bour					12 9	
Line.	20 66			021	4 35	
02167	6			2 - 120	22	
02167					5 9	
*Leland Street, W.R., Private way, from Wachusett Street to approximately 194 northwesterly and from 10 Wachusett Stree	feet			021	4 35	
approximately 203 feet southeasterly.	19 76			5	15	
02130	2				83 3	
Leman Place, B.P., Private way, from 184				02122		
Street to northwesterly.	3 61 1			Leonard Place, S.B., Private way, from 799 Ea Fourth Street to southeasterly.	ast 6 82	
02110					5	

Street	WdPrec	Dist PWD Zip	Street	Wd	Prec	Dist PWD	Zip
Leonard Street, Dor., Public way, free Adams Street to 57 Clayton Street.				*Leterfine Terrace, Dor., Private way, from Howard Avenue to southeasterly.	116 13		
Odd	15 8				47 3		
	3			02125	3		
Even	3 02122 15			Letitia Way, Bri., Public way, from 105 Bray Road to 92 Nonantum Street.	yton 22		
	6 3				49 4		
	3			02135	4		
	02122			Levant Street, Dor., Public way, from	324		
Leroy Street, Dor., Public way, from 34 Street to 430 Geneva Avenue.	Ditson 15			Geneva Avenue to 31 Topliff Street.	15		
Street to 450 Geneva Avenue.	83			1 - 37, 2 - 14	15 5		
02122	3				4 3		
	201			02	122		
Leseur Road, H.P., Public way, from Fairmount Avenue to approximately				16 - 30	15		
southwesterly.	18				2 4		
5	16 8				3		
02136	0			02	122		
Lesher Street, W.R., Public way, from 57	6 South			*Leverett Avenue, E.B., Private way, from 1	229		
Street to 4011 Washington Street.	19			Bennington Street to near 8 Lawn Avenue.	1 12		
5	11 2			1	9		
02131				02128			
*Leslie Park, Rox., Private way, fro Walnut Avenue to northwesterly.	12			Leverett Circle, B.P., at the junction of Cha Street, Charles River Dam, Martha Road Nashua Street.			
	37 10			Note; this circle, is under the care, control			
02119	10			custody of the D.C.R.	3 58		
Leslie Street, Dor., Public way, from 350 Street to 57 Dix Street.	6 Centre			02114	1		
Odd	16 4 3			Leverett Street, E.B., Private way, from oppo 1229 Bennington Street to the M.B.? Railroad.			
	7 02122				12		
Even	16			1 02128	9		
	5 3			Lewis Place, Rox., Public way, from 449 Duc	dlav		
	7 02122			Street to approximately 177 feet southwester			
*Lester Place, W.R., Private way, fro	om 630			10	/		
Centre Street to easterly.	19			02119			
	66 2			Lewis Street, B.P., Public way, from			
02130				Commercial Street to opposite 14 Moon Street	et. 31		
*Lester Street, Rox., Private way, from	opposite				11		
15 Clifton Street to northeasterly.	8			02109			
	67 3			Lewis Street, E.B., Public way, from 1 Marg	inal		
02119	-			Street to approximately 455 feet southwester			
Leston Street, Dor., Public way, fro	om 749				13 19		
Morton Street to 14 Woolson Street.	14 54				17		
	34 7			02128			
02126				Lewis Wharf, B.P., Private way, from 28 Atla Avenue to southeasterly.	ntic 3		

Street	WdPrec Dist PWD Zip	Street	Wd	Prec Dist PWD
	11			9
02110	1		125 217 109 207	02128
02110			135 - 317, 198 - 306	9
Lewiston Street, H.P., Public way, 18 Frazer Street to 125 Safford Str				1
1 - 39, 2 - 38	18			9 02128
	8			
	5 8		Leyden Street, E.B., Public way, from Bennington Street to 115 Boardman Stree	
	02136		Bennington Street to 115 Boardman Stree	t. 1 13
42 - 108, 43 - 109	18		1	9
	15		02128	
	5 8		Leyland Street, Dor., Public way, from H	Burgess
	02136		Street to 11 East Cottage Street.	8
**				57 3
*Lexington Avenue, Chsn., Priv 126 Bunker Hill Street to 7 Conco			02125	5
120 Buiker IIII Street to 7 Conco	41		Libbey Street, W.R., Public way, from o	nnosite
	1		14 Keith Street to 261 Vermont Street.	20
02129				17
*Lexington Avenue, E.B., Private	way, from 37		6 02132	6
Lexington Street to southeasterly.	1		02152	
	71		*Liberty Drive, S.B., Private way,	from
02128	9		Courthouse Way to Marina Park Drive.	6
	c 007			12 5
Lexington Avenue, H.P., Public v River Street to 89 Westminster Str			02210	
	15		Liberty Mall, B.P., from opposite 24	Beacon
5	8		Street (the Massachusetts State House)	at the
02136			Shaw Monument, passing thru the	
*Lexington Place, E.B., Private	way, from 53		Common to the La Fayette Mall.	5 38
Lexington Street to southeasterly.	1			1
	71 9		02108	
02128	9		Liberty Place, S.B., Public way, from 77	
Lexington Square, E.B., at the ju	nction of East		Street to approximately 130 feet southeas	-
Eagle Street, Lexington Street, Sh				76 25
	91			
02128	9		02127	
			Liberty Square, B.P., at the junct	
Lexington Street, Chsn., Public opposite 113 Bunker Hill			Batterymarch Street, Kilby Street and	
Monument Square and 2 Tremont			Street.	3 61
	41			1
02129	1		02109	
	Deviler Street		*Lieutenant Pamela Donovan Road	, Bri.,
Lexington Street, E.B., from 265 to 325 East Eagle Street.	Border Street		Private way, from opposite 170 Wash	hington
Public way, from 325 East Eagle	Street to 303		Street to approximately 260 feet northeas	-
Meridian Street.			11	21 94
*Private way, from 300 Meridian	Street to 265			
Border Street. 1 - 17	1		02135	
1 - 17	6			
	1			
	9			
2 - 194, 19 - 131	02128		Life Street, Bri., from 155 North Beacon	n Street
	7		to approximately 272 feet northeast of 7	/ Guest
	1		Street.	

Public way, from 77 Guest Street to 155	North			
Beacon Street.			Lincoln Street, Bri., Public way, from Cambridge Street to opposite 83 Leo	
*Private way, from 77 Guest Stree approximately 272 feet northeasterly.	t to 22 59 4		Birmingham Parkway. 1 - 203, 2 - 130	22 5 9
02135	4		02	4
Lila Road, W.R., Public way, from 19 C Road to 73 Whitcomb Avenue.	alvin 19 26 2		02 140 - 360, 205 - 359	1135 22 2 9 4
02130				.134
*Lilac Terrace, W.R., Private way, from Kittredge Street to approximately 204 northwesterly.			Lincoln Street, Dor., Public way, from Adams Street to 1492 Dorchester Avenue.	265 16 13 7
5	6		02122	
02131 Lillian Street, E.B., Public way, from Bayswater Street to 101 St. Andrew Road.	1 12		Lincoln Street, H.P., Public way, from near Harvard Street to 1093 River Street. 5 02136	85 18 13 8
1 02128	9		Lincoln Triangle , B.P., at the junction	of
Lillie Way, W.R., Private way, from 307 Ve of Foreign Wars Parkway to northwesterly.	erans 20		Columbus Avenue and Eliot Street.	5 12 1
6	19 6		02116	1
02167			Linda Lane, Dor., Private way, from 366 Sa	
*Lilly Street, S.B., Private way, from 191	Fudor		Hill Avenue to southwesterly.	13 10
Street to 182 West Seventh Street.	6 32 5		3 02125	3
02127			Lindall Court, B.P., Private way, from Phillips Street to northerly.	83 5
Lime Street, B.P., Public way, from ne Brimmer Street to 44 River Street.	5 58		02114	48 1
02108	1		*Lindall Place, B.P., Private way, from	326
*Lincoln Place, Bri., Private way, from Lincoln Street to northeasterly.	n 74 22		Cambridge Street to southerly.	5 48 1
Encom succe to northeasterry.	59		02114	1
02135	4		Lindall Street, W.R., Public way, from Cummins Highway to opposite 48 Murray	
Lincoln Place, Chsn., Private way, from 2: Street to northeasterly.	Elm 2		Road.	19 13
Street to horneasterry.	51		5	2
02129	1		02131	
Lincoln Plaza, B.P., at the junction of Street, Lincoln Street and Tufts Street.	3 82		*Linden Avenue, H.P., Private way, ff opposite 19 Tileston Street to southwesterly.	
02111	1		02126	
Lincoln Street, B.P., Public way, from Kne Street between Albany Street and Utica Str 125 Summer Street at Church Green.	eet to 3 82		*Linden Court, Dor., Private way, from Linden Street to southwesterly.	14 15 63 3
02111	1		02122	

Street	WdPrec	Dist PWD Zip	Street	Wd	Prec Dist PWD) Zip
*Linden Road, W.R., Private way, fr	om 2470				14	
Centre Street to Dana Road near Walnut				6 02132	6	
15	66			Linvale Terrace, Dor., Public way, from 18 and 34 Gladeside Avenue to opp		
02132				Mamelon Circle.		
Linden Street, Bri., Public way, fr Cambridge Street to 1197 Comm Avenue.				Odd	18 4 4	
1 - 61, 2 - 62	21				7 02126	
	4 9 4			Even	18	
	02134				4	
71 - 109, 72 - 110	21 5				7 02126	
	9 4 02134			Linwood Square, Rox., from 27 Linwood to opposite 41 Centre Street near H Avenue.		
Linden Street, Dor., Public way, from Freeport Street to 48 Juliette Street.	near 79			Public way, from 27 Linwood St approximately 218 feet northeasterly.	treet to	
1 - 19, 2 - 20	15 6 3			*Private way, from the end of the public opposite 41 Centre Street near H Avenue.		
	3				57	
25 - 75, 26 - 74	02122 15			02119	10	
	9 3 3			Linwood Street, H.P., Public way, from Street to 1323 River Street.	58 Child 18	
	02122			5	12 8	
From Adams Street to Juliette Stre	9			02136	0	
	3 3 02122			Linwood Street, Rox., Public way, from 75 Centre Street to opposite 64 Highland Odd		
Linden Street, S.B., Public way, from 502 East Fourth Street to 9 Thomas Part					5 7 10	
	5			Even	02119 11	
02127 Lindow Severe B.P.				Lven	1	
Lindsay Square, B.P. Note; see John F. Lindsay Square.					7 10 02110	
Lindsey Street, Dor., Public way,					02119	
Greenbrier Street to 70 Waldeck Street.	17 24			*Lisbon Street, E.B., Private way Monsignor Albert A. Jacobbe Road		
02124	3			Sumner Street.	1	
Lingard Street, Dor., Public way,	from 32				31 9	
Hartford Street to opposite 52 Magnolia				02128		
4	73			Liszt Street, W.R., Public way, from Washington Street to the West Roxbury		
02125				between Nikisch Avenue and Schubert S	Street. 20 95	
Linley Terrace, S.B., Public way, from Third Street to approximately 185 feet s				02131	6	
The shoet to approximatory 105 forts	65 25			Litchfield Court, E.B., Private way, fr		
02127	23			Sumner Street to northeasterly.	1 11	
02127				02128	9	
Linnet Street, W.R., Public way, fi Bellevue Street to 287 La Grange Street				02128		

Street	WdPrec	Dist PWD Zip	Street	Wd	Prec	Dist PWD	Zip
Litchfield Street, Bri., Public way, from 106 and 130 Lincoln Street to 408 Avenue.				*Lochdale Road, W.R., Private way, Washington Street to approximately northwesterly at the M.B.T.A. Railroa Odd	v 421 feet d.		
00105	4			Odd	19 7		
02135					6		
Lithgow Street, Dor., Public way, Wainwright Street to 630 Washington S 1 - 35, 2 - 64				Even	2 02131 19 11 5 2		
	02124				02131		
43 - 61	16 3 3 7 02124			Lochland Road, H.P., Public way, Milton Avenue to 24 Summit Street. 5 02136	from 136 18 16 8		
Littledale Street, W.R., Public way, Dale Street to approximately 2 northeasterly.				Lochstead Avenue, W.R., Public way Centre Street to 414 Jamaicaway. Odd	19 3		
02131	Ũ				6 2		
Livermore Street, Dor., from 568 Highway to Hebron Street between Street and Messinger Street. Public way, from 568 Cummins Hig approximately 100 feet northeast Stonecrest Road.	n Currier ghway to			Even	02130 19 5 6 2 02130		
*Private way, from the end of the publ Hebron Street between Currier S Messinger Street. 1 - 25, 2 - 38				*Locke Place, S.B., Private way, from Fourth Street to northerly. 02127	n 592 East 6 42 5		
27 - 135, 42 - 124	5 7 02126 18 21 5			*Locksley Street, W.R., Private wa Parley Vale to 87 Robinwood Avenue. 02130			
Liverpool Street, E.B., Public way, from Square near 154 Meridian Street to 90 Street.				Lockwood Street, H.P., Public way, Huntington Avenue to 612 Ma Avenue. 02136			
02128	9			Locust Street, Dor., Public way,			
Livingstone Street, Dor., Public way, f Blue Hill Avenue to 125 Lucerne Stree Odd				Dorchester Avenue to approximately east of 135 Buttonwood Street and interval, from Von Hillern approximately 195 feet easterly at the Railroad.	d after an Street to		
Even	02124 14 12 4 7 02124			02125 Locust Street, H.P., Private way, from Street to 48 Tileston Street. Odd	-		
					02126		

Street	WdPrec	Dist PWD Zip	Street	Wd	Prec Dist PWD Zip
Even	18				56
	6 5			02132	6
	8				- 200
	02126			Long Wharf, B.P., Private way, from Atlantic Avenue to southeasterly.	3
Lodgehill Road, H.P., Public way, from					11
Beechmont Street to 267 West Street.	18 22			02110	1
5	8			Longfellow Bridge, from Charles Street	(in the
02136	0.0			City of Boston) to Main Street (in the	
Logan Street, Rox., Public way, from Lambert Avenue to 33 Thornton Street.	n 80 9			Cambridge). Note; this bridge, is under the care, contri	rol and
	57			custody of the D.C.R.	3
02119	10				58 1
Logan Way, S.B.				02114	
Note; see General Lawrence J. Logan Way.				Longfellow Place, B.P., Private way, from Staniford Street to northwesterly.	om 64
Lomasney Way, B.P., Public way, Causeway Street at 150 Staniford Street to				Note; this street, is not for public use.	3
65 Martha Road.	3				58 1
	58 1			02114	-
02114	1			Longfellow Street, Dor., Public way, from	om 50
Lombard Place, B.P., Private way, from	n 84			Draper Street to 74 Topliff Street.	15 73
Prince Street to 4 Thacher Street.	3 41				3
	1			02122	
02113				Longmeadow Street, Dor., Public way, near 28 Batchelder Street to 38 Clifton Str	
Lombard Street, Dor., Public way, fro Bushnell Street to 13 Carruth Street.	m 22 16			Odd	8
Busilien Steet to 15 Cantum Steet.	83				5 7
02124	7				3
London Court, E.B., Private way, from	103			Even	02119 8
London Street to southeasterly.	1				6
	61 9				7 3
02128	,				02119
London Street, E.B., Public way, from	m 73			Longwood Avenue, Rox., Public way,	
Bennington Street to 120 Sumner Street. 44 - 160, 45 - 161	1			opposite 46 St. Alphonsus Street to the l and Brookline Boundary Line.	Boston
11 100, 15 101	4			130 - 144, 135 - 139	10
	1 9				1 8
	02128				10 02115
165 - 235, 166 - 216	1 6			153 - 349, 156 - 350	4
	1 9				10 8
)2128				10
Long Avenue, Bri., Public way, from ne	ar 84			350 - 386, 351 - 385	02115
Allston Street to 1315 Commonwealth Ave	nue. 21				10
7	21 94				8 10
02134					02115
Long Island, Boston Harbor.	1			Lonsdale Street, Dor., Public way, from Adams Street to 1758 Dorchester Avenue.	
Long Island Head, Boston Harbor.	1			Odd	16
-	-				6 3
Long Terrace, W.R., Private way, from Heldun Street to southeasterly.	n 17 20				5

Street	WdPrec	Dist PWD Zip	Street	Wd	Prec Dist PWD
Even	7 02124 16			Lorraine Terrace, Bri., Private way, opposite 162 Kelton Street to southwesterly.	21 99
	43			02134	4
	7			Lothian Road, Bri., Public way, from	146
Lorenzo Street, Dor., Public way, Walnut Street to opposite 11 Woodwort	h Street.			Chiswick Road to 163 Strathmore Road. 9	21 15 4
10	16 37			02135 Lothrop Street, Bri., Public way, from 46	Lao
02122				M. Birmingham Parkway to 15 Portsm Street.	outh 22
Lorette Street, W.R., from 2081 Centre the M.B.T.A. Railroad. Public way, from 2081 Centre Street to				02135	59 4
15 Hillcrest Street.				Lotus Avenue, W.R., Private way, from 33 L	otus
*Private way, from 15 Hillcrest Stre M.B.T.A. Railroad.	et to the 20 56			Street to northeasterly.	11 86 2
02122	6			02130	2
02132 *Loring Place, H.P., Private way, Loring Street to northwesterly.	from 47 18			*Lotus Street, W.R., Private way, from Forest Hills Street to northwest of L Avenue.	
5	18 8				86
02136	0			02130	2
Loring Street, H.P., Public way, from 47 Tyler Street to 55 Williams Avenue. Odd	opposite 18 18 5			Louder's Lane, W.R., from 1011 Centre Stre northwesterly. Public way, from 1011 Centre Street approximately 100 feet northwest of Ca Road.	to
Even	8 02136 18			*Private way, from the end of the public wa northwesterly.	19
	17 5 8			02130	26 2
Loring Street, S.B., Public way, from Eighth Street to 173 West Seventh Street				*Louis Terrace, Dor., Private way, from Ashmont Street to northwesterly.	382 16 63 7
02127	5			02124 Louisburg Square, B.P., Private way, 1	fuo an
Lorna Road, Dor., Public way, from 94 Street to approximately 750 feet sou Lena Terrace.	thwest of 18			opposite 88 Mt. Vernon Street to opposite Pinckney Street.	e 81 5 38
	14 7			02108	1
02126				Louis D. Brown Way, Dor., Public way, fror	n 49
Lorne Street, W.R., Public way, f Harvard Street to approximately northwest of Wilson Street.				Corona Street to 66 Westville Street.	15 54 3
	94 7			02124	
02124				Louis Prang Street, Rox., Public way, from Fenway to 499 Huntington Avenue.	230
Lorraine Street, W.R., Public way, Colberg Avenue to 30 Iona Street.	from 103 20 85 6			Odd	4 9 7 10
02131	0			02	2115

Street	WdPrec	Dist PWD Zip	Street	Wd	Prec	Dist PWD	Zip
Even	4 10 8			Lubec Street, E.B., Public way, from 128 Street to near 191 Porter Street.	Gove 1 21 9		
	10 02115			02128	9		
Lourdes Avenue, W.R., Public way, from Forest Hills Street to 159 Forest Hills Stree				Lucerne Street, Dor., Public way, from Morton Street to 53 Stratton Street. 1 - 127, 34 - 132	14 12		
02130					4 7		
Lovejoy Wharf, B.P., from opposite Causeway Street to the D.C.R. Locks a Charles River. Note; this Street, is under the care, contro custody of the D.C.R.	at the			2 - 30	02124 14 10 4 7		
	1			133 - 191, 138 - 192	02124 14		
02114					13		
Lovell Street, E.B., Public way, from a approximately 300 feet southwest of Ne Road to approximately 100 feet northea	ptune ast of				4 7 02124		
Neptune Road. 1 02128	1 10 9			*Lucy Street, Dor., Private way, from I Avenue to Enterprise Street.	District 7 82 3		
Lovell's Island, Boston Harbor.	1			02125			
Lovis Street, S.B., Public way, from opposit Gold Street to opposite 197 West Fifth Stre				Ludlow Street, Chsn., Public way, from 16 Street to near 25 Mead Street.	Eden 2 61 1		
02127				02129			
Lowell Court, B.P., Private way, from Tam Street to southeasterly. 02116	worth 3 82 1			Lyall Street, W.R., Public way, from 58 Farm Road to 47 Vermont Street. 6 02132	Brook 20 17 6		
*Lowland Place, E.B., Private way, from	103			*Lyall Terrace, W.R., Private way, from 92	Trall		
Everett Street to southwesterly.	1 11 9			Street to southwesterly.	20 17 6		
Lowney Lane, H.P., Note; see Irene Lowney Lane.				Lydon Way, Dor. Note; see Monsignor Patrick J. Lydon Way	/.		
 Lowney Way, Chsn., Public way, from 1 B Hill Street to 15 Chestnut Street. Note; the portion of Lowney Way, fron junction of Adams Street and Mt. Vernon to 15 Chestnut Street, is under the care, ca and custody of the MassDOT. 02129 Loyola Circle, W.R., Public way, from 14 Grange Street to approximately 530 southeasterly. 6 02132 	n the Street ontrol 2 21 1 48 La			Lyford Street, Dor., Public way, from op 180 Stratton Street to opposite 112 Wo Avenue. 4 02124 Lynde Street, B.P., Public way, from Cambridge Street to approximately 13 northerly. Odd Even	odrow 14 10 7 n 131		

Street	WdPrec	Dist PWD Zip	Street	Wd	Prec Dist PWD Zip
	1 02114			southwesterly.	21 13
Lynde Street, Chsn., Public way, from Street to New Rutherford Avenue Austin Street and Rutherford Avenue.	Arrow			9 02135 Lynn Street, B.P., Public way, from 3	4
	11 1			Street to 34 Thacher Street.	3 41
02129 Lyndeboro Place, B.P., Private wa	y, from			02113	1
Charles Street South to northeasterly.	5 12 1			*Lynnville Terrace, Dor., Private w opposite 202 Washington Street to the Railroad.	
Lyndeboro Street, Chsn., Public wa opposite 14 Essex Street to oppo Middlesex Street.				02121 Lyon Street, Dor., Public way, from Street to 1287 Dorchester Avenue. Odd	3 80 Adams 15
02129				Odd	4
Lyndhurst Street, Dor., Public way opposite 29 Allston Street to 554 Was Street.					3 3 02122
	64 7			Even	15 9 3
02124 Lyne Road, Bri., Public way, from opp Union Street to approximately 2					3 02122

Street

Street	WdPrec	Dist PWD Zip	Street	Wd	Prec	Dist PWD	Zip
M Street, S.B., Public way, from 1730 Road to between 621 and 849 East Firs				Marvin Street and Vernon Street.	9 57		
1 - 91, 2 - 66	6 7			02120	10		
	2 5 02127			Maffa Way, Chsn., Public way, from Cambridge Street to the Boston and S	omerville		
72 - 160	6 8 2			Boundary Line.	2 71 1		
	5			02129			
101 - 163	02127 6 6			Magazine Street, Rox., Public wa opposite 409 Dudley Street t Massachusetts Avenue.	o 1003		
	2 5			1 - 55	8 5		
166 222 167 220	02127				7		
166 - 232, 167 - 239	7 1				1/10 02119		
	2			2 - 24	8		
	5 02127				7 7		
					1/10		
*M Street Place, S.B., Private way, fro					02119		
Street to westerly.	6 62			30 - 68	8 3		
	5				3 7		
02127					1/10		
MacDonald Street, H.P., Public way,				57 - 149, 70 - 150	02119 8		
Bateman Street to 78 Hallron Street.	18 22				6		
5	8				7 1/10		
02136					02119		
Mackin Street, Bri., Public way, Waverly Street to 516 Western Avenue.				Magdala Street, Dor., Public way, f Gallivan Boulevard to 9 Van Winkle St	reet. 16		
	4			3	11 7		
02135				02124	/		
Macullar Road, W.R., Public way, Ansonia Road to approximately southeasterly.	300 feet 20			Magee Street, H.P., Public way, from 1: Street to 7 Lodgehill Road.	54 Austin 18 22		
6	16 6			5	8		
02132	0			02136			
Madeline Street, Bri., Public way, Faneuil Street to 19 Harriet Street. 1 - 49, 2 - 36	22			*Magnolia Place, Dor., Private way, Magnolia Street to northwesterly.	13 47		
	12 9			02125	3		
	4				c 111		
40 50	02135			Magnolia Square, Dor., Public way, Magnolia Street to approximately			
40 - 50	22 11			northwesterly.	13		
	9				47 3		
	4 02135			02125	5		
*Madison Street, H.P., Private way, fi Hyde Park Avenue to the Nepons Reservation.	rom 1502			Magnolia Street, Dor., Public way, from Street between Alexander Street and Street to opposite 141 Intervale Street.	d Folsom		
	18			1 - 39, 2 - 28	13 2		
5	8				7		
02136	-				3 02125		
Madison Park Court, Rox., Private v Dewitt Drive to Shawmut Avenue					02123		

Street	WdPrec	Dist PWD Zip	Street	Wd	Prec Dist PWD Zip
30 - 188, 43 - 187	13 4			02	5 2127
(7 3)2125 14			Malbert Road, Bri., from 461 Washington S to approximately 114 feet southwest of 11 E Way.	Egan
190 210,191 213	1 4			Public way, from 461 Washington Stree opposite 11 Egan Way.	t to
	3)2121			*Private way, from 11 Egan Way approximately 114 feet southwesterly.	to 22 10
Mahler Road, W.R., Public way, from Washington Street to approximately 441 northwesterly at the M.B.T.A. Railroad				9 02135	4
5 02131	11 6			Malcolm Road, W.R., Public way, from Whitcomb Avenue to 143 Whitcomb Avenue	e. 19 26
Mahoney Square, B.P., at the junction Atlantic Avenue and Fleet Street.	n of 3			02130	2
02113	11 1			Malcolm X Boulevard, Rox., Public way, f 1350 Tremont Street to 2387 Washington Str	
Maida Terrace, H.P., Public way, from 968 Street to approximately 200 feet southwester				5 10 02120	7
15	58			Malden Street, B.P., Public way, from Albany Street to 618 Harrison Avenue	
02136				Wareham Street.	8 12
Main Street, Chsn., Public way, from 8				02118	1
Square to the Boston and Somerville Bou Line.	ndary 2			Malia Terrace, Bri., Public way, from	
1 - 229, 2 - 258	1			Reservoir Road to the Boston and New Boundary Line.	21 16
(1)2129			9 02167	4
233 - 399, 264 - 398	2 6 1			Mallard Avenue, Dor., Public way, from 145 Millet Street near Talbot Avenue to 181	
(1)2129			England Avenue.	17 54
401 - 663, 402 - 626	2 7			02124	7
(1 1 02129			Mallet Street, Dor., Public way, from 555 Ad Street to 50 Florida Street.	ams 16 63
Maitland Street, B.P., Public way, from nea				02124	7
opposite 806 Beacon Street to Overland Str David Ortiz Drive.	21			Mallon Road, Dor., Public way, from	
1/2	81			Bowdoin Avenue to 91 Rosseter Street.	14 44 3
02215				02121	3
Major Michael J. O'Connor Way, S.B., F way, from 636 Dorchester Avenue to opp 10 Kemp Street.				Malta Street, Dor., Public way, from betwee and 89 Edgewater Drive to 614 River Street.	
Odd	7 8			02126	8
	2 5)2127			Malvern Street, Bri., Public way, from oppo 74 Ashford Street to 1 Brighton Avenue	
Even	7 7 2			Commonwealth Avenue. 1 - 53, 2 - 24	21 3

Street	WdPrec	Dist PWD Zip	Street	Wd	Prec	Dist PWD	Zip
30 - 54	9 4 02134 21 4			*Mann Street, W.R., Private way, from Running Brook Road to 5080 Washing Street.			
	4 9			02132	6		
	4				16		
	02134			Manning Street, W.R., Public way, from Gilman Street to 27 Mt. Calvary Road.	16 18		
Malverna Road, W.R., Public way, fro Ethel Street to 149 Metropolitan Avenue.	om 18 18 10				75 2		
5	6			02131			
02131				Manor Street, Dor., Public way, from			
Mamelon Circle, Dor., Public way, from				Rosselerin Road to 42 Westglow Street.	16 73		
River Street to 397 River Street.	18 44				7		
	7			02122			
02126 Manchester Street, Dor., Public way,	from			Mansen Court, H.P., Public way, from 10 Ko Road to approximately 185 feet northwesterly	у.		
opposite 44 Standard Street to 71 Temple				19	18 58		
1 - 233, 2 - 198	17 14			19	20		
	3			02136			
	7 02126			Mansfield Street, Bri., Public way, from Easton Street to near 350 Lincoln Street.			
236 - 256, 237 - 257	18 1			1 - 41, 2 - 48	22 2		
	4				9		
	7 02126			00	4 134		
	02120			45 - 57, 52 - 58	22		
					1 9		
				02	4 134		
Manila Avenue, H.P., from near 11 Bunker to opposite 70 Chesterfield Street. Public way, from opposite 70 Chesterfield to 24 Norton Street.				*Mansur Street, H.P., W.R., Private way, finear 115 Grew Avenue to 340 Metropol Avenue.	itan 18 95		
Private way, from opposite 24 Norton St near 11 Bunker Street.	reet to			02131	8		
Odd	18 20 5			Manthorne Road, W.R., Public way, from 1 Centre Street to 530 Veterans of Foreign V Parkway.			
	8			1 - 83	20		
	02136				7		
Even	18 19				6 6		
	5				132		
	8 02136			2 - 112	20 18		
					6		
Manion Road, H.P., Public way, from 65 S Street to 140 Westminster Street.	18			00	6		
	85			85 - 171	132 20		
02136	8				19		
	maaita				6 6		
Manley Street, Dor., Public way, from op 10 Newkirk Street to 34 Victory Road.	posite 16			02	132		
	23			116 - 260, 179 - 259	20		
02122	7				20 6		
02122					6		
				02	132		

Street	WdPrec	Dist PWD Zip	Street	Wd	Prec	Dist PWD	Zip
Manton Terrace, Bri., Public way, from Brainerd Road to the Boston and Broc Boundary Line.				Maple Street, W.R., Public way, fro Centre Street to 307 Corey Street. 1 - 159, 2 - 142	om 1829 20		
	59 4			,	18 6		
02134					6		
Mapes Street, Dor., Public way, from oppo Park Street to approximately 410 southeasterly.				150 - 260, 163 - 259	02132 20 20 6 6		
02122	/				02132		
Maple Court, Rox., Private way, from op 77 Maple Street to southeasterly.	pposite 12 77 10			Maple Street Footway, W.R., Public w 245 Maple Street to 630 Veterans of Wars Parkway.	Foreign 20 20		
02121	10			6 02132	6		
Maple Lane, W.R., Private way, from 23 Street to northeasterly. 6 02132	Maple 20 18 6			 *Maple Terrace, W.R., Private way, f Maple Street to approximately 3 northeasterly. 			
Maple Place, B.P., from 29 Oak Street to r	near 16			02132			
 Pine Street. Public way, from near 16 Pine Street to 9 J Court. *Private way, from 9 Johnny Court to 2 	-			*Maple Leaf Drive, H.P., Private way, Turtle Pond Parkway to approximately southwesterly.			
Street.	3 Oak			-	19		
	82 1			5 02136	8		
02111 *Maple Place, W.R., Private way, fro Seaverns Avenue to southwesterly.				Mapleton Street, Bri., Public way, from 294 and 310 Market Street to 44 Street.			
02130							
*Maple Road, W.R., Private way, from Centre Street to 9 Dana Road. 6	1 2484 20 15 6			Maplewood Street, W.R., Public way, 1 St. Theresa Avenue to 4873 Washington 10			
02132	0			02132			
Maple Street, H.P., Public way, from 1220 Street to Walnut Street below Fair Avenue.				Marbury Terrace, Rox., Public way, f Amory Street to approximately 3 northwesterly at the M.B.T.A. Railroad.	41 feet		
02136				02130			
Maple Street, Rox., Public way, from op 59 Georgia Street to 236 Seaver Street. 1 - 21	12 2 7 10			Marcella Street, Rox., Public way, from 153 Centre Street to 2849 Washington S 1 - 71, 2 - 44	Street. 11 2 7 10 02119		
2 - 120, 23 - 121	02121 12 7 7 10 02121			75 - 147, 80 - 144	11 1 7 10 02119		
	VZ 1 Z 1			March Avenue, W.R., Public way, Bellevue Street to 143 Park Street.	from 30 20		

Street	WdPrec	Dist PWD Zip	Street	Wd	Prec	Dist PWD	Zip
6 02132	11 6			southeast of Ruth Street and after an inte from a point approximately 250 feet north of 56 Jeffries Street to approximately 470	west		
*March Terrace, W.R., Private way, fro. March Avenue to southeasterly.	m 30 20			southeast of 56 Jeffries Street. Private way, from a point approximately 137 southeast of Ruth Street to a	feet		
6	11 6			approximately 250 feet northwest of 56 Je Street.	fries		
02132				1 - 119, 2 - 118	1 3		
*March Way, W.R., Private way, from 20 M Avenue to southeasterly.	Aarch 20				1 9		
6	11 6			0 120 - 338, 121 - 337	2128 1		
02132	Ũ				1		
Marcy Road, Dor., Public way, from 565 Street to approximately 335 feet northerly.	18			0	9 2128		
02126	44 8			Margo Road, Bri., Public way, from opposi Brayton Road to the Boston and Ne			
Marden Avenue, Dor., Public way, from opp 50 Willowwood Street to approximately 27	1 feet			Boundary Line.	22 49 4		
southwesterly.	14 13			02135			
4 02124	7			Maria Lane, W.R., Public way, from Roslindale Avenue to approximately 490 southeasterly.			
Margaret Street, B.P., Public way, from opp 88 Prince Street to 8 Sheafe Street.	oosite 3			sourieusterry.	95 6		
	31 1			02131	0		
02113				Marie Street, Dor., Public way, from 42 Mi Road to opposite 54 Percival Street.	15		
*Margaretta Drive, H.P., Private way, Georgetowne Drive to southeasterly.	from 18				93 3		
5	23 8			02122			
02136				*Marina Park Drive, S.B., Private way, near 60 Northern Avenue to Waterside Aven	ue.		
*Margin Street, H.P., Private way, opposite 24 Fulton Street to opposite 1391 Park Avenue.					61 25		
5	18 8			02210			
02136				Marine Road, S.B., Public way, from opp 1520 Columbia Road near 208 I Street to Columbia Baad			
Marginal Road, B.P., Public way, from Arlington Street to 249 Harrison Avenue.	152 3 82			Columbia Road. 1 - 161, 102 - 188	7 1		
02111	1				2 5		
02111					2127		
				2 - 96	7 2 2		
				0	5 2127		
				Marion Court, E.B., Private way, from Marion Street to southwesterly.	1		
Marginal Street, E.B., from Lewis Stre	et to				51 9		
approximately 470 feet southeast of 56 Je Street.				02128			
Public way, from Lewis Street to approxim 380 feet southeasterly and after an interval, near 9 Orleans Street to approximately 13	from			Marion Place, E.B., Public way, from 43 M. Street to approximately 164 feet southweste			

Street	WdPrec	Dist PWD Zip	Street	Wd	Prec	e Dist PWD	Zip
02128				Market Street, Bri., Public way, from 1 M. Birmingham Parkway to 365 Wash			
Marion Street, E.B., Public way, from 220 and 236 Bremen Street to 417				Street. 124 - 170	22 5		
Street. 1 - 25, 2 - 30	1				9 4		
	8				02135		
	6			125 - 359	22		
	02128				12 9		
27 - 111, 34 - 114	1				4		
	7				02135		
	6			190 - 274	22 6		
	02128				9		
113 - 189, 116 - 188	1 6				4		
	1			27(422 2(2 420	02135		
	6			276 - 422, 363 - 439	22 3		
101 255 102 259	02128				9		
191 - 255, 192 - 258	1 5				4		
	1				02135		
	6 02128			Marksdale Street, Rox., Public way, fr Harrishof Street to 171 Townsend Street.	12		
Marion Street, H.P., Private way, from	8 Ernest				27 10		
Avenue to the Boston and Dedham E	Boundary			02119	10		
Line.	18 20				o		
6	20			Marlborough Street, B.P., Rox., Publi from 6 Arlington Street to 10 Charlesgate			
02136				1 - 99, 2 - 100	5		
*Marion Street, W.R., Private way, f	rom 200				8		
Florence Street to near 19 Harrison Street					1		
5	13			101 100 102 108	02116		
5 02131	2			101 - 199, 102 - 198	5 7		
	C 04				8		
Mariposa Street, H.P., Public way, Blake Street to 114 Wood Avenue.	18 Irom 18				1		
Blace block to 114 wood Avenue.	65			200 - 324, 201 - 325	02116 5		
	8			200 - 324, 201 - 325	8		
02126					8		
Mark Street, Rox., Public way, from					1		
Street to approximately 204 feet southea				334 - 470, 335 - 469	02116 5		
9	10 6				9		
10	Ũ				8		
02130					1/10 02115		
Market Square, Bri., at the junction o	f Market						
Street and Washington Street.	22			Marlin Road, W.R., from 360 Corey St Seymour Road.	reet to		
	39 4			Public way, from 360 Corey Str	eet to		
02135	4			approximately 333 feet southwesterly.			
	10 0 1			Private way, from the end of the public			
Market Street, B.P., Public way, from 4 Street to near 155 Friend Street.	48 Canal 3			Seymour Road.	20 17		
Succession and 155 Friend Street.	61			6	6		
	1			02132	U U		
02114				***	г <i>і</i>		
				*Marlin Way, Dor., Private way, from 20 Street to 21 Orchardfield Street.	Fenton 15		
				Succe to 21 Orchardneid Street.	63		
					3		
				02122			

*Marlou Terrace, W.R., Private way, from 307 Martha Road, B.P., Public way, from Charles 20130 1 Marlow Street, Dor, Public way, from 239 Park 02114 Marlow Street, Dor, Public way, from 33 1 Octad 1 Outson 3 Street to 12 Vinson Street, 13 1 Outson 6 Outson 6 Outson 6 Outson 6 Outson 6 Outson 6 Outson 0 Marsh Lane, E.P., Public way, from 639 0 Outson 1 Outson<	Street	PWD Zip
02130 02114 Marlows Street, Dor, Public way, from 239 Park Street to 12 Vinson Street. 16 13 7 02124 10 Marnin Street, W.R., Public way, from 33 12 Cornwall Street to 8 Germania Street. 66 2 0 02130 6 Marnin Street, W.R., Public way, from 131 02119 Marnin Street, W.R., Public way, from 132 10 02130 6 6 02130 6 6 02130 6 6 Marnin Street, W.R., Public way, from 157 La 10 02130 6 6 Marsh Street, B.P., Public way, from 169 6 02108 1 21 Marsh Lance, B.P., Public way, from 639 21 02108 1 21 *Marsh Hock, Chsn., Private way, from 50 21 Chappie Street to northwesterly. 21 02120 1 21 Marshall Bireet, B.P., Public way, from 149 1 Hanower Street to 14 Union Street. 3 02129 1 1 Marshall Street, B.P., Public way, from 149 1 Hanower Street to 14 Union Street. 3 02120 1 1 <		
Street to 12 Vinson Street. 16 13 from 35 Edgewood Street to approximately 314 12 7 47 02124 10 02130 02119 Marrino Street, W.R., Public way, from 33 02119 Cornwall Street to 8 Germania Street. 11 0 6 02130 6 Marotta Way, S.B. 00 Note; see Orton-Marotta Way. 6 Marsh Lane, B.P., Public way, from Creek Martin A. Coughlin Bypass Road, E.B., from Square to 35 Union Street. 3 1 1 02108 9 Marsh Street, Dor., Public way, from 639 9 02128 1 *Marsh Street, Dor., Public way, from 639 9 02124 2 *Marshall Block, Chsn., Private way, from 50 12 Chappic Street to northwesterly. 2 1 1 10 02129 1 10 Marshall Block, Chsn., Private way, from 40 1 Chappic Street to northwesterly. 2 1 1 10 1 1 <td>30</td> <td></td>	30	
0212410Marninon Street, W.R., Public way, from 33 Comwall Street to 36 Germania Street, 11 620211902130660213066Martin Street, W.R., Public way, from 157 La Grange Street to 355 Park Street. 20 		
Marnion Street, W.R., Public way, from 33 Martin Street, U.R., Public way, from 157 La Cornwall Street to 355 Park Street. 20 02130 6 Martin Street, W.R., Public way, from 157 La Grange Street to 355 Park Street. 20 02130 6 Martin Street, W.R., Public way, from 157 La Grange Street to 355 Park Street. 20 Martin Street, W.R., Public way, from 157 La Martin Street, See Orton-Marotta Way. Martin Lane, B.P., Public way, from Creek Square to 35 Union Street. 61 10 6 02108 1 Marsh Street, Dor., Public way, from 639 02128 Marshall Block, Chsn., Private way, from 50 20 Chappie Street to northwesterly. 2 1 6 6 02129 71 Marshall Place, Chsn., Private way, from 149 1 Hanshall Street, B.P., Public way, from 149 1 10 1 2 02129 71 1 Marshall Street, B.P., Public way, from 149 1 Hanshall Street, W.R., Private way, from 149 1 <t< td=""><td>24</td><td></td></t<>	24	
Marotta Way, S.B. Note; see Orton-Marotta Way.02132Marr Bridge, Dor. Note; see John T. Marr Bridge.Martin A. Coughlin Bypass Road, E.B., from Chelsea Street to Frankfort Street. Note; this roadway, is under the care, control and custody of the M.P.A. 21 9Marsh Lane, B.P., Public way, from 639 Galitvan Boulevard to Hallet-Davis Street. 12 3 02124Martin Luther Road, W.R., Private way, from Baker Street between Veterans of Foreign Wars Parkway (in the City of Boston) and Spiers Road (in the Town of Newton) to Gethsemane Cemetry. 20 02132*Marshall Block, Chsn., Private way, from 50 Chappie Street to northwesterly. 21 021291Marshall Place, Chsn., Private way, from 40 Chappie Street to northwesterly. Chappie Street to all Union Street. 1 120 1021291Marshall Street, B.P., Public way, from 149 Hanover Street to 41 Union Street. 1 11021291Marshall Street, B.P., Public way, from 149 Hanover Street to 41 Union Street. 1 11021081Marshall Street, W.R., Private way, from 97169 - 30012 021191		
Marcita Way, S.B. Note; see Otron-Marota Way.Marr Bridge, Dor. Note; see John T. Marr Bridge.Marsh Lane, B.P., Public way, from Creek Square to 35 Union Street.Martin A. Coughlin Bypass Road, E.B., from Chelsea Street to Frankfort Street.021081Marsh Street, Dor., Public way, from 639 Gallivan Boulevard to Hallet-Davis Street.13790212421* Marshall Block, Chsn., Private way, from 50 Chappie Street to northwesterly.2711021291Marshall Place, Chsn., Private way, from 40 Chappie Street to northwesterly.27110212971Marshall Street, B.P., Public way, from 149 Hanover Street to 141 Union Street.1021297Marshall Street, B.P., Public way, from 149 Hanover Street to 41 Union Street.10210810210810210810210810210810210810210810210810210810210810	30	
Note; see John T. Marr Bridge.Marsh Lane, B.P., Public way, from Creek Square to 35 Union Street.Martin A. Coughlin Bypass Road, E.B., from Chelsea Street to Frankfort Street.01081210210821Marsh Street, Dor., Public way, from 639 Gallivan Boulevard to Hallet-Davis Street.02128*Marshall Booke, Chsn., Private way, from 50 Chappie Street to northwesterly.00212971Marshall Place, Chsn., Private way, from 40 Chappie Street to northwesterly.2021291Marshall Street, B.P., Public way, from 149 Hanover Street to 41 Union Street.1021081021081021291Marshall Street, B.P., Public way, from 149 Hanover Street to 41 Union Street.10210810210810210810210810		
Square to 35 Union Street.3Chelsea Street to Frankfort Street.01081Note; this roadway, is under the care, control and custody of the M.P.A.102108219Marsh Street, Dor., Public way, from 639 Gallivan Boulevard to Hallet-Davis Street.1693702128* Marshall Block, Chsn., Private way, from 50 Chappie Street to northwesterly.202128* Marshall Block, Chsn., Private way, from 50 Chappie Street to northwesterly.202132021291602132Marshall Place, Chsn., Private way, from 40 Chappie Street to northwesterly.210212971602132Marshall Street, B.P., Public way, from 149 Hanover Street to 41 Union Street.11021081169 - 30012Marshall Street, W.R., Private way, from 9702119	0 /	
02108 21 9Marsh Street, Dor., Public way, from 639 Gallivan Boulevard to Hallet-Davis Street. 16 12 21 9 3 7 02124*Martin Luther Road, W.R., Private way, from Baker Street between Veterans of Foreign Wars Parkway (in the City of Boston) and Spiers Road (in the Town of Newton) to Gethsemane Cemetry. 20 Chappie Street to northwesterly. 2 71 02129 71 6 6 02132 Marshall Place, Chsn., Private way, from 40 Chappie Street to northwesterly. 2 71 02129 $Martin Luther King Jr. Boulevard, Rox.,Public way, from 4001 - 167Marshall Street, B.P., Public way, from 149Hanover Street to 41 Union Street. 3110169 - 30012510Marshall Street, W.R., Private way, from 970211910$		
Marsh Street, Dor., Public way, from 639 Gallivan Boulevard to Hallet-Davis Street.16 123702124*Marshall Block, Chsn., Private way, from 50 Chappie Street to northwesterly.2 71 10212971 6 6 02132Marshall Place, Chsn., Private way, from 40 Chappie Street to northwesterly.2 71 10212971 6 6 02132Marshall Street, B.P., Public way, from 149 Hanover Street to 41 Union Street.3 61 1021081Marshall Street, W.R., Private way, from 9702119	08	
37Baker Street between Veterans of Foreign Wars Parkway (in the City of Boston) and Spiers Road (in the Town of Newton) to Gethsemane Cemetery.* Marshall Block, Chsn., Private way, from 50 Chappie Street to northwesterly.2170212971 166Marshall Place, Chsn., Private way, from 40 Chappie Street to northwesterly.2170212971 166Marshall Street, B.P., Public way, from 149 Hanover Street to 41 Union Street.110210861 1169 - 30012Marshall Street, W.R., Private way, from 9702119		
*Marshall Block, Chan., Private way, from 50 Cemetery. 20 Chappie Street to northwesterly. 2 17 02129 6 02132 Marshall Place, Chsn., Private way, from 40 Martin Luther King Jr. Boulevard, Rox., Public way, from 401 Warren Street to opposite 2805 Washington Street. 1 02129 71 1 02129 71 1 02129 71 1 02129 71 1 02129 71 1 02129 71 1 02129 7 1 Marshall Street, B.P., Public way, from 149 02119 Hanover Street to 41 Union Street. 3 02119 02108 10 5 Marshall Street, W.R., Private way, from 97 02119	24	
1 02129 Marshall Place, Chsn., Private way, from 40 2 Chappie Street to northwesterly. 2 71 1 02129 1 02132 Martin Luther King Jr. Boulevard, Rox., Public way, from 401 Warren Street to opposite 2805 Washington Street. 1 1 02129 1 Marshall Street, B.P., Public way, from 149 2 61 10 02108 7 Marshall Street, W.R., Private way, from 97 10		
Marshall Place, Chsn., Private way, from 40 Chappie Street to northwesterly.Public way, from 401 Warren Street to opposite 2805 Washington Street.711021297Marshall Street, B.P., Public way, from 149 Hanover Street to 41 Union Street.361169 - 300105021087Marshall Street, W.R., Private way, from 9702119	29	
02129 7 Marshall Street, B.P., Public way, from 149 10 Hanover Street to 41 Union Street. 3 61 169 - 300 10 5 02108 7 Marshall Street, W.R., Private way, from 97 10		
Marshall Street, B.P., Public way, from 149 10 Hanover Street to 41 Union Street. 3 61 169 - 300 02108 7 Marshall Street, W.R., Private way, from 97 02119	29	
02108 7 Marshall Street, W.R., Private way, from 97 02119		
Marshall Street, W.R., Private way, from 97 02119	08	
	shall Street, W.R., Private way, from ing Street to northwesterly.	
56* Martinwood Road, W.R., Private way, from 286Asticou Road to 316 South Street.0213276	32	
Marshfield Street, Dor., Rox., Public way, from 28 Clifton Street to 279 Norfolk Avenue. 8 6 02130		
7 3 02119 7 3 Marvin Street, Rox., Public way, from Shawmut Avenue between Malcolm X Boulevard and Vernon Street to 2315 Washington Street. 9		
57		
* Marston Street, H.P., Private way, from 175 10 Austin Street to the M.B.T.A. Railroad. 18 22 02119		
58Maryanna Road, W.R., Private way, from 2702136Grew Avenue to southwesterly.18	36	

	Street	WdPrec	Dist PWD Zip	Street	Wd	Prec I	Dist PWD	Zip
		95			Mason Street, B.P., Public way, from Av			
02131		8			Street near Tremont Street to 30 West Street.	82		
	Way, S.B., Public way of Pilsudski Way to Josep				02111	1		
Street.	I I IISUUSKI Way to Josej	7			Mason Street, H.P., Public way, from 1484 H			
		62 5			Park Avenue to the Neponset River Reservati	18		
02127					18	58		
Maryknoll St Manchester S Morton Street	reet, Dor., Public way, fr Street to between 1061 ar t.	om 233 nd 1082			02136			
Odd		18 1						
		4						
		7 02126						
Even		17						
		14 3						
		7						
		02126						
	errace, Dor., Public way, the treet to approximately 1				Massachusetts Avenue, B.P., Dor., Rox., Pu way, from between 704 and 716 Columbia R at Edward Everett Square to Harvard Bridge	oad		
		14 7			the Charles River.			
02126		/			Note; the portion of Massachusetts Aver from Boylston Street to Newbury Street,	iue,		
Bay Street to	eet, Dor., Public way, from o between 77 and 87 Sav				under the care, control and custody of MassDOT.	the		
Avenue. Odd		15			1 - 61, 2 - 128	5 9		
0 44		6				8 /10		
		3				115		
		02125			83 - 127	5 10		
Even		13 10				8		
		3				/10 115		
		3 02125			134 - 152, 135 - 199	4		
Mascoma Str	reet, Dor., Public way, f					6 8		
Lawrence Ave	enue to 209 Quincy Street.					/10		
2 - 20, 13	5 - 21	14 1			02 156 - 284, 201 - 221	115 4		
		4				5		
		3 02121			1	7 /10		
5 - 9		13 1				115		
		7			225 - 295	4 7		
		3 02121				8 /10		
Mascat Street	, Dor., Public way, from					115		
	Avenue to 339 Norfolk Stre	et. 14			290 - 378	4 5		
4		13 7				7		
02124						/10 115		
*Mason Cou	rt, Chsn., Private way, f	from 63			299 - 367	4		
	et to southeasterly.	2				8 7		
		51 1				/10		
02129					02	115		

Street	WdPrec Dist PWD Zip	Street	Wd	Prec Dist PWD	Zip
390 - 400	9			64	
	2		02124	7	
	7 1/10		02124		
	02115		Mather Street, Dor., Public way, from 29 Street to 1635 Dorchester Avenue.	Allston	
391 - 635	9 3		1 - 11, 2 - 36	16	
	7			3	
	1/10			3 7	
402 - 630	02115 9			02124	
402 - 050	2		15 - 59, 38 - 60	17	
	7			6 4	
	1/10 02118			7	
648 - 840, 649 - 841	8			02124	
	2		Matignon Road, Dor., Public way, fr	rom 47	
	2 1/10		Manor Street to 131 Train Street.	16 73	
	02118			73	
842 - 1086, 851 - 1085	8		02122		
	6 7		Mattakeeset Street, H.P., Public way	, from	
	1/3/10		between 99 and 123 Edgewater Drive	to 644	
1087 - 1097	02118 7		River Street. Odd	18	
1007 - 1097	9			5	
	2			5	
	3 02118			8 02126	
1088 - 1180	7		Even	18	
	8			4 4	
	2 3			8	
	02125			02126	
1101 - 1309, 1182 - 1310	7 9		Mattapan Square, Dor., at the junction	of Blue	
	2		Hill Avenue, Cummins Highway and		
	3		Street.	18	
	02125		1/4/21		
Massachusetts Turnpike, B.P., Bri.,			4/5 7/8		
75 Kneeland Street to the Boston and Boundary Line and after an interva			02126		
Boston and Brookline Boundary I			Mattapan Street, Dor., Public way, fro	om 205	
Boston and Newton Boundary Line. Note; this turnpike, is under the c	ara control		Almont Street to 1387 Blue Hill Avenue.	18	
and custody of the MassDOT.				35 7	
Massasoit Street, H.P., Public way,	from 706		02126	7	
River Street to the Neponset River Re					
5	18 58		*Matthew Street, Dor., Private way opposite 278 Norfolk Street to northeaster		
5	38		opposite 278 Worrork Street to northeaster	74	
02126				7	
Matchett Street, Bri., from 20 Bellar	ny Street to		02124		
687 Washington Street.			Matthews Street, B.P., Public way, fro Congress Street to between 100 and 150		
Public way, from 687 Washington S Perthshire Road.	treet to 95		Street.	3	
*Private way, from 95 Perthshire F	Road to 20			61	
Bellamy Street.	22		02110	1	
0	13		02110		
9 02135	4				
			Maurice J. Tobin Bridge, Chsn., Chelse		
*Mather Court, Dor., Private way Mather Street to opposite 42 Sharp St			Chelsea Street near Henley Street (in the Boston) over the Mystic River to Fourth		
mainer succi to opposite 42 sharp St	1001. 17		(in the City of Chelsea).	2	

	Street	WdPrec	Dist PWD Zip	Street	Wd	Prec Dist PWD Zip
		21				10
02120		1			02119	
between 127	uare, E.B., Public way, and 147 Maverick Stre and 202 Sumner Street.	et to 1 31			Mayfield Street, Dor., Public way, from Bakersfield Street to 1011 Dorchester Avenue 1 - 41, 2 - 40	13 8 3
02128		9			02	3 125
Maverick Str opposite 40 1	reet, E.B., Public way, New Street to approximately of 2 Jeffries Street. - 118	y 387 1			64 - 80, 65 - 81 02	13 6 3 3 125
		4 1 9			Mayhew Street, Dor., Public way, from 2 Boston Street to 70 Roseclair Street.	230 7
41 177		02128				92
41 - 177,	140 - 180	1 3			02125	3
		1 9 02128			Maynard Street, W.R., Public way, from 40 D Street to 402 Poplar Street.	0ale 18 95
181 - 305	5, 184 - 306	1 2				8
		1			02131	
307 - 409	9, 312 - 410	9 02128 1 1			*Maywood Park, Rox., Private way, from Maywood Street to northeasterly.	18 12 47 10
		9			02119	10
	eet, W.R., Public way, fro et to 333 La Grange Street.	02128 m 97 20 14 6			Maywood Street, Rox., Public way, from 2 Blue Hill Avenue to 368 Warren Street. Odd	12 6 7 10
	et, Dor., Public way, from e to 60 Nelson Street.	m 93 17 10 7			Even	119 12 4 7 10 119
	V.R., Public way, from 917 C site 257 Pond Street.	Centre 19 26 2			*Maywood Terrace, Rox., Private way, from Maywood Street to southwesterly.	13 12 67 10
	ant Dor Dublic way from	. 122			02119	
	reet, Dor., Public way, from et to 83 Greenwood Street.	14 24			McArdle Bridge, E.B., Chelsea. Note; see Andrew P. McArdle Bridge.	
02121		3			McBride Street, W.R., Public way, from South Street to opposite 3520 Washing Street.	
	eet, Rox., Public way, fro. t to 35 Quincy Street.	m 22 12 67 3			1 - 129	11 10 6 2
02121						130
45 Elmore S King Jr. Boule Note; the po	t, Rox., Public way, from opp treet to near 165 Martin I evard. rrtion of Mayfair Street at M r. Boulevard, is a set of stairs.	uther Aartin			2 - 128 02	11 9 6 2 130

Street	WdPrec	Dist PWD Zip	Street	Wd	Prec Dist PWD Zip
130 - 174, 130 - 175	11 8 6 2 02130			*McKenna Terrace, W.R., Private way, 1940 Centre Street to the M.B.T.A. Railroad 6 02132	
McClellan Highway, E.B. Note; see William F. McClellan Highw	av.			McKinley Square, B.P., Public square, the	
McCormick Square, E.B., at the ju Jeffries Street, Sumner Street and Street.	nction of			space around the Custom House betwee Central Street and 175 State Street.	3 61 1
	11			02109	
02128	9			McKone Street, Dor., Public way, from Neponset Avenue to 961 William T. Morr Boulevard.	rissey
McCraw Street, W.R., Public way, Belgrade Avenue to approximately northerly at the M.B.T.A. Railroad.				3 02122	16 10 7
02131	6			McLellan Street, Dor., Public way, from Blue Hill Avenue to 27 Bradshaw Street.	682
McCraw Street Footway, W.R., Pul from opposite 87 Guernsey Street to 2 Street.				Odd	14 7 4
02131	85 6			Even	3)2121 14
*McDonald Avenue, Bri., Private way,					6 4 3
Everett Street to opposite 15 Speedway	22			0	02121
1 02134	94			McManus Court, Chsn., Private way, from St. Martin Street to northwesterly.	m 28 2 71
*McDonough Court, H.P., Private way Readville Street to northwesterly.	v, from 87 18			02129	1
5 02136	20 8			*McNulty Court, Chsn., Private way, fron Medford Street to O'Reilly Way bet Monument Street and Tufts Street.	
McDonough Way, S.B. Note; see Colonel Michael J. McDonou	ıgh Way.			02129	21 1
McGovern Footbridge, Dor. Note; see Reverend James L. N	IcGovern			*Meacham Street, H.P., Private way,	
Footbridge. McGreevey Way, Rox., Public way,	from 629			American Legion Highway near Clare Av to southeast of 130 Bradlee Street.	venue 18 85
Parker Street to approximately 2 northwest of 21A Cornelia Street. Odd	10 10			02136	8
From	1 8 10 02120			*Mead Street, Bri., Private way, from Raymond Street to northeasterly.	n 86 22 29 4
Even	10 2			02134	
McKay Place, E.B., Public way, f	8 10 02120 rom 212			Mead Street, Chsn., Public way, from Bunker Hill Street to opposite 364 Main Str Note; there is a portion of Mead Street, be Bunker Hill Street and Russell Street, tha	reet. tweet
Maverick Street to approximately northeasterly.				stairway. 1 - 39, 2 - 58	2 6
02128	9				1 1)2129
					2127

Street	WdPrec Dist PWD Zip	o Street	Wd	Prec Dist PWD Zip
41 - 61	2 5 1 1 02129		152 - 266	$ \begin{array}{c} 1 \\ 02129 \\ 2 \\ 4 \\ 1 \end{array} $
Mead Street Court, Chsn., Private way opposite 25 Mead Street to northwesterly. 02129			270 - 420	1 02129 2 5 1
Meadow Road, H.P., Public way, fro Neponset Valley Parkway to approx 1,800 feet southwesterly. 5 02136			283 - 565, 424 - 566	1 02129 2 7 1 1 02129
Meadowbank Avenue, Dor., from 240 Street to southwesterly. Public way, from 240 River Street approximately 27 feet southwest Ledgebrook Road.	eet to		Medway Street, Dor., Public way, from Adams Street to 6 Ventura Street. 3 02124	n 1190 17 13 7
*Private way, from the end of the public southwesterly.	way to 18 14 7		*Meehan Place, W.R., Private way, fro Green Street to southwesterly.	m 173 11 76 2
Meadowview Road, H.P., Public way, fi Stanbro Street to approximately 25 southwest of 75 Millstone Road. 5 02136			02130 Meehan Street, W.R., Public way, fro Rossmore Road to Williams Street at the 3492 Washington Street. 02130	
Mechanic Street, B.P., Private way, fro Hanover Street to southeasterly.	om 221 3 31		Melba Way, H.P., Public way, from 98 S Street to 52 Tacoma Street.	18 85
02113	-		02136	8
Medallion Avenue, S.B., Public way, fro Street to West First Street between A Str B Street.			Melbourne Street, Dor., Public way, fro Centre Street to 112 Welles Avenue.	m 147 16 33 7
02210	5		02124	,
Medfield Street, B.P., Public way, from 4: Drive to 134 St. Mary's Street.	52 Park 21 18 10		Melcher Street, S.B., Public way, from op 319 A Street to 253 Summer Street. 02210	pposite 6 12 5
02215 Medford Street, B.P., Public way, fro Causeway Street to 92 North Washington			Mellen Street, Dor., Public way, from op 11 Montague Street to 32 Ocean Street. 02124	pposite 17 94 7
02114 Medford Street, Chsn., Public way, Chelsea Street between Thirteenth Strevent Vine Street to 525 Main Street and no Bunker Hill Street. 1 - 281, 2 - 146	eet and ear 443 2		*Mellish Road, Dor., Private way, fron Adams Street to southeasterly. North side.	16 11 3 7
	2 1		South side.	02124 17 13

Street	WdPrec	Dist PWD Zip	Street	Wd	Prec Dist PWD	Zip
	3 7			02124		
	02124			Melvin Avenue, Bri., Public way, from	201	
Melnea Cass Boulevard, B.P., Rox., Publ	ic way,			Allston Street to 1546 Commonwealth Aven		
from Columbus Avenue near St. Cyprian'	s Place				21	
to 811 Massachusetts Avenue. At Massachusette Avenue.	8			10	94	
At Mussuenusette Avenue.	2			02146		
	7 10			Melvinside Terrace, Dor., from 1129 Dorche	ester	
	02119			Avenue to 100 Pleasant Street.	- 22	
From Albany Street to Massac	-			Public way, from 1129 Dorchester Avenue to Deer Street.	3 22	
Avenue.	8 3			*Private way, from opposite 22 Deer Stree	et to	
	7			100 Pleasant Street.	15	
	10 02120				43 3	
From Albany Street to Washington S				02125	3	
, , , , , , , , , , , , , , , , , , , ,	4			Memorial Circle, Rox., at the junction	of	
	7 10			Fenway, Westland Avenue and the West		
	02120			Avenue entrance to the Back Bay Fens.		
From Columbus Avenue to Wash	nington			Note; this circle, is under the care, control custody of D.C.R.	and 4	
Street.	9 4			custody of D.C.K.	78	
	4				10	
	10			02115		
	02120			Mendell Way, W.R., Public way, from		
Melrose Street, B.P., Public way, from				Dalrymple Street to 142 School Street.	11 46	
Arlington Street to 99 Broadway.	5 12				2	
	1			02130		
02116				Mendelssohn Street, W.R., from between 4		
Melton Road, Bri., Public way, from oppo				and 4577 Washington Street to northwest of Nikisch Avenue.	f 11	
Blenford Road and 4 Nottinghill Road Wallingford Road.	to 57 21			Public way, from between 4555 and 4	1577	
wannightu Koau.	13			Washington Street to opposite 11 Nik		
9	4			Avenue.		
02135				*Private way, from opposite 11 Nikisch Ave to northwesterly.	20	
Melville Avenue, Dor., Public way, from				to northwesterry.	95	
Dorchester Avenue to 510 Washington Str 1 - 107	17			00101	6	
	6			02131		
	4 7			Mendum Street, W.R., Public way, f opposite 57 Fairview Street to 129 Walter St	root	
	02124			opposite 57 Fairview Street to 129 waiter St	20	
2 - 114	17			4	56	
	3 4			02131		
	7					
115 101	02124			Menlo Street, Bri., Public way, from 23 Hens Street to opposite 19 Sparhawk Street.	shaw 22	
115 - 131	16 3			Succe to opposite 15 Spaniawa Succe.	39	
	3			00105	4	
	7			02135		
118 - 128	02124 16			Menton Street, Dor., Public way, from Groveland Street to 25 Standard Street.	48 18	
	1			Groveland Street to 25 Standard Street.	18	
	3 7				7	
	02124			02126		
Melville Lane, Dor., Public way, from 1 M				Mercantile Street, B.P., Public way, f		
Avenue to approximately 167 feet southea				opposite 113 Atlantic Avenue to the Joh Fitzgerald Surface Road between Clinton S		
	17			and State Street.	3	
6	47					

Street	WdPrec	Dist PWD Zip	Street	Wd	Prec	Dist PWD	Zip
	11				9		
02110	1			230 - 300, 235 - 271	02128		
*Mercedes View Street, W.R., Private wa	6				6		
Beechland Circle to Beram Avenue.	y, mom 18				1 9		
5	11 6			273 - 375, 306 - 408	02128 1		
02131	0			275 - 575, 500 - 400	7		
Mercer Street, H.P., Public way, fr					1 9		
Tileston Street to approximately 21 northeasterly.	4 feet 18			379 - 501, 412 - 480	02128		
-	55 8			577 - 501, 412 - 480	1 8		
02126	0				1 9		
Mercer Street, S.B., Public way, from Co					02128		
Road between James O'Neill Street a Harbor Street to 172 Dorchester Street.	nd Old			Merlin Street, Dor., Public way, Athelwold Street to 537 Park Street.			
1 - 85	7 5			Atherwood Street to 557 Park Street.	17 14		
	2			02124	3		
	5 02127			Merola Park, Dor., Public way, from op	posite 23		
2 - 52	7			Cookson Terrace to 31 Crossman Street	. 18		
	4 2				24 7		
	5 02127			02126			
68 - 134, 89 - 133	7			Merriam Street, W.R., Public way, Brookside Avenue to 5 Minton Street.	from 29		
	6 2			Note; there is a branch to Merriam Str			
	5 02127			16 Merriam Street to approximately northwesterly.	87 feet 11		
	02127				66 2		
				02130	-		
Merchants Row, B.P., Public way, from C Street to between 84 and 92 State Street.	hatham			Merrill Street, Dor., Public way, from	31 Erie		
1 - 35, 2 - 54	3 6			Street to 22 Glenarm Street. Odd	14		
	1				4 4		
	1 02109				3		
37 - 45	3			Even	02121 14		
	1				6 4		
	1 02109				3		
Mercier Avenue, Dor., Public way, fr	om 76				02121		
Alicia Road to 1989 Dorchester Avenue.	17 43			Merrimac Street, B.P., Public wa opposite 150 Staniford Street to 50			
	7			Street.	3 61		
02124	0				1		
Meredith Street, W.R., Public way, opposite 93 Clement Avenue to 55 k				02114			
Street.	20 11			Merritt Street, W.R., Private way, Custer Street to southeasterly.	trom 32 11		
6	6				96 2		
02132				02130	2		
Meridian Street, E.B., Public way, fro Andrew P. McArdle Bridge to between 1				*Merton Place, Rox., Private way, f	rom 137		
144 Maverick Street near 46 Maverick Sc	uare.			Centre Street to northwesterly.	11		
1 - 167, 2 - 156	1 4				17 10		
	1			02119			

Street	WdPrec	Dist PWD Zip	Street	Wd	Prec	e Dist PWD	Zip
Meshaka Street, W.R., from 5316 Was Street to the Boston and Dedham B Line.				116 - 434, 273 - 431	6/8 02131 18		
Public way, from 5316 Washington S	treet to easterly,			110 - 275 - 251	9 5 6/8		
*Private way, from the end of the public the Boston and Dedham Boundary Line.	20			439 - 631	02131 18 14		
6 02132	15 6				5 8 02136		
Messinger Street, Dor., from 41 Liv Street to 67 Woodhaven Street. Public way, from 38 Brockton Street Colorado Street.				442 - 640	18 8 5 8		
*Private way, from 67 Woodhaven Stre Brockton Street and after an interval, fr Colorado Street to 146 Alabama Street a an interval, from 83 Hebron Street Livermore Street.	om 159 ind after			641 - 769, 646 - 768	02136 18 15 5 8		
Odd	18 3 5 7			840 - 982, 841 - 983	02136 18 16 5 8		
Even	02126 18 21 5 7			Metropolitan Circle, H.P., Public way Metropolitan Avenue to approximate northeasterly.	02136 y, from 230		
Metcalf Street, W.R., Public way, f. Durnell Avenue to 66 Penfield Street.	02126 rom 94 20 25			02131 Meyer Court, W.R., Public way, from	95 8 43 Mever		
02131	6			Street to approximately 140 feet south 12 02131			
Metropolitan Avenue, H.P., W.R., from approximately 425 feet northwest o				Meyer Street, W.R., Public way, from Park Street to approximately 220 feet of opposite 34 Catherine Street.			
Washington Street to 121 Pierce Street a an interval, from 490 Truman Parkwa Boston and Milton Boundary Line.	nd after			6 02131	6		
Public Way, from a point approximately - northwest of 4407 Washington Street Pierce Street and after an interval, from approximately 138 feet southeast of 490	to 121 a point			Miami Avenue, W.R., from 43 Cass S Johnson Street. Public way, from 43 Cass Street to app 95 feet southwest of Earnshaw Street.			
Parkway to 3 Edith Street and after an from opposite 110 Beacon Street to the and Milton Boundary Line.	interval,			*Private way, from the end of the pub 64 Johnson Street.	lic way to 20 16		
*Private way, from 490 Truman Park approximately 138 feet southeasterly a an interval, from 4 Edith Street to 110	nd after			6 02132	6		
Street. 1 - 23, 2 - 26	20 9			*Miami Terrace, W.R., Private way Miami Avenue to Powell Street.	20 16		
	5 6 02131			6 02132	6		
34 - 112, 39 - 265	18 10 5			Michael Road, Bri., Public way, fror the rear of 21 Rushmore Street to app 210 feet northwesterly.			

Street	WdPrec I	Dist PWD Zip	Street	Wd	Prec Dist PWD	Zip
	4				7	
02135	•			02126	,	
Michaelangelo Street , B.P., Public way, f Charter Street to approximately 12	4 feet			Miles Street, Rox., Public way, from between and 92 Bragdon Street to 89 West Walnut Par	k.	
southwesterly.	3 21 1			4 10	11 6	
02113	-			02119		
Michigan Avenue, Dor., Public way, fr Columbia Road to opposite 102 Erie Stree Odd				Milford Street, B.P., Public way, from 2 Shawmut Avenue to 532 Tremont Street.	251 3 72	
	3 4			02118	1	
	3					
Even	02121 14			Milk Street, B.P., Public way, from 70 East In Row to 310 Washington Street. 1 - 23	3	
	6 4			1 - 25	6	
	3				1	
	02121			02	109	
Middle Street, S.B., Public way, from				2 - 22	3	
Dorchester Avenue to 339 Dorchester Stre	et. 7 52				6 1	
	5				1	
02127				02	108	
Middlesex Street, Chsn., Public way, fr Lyndeboro Street to 398 Main Street.	om 25			Mill Street, Dor., Public way, from 317 Freep Street to 96 Victory Road.	oort 16	
Odd	2 7				23	
	1			02122	7	
	1			¥		
Even	02129 2 6			*Millburn Place, B.P., Private way, from Ro Street between East Lenox Street and Newco Street to northwesterly.		
	1			Succe to norm vesterily.	37	
	1 02129			02118	10	
Middleton Street, Dor., Public way, fro Norfolk Street to 4 Theodore Street.				*Miller Park, Rox., Private way, from 4 Dudley Street to southwesterly.	473 8	
Odd	14 13				57	
	4			02119	3	
F errer	7 02124			Millet Street, Dor., Public way, from 96 Harv	ard	
Even	14 5 4			Street to 79 Southern Avenue. 1 - 55, 2 - 54	17 1	
	7				4	
	02124			02	3 124	
Midland Street, Dor., Public way, from op	-			64 - 100, 65 - 99	17	
65 Bay Street to 95 Savin Hill Avenue.	13 10				3	
3	3				4 7	
02125					124	
Midvale Road, W.R., Public way, fro Corey Street to 116 Maple Street.	20			104 - 152, 107 - 153	17 5	
6	18 6				4 7	
02132	U			02	124	
Mildred Avenue, Dor., Public way, fr Babson Street to 566 Norfolk Street.	om 26 18			Millicent Way, B.P., Public way, from E Berkeley Street between Castle Court	and	
	24			Village Court to opposite 136 Shawmut Aven	ue.	

Street	WdPrec	Dist PWD Zip	Street	Wd	Prec	Dist PWD	Zip
Note; this way, is a public footway only.	5 12				61 1		
02118	1			02110	-		
02118							
Millmont Street, Rox., Public way, from Highland Street to opposite 46 Lambert Av	enue. 95						
10 02119	7			Milton Street, Dor., Public way, from ne Hallet-Davis Street to approximately 80 southwest of 4 Rangeley Street at the M.E Railroad near Fellsway Street.	feet		
Mills Street, Rox., Public way, from 25 Street to 14 Rockland Street.	12 37			1 - 111, 2 - 110	16 11 3		
02119	10				7)2124		
Millstone Road, H.P., from opposite Meadowview Road to 66 Prescott Street. Public way, from opposite 42 Meadowview to 1916 Hyde Park Avenue.				113 - 209, 114 - 192	16 12 3 7		
*Private way, from 1916 Hyde Park Aver 66 Prescott Street.	18 18 20			Milton Street, H.P., Public way, from 1725 Park Avenue to Sprague Street at West N			
5 02136	8			Street. Note; the portion of Milton Street, from			
Milton Avenue, Dor., Public way, from Gallivan Boulevard to near 8 Woodrow Avenue 1, 82, 2, 50	enue.			Hyde Park Avenue to the Neponset V Parkway, is under the care, control and cu of the D.C.R.			
1 - 83, 2 - 50	17 7 3 7 02124			55-59	18 20 3 8 02136		
64 - 86	17 8 3 7				18 19 3 8		
85 - 125, 90 - 118	02124 17 10 4 7				02136 18 18 3 8		
120 - 196)2124 17 4			Milton Terrace, H.P., Private way, fro	02136		
127 - 187	3 7 02124 17			Milton Avenue to approximately 345 southeasterly.	feet 18 16		
127 107	12 4 7			3 02136 Milwood Street, Dor., Public way, from	8 9 461		
(Milton Avenue, H.P., from the Neponset Ri	02124			Gallivan Boulevard to between 42 an Milton Street.			
southeast of Prospect Street. Public way, from 53 Beacon Street to n Prospect Street.	ear 8			3 02124	7		
Private way, from the Neponset River Pleasant Street and from near 8 Prospect to southeasterly.	Street 18			*Milwood Terrace, Dor., Private way, from Milton Street to 36 Milwood Street.	om 64 16 11		
5 02136	16 8			3 02124	7		
*Milton Place, B.P., Private way, from Fe Court to opposite 160 Federal Street.	ederal 3			Mina Way, Bri., Public way, from opposit Washington Street to approximately 222 southwesterly.			

Street	WdPrec	Dist PWD Zip	Street	Wd	Prec Dist PWI) Zip
	49			Street to opposite 243 Lamartine Street.	11	
	4				66	
02135				02130	2	
Minden Street, Rox., Public way, from	-					
Street to near 33 Walden Street.	10 66			Mishawum Street, Chsn., Public way, fi opposite 525 Main Street to between 547		
	2			572 Rutherford Avenue.	2	
02130					71	
Mindoro Street, Rox., Public way, from F	rentiss			02129	1	
Street between Halleck Street and the M.					702	
Railroad to Station Street between H Street and the M.B.T.A. Railroad.	Halleck 9			Mission Street, Rox., Public way, from Huntington Avenue to 16 Stockwell Street.	/82	
	47			Odd	10	
02120	10				3	
					8 10	
Miner Street, B.P., Public way, from 843 1 Street to approximately 311 feet southeas					115	
the M.B.T.A. Railroad.	leffy at			Even	10 4	
Odd	21				4 8	
	1 8				10	
	1			02	115	
	02215			Mission Park Drive, Rox., Private way, fr		
Even	21 2			opposite 830 Huntington Avenue to opposite St. Albans Road.	e 24 10	
	8			St. Albans Road.	48	
	1			02115	10	
	02215			02115		
*Minnie Court, S.B., Private way, from	108 I			Mitchell Street, S.B., Public way, from 232	Old 7	
Street to easterly.	6			Colony Avenue to 217 West Ninth Street.	52	
	62 5				5	
02127				02127		
*Minot Park, Dor., Private way, from 245	Minot			Mitchell Bridge, Dor.		
Street to northwesterly.	16			Note; see Francis J. Mitchell Bridge.		
-	83			Mohawk Street, S.B., Public way, from General William H. Devine Way to opposite		
02124	7			Preble Street.	7	
	N				62	
Minot Street, Dor., Public way, from 40 0 Street to 397 Neponset Avenue.	arruun			02127	5	
1 - 45, 2 - 42	16					
	10 3			*Moloney Street, W.R., Private way, from		
	7			Moville Street to Webster Street betw Moville Street and Spring Street.	20	
	02122				56	
49 - 207, 50 - 206	16 9			02132	6	
	3					
	7			Monadnock Street, Dor., Public way, fr opposite 52 Bird Street to 725 Dudley Street.		
209 - 303	02122 16			opposite 52 bite Saleet to 725 baaley Saleet.	57	
	8			02125	3	
	3 7			02125		
	02124			Monastery Path, Bri., Public way, from Warren Street to approximately 874		
220 - 304	16			southwesterly.	21	
	11 3			-	99	
	7			02135	4	
	02124				71	
Minton Street, W.R., Public way, fro				Monastery Road, Bri., Public way, from Colborne Road to 160 Washington Street.	21	
Brookside Avenue to 324 Amory Streafter an interval, from opposite 288					11	

Street	WdPrec	Dist PWD Zip	Street	Wd	Prec Dist PWD Zip
9 02135	4			Monsignor Reynolds Court, B.P., Private w from Monsignor Reynolds Way	/ay, to
Monks Street, S.B., Public way, from 686 Seventh Street to 695 East Sixth Street.	East 6 82			southwesterly. Note; this way, is under the care, control custody of the B.H.A.	8
02127	5				12 1
02127 Manmauth Sauces E.B. at the impeti	an af			02118	
Monmouth Square, E.B., at the junction Brooks Street, Monmouth Street and Street.				Monsignor Reynolds Way, B.P., Public w from 595 Harrison Avenue to opposite 1- Washington Street.	
02128	9			02110	1
Monmouth Street, E.B., Public way, from	1 200			02118	
Brooks Street at 53 White Street to Meridian Street. Odd	379 1			Monsignor William J. Casey Highway, W from Arborway to the Forest Hills Rotary at Morton Street. Note; this highway, is under the care, con	113
	7 1 9			and custody of the D.C.R. 11/19 8/10	
Even	02128 1 8			5/6 02130	2
	1			Monson Street, Dor., Public way, from	
(9)2128			Sturbridge Street to 20 Temple Street.	17 14
Monponset Street, H.P., Public way, from River Street to the Neponset River Reserva				3 02126	7
5	18 58			Montague Street, Dor., Public way, from Ashmont Street to 19 Roslin Street.	10 17
	50			Asimon succe to 19 Rosin succe.	94
02126				02124	7
Monsignor Albert A. Jacobbe Road, E.B., a point approximately 175 feet northwo Clipper Ship Lane to approximately 175 southeast of Clipper Ship Lane. Public way, from Clipper Ship Lan	est of 3 feet			Montana Street, Rox., Public way, from Cheney Street to 76 Georgia Street.	71 12 27 10
approximately 173 feet southeasterly.*Private way, from Clipper Ship Lar approximately 175 feet northwesterly.	1			02121 Montcalm Avenue, Bri., Public way, from Dustin Street to 62 Glencoe Street.	52 22
	31 9				69 4
02128				02135	-
Monsignor Dennis F. O'Callaghan Way, Public way, from near 28 General Lawren Logan Way to near 391 Old Colony Avenue	nce J.			Montclair Avenue, W.R., Public way, from 1: Centre Street to 20 Colby Road.	
Logan way to hear 551 Old Colony Avenue	72			1 - 81, 2 - 152	20 6
02127	5				6 6
Monsignor John J. O'Donnell Square, De the junction of Freeport Street and Nep Avenue.	onset 16			83 - 151 02	131 20 1 5
3 02122	10 7			02	6 131
Monsignor Patrick J. Lydon Way, Dor., I way, from 581 Adams Street to 1848 Dorch Avenue.				Montebello Road, W.R., Public way, from Brookside Avenue to 475 Walnut Avenue. 1 - 31, 2 - 30	46 11
	63				6 6
02124	7			~~	2
				02	130

Street W	dPrec	Dist PWD Zip	Street	Wd	Prec	Dist PWD	Zip
32 - 112, 35 - 113	11 5			Montview Street, W.R., Public way, from Corey Street to 137 Mt. Vernon Street.			
	7 2			1 - 89, 30 - 94	20 12		
021					6		
Montello Street, Dor., Public way, from	7				6 02132		
Arcadia Street to between 3 and 32 Robins				2 - 26	20		
Street.	15 93				18		
	3				6 6		
02122					02132		
Monterey Avenue, Dor., from opposite Almont Street to southwest of 119 Alabar Street.				Monument Avenue, Chsn., Public way, fro Main Street to 43 Monument Square.			
Public way, from 5 Orlando Street to opposite Savannah Avenue.				1 - 11, 2 - 13	2 1 1		
*Private way, from opposite 45 Almont Street					1		
10 Orlando Street and after an interval, from Savannah Avenue to southwest of 119 Alaba:				15 - 67, 18 - 60	02129 2		
Street.	18				3		
	35 7				1		
02126	,				02129		
Montfern Avenue, Bri., Public way, from 3 Faneuil Street to 569 Washington Street.	40 22 79			Monument Court, Chsn., Public way, fro Winthrop Street to approximately 252 southwesterly.			
	4			2	31		
02135				02129	1		
Montgomery Park, B.P., bounded by Dartmon Street, Montgomery Street, Tremont Street a				Monument Court, S.B., Private way, from	160 H		
West Canton Street.	4			Street to easterly.	7		
	12 1				27 5		
02116	1			02127	5		
				Monument Square, Chsn., Public way, a around the Bunker Hill Monument Ground 1 - 14, 31 - 50			
02116	1				1		
Montgomery Street, B.P., Public way, from 5	39			15 - 29, 16 - 28	02129 2		
Tremont Street to 155 West Canton Street.	4			15 29,10 20	4		
	12 1				1 1		
02116					02129		
Montmorenci Avenue, E.B., Public way, fre Beachview Road at Drumlin Road to 225 Orie Avenue.				Monument Square, W.R., at the junction Centre Street and South Street.	on of 19		
	14			8/9	62		
1 02128	9			02120			
Montrose Street, Rox., Public way, from	67			02130			
Moreland Street to 216 Warren Street.	12 17			Monument Street, Chsn., Public way, from Medford Street to 21 Monument Square.	n 170 2 41		
02119	10			02129	1		
Montvale Street, W.R., Public way, from	85				1		
Colberg Avenue to approximately 210 for northwest of 11 Iona Street.	eet 20			Moody Street, Dor., Public way, from 9 D Avenue to 14 Torrey Street.	17 84		
	85 6			02124	7		
02131				V2127			

Near Street, D2, Public way, from 29 Fleet Screet ID North Square.Morell Street, NR, from 23 Belle Avenue to 225 Screet ID North Square.021131021320213102131021490128102181021810218102191021910213102141021410215102161021710218102181021910219102191021010211010212010213110214102141021510216102171021810219102191021910210102119102120102121102121102122102131103141031510316103171031710318103191031010310103111031110312103131031410315103161	Street	WdPrec	Dist PWD Zip	Street	Wd	Prec Dist PWD	Zip
0213 *private way, from 1/6 Laurie Avenue to 226 Moore Street, E.B., Public way, from 40 Comper Spring Street. 20 1 0 0.000 02128 4 0.000 *More Street, Rox, Private way, from opposite 3 3 02128 4 5 Dakenfield Street to 35 Pleasant Street. 3 *More Street, Rox, Private way, from opposite 25 02125 3 *More Street, Nov, Public way, from opposite 25 02125 3 02118 1 02128 3 3 More Street, W.R., Public way, from 110 Millom 02128 4 3 Avenue to 850 Maindpon Street. 10 02128 4 3 Moris Street, W.R., Public way, from 461 0 02128 4 3 Moris Street, W.R., Public way, from 461 02131 6 6 3 02130 Morris Street, V.R., Public way, from 461 6 02131 5 6 02130 Morris Street, V.R., Public way, from 4 2 02135 6 6 6 02130 More Street, V.R., Public way, from 5 2		3 11			226 Spring Street. Public way, from 23 Belle Avenue to 111 Lau		
None: Street, E.B., Public way, from Of Coroger Highway. Spring Street. 20 6 1 9 6 6 02128 4 6 6 * More: Street, Rov., Private way, from opposite 70 Scull Bay Avenue to opposite 223 6 6 6 * More: Street, Rov., Private way, from opposite 70 Scull Bay Avenue to opposite 223 62125 6 6 Southampton Street. 22 7 7 61 7 More: Street, Nov., Public way, from 110 Militot Avenue to 839 Washington Street. 17 9 9 Mora: Street, W.R., Public way, from 161 02128 7 6 7 4 7 02131 6 6 6 02130 Worrises Pontlevard, form 046 02131 6 6 02130 Worrises Pontlevard, form 046 02131 6 6 02130 Worrises Pontlevard, form opposite 03 Junaiceway. 10 02135 10 10 1 - 75, 2-64 12 02135 10 10 10 10 1 - 75, 2-64 12 <td>02113</td> <td>1</td> <td></td> <td></td> <td></td> <td>226</td> <td></td>	02113	1				226	
					Spring Street.	20 16	
02128 Amorrin Street, Rox, Private way, from opposite 3 03 *Morrin Street, Rox, Private way, from opposite 22 02125 South Bay, Avenue to opposite 22 02125 02118 1 02118 9 Avenue to 339 Washington Street, 033 Washington Street, 033 Washington Street, 034 9 02128 9 Avenue to 339 Washington Street, 033 Washington Street, 033 Washington Street, 033 Jamaicsway. 9 02124 10 Morrins Street, WR, Private way, from 35 Contror Street, WR, Public way, from 461 Contror Street, WR, Public way, from 426 Contror Street, NR, Public way, from 228 Morrins Street, WR, Public way, from 35 Contror Street, NR, Public way, from 35 Contror Street, NR, Public way, from 226 Optimum Street, VR, Public way, from 35 Contror Street, NR, Public way, from 35 Contror Street, NR, Public way, from 35 Contror Street, Dor, Rox, Public way, from 35 1 - 7b, 2 - 64 1		11			02132		
Tore Street, Rox, Private way, from poposite310South Bay Avenue to opposite22Southampton Street.22Morris Street, E.B., Public way, from 218Mario Street, Dor, Public way, from 110 Milton9Avenue to 839 Washington Street.17Avenue to 839 Washington Street.10212402131Morrissey Boulevard, Dor.Nofe; see William T. Morrissey Boulevard.03 Jamacaway.3620130Nofe; see William T. Morrissey Boulevard.Morrissey Boulevard, Dor.Nofe; see William T. Morrissey Boulevard.02130Morrow Road, Bri, Public way, from 2502130Morrow Road, Bri, Public way, from 000000025 Brook Avenue to 150 Waren Street.201-73, 2-641210Street to 250 Market Street.25 Brook Avenue to 150 Waren Street.41-73, 2-641210Street tweet, Dor., Public way, from Road1110121068 - 128, 107 - 1338130 - 146, 135 - 1455130 - 146, 135 - 14520130143 Weld Street.141015010151101511015210153131541015511155	02128	ŕ				13	
1Marion Street to 167 Putnam Street.10211851Mora Street, Dor., Public way, from 110 Milion Avenue to 839 Washington Street.0212847021244760212476Morrison Street, WR., Public way, from 461 Contre Street at 435 South Humington Avenue 50 Jamaicaway.021310300021306Morrisey Boulevard, Dor. Note; see William T. Mir, Public way, from 25 S Brook Avenue to 136 Warren Street.7021307Morrisey Boulevard, Dor. Note; see William T. Hir, Public way, from opposite 60 Glencoe Street to 256 Market Street.11202135Moreland Street, Dor., Rox., Public way, from 25 Brook Avenue to 136 Warren Street.21702130Moreland Street, I. 1 2 Jama Street02131021007Mores Street, Dor., Rox., Public way, from 79 3 10102121141101101101101111121021191130 - 146, 135 - 145371021201010021311002130101010021191010100212010111002130100213010130 - 146, 135 - 14510130 - 146, 135 - 14510130 - 146, 135 - 145 <td>70 South Bay Avenue to opposite</td> <td>225 8</td> <td></td> <td></td> <td></td> <td>3</td> <td></td>	70 South Bay Avenue to opposite	225 8				3	
Mora Street, Dor, Public way, from 110 Milton Avenue to 839 Washington Street.10 10 10 10 10 10 10 10 10 10 10 1010 10 11 10 11 11 11 11 11 11 11 11 11 11 11 11 	02118					1	
10^{4}_{02124} *Morrison Street, W.R., Private way, from 35 Consiston Road to 10 Weld Street.20 20 45 6Morrise Street, W.R., Public way, from 461 Centre Street at 435 South Huntington Avenue to 350 Jamaicaway.02131Morrissey Boulevard. Dor. Net: see William 1: Morrissey Boulevard.Moreland Street, Dor, Rox., Public way, from 25 Brook Avenue to 136 Warren Street.12 1 602131Moreland Street, Dor, Rox., Public way, from 25 Brook Avenue to 136 Warren Street.12 1 602135Moreland Street, Dor, Rox., Public way, from 2 Brook Avenue to 136 Warren Street.12 1 602135Moreland Street, Dor, Rox., Public way, from 2 Brook Avenue to 136 Warren Street.12 4 0213502137Moreland Street, Dor, Rox., Public way, from 2 Brook Avenue to 136 Warren Street.14 4 3 02119Moreland Street, Dor, Rox., Public way, from 2 Brook Avenue to 136 Warren Street.14 4 3 02119Moreland Street, Dor, Public way, from 50 1014 4 3 02121Moreland Street, Dor, Public way, from 50 10 02119Moreland to 156 Washington Street.Moreland Street, Dor, Public way, from 50 10 0211916 10 10 02120Moreland Street, Dor, Public way, from 53 Nincent Road to 183 Weld Street.20 20 20 210Moreland Street, Dor, Public way, from 53 Street 10 0211916 11 10Moreland Street, Dor, Public way, from 54 31 11 12016 11 1213Moreland Street, Dor, Public way, from 55 10 0211917 10 11 11 11 1213Moreland Str					02128	9	
Moraine Street, WR, Public way, from 461 6 Centre Street at 435 South Huntington Avenue 02131 0 300 Janaicaway. 36 2 2 02130 Morrissey Boulevard, Dor. Note; see William T. Morrissey Boulevard. 22 02130 Morrissey Boulevard, Dor. Note; see William T. Morrissey Boulevard. 22 02130 Morrow Road, Bri., Public way, from opposite 02131 02135 Moreune to 136 Warren Street. 2 1 - 73, 2 - 64 12 02119 More Street, Dor., Public way, from Asonald Street between Brines, Pitter and the M.B.T.A. Railroad to 156 Washington Street. 14 1 - 73, 2 - 64 12 02119 Moreon Place, F.B., Private way, from 24 30 2 02119 Morton Place, Rox., Private way, from 1430 1 - 146, 135 - 145 8 10 02120 Morey Road, W.R., Public way, from 35 Vincent 31 02131 02120 Morey Street, Rox., Public way, from 35 31 02131 02130 02130 <t< td=""><td>4</td><td></td><td></td><td></td><td></td><td>20</td><td></td></t<>	4					20	
$\begin{array}{cccccccccccccccccccccccccccccccccccc$	Centre Street at 435 South Huntington A	venue			02131		
Moreland Street, Dor., Rox., Public way, from 25 Brook Avenue to 136 Warren Street. $1 - 73, 2 - 64$ 12 12 160 Glencoe Street to 256 Market Street. 69 22 69 1 - 73, 2 - 6412 112 760 Glencoe Street to 256 Market Street. 69 21351 - 73, 2 - 6412 110 8 7 7Mores Street, Dor., Public way, from Ronald Street between Brinsley Street and the M.B.T.A. Railroad to 156 Washington Street.14 4 475 - 10312 4 7 734 7 7 70212168 - 128, 107 - 1337 7 7 7 3/10021288 - 128, 107 - 1337 7 7 7 10 021199 9130 - 146, 135 - 1455 7 7 10 02119*Morton Place, E.B., Private way, from 1430 Tremont Street to southwesterly.10 0211902128Morey Road, W.R., Public way, from 53 Vincent Road to 183 Weld Street.20 20 20 213Morey Street, Rox., Public way, from 53 Vincent 66 11Morton Street, D.P., W.R., Public way, from 445 Arborway to 1085 Washington Street.10 021319 21132113Morey Street, Rox., Public way, from 35 feet monthwesterly.9 57 10 57 100211957 77 76 77 77021192113	to 350 Jamaicaway.	36					
$\begin{array}{cccccccccccccccccccccccccccccccccccc$	Moreland Street, Dor., Rox., Public way,	from			Morrow Road, Bri., Public way, from oppose 60 Glencoe Street to 256 Market Street.	22 69	
$ \begin{array}{c} & & & & & & \\ & & & & & & \\ & & & & & $					02135	4	
$\begin{array}{cccccccccccccccccccccccccccccccccccc$		7 10 02119 12			Street between Brinsley Street and the M.B.T	C.A. 14 44	
$\begin{array}{cccccccccccccccccccccccccccccccccccc$		7 10					
3/10 02128 130 - 146, 135 - 145 8 5 7 10 10 02119 10 Morey Road, W.R., Public way, from 53 Vincent Road to 183 Weld Street. 20 66 31 02131 10 Morley Street, Rox., Public way, from 35 Highland Street to approximately 239 feet northwesterly. 9 10 57 10 02113 Morley Street, Rox., Public way, from 35 Highland Street to approximately 239 feet northwesterly. 9 10 57 10 10 02119 10 02113 10 02119 57 10 10 02119 57 10 10 02119 57 10 10 02119 11		8 7			Saratoga Street to northeasterly.	1 61	
130 - 140, 153 - 1433371058100211910Morey Road, W.R., Public way, from 53 Vincent Road to 183 Weld Street.Morton Street, B.P., Public way, from 59866310213161Morley Street, Rox., Public way, from 3510Highland Street to approximately 239 feet northwesterly.9021195710021195711021191011		3/10					
10 0211910 02120Morey Road, W.R., Public way, from 53 Vincent Road to 183 Weld Street.20 66 6602131Morton Street, B.P., Public way, from 59 Endicott Street to 54 Salem Street.0213102113Morley Street, Rox., Public way, from 35 Highland Street to approximately 239 feet northwesterly.9 57 100211902119021191-141, 2-156101021191	130 - 146, 135 - 145	5				10	
Norly Kold, W.K., Table way, from 3520Road to 183 Weld Street.2066310213102113Morley Street, Rox., Public way, from 35Morton Street, Dor., W.R., Public way, from 445Highland Street to approximately 239 feet9northwesterly.9571002119100211911		10					
001 610213102113Morley Street, Rox., Public way, from 35 Highland Street to approximately 239 feet northwesterly.Morton Street, Dor., W.R., Public way, from 445 		20				3	
Arbitrey Street, Roll, Fublic way, from 55Highland Street to approximately 239 feetnorthwesterly.9571002119021191010111213141516171819101010101111121314141515161718191910101010101010101010101011121314141415151617171819191010101011121314141515161717181919101010101010101010101010101010101010 <t< td=""><td>02131</td><td></td><td></td><td></td><td>02113</td><td></td><td></td></t<>	02131				02113		
02119 1 - 141, 2 - 156 11 8	Highland Street to approximately 239	feet 9 57			Arborway to 1085 Washington Street. Note; the portion of Morton Street, from For Hills Street to Gallivan Boulevard, is under	rest	
	02119	10			1 - 141, 2 - 156	8	


Street	WdPrec	Dist PWD Zip	Street	Wd	Prec	Dist PWD	Zip
149 - 421	7 02130 19 7 6			From Canterbury Street to Cemetery westerly side only.	Road, 19 11 5 7		
164 - 454	7 02130 12 7 7			*Morton Village Drive, Dor., Private way opposite 900 Morton Street to the M. Railroad	02131 y, from B.T.A. 18		
429 - 593	7 02130 14 8 4 7			02126 Moseley Street, Dor., Public way, fro Crescent Avenue to approximately 5			
462 - 652, 595 - 619	02124 14 11 4 7			southeast of Sydney Street at the State Hig 7 02125	ghway. 13 33		
623 - 705, 660 - 704	02126 14 14 4 7			Mosgrove Avenue, W.R., Public way, fro South Street to 4025 Washington Street.	m 594 19 11 6		
709 - 855, 760 - 864	02126 14 5 4			02131 Mossbank Footway, W.R., Public way, fr Louder's Lane to opposite 169 Moss Hill I 2			
712 - 864	7 02126 14 13 4			2 02130 Mossdale Road, W.R., Public way, from op 200 Moss Hill Road to 247 Moss Hill Roa	oposite		
869 - 915	7 02126 18 2 4			02130 Moss Hill Road, W.R., Public way, from op	26 2		
870 - 970	7 02126 17 10			363 Pond Street at 85 May Street to 400 Street at 2 Woodland Road.			
939 - 1069	4 7 02126 18 1 4			02130 Mother Julia Road, Dor., Public way opposite 30 Avondale Street to 2223 Dore Avenue. 3			
972 - 1184	7 02126 17 12 3			02124 Moulton Street, Chsn., Public way, from I Hill Street between Hunter Street and Street to Moulton Way.	Bunker		
1071 - 1229	7 02126 17 14 3			02129 *Moulton Way, Chsn., Private way, fr	21 1		
1188 - 1232	7 02126 17 13 3			Decatur Street to Moulton Street.	2 21 1		
	7 02126			Moultrie Street, Dor., Public way, fro Allston Street to 592 Washington Street.	om 12 17 64		


Street	WdPrec	Dist PWD Zip	Street	Wd	Prec Dist PWD	Zip
02124	7			Mt. Bowdoin Terrace, Dor., Public way, from Eldon Street to 19 Mallon Road.	n 29 14	
Mountain Avenue, Dor., Public way,	from				44	
opposite 156 Ballou Avenue to 160 Wo Avenue.	odrow 14			02121	3	
4 02124	13 7			Mt. Calvary Road, W.R., Public way, from Canterbury Street to 366 Cummins Highway.		
Mountfair Terrace, H.P., Public way, from Truman Parkway to approximately 28				02131	2	
southeasterly.	18			Mt. Cushing Terrace, Dor., Public way, from		
5	18 8			Cushing Avenue to 40 Upham Avenue.	13 63	
02136				02125	3	
Mountfort Street, B.P., Public way, fror Beacon Street to opposite 37 St. Mary's St the Boston and Brookline Boundary Line. 1 - 121, 2 - 100				Mt. Everett Street, Dor., Public way, from Hamilton Street to 327 Quincy Street.	30 15 13	
,	2			02125	3	
	8 1			02125	(10)	
112 - 120	02215 21 1			Mt. Hood Road, Bri., Public way, from 1 Commonwealth Avenue to 96 Corey Road.	642 21 12	
	8			9 02146	4	
	1 02215			Mt. Hope Street, W.R., Public way, from	151	
Moville Street, W.R., Public way, from Spring Street to Webster Street.				Hyde Park Avenue to approximately 550 southwest of 836 Canterbury Street at Mt. H Cemetery.	feet ope 18	
02132	6				75 2	
Mozart Street, Rox., Public way, from	222			02131		
Centre Street, Kox., Fublic way, Holi Centre Street to 109 Lamartine Street. 1 - 81	1 322			Mt. Ida Road, Dor., Public way, from Bowdoin Street to 43 Robinson Street.		
	9 6			1 - 79	15 7	
	2				3	
2 - 96	02130 10			02	3 122	
2 - 90	7			2 - 34	15	
	6 2				3 3	
	02130				3	
85 - 95	19			02 36 - 42, 83 - 115	122 15	
	4 6			56 12,05 115	9	
	2				3 3	
	02130				122	
Mt. Ash Road, H.P., Public way, fro				At Ronan Park.	15	
Cleveland Street to approximately 45: northeasterly.	18				9 3	
-	12				3	
5 02136	8			02	122	
Mt. Bowdoin Green, Dor., Public way, opposite 8 Bowdoin Avenue to oppos				Mt. Pleasant Avenue, Rox., Public way, fr 251 Dudley Street to 409 Dudley Street. 1 - 89	rom 8	
Bowdoin Avenue. Note; the green space, within the Laying				1 - 07	8 4 7	
Bowdoin Avenue.	14			0.0	10	
	44 2			2 - 76	119 8	
02121					3	

Street	WdPrec	Dist PWD Zip	Street	Wd	Prec Dist
	7			Mt. Vernon Street, Chsn., Public way, fro	
	10 02119			Adams Street and Lowney Way approximately 115 feet north of Mt. Verno	to
80 - 146, 95 - 149	8			Avenue.	2
	7				31
	7 10				1
	02119			02129	
				Mt. Vernon Street, Dor., Public way, from 1 Boston Street to Columbia Road at the Southea	
*Mt. Pleasant Place, Rox., Private wa	-			Expressway (General Casimir Pulaski Skyw	
291 Dudley Street to southwesterly.	8 37			section) and after an interval, from Old Color	
	10			Avenue under Columbia Road to approximate	
02119				3,700 feet southeasterly at the Calf Pastu Pumping Station.	re
Mt. Pleasant Street, H.P., Public way,	from 26			Note; the portion of Mt. Vernon Street, from O	old
Pond Street to 119 Summit Street.	18			Colony Avenue under Columbia Road	to
5	16			William T. Morrissey Boulevard, is under t	ne
5 02136	2			care, control and custody of the D.C.R. 1 - 39, 2 -38	7
					9
*Mt. Pleasant Terrace, Rox., Private w					2
39 Mt. Pleasant Avenue to approximat feet southwesterly.	ely 150 8			021	3
leet southwesterry.	8 47			44 - 122, 51 - 59	23 7
	10			,	8
02119					2
Mt. Vernon Avenue, Chsn., Public way,	from 63			021	3 25
Chestnut Street to 1 Mt. Vernon Street.	2				13
	31 1				3
02129	1				3 3
	c			021	
*Mt. Vernon Place, B.P., Private wa opposite 5 Joy Street to approximately				Mt. Vernon Street, W.R., Public way, from 19	77
northeasterly.	5			Centre Street to 100 Vermont Street.	//
2	38			,	20
02100	1				12 6
02108					6
*Mt. Vernon Square, B.P., Private wa				021	
Public Alley No. 301 at the rear of 14 E				2 - 8	20 5
Street to Public Alley No. 301 at 7 Street.	0 River 5				5 6
Street.	58				6
	1			021	
02108					20 13
Mt. Vernon Street, B.P., Public way, from					6
G. Mugar Way to near 75 Hancock Stree 16 - 104, 31 - 95	t. 5				6
10 - 104, 51 - 75	3			021	32
	8			Mt. Washington Place, S.B., Private way, fro	
	1 02108			413 East Eighth Street to southerly.	7 32
97 - 167, 106 - 168	5				5
	5			02127	
	8			*Mt. Washington Way, S.B., Private way, fro	m
	1 02108			A Street between Binford Street and Iron Street	
				to Channel Center Street.	6
Mt. Vernon Street, Bri., Public way, 1 Academy Hill Road to 98 Foster Street.	22				12
	99			02210	5
	4				
02135				Mugar Way, B.P. Note; see David G. Mugar Way.	
				Mullins Way, B.P.	

Prec Dist PWD Zip

Street	WdPrec	Dist PWD Zip	Street	Wd	Prec Dist PWD	Zip			
Note; see William E. Mullins Way.				Murphy Footway, Bri.					
Mulvey Street, Dor., Public way, from o 90 Mattapan Street to 641 Walk Hill Street				Note; see Reverend James J. Murphy Footwa *Murray Avenue, Rox., Private way, from Blue Hill Avenue to northwesterly.	-				
02126	7			Dide init Avenue to northwesterry.	47 3				
Mulvey Terrace, Rox., Private way, fr	om 91			02119	5				
Marcella Street to northeasterly.	11 17 10			Murray Court, E.B., from 31 Orleans Stree southeasterly.					
02119	10			Public way, from 31 Orleans Street approximately 232 feet southeasterly.	to				
Munroe Street, Rox., Public way, fr Humboldt Avenue to opposite 215				Private way, from the end of the public way southeasterly.	/ to 1 31				
Avenue. 1 - 90	12				9				
	2			02128					
	7 10 02119			Murray Way, S.B. Note; see Francis J. Murray Way.					
65 - 97	12 5			Murray Hill Road, W.R., Public way, from Florence Street to 4174 Washington Street.	19				
	7 10			5	13 2				
	02119			02131					
92 - 116	12 8 7			Museum Road, Rox., Public way, from Z Fenway to 465 Huntington Avenue.	4				
	10				97 10				
99 - 115	02119 12			02115	10				
	3 7 10 02119			Museum Square, Rox., at the junction of Fors Way, Hemenway Street, Huntington Avenue Parker Street.					
*Munson Street, B.P., Private way, fro Beacon to approximately 147 feet southea				02115	10				
2	21 81			Music Hall Place, B.P., Private way, from Winter Street to northeasterly.	15 3 61				
02215					1				
Murdock Street, Bri., Public way, fro	m 731			02108					
Cambridge Street to opposite 145 North Street. 1 - 15, 2 - 68	Beacon 22			Myles Standish Road, W.R., Public way, fr 222 La Grange Street to St. Theresa Ave between Brier Road and John Alden Road.					
	3 9				6				
	4			02132					
17 - 157, 72 - 156	02135 22 6			Myopia Road, H.P., Public way, from 102 Au Street to 252 West Street.	18				
	9 4			5 02136	12 8				
	02135			Myrick Street, Bri., Public way, from	53				
*Murdock Terrace, Bri., Private way opposite 68 Murdock Street to southeaster	rly. 22			Coolidge Road to 121 Franklin Street.	22 19				
02125	69 4			02134	4				
02135									
Murphy Court, B.P., Private way, fro Commercial Street to 351 North Street.	m 328 3 11			Myrtle Street, B.P., Public way, from Hancock Street to 86 Revere Street. 1 - 45					
	1			1 - 45	3 6				
02113									





Street

Street	WdPrec Dist P	WD Zip S	Street	Wd	Prec Dist PWD	Zip
N Street, S.B., Public way, from 1764 C Road to near 815 East Second Street. 39 - 75, 40 - 76	6 7 2			Nashua Street, B.P., from Charles Street Leverett Circle to Lomasney Way. Note; this street, is under the care, control custody of the D.C.R.	and 3 58	
	5 02127			02114	1	
80 - 160, 85 - 163	6 8 2 5 02127			Nason Place, Chsn., Private way, from	66 and 2 21	
168 - 226, 179 - 225	7			02129	1	
	2 5 02127			Nassau Street, B.P., Public way, from Ash St to opposite 200 Harrison Avenue.	reet 3 82	
Nahant Avenue, Dor., Public way, fr				02111	1	
Adams Street to 27 Newhall Street.	16 93 7			National Street, S.B., Public way, from 469 I Fourth Street opposite 124 Dorchester Stree 26 Thomas Park.	et to 7	
Nancia Street, E.B., Public way, from	127 St.				42 5	
Andrew Road to 174 Bayswater Street.	1 12			02127	5	
1 02128	9			*Navarre Place, H.P., Private way, from Navarre Street to northwesterly.	18	
*Nantasket Avenue, Bri., Private wa between 27 and 39 Union Street Washington Street.				02136	85 8	
Odd	22 3 9 4 02135 21 11			Navarre Street, H.P., W.R., from opposite Canterbury Street at 2 Clare Avenue Meacham Street. Public way, from opposite 965 Canterbury St at 2 Clare Avenue to approximately 580 southwest of 39 Ramsdell Avenue.	to reet feet	
	9 4 02135			*Private way, from the end of the public way Meacham. 1 - 82	18	
Napier Park, Dor., Public way, from 42 Hill Avenue to approximately 20 southeasterly.				83 - 150	8 5 8 131 18 8	
02125 Naples Road, Bri., Public way, from Commonwealth Avenue to the Bos Brookline Boundary Line.	on and 21 39			Navillus Terrace, Dor., Public way, from Bowdoin Street and 6 Winter Street	to	
02146	4			approximately 241 feet southeasterly.	15 43	
Narragansett Street, Dor., Public way, Chickatawbut Street to 45 Minot Street.	from 30			02122	3	
Odd	16 9 3 7 02122			*Nay Street, E.B., Private way, from Meridian Street to approximately 528 southeasterly.		
Even	16 10			02128		
	3 7 02122			Nazing Court, Rox., Private way, from opported to Maple Street to northwesterly.	12	

Street	WdPrec Dis	st PWD Zip	Street	Wd	Prec Dist PWD	Zip
	77				7	
02121	3			53 - 161, 64 - 172	02122 16	
	0. D1			55 - 101, 04 - 172	5	
Nazing Street, Rox., Public way, from 54 Hill Avenue to 108 Maple Street.	9 Blue 12				3	
	77				7 02122	
02121	3			163 - 263, 174 - 262	16	
	G1				7 3	
Neal Court, Chsn., Private way, from Street to southeasterly.	Short 2				7	
	71			264 500 265 420	02122	
02129	1			264 - 500, 265 - 429	16 10	
					3	
Nearen Row, Chsn., Public way, from op 85 Ferrin Street to 12 Tremont Street.	2				7 02122	
	41			457 - 499	16	
02129	1				12 3	
_					7	
*Necco Court, S.B., Private way, from Street to approximately 280 feet northy					02122	
Necco Street.	6			Neponset Avenue, H.P., from 28 1		
	12			Terrace to opposite 763 Truman Parkv Public way, from opposite 763 Truma		
02210	5			to approximately 589 feet southea		
_				Summit Street and 6 Washington Street		
*Necco Street, S.B., Private way, from Melcher Street to approximately 34				Private way, from the end of the public Brush Hill Terrace.	: way to 28	
southwest of Necco Court.	6			3 - 47, 4 - 42	18	
	12 5				18 5	
02210	5				8	
Needham Road, H.P., Public way,	from			54 - 128, 55 - 119	02136 18	
Wakefield Avenue and 168 Washington S				54 - 120, 55 - 115	17	
Cranmore Road and Garfield Avenue Boston and Milton Boundary Line.	at the 18				5 8	
Boston and Whiten Boundary Line.	17				02136	
5	8			Neponset Avenue, W.R., Public v	way from	
02136				Bourne Street opposite 628 Canterbui		
Neillian Crescent, W.R., Public way, fro Pond Street to 411 Pond Street.				410 Hyde Park Avenue. Odd	18	
	26			ouu	7	
02131	2				5 2	
					02131	
Nelson Street, Dor., Public way, from Norfolk Street at 2 Corbet Street to oppos				Even	19	
Selden Street.	17				12 6	
4	10 7				2	
02124	,				02131	
Neponset Avenue, Dor., Public way, fro	m 354			*Neponset Court, W.R., Private way	y, from 76	
Adams Street at Parkman Street to the and Quincy Boundary Line (within the Net				Neponset Avenue to northeasterly.	19 12	
River).	ponset			6	2	
Note; the portion of Neponset Avenue				02131		
Gallivan Boulevard at Neponset Circle Boston and Quincy Boundary Line (wit				Neponset Field Lane, H.P., Public	way, from	
Neponset River), is under the care, contra				Poydras Street between Belnel Tchapitoulas Street to approximately		
custody of the D.C.R. 1 - 45, 2 - 58	16			southeasterly.	18	
	2				55 8	
	3			02126	0	

Street	WdPrec	Dist PWD Zip	Street	Wd	Pre
Neponset Valley Parkway, H.P., from River Street to Milton Street and a	fter an			02135	
interval, from 1820 Hyde Park Avenue Boston and Milton Boundary Line. Note; this parkway, is under the care, and custody of the D.C.R.				*Nevins Hill Way, Bri., Private way, fro Fidelis Way to approximately 639 northeasterly.	
1 - 301, 54 - 90, 196 - 300	18 20				99 4
	5 8			02135	
2 - 50	02136 18 19			New Street, E.B., Public way, from 1 Ma Street to 20 Sumner Street.	verick 1 41
	5			02128	9
94 - 190	8 02136 18			Newacre Road, H.P., Public way, from Garfield Avenue to 48 Washington Street.	n 112 18
	19 5 8			5 02136	17 8
	02136			New Bedford Street, H.P., from 131 B	leacon
Neptune Circle, E.B., Public way, fr Horace Street to 17 Horace Street.	om 11 1 11 9			Street to the Boston and Milton Boundary and after an interval, from the Boston Milton Boundary Line to opposite Metropolitan Avenue. Public way, from 131 Beacon Stre	y Line n and 975
Neptune Court, E.B., Public way, from o	pposite			approximately 550 feet southeasterly.	
67 Neptune Road to approximately 1 northeasterly.				*Private way, from end of public way Boston and Milton Boundary Line and at interval, from the Boston and Milton Bou Line to opposite 975 Metropolitan Avenue	fter an andary
02128	-				16
Neptune Road, E.B., Public way, fro Saratoga Street to the M.B.T.A. Rail	road at			5 02136	8
Frankfort Street and from the M.B.T.A. R at Frankfort Street to Logan Interr Airport.				Newbern Street, W.R., Public way, from Carolina Avenue to 36 Elm Street.	n 140 19 46
1	10 9			02130	2
02128				Newburg Street, W.R., Public way, from	m 172
Nessle Way, Rox., Private way, from b 375 and 477 Longwood Avenue to ne Riverway.				Belgrade Avenue to 724 West Roxbury Par 1 - 49, 2 - 52	rkway.
2	10				5
8 02215	10				6 02131
Netherlands Road, Rox., from opposi Riverway and 110 Francis Street to the				60 - 168, 61 - 171	20 8 5
and Brookline Boundary Line. Note; this road, is under the care, cont custody of the D.C.R.	rol and 4				6 02131
8 02146	10 10			Newbury Street, B.P., Rox., Public way, fr Arlington Street to Charlesgate East and a interval, from 20 Charlesgate West to oppo	fter an
Nevada Street, Dor., Public way, fr Fairmount Street to 130 Gallivan Bouleva				Brookline Avenue. 1 - 107, 2 - 106	5 6
02124	7				8 1
Nevins Street, Bri., Public way, from 25 Street to approximately 428 feet southwe:				108 - 198, 109 - 199	02116 5 7
9	21 94				8 1
7	94				02116

Prec Dist PWD Zip

Street	WdPrec	Dist PWD Zip	Street	Wd	Prec Dist PWD Zip
200 - 282, 201 - 279	5 8 8 1			Public way, from 14 Addington Road Furbush Road and after an interval, from approximately 260 feet northeast of Grange Street to 911 La Grange Street.	a point
281 - 361, 284 - 370	02116 5 9 8 1			*Private way, from 10 Furbush Road to approximately 260 feet northeast of Grange Street.	911 La 20 17
371 - 649, 374 - 560	02115 5			6 02132	6
	10 8 1/10 02115			*Newhall Place, Dor., Private way, fr Nahant Avenue to northwesterly.	om 64 16 93 7
Newcastle Court, B.P., Private way, fi Columbus Avenue to northwesterly.	9 37			02122 Newhall Street, Dor., Public way, fro Ashmont Street to 80 Pierce Avenue.	m 549
02118	1			Odd	16 9
Newcastle Road, Bri., Public way, fr Faneuil Street to 35 Hobson Street.	22 10			Even	3 7 02122 16
9 02135 Newcastle Street, Dor., Private way,	4 from 52				10 10 3 7
Hallowell Street to 160 Savannah Avenu	ie. 18 21			New Haven Street W.P. Dublic way f	02122
5 02126	7			New Haven Street, W.R., Public way, fi Northdale Road to 215 Stimson Street.	20 15
New Chardon Street, B.P., Public way, the Cambridge Street to North Washington the John F. Fitzgerald Expressway	Street at Surface			6 02132	6
Road. 02114	3 61 1			New Heath Street, Rox., Public way, fro Centre Street to Columbus Avenue b Cedar Street and Heath Street and a interval, from 166 Terrace Street to Parke at General Heath Square.	etween fter an
Newcomb Street, B.P., Public way Harrison Avenue between East Lenox S Thorndike Street to 1904 Washington St	treet and			1 - 29, 2 - 28	11 1 7 10
02118				31 - 65	02130 10 5
Newcroft Circle, Dor., Public way, from 296 River Street to opposite 308 River S					8 10 02130
02126	1			32 - 66	10 7
New Cypher Street, S.B., Public way, Street between Fargo Street and We Street to the South Boston Haul Road.					6 10 02130
02127	5			Newhill Place, S.B., Public way, from 60 Third Street to approximately 150 feet so	utherly.
New England Avenue, Dor., Public wa 129 Norfolk Street at Woodrow Avenu Talbot Avenue.				02127	65 25
	54 7			Newkirk Street, Dor., Public way, fr	
02124				Neponset Avenue to approximately 6 northeast of 21 Manley Street.	16
Newfield Street, W.R., from 14 Addingt to 911 La Grange Street.	on Road				23

	Street	WdPrec	Dist PWD Zip	Street	Wd	Prec	Dist PWD	Zip
02122		7			Newsome Park, W.R., Public way, from 35 Street to approximately 260 feet northeaste			
	e, B.P., Private way, from I en 32 Rutland Street and				8	19 62		
104 West Co	oncord Street to Private A 80 Rutland Street and 1	lley No.			02130			
Concord Stre		9 27 1			Newton Street, Bri., Public way, from 47 E Street to approximately 730 feet southwest Charlesview Street.	of 14 22		
02118					9	11		
	et, B.P., from 1 San Juan	Street to			02135	4		
Public way, from Street and a Concord Street	ingfield Street. om 1 San Juan Street to 27 after an interval, from 10 et to 105 West Springfield St form 22 Budged Street to	04 West Street.			New Whitney Street, Rox., Private way, Mission Park Drive to Mission Park Drive.	10 48		
104 West Con	rom 32 Rutland Street to nord Street.	opposite			02115	10		
1 - 77, 2		9			Nightingale Street, Dor., Public way, fron	n near		
		1 2 1			23 Bernard Street to 26 Talbot Avenue. 1 - 71	14		
		02118				2		
79 - 115	, 82 - 116	9				4		
		2 7				02124		
		1			2 - 110, 73 - 111	14 7		
		02118				4		
	ace, Rox., Private way, fr	om 349				3 02124		
Dudley Stree	t to southwesterly.	8 77						
02119		10			Nikisch Avenue, W.R., Public way, from Beech Street to the West Roxbury Par between Liszt Street and Roslindale Avenu	kway		
	Square, Rox., Public wa	w from			between Liszt Street and Kosinidale Avenu	e. 20 96		
	sachusetts Avenue to	-			02131	6		
from a point	is a branch to Newmarket approximately 800 feet nor	theast of			Niles Street, Bri., Public way, from 143 Pa Street to approximately 260 feet northeaste	rly.		
approximatel	chusetts Avenue and from y 416 feet southwest Street to Theodore A. Glyn	of 225			12	22 94		
		86 71			02135			
02118		/1			Nims Square, B.P., at the junction of Caml Street and South Russell Street.	oridge 3		
	enue, W.R., Public way, fi	rom 163				58 1		
	to 674 West Roxbury Parky	way. 20			02114	1		
		85 6			Ninth Street, Chsn., from Fourth Aven			
02131					approximately 627 feet southeast of Avenue.	First		
Crescent Ave	eet, Dor., Public way, f enue to opposite 47 Harb	or View			Public way, from Fourth Avenue to First Ave Private way, from First Avenue to approxim	nately		
Street.		13 73			627 feet southeasterly.	2 21		
		3				1		
02125					02129			
from North V	Ford Avenue, Chsn., Pub Washington Street near City Avenue near West School	y Square Street.			Nira Avenue, Rox., from 63 Day Street to 6 Glen Road. Public way, from 63 Day Street to approxir			
1/6		2 11			476 feet northwesterly. *Private way, from the end of the public w	vav to		
02129					Grotto Glen Road.	10 88		
					1			

Street	WdPrec	Dist PWD Zip	Street	Wd	Prec Dist PWD) Zip
02130	2				3 02119	
Nixon Street, Dor., Public way, from	onnosita			80 - 278, 127 - 279	8	
185 Centre Street to 36 Mather Street.					6 7	
Odd	17 6				3	
	4			280 - 284, 281 - 283	02119 8	
	7 02124				6 7	
Even	16 3				3	
	3			285 - 351	02125 7	
	7 02124				10	
*Noah Street, H.P., Private way, from	onnosito				7 3	
86 Roanoke Road to 83 Wood Avenue.	18			286 - 352	02125 7	
	65 8			200 - 552	9	
02126	0				2 3	
*Noble Court, E.B., Private way, fr	om 369				02125	
Sumner Street to southwesterly.	1			*Norfolk Court, Dor., Private way,	from 573	
	11 9			Norfolk Street to northwesterly.	18 24	
02128					7	
Nonantum Road, Bri., from Brooks Str North Beacon Street to the Boston and				02126		
Boundary Line.				Norfolk Street, Dor., Public way, from Hill Avenue to 605 Washington Street	1410 Blue t.	
Note; this is a park road, is under t control and custody of the D.C.R.	he care, 22			1 - 137	17	
2	79				5 4	
02135	4				7 02124	
Nonantum Street, Bri., Public way,	from 2			2 - 144	17	
Tremont Street and 618 Washington Stre Boston and Newton Boundary Line.	et to the 22				8 4	
Doston and Newton Doundary Line.	49				7 02124	
02135	4			139 - 317, 146 - 250	17	
Nonquit Street, Dor., Public way, fr	om 713				7 4	
Dudley Street to approximately 3 southwesterly.					7	
southwesterry.	57			260 - 320	02124 17	
02125	3				10 4	
Norcross Place, S.B., Public way, from	616 East				7	
Eighth Street to approximately 1	25 feet			337 - 393	02124 14	
northerly.	7 22				13 4	
02127	5				7	
Norfolk Avenue, Dor., Rox., Public way,	from 98			342 - 472, 401 - 481	02124 14	
East Cottage Street to opposite 121 H					5	
Street. 1 - 73, 2 - 76	8				4 7	
	3			480 612 520 601	02124	
	7 3			480 - 612, 529 - 601	18 2	
77 - 123	02119 8				4 7	
11 125	5			407 522	02126	
	7			487 - 523	14 14	

Street	WdPrec	Dist PWD Zip	Street	Wd	Prec Dist PWD Zip
	4			1 - 27, 2 - 56	3
	7				6
(1 ,	02126				1
620 - 628	18				1 02109
	3 5			31 - 173	3
	7			51 - 175	1
	02126				1
Norfolk Street, Rox., Public way, from c	nnosite				1
25 Highland Street to 19 Lambert Avenue				(0.174	02109
	57			60 - 174	3 3
	3				1
02119					1
*Norfolk Terrace, Rox., Private way, fr	om 207				02109
Norfolk Street to approximately 20				175 - 369, 200 - 382	3
northwesterly at the M.B.T.A. Railroad.	17				1
	74				1
02124	7				02113
02124				176 - 192	3
Normandy Street, Dor., from 26 Columb					3
to 35 Washington Street and after an i					1
from opposite 41 Geneva Avenue Lawrence Avenue.	to 45				02113
1 - 187, 2 - 184	14				
- , -	1			*Northam Park, Dor., Private way	
	4			Dorchester Avenue to approxima	-
	3			northwesterly.	16 33
190 - 280, 191 - 279	02121 14				7
190 200, 191 279	3			02124	
	4			Northampton Street, B.P., Rox.,	Public way
	3			from near 817 Albany Street to a	pproximately
	02121			275 feet northwest of 599 Columbu	
Norris Road, H.P., Public way, fro				1 - 27	8
Metropolitan Avenue to approximately					2 2
southwesterly.	18 16				10
5	8				02119
02136				2 - 28	8
North Avenue, Dor., Public way, from 32	P Brook				3 7
Ave to 527 Dudley Street.					10
-	57				02119
00110	3			29 - 125	8
02119					2
North Square, B.P., at the junction of					2 10
Court, Moon Street, North Street, Princ	e Street				02118
and Sun Court Street. 1 - 3, 2 - 26	3			30 - 124	8
1 - 5, 2 - 20	11				3
	1				7 10
02113	2				02118
3A - 37	3 31			130 - 400, 133 - 399	9
	31 1				3
02113					7
					10 02118
				North Beacon Street, Bri., Public w Cambridge Street to the Charles Riv	
				Note; the portion of North Beacon	

North Street, B.P., Public way, from 350 Commercial Street to Congress Street and Union Street at Dock Square.

the D.C.R.


the Massachusetts Turnpike to the Charles

River, is under the care, control and custody of

Street	WdPrec	Dist PWD Zip	Street	Wd	Prec	Dist PWD	Zip
1 - 31	22 2 9			North Charlame Court, Rox., Public wa Charlame Street to approximately 12 northerly.	20 feet 12		
2 - 116	4 02134 21			02119	57 10		
37 - 215	6 9 4 02134 22			North Charlame Terrace, Rox., Publi from Charlame Street to approximately 1 northerly.	120 feet 12 57		
57 215	5 9			02119	10		
120 - 212	4 02134 22 6			North Crescent Circuit, Bri., Public wa 26 Breck Avenue to approximately 34 southeast of Regal Street.	40 feet		
	9 4 02135			Odd	22 4 9 4		
218 - 290, 219 - 431	22 12 9			Even	02135 22 7		
296 - 460	4 02135 22 11				9 4 02135		
	9 4 02135			Northdale Road, W.R., Public way, from Centre Street to 75 Gould Street. 1 - 135, 84 - 130	m 2423 20 16		
North Bennet Court, B.P., Private way, North Bennet Street to southwesterly.	3 31				6 6 02132		
02113	1			2 - 80	20 15		
North Bennet Place, B.P., Private way. North Bennet Street to southwesterly.	from 8 3 31				6 6 02132		
02113 North Bennet Street, B.P., Public way, f	1 from 332			Northdale Terrace, W.R., Public way, fi Northdale Road to approximately 17 southwesterly.			
Hanover Street to 167 Salem Street. 1 - 27, 2 - 48	3 3 1			6 02132	16 6		
31 - 39	02113 3 2 1 1			Northern Avenue, B.P., S.B., from 408 A Avenue to Pier 4 Boulevard and a interval, from D Street to Tide Street. Public way, from 408 Atlantic Avenue to Boulevard and after an interval, from D S	fter an Pier 4		
Northbourne Road, W.R., Public way, Bourne Street to 300 Hyde Park Avenue 1 - 67, 22 - 78				approximately 875 feet southeasterly. Private way, from a point approximately 8 southeast of D Street to Tide Street. Note; the portion of Northern Avenue, 1 Street to approximately 875 feet southeas under the care, control and custody	from D sterly, is		
2 - 20	2 02130 19 7			M.P.A. 1 - 17, 2 - 16	3 6 1 5		
	6 2 02130			24 - 370, 25 - 371	02210 6 1 2		

Street	WdPrec	Dist PWD Zip	Street	Wd	Prec	Dist PWD	Zip
	5 02210			02129	1		
North Grove Street, B.P., Public wa Cambridge Street to Fruit Street.	y, from 275 3			North Munroe Terrace, Dor., Public 161 Neponset Avenue to 104 Train St			
	58 1			Odd	16 5		
02114					3 7		
*North Hanover Court, B.P., Privat 226 Hanover Street to northwesterly.				Even	02122 16		
	31 1				7 3		
02113	_				7 02122		
North Harvard Street, Bri., Public 219 Cambridge Street to the H Cambridge Boundary Line within River.	Boston and			North Point Drive, Dor., Private Harbor Point Boulevard to South Point			
1 - 205, 2 - 372	22			02125	3		
200 225	1 9 4 02134			North Washington Street, B.P., Ch way, from New Chardon Street Rutherford Avenue near City Square.			
209 - 225	22 2 9 4			1 - 181, 2 - 146	3 4 1		
231 - 371	02134 22				1 02114		
231 - 3/1	1 9			150 - 180	3 5		
	4 02134				8 1		
North Hudson Street, B.P., Public w				201 - 221	02114 3		
Hull Street to 54 Snow Hill Street.	3 21 1				2 1 1		
02113	1				02114		
North Margin Street, B.P., Public w Fayette Avenue and from near 1' Street to 19 Stillman Street.				Northwood Street, E.B., Public way Gladstone Street to 196 Leyden Street			
02113	41 1			1 02128	9		
North Margin Street Court, B.P., H	Private way,			Norton Street, Dor., Public way, Richfield Street to 34 Speedwell Street			
from 95 North Margin Street to north				1 - 67, 2 - 68	15 2 4		
02113					3 02125		
North Mead Street, Chsn., Public wa Bunker Hill Street to 426 Medford St Odd				69 - 89, 70 - 90	15 2		
	5				4 3		
	1 02129			92 - 120, 99 - 119	02122 15		
Even	2 7				73		
	, 1 1				3 02122		
	02129			Norton Street, H.P., Public way, Readville Street to 1756 River Street.	from 99		
North Mead Street Court, Chsn., H from 6 North Mead Street to northwe	esterly. 2			1 - 21, 2 - 26	18 20		
	71				5		

Street	WdPrec Dist	PWD Zip	Street	Wd	Prec Dist PWD	Zip
	8			Nott Street, H.P., Private way, from opposite	87	
	02136			Fairmount Avenue to northeasterly.	18	
23 - 47, 28 - 46	18			Failmount Avenue to northeasterry.	13	
25 - 47, 28 - 40	18			5	8	
	5			02136	0	
	8			02150		
	02136			Nottingham Path, Bri., Public way, fron	n 7	
	02150			Leamington Road to 57 Nottinghill Road.		
Norway Park, H.P., Public way, from	69 Summit			Easterly side.	21	
Street to 70 Warren Avenue.	18				11	
	16				9	
5	8				4	
02136					135	
Norway Street, Rox., Public way, fro	m near and			Westerly side.	21	
opposite 36 Edgerly Road to 38					13	
Street.	4				9	
Sileet.	68				4	
	10			02	135	
02115	10			Nottingham Street, Dor., Public way, from	68	
02110				Bowdoin Avenue near Rosseter Street		
Norwell Street, Dor., Public way, fro	om opposite			opposite 37 Bullard Street.	14	
215 Talbot Avenue to 219 Washingto	n Street.			opposite 57 Buildra Street.	44	
1 - 153, 2 - 154	14				3	
	2			02121	5	
	4					
	3			Nottinghill Road, Bri., Public way, from		
	02121			junction of opposite 52 Blenford Road,		
167 - 227, 168 - 224	17			Colborne Road and 17 Melton Road to		
	1			junction of opposite 52 Blenford Road,	120	
	4			Colborne Road and 17 Melton Road.	0.1	
	3			1 - 59	21	
222 275 226 274	02124				13	
233 - 275, 236 - 274	17				9 4	
	3 4			02	135	
	4 7				21	
	02124			63 - 145, 2 - 104	11	
289 - 309, 294 - 310	17				9	
207 - 509, 274 - 510	5				4	
	4			02	135	
	7			02	155	
	02124			*Noyes Place, B.P., Private way, from 130 Sa	lem	
				Street to northwesterly.	3	
Norwood Street, Dor., from Conle				y.	41	
1022 William T. Morrissey Boulevar					1	
Public way, from Conley Street to	opposite 64			02113		
Tolman Street.	C 1					
Private way, from opposite 64 Tolm				Nubian Square, Rox., at the junction of Duc	lley	
1022 William T. Morrissey Boulevar				Street, Guild Row and Washington Street.		
2	10			9/12	7	
3	7			1/5	7	
02122				10		
Notre Dame Street, Rox., Public w	ay, from 15			02119		
Bragdon Street to 30 Dimock Street.	11					
-	46					
	10					



Street

Street	WdPrec	Dist PWD Zip	Street	Wd	Prec	Dist PWD	Zip
O Street, S.B., Public way, from 1794 C Road to between 861 and 881 East First				02130	2		
1 - 73, 2 - 74	6 7 2 5 02127			*O'Meara Court, Chsn., Private way, fro Medford Street to O'Reilly Way b Monument Street and Tufts Street. Odd			
75 - 167	6 8 2 5 02127				2 1 1 02129		
76 - 168	6 9 2 5 02127			Even	2 4 1 02129		
169 - 175, 170 - 176	02127 7 1 2 5 02127			O'Neil Place, Bri., Private way, from 44 W Street to southeasterly. 02135	Vinship 22 39 4		
*O Street Place, S.B., Private way, from 151 O Street to westerly.	6 82			 O'Neill Street, S.B. Note; see James O'Neill Street. *O'Reilly Way, Chsn., Private way, fit 	17		
02127 *O'Brien Court, Chsn., Private wa	5 y, from			O'Reilly Way, Chsh., Private Way, fi Polk Street to 10 Tufts Street. Note; there is a branch to O'Reilly Wa O'reilly Way Courts to 153 Bunker Hill S 1 - 47, 2 - 48	y, from street. 2		
Medford Street between Corey Str Decatur Street to southwesterly.	2 21 1				2 1 1 02129		
02129 O'Callaghan Way, S.B. Note; see Monsignor Dennis F. O'C Way.	allaghan			57 - 127, 58 - 128	2 4 1 1 02129		
O'Connell Road, Dor., Public way, a Valley Road to 992 Washington Street.	rom 15 17 43 7			*Oak Place, H.P., Private way, from 57 B Street to northwesterly.	usiness 18 19		
02124 O'Connell Way, B.P. Note; see William Cardinal O'Connell V	Vav.			5 02136 *Oak Road, W.R., Private way, from no	8		
O'Connor Way, S.B. Note; see Major Michael J. O'Connor W	-			opposite 50 Birch Road to 145 Cottage R			
O'Donnell Square, Dor. Note; see Monsignor John J. O'Donnell	Square.			6 02132 Oak Square, Bri., at the junction of E			
O'Donnell Terrace, Dor., Public wa opposite 321 Centre Street to approxima feet northwesterly.				Street, Faneuil Street and Washington Str 4/7/13			
	7			02135			
02122 O'Higgins Circle, Bri. Note; see Bernardo O'Higgins Circle.				Oak Square Avenue, Bri., Public way, fr Faneuil Street to 555 Washington Street.	22 79		
*O'Leary Way, W.R., Private way, from Street between Arborway and Forest Hill to northeasterly.	ls Street 11			02135 Oak Street, B.P., Public way, from Tyler S			
	86			860 Washington Street.	3 82		

Street	WdPrec	Dist PWD Zip	Street	Wd	Prec Dist PWD) Zip
02111	1			9 02135	4	
Oak Street, Chsn., Public way, from 383 Street to opposite 107 Russell Street.	Main 2 61 1			Oakland Street, Bri., Public way, from oppo 251 Faneuil Street to 445 Washington Street.		
02129	1			02135	7	
Oak Street, H.P., Public way, from 1280 Park Avenue to near 74 Maple Street.	Hyde 18 18			Oakland Street, Rox., Public way, from oppo 91 Thornton Street to 2691 Washington Stree Odd		
5 02136	8				5 7	
Oak Street West , B.P., Public way, from Tr Street at Shawmut Avenue to opposit Washington Street.				02 Even	10 119 11 2 7	
02116	-			02	10 119	
Oakcrest Road, H.P., Public way, fro Ralston Road at 126 Taunton Avenue to 797 River Street at 4 Tileston Street.	near 18 57			Oakley Street, Dor., Public way, from Bowdoin Street to 359 Geneva Avenue.	69 15 54 3	
02126	8			02124		
Oakdale Street, W.R., Public way, from Lamartine Street to approximately 58% southwest of Lawndale Terrace.				Oakman Street, Dor., Public way, from near a opposite 21 Taylor Street to 41 Walnut Street. 3 02122		
02130 *Oakdale Terrace, W.R., Private way, fro Oakdale Street to northwesterly.	2 om 19 19 66 2			 Oakmere Street, W.R., from 84 Northdale R to 320 Spring Street at 1436 Veterans of Fore Wars Parkway. Public way, from 320 Spring Street at 14 Veterans of Foreign Wars Parkway to oppo 95 Eastwood Circuit. 	eign 436	
02130 *Oak Hill Avenue, Dor., Private way, from West Selden Street to approximately 11 northwesterly.	n 197			 *Private way, from 95 Eastwood Circuit to Northdale Road. 6 02132 	84 20 16 6	
02126	24 7			Oakridge Street, Dor., Public way, from Gallivan Boulevard to 1130 Morton Street.	17	
Oakhurst Street, Dor., Public way, fro Boyden Street to opposite 6 Lyford Street.	m 18 14 10			3 02126	12 7	
4 02124	7			Oakton Avenue, Dor., Public way, from Adams Street to opposite 29 Plain Street.	676 16 93	
*Oakland Court, Dor., Private way, from Cummins Highway to northwesterly.	m 926 18 21			02122	7	
5 02126	8			*Oakview Avenue, Rox., Private way, from Marcella Street to northeasterly.	127 11 17	
*Oakland Park , Rox., Private way, fro Oakland Street to southwesterly.	om 16 11 27			02119	10	
02119	10			Oakview Terrace, W.R., Public way, from Centre Street to approximately 488 southeast of 11 Belmore Terrace.	feet 19	
*Oakland Place, Bri., Private way, fro					16 2	
Oakland Street to northeasterly.	22 10			02130		

Oakville Avenue, Rex. Private way, from 6 is James Street to antheasterly. 5 17 10 5 19 10 5 19 12 5 19 12 5 19 12 5 19 12 5 19 12 5 19 12 6 19 12 6 19 12 6 19 12 6 19 12 6 19 12 6 19 12 6 19 12 6 19 12 6 12 6 12 6 12 6 12 6 12 6 12 6 12 7 12 6 12 7 12 6 12 7 12 7 12 12 12 <th< th=""><th>Street</th><th>WdPrec</th><th>Dist PWD Zip</th><th>Street</th><th>Wd</th><th>Prec</th><th>Dist PWD</th><th>Zip</th></th<>	Street	WdPrec	Dist PWD Zip	Street	Wd	Prec	Dist PWD	Zip
		12 17			54 - 90	02127 6		
Oakwood Street, Dor., Public way, from 60 02127 *Oakwood Street, 112, Private way, from 15 $242 - 290, 279 - 289$ *Oakwood Street, 114, Private way, from 15 $291 - 515$ *Oakwood Street, 114, Private way, from 15 02127 *Oakwood Street, 114, Private way, from 15 02127 Ocean View Drive, Dor., Public way, from 17 02127 Ocean View Drive, Dor., Private way, from 16 33 Parmount Street, Dor., Public way, from 16 33 Parmount Street and opposite 821, Washington 33 Ottled A convert. 17 0124 7 Out Road, Dor., Public way, from 16 33 Parmount Street and opposite 821, Washington 33 Street to rear 21 Columbia Road at Michigan 33 Nerue. 43 02124 3 Out Road, Dor., Public way, from 4 Glenway 5 02121 3 Out Atantic Acennee, B.P., Public way, from 14 Meet us a remaining portion of Atlantic 2123 Out Calouy Areance Der., S.P., Public way, from 31 02121 3 Out Atantic Acennee, B.P., Public way, from 31 02121 3 Out Atantic Acennee, B.P., Public way, from 31 02123 11 Out Atantic Acennee, B.P., Public way, from 31 Norte be privation of Odd Colony Acenne fro	02119	10						
021247 $\begin{pmatrix} 2\\ 3\\ 0\\ 20127 \end{pmatrix}$ * Okkwood Street, IP, Private way, from 15 Princewod Street to 140 Wood Avenue.18 65 0127 $\begin{pmatrix} 0\\ 20127 \end{pmatrix}$ 021268 $\begin{pmatrix} 0\\ 20127 \end{pmatrix}$ Ocean Street, Dor, Public way, from 279 212 Admont Street to South Point Drive. 13 3 5 $\begin{pmatrix} 0\\ 2125 \end{pmatrix}$ Opcan Vew Drive, Dor, Private way, from 16 		17			242 - 290, 279 - 289	02127 7		
2014/2004 Street, 10.140 Wood Avenue. 18 02126 65 02126 02127 Ocean Street, Dor, Public way, from opposite 04 Calony Terrace, Dor, Public way, from 279 121 Ashmont Street to 55 Welles Avenue. 17 7 7 02124 02125 Ocean Street, Dor, Public way, from 10/10/10/10/10/10/10/10/10/10/10/10/10/1	02124	7				2		
8 ²		18			291 - 515	7 7		
Ocean Street, Dor., Public way, from opposite 121 Ashmont Street to 55 Welles Avenue. 17 42 3 Ocean View Drive, Dor., Private way, from Harbor Point Boulevard to South Point Drive. 33 3 5 20125 Orgen Street, Dor., Public way, from 16 	02126					5		
Ocean View Drive, Dor, Private way, from Harbor Point Boulevard to South Point Drive. 13 33 5Description0212533 5Oldfields Road, Dor, Public way, from 180 Columbia Road to Normandy Street between Geneva Avenue and Stanwood Street. Note; the portion of Oldfields Road, from No. 33 502125021250140212471402124714021247140212471402124714021247140212471402124714021210140212101402121141402121141402121141402121141402121141402121141402121141402121141402121141402121141402121141402121151404161205161206121290141614021291014151601515160161516017151601816170212916019151601416015160161516017 <t< td=""><td>121 Ashmont Street to 55 Welles Avenue.</td><td>17 94</td><td></td><td></td><td>Savin Hill Avenue to near 285 W</td><td>from 279 illiam T. 7</td><td></td><td></td></t<>	121 Ashmont Street to 55 Welles Avenue.	17 94			Savin Hill Avenue to near 285 W	from 279 illiam T. 7		
Old fields Road, Dor., Public way, from 180 Columbia Road to Normandy Street between Genera Avenue and Stanwood Street. Note; the portion of Oldfields Road, from No. 33 to Not; the portion of Oldfields Road, from No. 33 to Not; the portion of Oldfields Road, from No. 33 to Not; the portion of Oldfields Road, from No. 33 to Not; the portion of Oldfields Road, from No. 33 to Not; the portion of Oldfields Road, from No. 33 to Not; the portion of Oldfields Road, from No. 		fuero			02125	3		
02125 Note: the portion of Oldfields Road, from No. 0gden Street, Dor., Public way, from 16 17 7 14 9 17 02124 01d Barbo Street, S.B., Public way, from 1306 02124 01d Harbo Street, S.B., Public way, from 1306 02124 01d Harbo Street, S.B., Public way, from 1306 02121 3 02121 3 02121 3 02121 01d Ionsofteet, S.B., Public way, from 1306 02121 01d Ionsofteet, S.B., Public way, from 100 Note; this is a remaining portion of Atlantic 21 Avenue, at is original Jocation, before Atlantic 21 Avenue, at is original Jocation, before Atlantic 21 Vermo Street uoder Columbia Road 1 02129 1 02129 1 02129 1		ive. 13 33			Oldfields Road, Dor., Public way, fr Columbia Road to Normandy Street			
Tairmount Street and opposite 882 Washington Street to approximately 18 feet southeast of 179 Wilmington Avenue.pass through Street.14 M 43 7 02121 Old Harbor Street, S.B., Public way, from 1306 Columbia Road to 142 Dorchester Street. 7 02124 Old Harbor Street, S.B., Public way, from 1306 Columbia Road to 142 Dorchester Street. 7 34 33 02127 02121 34 	02125				Note; the portion of Oldfields Road,			
7Old Raod, Dor., Public way, from 4 Glenway Street to near 21 Columbia Road at Michigan Avenue. 42 02121 14 42 02121 14 42 02121 014 Atlantic Avenue, B.P., Public way, from 3 31 02121 014 Ironsides Way, Chan., Public way, from opposite 110 Medford Street to opposite 170 modeford Street. 2121 014 Atlantic Avenue, B.P., Public way, from Milk Street to 237 State Street. 211 015 Columbia Road, in "1971". 31 02129 016 Landing Way, Chan., Public way, from opposite 285 Dorchester Avenue to Mt. 02109 01229 016 Colony Avenue, Dor., S.B., Public way, from opposite 285 Dorchester Avenue to Mt. 02109 01229 016 Morton Street under Columbia Road.Note; this portion of 016 Colony Avenue, from a point approximately 175 feet north of Preble Street to Mt. Vernon Street under Columbia Road, is under the care, control and custody of the D.C.R. $1 - 267, 96 - 240$ 7 2 $2 - 48$ 02127 $2 - 48$ 6 14 02127 $2 - 48$ 6 14 02127 $2 - 48$ 12 14 02120 016 Steeper Street, S.B., Public way, from Norther Avenue to below Seaport Boulevard. Note; this is a remaining portion of Sleeper Street, at its original location, before Sleeper Street was relocated in "2012". 02127 $2 - 48$ 6 12 02210 <	Fairmount Street and opposite 882 Wash Street to approximately 18 feet southeast	ington of 179			pass through Street.	14 14		
02124Old Road, Dor., Public way, from 4 Glenway Street to near 21 Columbia Road at Michigan Avenue.142201d Road, Dor., Public way, from 4 Glenway Street to near 21 Columbia Road at Michigan Avenue.34 350212134 30212101d Ironsides Way, Chsn., Public way, from opposite 110 Medford Street.201d Atlantic Avenue, B.P., Public way, from Mik Street to 237 State Street.2101d Ironsides Way, Chsn., Public way, from opposite 110 Medford Street.201d Colony Avenue, at its original location, before Atlantic 						1200		
Street to load, box, robust way, from which gam Avenue.14 145 34 3021210102127 02121 34 302121 02121 34 302121 01 Atlantic Avenue, B.P., Public way, from Milk Street to 237 State Street. 21 2129 01 Atlantic Avenue, at its original location, before Atlantic Avenue was relocated, in "1971". 31 61 02109 61 120219 01 12129 $01d$ Colony Avenue, Dor., S.B., Public way, from opposite 285 Dorchester Avenue to Mt. Vernon Street under Columbia Road. 02129 $01d$ Colony Avenue, forn a point approximately 175 feet north of Preble Street to Mt. Vernon Street under Columbia Road, is under the care, control and custody of the D.C.R. 01 $1 - 267, 96 - 240$ 5 $1 - 267, 96 - 240$ $2 - 48$ 7 $2 - 48$ 02127 $1 - 267, 96 - 240$ $1 - 267, 96 - 240$ 02127 $2 - 48$ 02127 $1 - 267, 96 - 24071 - 267, 96 - 240021272 - 48021271 - 267, 96 - 24071 - 267, 96 - 240021272 - 4861 - 2210$						et. 7		
3Old Trainades Way, Chish, Frointe Way, Inform0212101d Atlantic Avenue, B.P., Public way, fromMilk Street to 237 State Street.2Note; this is a remaining portion of Atlantic21Avenue, at its original location, before Atlantic02129Avenue, at its original location, before Atlantic01d Landing Way, Chish., Public way, fromAvenue, at its original location, before Atlantic02129Old Colony Avenue, Dor., S.B., Public way, from opposite 285 Dorchester Avenue to Mt. Vernon Street under Columbia Road.02129Old Colony Avenue, from a point approximately 175 feet north of Preble Street to Mt. Vernon Street under Columbia Road, is under the care, control and custody of the D.C.R.01 - 267, 96 - 240702126021272 - 4862 - 48650212712122 - 486502127122 - 486502127122 - 48102127122 - 48610210	Street to near 21 Columbia Road at Mie	chigan			02127			
Old Atlantic Avenue, B.P., Public way, from Milk Street to 237 State Street. Note; this is a remaining portion of Atlantic Avenue was relocated, in "1971".21 1 02129Old Colony Avenue, in "1971".3 1Old Colony Avenue, Dor, S.B., Public way, from opposite 285 Dorchester Avenue to Mt. Vernon Street under Columbia Road. Note; the portion of Old Colony Avenue, from a point approximately 175 feet north of Preble Street to Mt. Vernon Street under Columbia Road, is under the care, control and custody of the D.C.R.01101 - 267, 96 - 2407 5 021277 2 - 4802 6 5 0210701Steeper Street, S.B., Public way, from Northern Avenue to below Seaport Boulevard. Note; this is a remaining portion of Sleeper Street at its original location, before Sleeper Street at its original location for Sleeper Street at its original location for Sleeper Street at its original location, before Sleeper Street at its original location,	02121				opposite 110 Medford Street to oppo	osite 170		
Avenue, as its original location, before Atlantic Avenue was relocated, in "1971".3611021091Old Colony Avenue, Dor., S.B., Public way, from opposite 285 Dorchester Avenue to Mt. Vernon Street under Columbia Road. Note; the portion of Old Colony Avenue, from a point approximately 175 feet north of Preble Street to Mt. Vernon Street under Columbia Road, is under the care, control and custody of the D.C.R. 1 - 267, 96 - 24001 - 267, 96 - 2407 5 5 2 2 - 48002127 2 - 4802 - 48102109002127 2 - 48102109002127 2 - 48102127 2 - 48102107 2 - 48102105 5 0221002105 5111 <td>Milk Street to 237 State Street.</td> <td></td> <td></td> <td></td> <td></td> <td>21</td> <td></td> <td></td>	Milk Street to 237 State Street.					21		
121021091Old Colony Avenue, Dor., S.B., Public way, from opposite 285 Dorchester Avenue to Mt. Vernon Street under Columbia Road.02129Note; the portion of Old Colony Avenue, from a point approximately 175 feet north of Preble Street to Mt. Vernon Street under Columbia Road, is under the care, control and custody of the D.C.R.01 Morton Street, Dor., Public way, from 1193 Morton Street to 31 River Street.1 - 267, 96 - 2407 2 5 2 401 Sleeper Street, S.B., Public way, from Northern Avenue to below Seaport Boulevard. Note; this is a remaining portion of Sleeper Street, at its original location, before Sleeper Street was relocated in "2012".2 - 486 1102120	Avenue, at its original location, before A	tlantic 3			Old Landing Way , Chsn., Public w opposite 74 Medford Street to 87	Medford		
Old Colony Avenue, Dor., S.B., Public way, from opposite 285 Dorchester Avenue to Mt. Vernon Street under Columbia Road. Note; the portion of Old Colony Avenue, from a 	02109	1				21		
from opposite 285 Dorchester Avenue to Mt. Vernon Street under Columbia Road. Note; the portion of Old Colony Avenue, from a point approximately 175 feet north of Preble Street to Mt. Vernon Street under Columbia Road, is under the care, control and custody of the D.C.R. 1 - 267, 96 - 240Old Morton Street, Dor., Public way, from 1193 Morton Street to 31 River Street. 14 3 021261 - 267, 96 - 2407 5 2 2 4Old Sleeper Street, S.B., Public way, from Northern Avenue to below Seaport Boulevard. Note; this is a remaining portion of Sleeper Street, at its original location, before Sleeper Street was relocated in "2012".2 - 486 1021205 02210		way,			02129	I		
the D.C.R.Old Sleeper Street, S.B., Public way, from Northern Avenue to below Seaport Boulevard.1 - 267, 96 - 24075Note; this is a remaining portion of Sleeper Street, at its original location, before Sleeper Street was relocated in "2012".2 - 486102210	from opposite 285 Dorchester Avenue to Vernon Street under Columbia Road. Note; the portion of Old Colony Avenue, point approximately 175 feet north of Street to Mt. Vernon Street under Col	from a Preble umbia			Morton Street to 31 River Street.	17 14		
2 - 48 6 5 1 02210	the D.C.R. 1 - 267, 96 - 240	7 5 2 5			Northern Avenue to below Seaport Bou Note; this is a remaining portion of Street, at its original location, before	levard. f Sleeper e Sleeper 6		
		6 1			02210			

Old Trail Road, W.S., them Playsed Road to 01 Note; this is a park road, within Facklin Park, this road, is under the care, control and estady of the City of Boxton Parks and Recretion 2 01 Department 10 2 02127 Octator Terrace, S.B., Private way, from 705 10 2 02125 0primers Oleander Street, Dzr., Public way, from 28 Rooks 87 02135 0prim Street, W.R., Public way, from 98 02135 02130 02135 02130 02135 02130 02135 02130 02135 02130 02135 02130 02136 02130 014 Orang Correct, W.R., Public way, from 98 10 94 10 94 10 94 10 94 10 94 10 94 10 94 10 94 10 94 10 94 10 94 10 94 10 94	Street	WdPrec	Dist PWD Zip	Street	Wd	Prec	Dist PWD	Zip
$ \begin{array}{cccccccccccccccccccccccccccccccccccc$	the Seaver Street entrance to Franklin Pa Note; this is a park road, within Frankl this road, is under the care, control and	rk. in Park, custody				02121 rom 705		
02125 Opera Place, Rox, Public way, from 337 Oleander Street, Dor, Public way, from 77 Alexander Street, No., Public way, from 337 Alexander Street, No., Public way, from 28 00 02125 02115 02135 02136 *Oire Read, Bri, Public way, from 28 Brooks 66 02135 02136 *Oire Street, Dis, Private way, from 28 Brooks 66 02135 02136 *Oire Street, Bri, Private way, from 28 Brooks 22 01315 02136 *Oire Street, Bri, Private way, from 94 02 02135 02136 010 494 22 02135 02136 010 59 222 02135 02136 010 59 222 02135 02130 010 50 22 02136 02131 1 - 49 3 1 - 49 3 1 - 49 3 1 - 49 3 1 - 49 3 1 - 49 3 1 - 49 3 1 - 50 0210		12				82		
Oleander Street, Dor, Public way, from 77 Alexander Street, to 72 Magnola Street, 13 13 02125 02115 02115 02130 02130 6 9 4 02130 6 9 4 02130 6 02135 02130 6 6 02135 02130 0 6 02135 72 - 196, 75 - 191 20 20 10 94 6 6 6 02135 72 - 196, 75 - 191 20 6 6 02136 72 - 196, 75 - 191 20 6 6 6 6 6 02136 72 - 196, 75 - 191 20 6	02125	2				227		
02125 Ophir Street, V.R., Public way, from 98 Oiva Road, Bri, Public way, from 28 Brooks 60 02135 11 *Oiva Road, Bri, Public way, from 23 Brooks 61 02135 02130 *Oive Street, UR, Public way, from 59 Washington Street, UR, Public way, from 59 Value Street, Dr, Private way, from 23 Brock 22 5 22 10 94 02135 22 10 94 02135 22 10 94 02135 22 10 94 02135 22 02135 22 02136 22 02137 22 02138 72 - 196, 75 - 191 02130 20 2 - 10 6 1 6 2 - 10 6 12 - 131 02100 12 - 131 6 12 - 131 6 12 - 131 6 12 - 131 6 13 6 14 02100	Oleander Street, Dor., Public way, f	13			Huntington Avenue to 122 St. Stephen S	treet. 4 87		
Oliva Road, Bri, Public way, from 28 Brooks Brookside Avenue to 3283 Washington Street. 11 9 4 66 9 4 66 9 4 67 *Olive Street, Bri, Private way, from 23 Brock 72 67 *Tote to approximately 263 feet northeasterly 22 67 10 94 67 02135 72 - 196, 75 - 191 20 10 94 66 02135 72 - 196, 75 - 191 20 02135 72 - 196, 75 - 191 20 02136 72 - 196, 75 - 191 20 02130 66 2131 02131 72 - 196, 75 - 191 20 1 - 49 3 66 2 - 10 6 2130 12 - 131 1 2 02130 12 - 131 2 02130 2 02130 02130 0 0 0130 0 0 0 0 0210 1 0 0	02125	3				rom 08		
$\begin{array}{cccccccccccccccccccccccccccccccccccc$	Oliva Road, Bri., Public way, from 28					Street. 11 66		
02135 orange Street , W.R., Public way, from 59 *Olive Street , Bri., Private way, from 23 Brock 22 10 94 02135 22 10 94 02135 22 010^{10} 94 02135 22 010^{10} 94 02135 22 010^{10} 94 02135 22 010^{10} 94 010^{10} 94 010^{10} 94 $1^{-4.9}$ 3 $1^{-1.4.9}$ 3 02110 2100 $2^{-10.1}$ 3 02110 2100 $12^{-1.31}$ 3 02110 02110 0100^{11} 02110 0100^{11} 02110 0100^{11} 02110^{11} 0100^{11} 02110^{11} 01000^{11} 02110^{11} 01000^{11} 02110^{11} 01000^{11} 02110^{11} 01000^{11} <td< td=""><td>-</td><td></td><td></td><td></td><td>02130</td><td>6</td><td></td><td></td></td<>	-				02130	6		
*Other Street, Br., Private way, from 23 Brock Street to approximately 263 feet northeasterly. 10 94 02135 0 02135 0 02135 0 02135 0 02135 0 0 0 0 1 1 4 4 0 0 1 1 4 0 0 1 1 1 4 0 0 1 1 1 4 0 1 1 1 4 0 1 1 1 4 0 1 1 1 4 0 1 1 1 4 0 1 1 1 4 1 1 4 1 1 1 4 1 1 1 1 1 1 1 1 1 1 1 1 1	02135				Orange Street, W.R., Public way, f			
$ \begin{array}{cccccccccccccccccccccccccccccccccccc$		sterly.				20 2		
02135 72 - 196, 75 - 191 20 Oliver Street, B.P., Public way, from opposite 3 6 Batterymarch Street and Pearl Street at Liberty 02131 1 - 49 3 02131 2 - 10 3 02130 2 - 10 3 02130 2 - 10 3 02130 12 - 131 3 02100 12 - 131 3 02140 010mstead Street, W.R., Public way, from 14 12 Forest Hills Street to 42 Peter Parler Raid 11 011 5 02140 011 5 02140 011 5 02146 02130 014 6 01mstead Street, W.R., Public way, from 14 57 Forest Hills Street to 42 Peter Parler Raid 11 67 - 100 15 1 6 2 1 -6 2 02130 012 6 011 2 02126 02130 1 6 02121 1 6 1 -6 2 </td <td>10</td> <td></td> <td></td> <td></td> <td></td> <td></td> <td></td> <td></td>	10							
Oliver Street, B.P. Public way, from opposite 440 Atlantic Avenue to Milk Street and Pearl Street at Liberty Square. $1 - 49$ $3 - 0 - 0 - 0 - 0 - 0 - 0 - 0 - 0 - 0 - $	02135				72 196 75 191			
440. Atlantic Avenue to Milk Street between Batterymarch Street and Pearl Street at Liberty Square. $3 \\ 02131$ 1 - 493 \\ 1 \\ 1 \\ 02110* Orchard Avenue, W.R., Private way, from between 1 Lennoco Road and 75 Orchardhill Road to approximately 178 feet southeasterly. 11 86 2 2 - 10 $3 \\ 02130$ 2 - 103 \\ 1 \\ 021100 212 - 1310 1 \\ 021100 1 012 - 1316 \\ 1 \\ 021100 1 1 021460 Imstead Street, W.R., Public way, from 14 Forest Hills Street to 42 Peter Parley Road. 11 5 2* Orchard Street, H.P., Private way, from 49 Taunton Avenue to near 15 Trelawey Street. 18 8 02126021300 140 2 201mstead Street, Dor, Public way, from 200 Bowdoin Street to 42 Peter Parley Road. 11 5 20 2 20213015 2 20 2 2011016 2 20 2 20213016 2 20 2 2011113, 112 - 12814 4111 - 133, 112 - 12814 4		opposite			72 - 190, 75 - 191	9		
$ \begin{array}{cccccccccccccccccccccccccccccccccccc$	440 Atlantic Avenue to Milk Street Batterymarch Street and Pearl Street at	between				6		
between 1 Lennoco Road and 75 Orchardhill Road to approximately 178 feet southeasterly. 11 86 2 - 10 6 1 2 - 131 6 1 2 - 131 6 1 2 - 131 6 1 2 - 131 6 1 2 - 131 6 1 2 - 131 6 1 0 Orchard Street, W.R., Public way, from 14 Forest Hills Street to 44 Peter Parley Road. 11 Forest Hills Street to 44 Peter Parley Road. 11 Forest Hills Street, bar, Public way, from 14 Forest Hills Street, bar, Public way, from 200 Bowdoin Street to 42 Rosseter Street. 1 - 63, 2 - 100 15 67 - 109 14 67 - 109 15 67 - 109 16 7 7 7 7 7 7 7 7 7 7 7 7 7 7 7 7 7 7					*Orchard Avenue, W.R. Private wa	w from		
$\begin{array}{cccccccccccccccccccccccccccccccccccc$		1 1			between 1 Lennoco Road and 75 Ord	chardhill sterly. 11		
$ \begin{array}{c} & & & & & & & & & & & & & & & & & & &$	2 - 10							
111 <th< td=""><td></td><td></td><td></td><td></td><td></td><td></td><td></td><td></td></th<>								
$ \begin{array}{c} 6 \\ 1 \\ 02110 \\ \hline \\ 01 \\ 02110 \\ \hline \\ 01 \\ 01 \\ 01 \\ 01 \\ 01 \\ 01 \\ $		1 02109			Road to the Boston and Brookline B	Boundary		
$\begin{array}{c} 1\\ 1\\ 02110\\ \end{array} \\ \begin{array}{c} 02146\\ \begin{array}{c} \\ \overset{\circ}{} \mathbf{Orchard Street, H.P., Private way, from 49}\\ \text{Taunton Avenue to near 15 Trelawney Street. 18}\\ \begin{array}{c} 65\\ 8\\ 02126\\ \end{array} \\ \begin{array}{c} 02130\\ \end{array} \\ \begin{array}{c} 01ey Street, Dor., Public way, from 200\\ Bowdoin Street to 42 Rosseter Street.\\ 1 - 63, 2 - 100\\ \end{array} \\ \begin{array}{c} 1\\ 1 - 63, 2 - 100\\ \end{array} \\ \begin{array}{c} 1\\ 2\\ 3\\ 02121\\ \end{array} \\ \begin{array}{c} 02126\\ \end{array} \\ \begin{array}{c} 0rchard Street, W.R., Public way, from 891\\ Centre Street to 122 Pond Street.\\ 0dd\\ \end{array} \\ \begin{array}{c} 19\\ 6\\ 2\\ 2\\ \end{array} \\ \begin{array}{c} 02130\\ \end{array} \\ \begin{array}{c} 02120\\ \end{array} \\ \end{array} \\ \begin{array}{c} 02120\\ \end{array} \\ \end{array} \\ \begin{array}{c} 02120\\ \end{array} \\ \end{array} $ \\ \begin{array}{c} 02120\\ \end{array} \\ \end{array}	12 - 131				9			
$\begin{array}{c} 02110 \\ \hline \label{eq:constraint} 02110 \\ \hline \label{eq:constraint} 02110 \\ \hline \label \mbox{Olmstead Street, W.R., Public way, from 14 \\ Forest Hills Street to 44 Peter Parley Road. 11 \\ 57 \\ 2 \\ 02130 \\ \hline \mbox{Olney Street, Dor., Public way, from 200 \\ Bowdoin Street to 42 Rosseter Street. 12 Pond Street, W.R., Public way, from 891 \\ Centre Street to 122 Pond Street. 0dd 19 \\ Centre Street to 122 Pond Street. 0dd 62 \\ 2 \\ 1 \\ 67 - 109 \\ 1 \\ 4 \\ 3 \\ 02121 \\ 111 - 133, 112 - 128 \\ 4 \\ \end{array}$						-		
Of instead street , W.K., Fublic way, from 14 65 Forest Hills Street to 44 Peter Parley Road. 11 57 2 02130 0 Olney Street , Dor., Public way, from 200 0 Bowdoin Street to 42 Rosseter Street. 1 1 - 63, 2 - 100 15 3 0 02121 8 67 - 109 14 4 9 67 - 109 14 6 2 02121 Even 11 - 133, 112 - 128 14 4 4		02110						
02130 Olney Street, Dor., Public way, from 200 Bowdoin Street to 42 Rosseter Street. 1 - 63, 2 - 100 15 02121 67 - 109 14 02121 111 - 133, 112 - 128 14 4 02130 Even 02121 111 - 133, 112 - 128 14 4 02130 Even 19 02130 Even 19 02130 Even 19 02130 Even 19 02130 Even 19 02130 Even 19 67 19 67 19 19 19 19 19 19 19 19 19 19		ad. 11				65		
Olney Street, Dor., Public way, from 200 Street, Dor., Public way, from 200 Bowdoin Street to 42 Rosseter Street. 15 1 - 63, 2 - 100 15 2 3 3 02121 67 - 109 14 02121 1 11 - 133, 112 - 128 14 4 4	02130	2				001		
1 - 63, 2 - 100 15 8 $1 - 63, 2 - 100$ 15 6 2 3 02130 02121 Even 19 $67 - 109$ 14 6 1 2 3 02121 100 100 $111 - 133, 112 - 128$ 14 4 4 4 54	Olney Street, Dor., Public way, fro	om 200			Centre Street to 122 Pond Street.			
$\begin{array}{cccccccccccccccccccccccccccccccccccc$		15				8		
$\begin{array}{cccccccccccccccccccccccccccccccccccc$								
$\begin{array}{cccccccccccccccccccccccccccccccccccc$		3			Even			
1 6 4 2 3 02130 02121 *Orchardale Street, Dor., Private way, from 58 111 - 133, 112 - 128 14 4 *Orchardale Street, Dor., Private way, from 58 4 *Street to northwesterly. 54	67 - 109				Even			
4 02130 02121 11 - 133, 112 - 128 14 4 4 Westville Street, Dor., Private way, from 58 Westville Street to northwesterly. 15	07 105	1						
02121 *Orchardale Street, Dor., Private way, from 58 111 - 133, 112 - 128 14 4 Westville Street to northwesterly. 54								
Westville Street to northwesterly. 15	111 122 112 120	02121			*Orchardale Street. Dor. Private way	from 58		
	111 - 133, 112 - 128	4				15		

Street	WdPrec	Dist PWD Zip	Street	Wd	Prec Dist PWD	Zip
00104	3				14	
02124	C			9 02146	4	
Orchardfield Street, Dor., Public way, 1386 Dorchester Avenue to 117 Freeport St	reet.			Orlando Street, Dor., from 114 Almont St	reet to	
6	15 33			southwest of Newcastle Street. Public way, from 114 Almont Street		
02122				approximately 617 feet southwesterly and an interval, from a point approximately 49	91 feet	
Orchardhill Road, W.R., Public way, Arborway at Morton Street to 1 Lennoco Re	oad.			northeast of 49 Messinger Street approximately 130 feet southwest of Messinger Street.		
8	11 62			Private way, from a point approximately 6 southwest of 114 Almont Street to a	17 feet point	
02130				approximately 491 feet northeast of Messinger Street and after an interval, f	of 49	
Orchard Park Street, Rox., Public way, fro Ambrose Street to 140 Eustis Street.	8			point approximately 130 feet southwest Messinger Street to southwest of New Street.	of 54	
	37 10			1 - 119, 2 - 120	18	
02119					3 5	
Ordway Place, B.P., Private way, from Pro Court to 347 Washington Street.	vince 3				7 02126	
	61			121 - 163, 130 - 170	18	
02108	1				21 5	
Organ Park Street, W.R., Public way, fro					7 02126	
Catherine Street to approximately 95 southeast of 67 Meyer Street.	feet 19			Orleans Street, E.B., Public way, fro		
6	12 10			Marginal Street to Porter Street between B Street and Frankfort Street.		
02131	10			1 - 75, 2 - 184	1	
Orient Avenue , E.B., Public way, from Fay Avenue near 255 Orient Avenue to 10 W Street.					3 1 9	
Odd	1			81 - 183	02128	
	14 1				2	
ſ	9)2128				1 9	
Even	1				02128	
	13 1 9			Ormond Street, Dor., Public way, fro Wellington Hill Street to 115 Wellingto Street.		
0	02128			1 - 165, 50 - 132	14 14	
*Oriole Drive, W.R., Private way, from F Lane to approximately 115 feet easterly.	alcon 14				4	
Lane to approximately 115 feet easterry.	94				7 02126	
02124	7			2 - 38	14 8	
Oriole Street, W.R., Public way, from opp	oosite				4	
19 Emmonsdale Road to 267 Park Street. 1 - 29	20				7 02126	
1-27	11			*Orne Street, Dor., Private way, from	n 596	
	6 6			Adams Street to 10 Auriga Street.	16	
2 - 78, 37 - 77	2132 20				73 7	
2 - 70, 57 - 77	14			02122		
	6 6			Ortiz Drive, B.P. Note; see David Ortiz Drive.		
0	02132				C	
Orkney Road, Bri., Public way, from Strathmore Road to 7 Sutherland Road.	n 42 21			*Orton-Marotta Way, S.B., Private way opposite 30 B Street to 174 D Street.	, trom	

Street	WdPrec	Dist PWD Zip	Street	Wd	Prec	Dist PWD	Zip
6 - 55, 66 - 90	6 1 2			Otis Street, B.P., Public way, from 64 Sum Street to 20 Winthrop Square at Winthrop I opposite 220 Devonshire Street.			
	5			. I I	61		
114 - 139, 162 - 187	02127 6			02110	1		
	2 2			Otisfield Street, Rox., Public way, from oppo 360 Blue Hill Avenue to 29 Gaston Street.	osite		
	5 02127			Odd	12		
Oscar Street, Rox., Public way, from 738	Parker				2 7		
Street to Terrace Street between Al					10		
Street and Gore Street.	10				121		
	58 10			Even	12 6		
02120					7		
Osceola Street, H.P., Public way, from 74	6 River			02	10 2121		
Street to approximately 80 feet southeas							
Belnel Road at the Neponset River Reser	vation.			Outlook Road, Dor., Public way, from 1 E Street and 52 Ormond Street to opposite			
5	58			Hillsboro Road.	14		
02126				4	14 7		
02126				4 02126	7		
*Osgood Court, Rox., Private way, from				Overland Street, B.P., Public way, from	99		
Washington Street to northwesterly.	9 57			Brookline Avenue to Maitland Street at Da			
	10			Ortiz Drive.	21		
02119					18 1		
*Osprey Way, W.R., Private way, from K	Lingbird			02215			
Road to approximately 146 feet south	neast of			*Overlook Road, W.R., Private way, from	180		
Sandpiper Lane.	14 94			Cottage Road to 47 Stimson Street.	20		
	7			6	15		
02124				6 02132	6		
Oswald Street, Rox., from 91 Calumet S 152 Parker Hill Avenue.				Owen Street, Dor., Public way, from 969 Mo Street to opposite 29 Tiverton Road.	rton 18		
Public way, from 91 Calumet Street to 99 Street.	Hillside			Control of the second s	14		
Private way, from 108 Hillside Street Parker Hill Avenue.	to 152			02126	7		
1 - 13, 2 - 14	10			Owencroft Road, Dor., Public way, from			
	3 8			Croftland Avenue to 252 Gallivan Boulevard			
	10				43 7		
17 Un 19 Un	02120			02124			
17 - Up, 18 - Up.	10 5 8			Oxford Place, B.P., Private way, from Harrison Avenue to opposite 24 Oxford Street			
	10			in the second	38		
	02120				21		
*Otis Place, B.P., Private way, from 49 E Street to opposite 165 Mt. Vernon Street.				02111			
Street to opposite 105 Mit. Verhon Street.	58			Oxford Street, B.P., Public way, from 58 Be			
	1			Street to 73 Essex Street.	3 82		
02108				00111	1		
*Otis Place, W.R., Private way, fr	om 15			02111			
Rosecliff Street to southwesterly.	18			Oyster Bay Road, Dor., Private way, from Oo View Drive to Ocean View Drive.			
5	10 6			view Drive to Ocean view Drive.	13 33		
02131				00105	3		
				02125			



Street	WdPrec	Dist PWD Zip	Street	Wd	Prec D	oist PWD	Zip
P Street, S.B., Public way, from ne Columbia Road to near 891 East First St	reet.			*Palermo Street, E.B., Private way, from A Avenue at the rear of 1181 Bennington Stre			
1 - 69	6 7			2 Lawn Avenue.	1		
	2			1	12 9		
	5			02128	,		
2 - 142, 73 - 157	02127 6			******	1.65		
2 112,75 157	9			*Palfrey Street, W.R., Private way, from Brown Avenue to 6 Rowe Street.	165		
	2			Brown Avenue to o Rowe Street.	10		
	5 02127			5	2		
				02131			
Pacific Street, S.B., Public way, from - Fourth Street to 14 Thomas Park. Odd	491 East 7			Palmer Street, Rox., Public way, from Harrison Avenue to opposite 2235 Washin	ngton		
	4			Street at 2 Warren Street.	8 47		
	2 5				10		
	5 02127			02119			
Even	7			*Pama Gardens, Bri., Private way, from	224		
	3 2			Foster Street to approximately 225 southeasterly.			
	5 02127				99		
				02135	4		
Packard Avenue, Dor., Public way, fr and opposite 81 Pleasant Hill Avenue							
Gregory Street.	17			Pappas Way, S.B., from 426 East First Stre 655 Summer Street.	et to		
	43			Note; this way, is under the care, contro	l and		
02124	7			custody of the M.P.A.	6		
	~.				42		
Page Street, Dor., Public way, from 105 Street to 80 McLellan Street.	Glenway 14			02127	5		
Street to 80 Wellenan Street.	64				. 10		
	3			Paragon Road, W.R., Public way, from Glenhaven Road to 39 Northdale Road.	n 18 20		
02121					16		
*Page Terrace, Dor., Private way, from	between			6	6		
2 and 18 Page Street to approximately				02132			
southeasterly.	14 64			*Paris Place, E.B., Private way, from 137	Paris		
	3			Street to southeasterly	1		
02121					41 9		
Page's Court, S.B., Private way, fr	om 255			02128	-		
Athens Street to southwesterly.	6			Paris Street, E.B., Public way, from	187		
	32 5			Bennington Street near 150 Putnam Street	et to		
02127	5			George R. Visconti Road and after an inte from near 97 Porter Street to 176 Sumner St			
Paine Street, W.R., Public way, from a	near 688			1 - 39, 2 - 40	1		
Canterbury Street to 347 Walk Hill Street					3 1		
	75 2				9		
02131	2			0	2128		
Paisley Park, Dor., Public way, from	near 27			41 - 153, 42 - 150	1		
Bourneside Street to 17 Upland Avenue.	16				4 1		
	13				9		
02124	7				2128		
	• • •			161 - 337, 166 - 322	1 5		
Palace Road, Rox., Public way, from Fenway to 177 Longwood Avenue.	om 280 4				1		
renway to 177 Longwood Avenue.	4 10				9		
8	10			0	2128		
02115				Parish Street, Dor., Public way, from W Street between Adams Street, East Street			

Street	WdPrec	Dist PWD Zip	Street	Wd	Prec Dist PWD	Zip
Church Street to approximately 208 southeasterly.	15			02130	6	
02122	43 3			Park Plaice, B.P., Public way, from Eliot St to 201 Stuart Street.	reet 5 12	
				02116	1	
				Park Plaza, B.P., Public way, from 50 Arling Street to 1 Charles Street South Street.	gton 5	
Park Drive, B.P., Public way, from opposite Boylston Street to between 100 and Mountfort Street.	120			02116	12 1	
Note; the portion of Park Drive, from Beacon Street to opposite 1209 Boylston S is under the care, control and custody of D.C.R.	treet,			Park Street, B.P., Public way, from near Beacon Street to 119 Tremont Street. 1 - 11, 2 - 8	22 3 6	
1 - 51	5 2 8			02	1 1 108	
0 161 - 169, 440 - 522	1 02215 21			The Boston Common.	5 3 8	
	1 8 1				1 2111	
497 - 519	02215 21 2			Park Street, Chsn., Public way, from 10 C Square to 12 Common Street.	2 11	
	8 1			02129	1	
C *Park Front Road, W.R., Private way, Peak Hill Road at 392 West Roxbury Parkw Weld Street at 368 West Roxbury Parkway.	vay to 20 66			Park Street, Dor., Public way, from 255 Freep Street to approximately 55 feet southwest of Norwell Street at the M.B.T.A. Railroad. 1 - 101, 2 - 96		
02132	6			02	7 122	
Park Lane, S.B., from D Street to Harbor	rview			98 - 198, 103 - 199	16 1	
Lane. Note; this lane, is under the care, contro custody of the M.P.A.				02	3 7 122	
02210	5			200 - 258, 201 - 265	$ \begin{array}{c} 16\\ 1\\ 3 \end{array} $	
Park Lane, W.R., Public way, from Park Footway to 489 Walnut Avenue.	Lane 11 57 2			02 293 - 297	7 124 17 2	
02130					3 7	
Park Lane Drive, W.R., Private way, from Baker Street to southwesterly.	n 502 20 17			02 272 - 428, 331 - 411	124 17	
6 02132	2				3 3 7	
Park Lane Footway, W.R., Public way, fro Park Lane to 28 Olmstead Street.	m 18 11 57 2			413 - 615	124 17 1 3	
02130				02	7 124	
*Park Place, W.R., Private way, from 8 M Street to southwesterly.	1yrtle 19 56			494 - 616	17 3 3	

Street	WdPrec	Dist PWD Zip	Street	Wd	Prec	Dist PWD	Zip
	7			601 - 619	10		
	02124				1 8		
Park Street, H.P., Public way, fro Arlington Street to 41 Westminster Stree	t. 18				10 02120		
5	14 8			631 - 765	10		
02136	0				2 8		
Park Street, W.R., Public way, fi	om 60				10		
Montview Street to 70 Robin Street. 1 - 125, 2 - 120	20			698 - 890, 767 - 841	02120 10		
1 - 125, 2 - 120	12				5		
	6 6				8 10		
122 250 140 224	02132			892 - 964, 921 - 925	02120 10		
133 - 259, 140 - 334	20 11			072 - 704, 721 - 725	10		
	6				6 10		
	6 02132				02130		
267 - 329	20 14			Parker Hill Avenue, Rox., Public way, f			
	6			Huntington Avenue to 813 Parker Street 1 - 81	t. 10		
	6 02132				8		
340 - 396, 349 - 397	20				8 10		
	10 6			2 - 126	02120 10		
	6			2 - 120	10		
Baul Stuast Blass D.D. Duivata way from	02132				8 10		
Park Street Place, B.P., Private way, from Street to northeasterly.	11 8 Park 3				02120		
	61 1			85 - 279, 130 - 280	10 5		
02108	1				8		
Park Terrace, W.R., Public way, from 2 Street to approximately 195 feet northeas					10 02120		
11	20 66			Parker Hill Terrace, Rox., Public way, Parker Hill Avenue to approximately			
	00			northwesterly.	10		
02132					56 10		
Parker Street, Chsn., Public way, free Cambridge Street to near 64 Perkins Street				02120			
	71			Parklawn Road, W.R., Public way between 123 and 137 Church Street			
02129	1			Veterans of Foreign Wars Parkway.	20		
*Parker Street, H.P., Private way, from	annasita			6	19 6		
46 Oakwood Street to 186 Wood Avenue				02132	Ũ		
	65 8			Parkman Drive, W.R.			
02136	0			Note; see Francis W. Parkman Drive.			
Parker Street, Rox., Public way, fr				*Parkman Place, Dor., Private way, Parkman Street to northwesterly.			
Bickford Street to 450 Huntington Avenu 419 - 579, 420 - 580	ie. 4			Parkman Street to northwesterly.	16 13		
	9			02122	7		
	7 10			Parkman Street, B.P., Public way, 1	from 18		
586 602	02115			Blossom Street to North Grove Street.	3		
586 - 692	9 4				58 1		
	7 10			02114			
	02120			Parkman Street, Dor., Public way, fro Dorchester Avenue to 44 Sturtevant Stre			

Street	WdPrec	Dist PWD Zip	Street	Wd	Prec	e Dist PWD	Zip
1 - 51, 2 - 54	16 1 3			*Parley Vale, W.R., Private way, from of 19 Parley Avenue to 46 Parley Avenue.	19		
	7				56 2		
65 - 81, 70 - 84	02122 16			02130	2		
	2 3 7 02122			Parmelee Street, B.P., Public way, fro Massachusetts Avenue to 115 Northa Street.			
*Parkside Drive, W.R., Private way, fro	om 30			02118	1		
Avon Street to approximately 180 feet not of 11 Furnival Road.				Parmenter Street, B.P., Public way, fro Hanover Street to 105 Salem Street.	om 266 3		
	6				31		
02130				02113	1		
Parkson Street, H.P., Public way, fro Clifford Street to opposite 1881 Hyde Avenue.	e Park 18			*Parrott Street, H.P., Private way, free Austin Street to 52 Summer Street.	18		
5 02136	20 8			5 02136	12 8		
Parkton Road, W.R., Public way, fro Perkins Street to 89 Perkins Street.	om 79 10 96			Parsons Street, Bri., Public way, from 372 Beacon Street to 419 Washington Street. 1 - 65, 2 - 30	2 North 22		
02130	2				3 9 4		
Park Vale Avenue, Bri., Public way, from Brighton Avenue to 15 Glenville Avenue.	21 59			36 - 52	02135 22 10		
02134	4				9		
Park View Street, Rox., Public way, from Hutchings Street to 84 Seaver Street. Odd	m 112 12			56 - 146, 73 - 159	4 02135 22 12		
Ouu	9 7 10				9 4 02135		
Even	02121 12 7			154 - 278, 175 - 277	22 11 9		
	7 10 02121				4 02135		
*Parkway, W.R., Private way, from American Legion Highway to southeasterl				*Partridge Place, Rox., Private way, fro Dudley Street to southwesterly.	om 433 8 57 3		
	7			02119			
02124 Parkwood Terrace, W.R., Public way, fro				Partridge Street , W.R., Public way, from Grange Street to opposite 38 Maplewood			
Jamaicaway to 55 Parkton Road.	10 96			19	20 66		
02130	2			02132			
*Parley Avenue, W.R., Private way, from Centre Street to opposite 68 Rockview Street				Pasadena Road, Dor., Public way, from 53 Hill Avenue to 72 Columbia Road.	34 Blue 14 34 3		
02120	2			02121	5		
02130				Patten Street, W.R., Public way, from 15 Street to 176 Hyde Park Avenue.	Bourne		

Street	WdPrec	Dist PWD Zip	Street	Wd	Prec Dist PWD
1 - 71, 2 - 80	19 7			northeasterly.	20 66
	6 2			02132	6
75 - 81	02130 19 12 6 2 02130			Paul Revere Mall , B.P., bounded by C Street, Hanover Street, Tileston Street and Street.	
Patterson Street, Dor., Public way, fro	om near			02113	
309 Gallivan Boulevard to approximat feet southeast of 10 Brookvale Street.				Paul Sullivan Way , B.P., Public way, fro Albany Street to 450 Harrison Avenue.	3 72
3 02124	7			02118	1
Patterson Way , S.B., Public way, from a 244 East Eighth Street to opposite 2 Colony Avenue.				Paxton Street, Dor., Public way, from 93 Hill Avenue to near 332 Harvard Street. Odd	9 Blue 14 9 4
02127	5				7 02124
Paul Place, B.P., Public way, from 120 Street to Millicent Way and to oppose Shawmut Avenue.				Even	14 11 4 7
02118	1				02124
 Paula Road, Dor., from 45 Clearwater 1 approximately 370 feet northeasterly. Public way, from 45 Clearwater D approximately 200 feet northeasterly. 				*Payne Street, Dor., Private way, fro Houghton Street to easterly.	om 54 16 53 7
 *Private way, from the end of the public approximately 170 feet northeasterly. 3 	way to 17 14 7			02122 Payson Avenue, Dor., Public way, fro Glendale Street to 33 Hancock Street.	15 13
02126	·			02125	3
Paulding Street, Rox., Public way, from Street to approximately 189 feet southwe 3 10				*Payson Place, Chsn., Private way, from Street to southeasterly.	9 Elm. 2 51 1
02119				02129	1
Paul Gore Street, W.R., Public way, fr Centre Street to 155 Lamartine Street. 1 - 117, 2 - 114	19 1			Payson Road, W.R., Public way, fro Hackensack Road to the Boston and Bro Boundary Line.	ookline 20 66
	6 2			02167	6
120 - 152, 127 - 153	02130 19 4			Peabody Circle, W.R. Note; see Robert S. Peabody Circle.	
	6 2 02130			*Peabody Place, W.R., Private way, fro Lamartine Street to northwesterly.	m 217 19 46
*Paul Gore Terrace, W.R., Private way, Paul Gore Street to northeasterly.	19			02130	2
02130	16 2			Peabody Square, Dor., at the juncti Ashmont Street, Dorchester Avenue and Avenue.	
Paulman Circle, W.R., Public way, f Church Street to approximately 2					94

Zip

Street	WdPrec	Dist PWD Zip	Street	Wd	Prec Dist PWD Zip
	7			Odd	3
02124					7
Peaceable Street, Bri., Public way, fro	om 24				2 1
Academy Hill Road to 29 Winship Street.	22				02118
	39 4			Even	9
02135	·				$\frac{1}{2}$
Peacevale Road, Dor., Public way, from	n 116				1
Norfolk Street to approximately 793	3 feet				02118
southeasterly.	17 84			*Pelham Terrace, B.P., Private w	av, from
	7			Pelham Street to northeasterly.	3
02124					72 1
Peak Hill Road, W.R., Public way, from op				02118	1
58 Cerdan Avenue to 392 West Ro	oxbury 20			Pelton Street, W.R., Public way, from	258 Park
Parkway at Park Front Road.	66			Street to 651 West Roxbury Parkway.	200 1 411
	6			1 - 17, 2 - 44	20
02131					11 6
Pearl Street, B.P., Public way, from opposite					6
Atlantic Avenue to opposite 100 Milk Stre	et. 3 61			21 - 43	02132 20
	1			21 - 43	10
02110					6
Pearl Street, Chsn., Public way, from 105	5 High				6 02132
Street to 296 Medford Street. 1 - 105, 22 - 104	2			Pembroke Street, B.P., Public way,	
···)	5			Columbus Square at Warren Avenue	
	1			Tremont Street.	
	02129			82 -130, 85 - 133	4 3
2 - 18	2				2
	6 1				1 02118
	1			135 - 141	4
	02129				4
Pearl Street, Dor., Public way, from	1051				2 1
Dorchester Avenue to 48 Pleasant Street. Odd	13				02118
	8			Pender Street, W.R., Public way, from	opposite
	3			110 Dent Street to 548 La Grange Stree	
	02125			Odd	20 12
Even	13 9				6
	3				6 02132
	3			Even	20
	02125				13 6
Pearl Street Place, Chsn., Private way, fr	om 90 2				6
Pearl Street to northwesterly.	51				02132
	1			Penfield Street, W.R., Public way, from	
02129				119 Belgrade Avenue to 75 Birch Stree	t. 20 25
Peirson Street, Rox., Public way, from A Street between Pompeii Street and Ru					6
Street to 953 Massachusetts Avenue.	8 8			02131	
	67				
02119	10			Penhallow Street, Dor., Public way,	from 11
Pelham Street, B.P., Public way, from	n 347			Mather Street to 115 Melville Avenue.	
Shawmut Avenue to 1421 Washington Street				Odd	17
-					6 4

Street	WdPrec	Dist PWD Zip	Street	Wd	Prec Dist PWD) Zip
	7			1 - 199, 2 - 198	20	
-	02124				13	
Even	16 3				6 6	
	3				02132	
	7			200 - 320, 201 - 325	20	
	02124				17 6	
Peninsula Place, Dor., Private way, fro Point Boulevard to North Point Drive.					6	
Point Boulevard to North Point Drive.	13 33				02132	
	3			Perkins Avenue, H.P., Public way, from		
02125				87 Child Street to 1369 River Street.	18 12	
Penniman Street, Bri., Public way,				5	8	
Braintree Street to 100 Hano Street.	22 29			02136		
	4			*Perkins Square, W.R., Private way,	from 111	
02146				Perkins Street to approximately		
Peoples Baptist Place, B.P., Public v				northwesterly.	10	
830 Tremont Street to approximately southeasterly.	y 90 feet 9				96 2	
souncasterry.	37			02130	_	
	1			Perkins Street, Chsn., Public way, from	m Clinton	
02118				Place at the M.B.T.A. Railroad to the	ne Boston	
Pequot Street, Rox., Public way,				and Somerville Boundary Line.	2 71	
Calumet Street to opposite 19 Wait Stree Odd	eet. 10				1	
	4			02129		
	8 10			Perkins Street, Rox., W.R., Public v		
	02120			between 397 and 401 Centre Stree Boston and Brookline Boundary Line.	et to the	
Even	10			Note: the portion of Perkins Street, fro	m Francis	
	3 8			Parkman Drive to the Jamaicaway, is		
	10			care, control and custody of the D.C.R. 1 - 199	. 10	
	02120				9	
*Perabo Terrace, W.R., Private way,	from 205				6 2	
Park Street to southwesterly.	20				02130	
6	11 6			2 - 320, 205 - 399	19	
02132	Ū.				3 6	
Percival Place, E.B., Private way, f	from 106				2	
Orleans Street to northwesterly.	1			220 400	02130	
	31 9			330 - 400	19 2	
02128					6	
Percival Street, Dor., Public way, from	near 309				2 02130	
Bowdoin Street to approximately	251 feet					
southeast of 14 Marie Street at Ronan F 1 - 39, 2 - 44	Park. 15			Perrin Street, Rox., Public way, Moreland Street to opposite 37 Waverly		
1 - 39, 2 - 44	3				12	
	3			4 10	7	
	3 02122			02119		
41 - 49, 46 - 68	15			Perry Street, B.P., Public way, from opp	posite 490	
	9 3			Harrison Avenue to 1226 Washington S	Street. 3	
	3				72	
	02122			02118	1	
Perham Street, W.R., Public way, 1				Pershing Road, W.R., Public way,	from 475	
Veterans of Foreign Wars Parl				Centre Street to opposite 35 Pond View		
approximately 323 feet southeast of Street at the M.B.T.A. Railroad.	24 IVOFY			2	19	
				3	62	

Street	WdPrec	Dist PWD Zip	Street	Wd	Prec Dist PWD
02130				Peverell Street, Dor., Public way, from Salcombe Street to 31 Sawyer Avenue.	13
Perth Street, Dor., Public way, from 60	Fayston				93
Street to 173 Quincy Street.	13			02125	3
	17				
02121	3			Pheasant Street, W.R., Public way, from 4 Washington Street to approximately 100 northwest of 27 Bobolink Street.	
Perthshire Road, Bri., Public way, fr Dunboy Street to 53 Matchett Street.				6 02132	6
1 - 47, 2 - 48	22 7 9			Philbrick Street, W.R., Public way, f opposite 54 Jewett Street to 7 Neponset Aver	
51 - 95, 54 - 96	4 02135 22			7	18 56
51 - 75, 54 - 76	13			02131	
	9				
	4 02135			*Philip Street, Dor., Private way, from 21 Ta Street to southeasterly.	16 10
Peterborough Street, B.P., Public way opposite 15 Park Drive to 235 Park Drive				3 02122	7
1 - 99, 2 - 100	5 2 8			*Phillips Court, B.P., Private way, from Phillips Street to southeasterly.	70 5 48
105 - 137, 106 - 134	1 02215 21			02114	1
	1 9 1			*Phillips Place, Dor., Private way, from Dudley Street to northeasterly.	748 7 10
	02215			7	3
Peter Parley Road, W.R., Public way, fr Walnut Avenue to 3252 Washington Street				02125	
Odd	11 7			Phillips Square, B.P., at the junction of Chat Street, Essex Street and Harrison Avenue.	11ncy 3 82
	6 2				1
	02130			02111	
Even	11 5 7			Phillips Street, B.P., Public way, from 23 Ir Street to 79 West Cedar Street.	ving 5 48
	2 02130			02114	1
Peters Street, S.B., Public way, from 7 Seventh Street to 713 East Sixth Street.	6 82			Phipps Street, Chsn., Public way, from 238 N Street to the Phipps Street Burial Gro opposite 79 Lawrence Street.	
02127	5			00100	11 1
*Petrel Street, W.R., Private way, fro	m 100			02129	
Maplewood Street to approximately 2 southwesterly.				Pickering Avenue, Rox., Public way, from Walnut Avenue to approximately 234 southeasterly.	feet 12 37
02132				02119	10
*Pevear Place, Rox., Private way, fro Dudley Street to southwest of 23 Warren				 *Pie Alley, B.P., Private way, from Court Sq at 20 City Hall Avenue to near 227 Washing Street. 	
10	/				61
02119				02108	1

Zip

Street	WdPrec	Dist PWD Zip	Street	Wd	Prec	e Dist PWD	Zip
Piedmont Street, B.P., Public way, from Arlington Street to 79 Broadway.	n 100 5 12			1 - 89, 2 - 26	20 19 6		
02116	1				6 02132		
Pierce Avenue, Dor., from 664 Adams Str approximately 260 feet northeast of 45				32 - 80	20 7		
Street. Public way, from 664 Adams Street to 44 Street.					6 6 02132		
*Private way, from 45 Plain Stree approximately 260 feet northeasterly. 1 - 105, 2 - 70	et to			Piers Park Lane, E.B., Private way, fro Pier Drive to Lewis Street. Note; this lane, is under the care, cont			
1 - 105, 2 - 70	9			custody of the M.P.A.	1		
	3				31 9		
80 - 120, 109 - 119	7 02122 16			02128			
	10 3			*Pilgrim Place, Dor., Private way, fr Richfield Street to northeasterly.	om 20 15 13		
	7 02122				3		
				02125			
Pierce Square, Dor., at the junction of A Street, Dorchester Avenue and Wash: Street.				Pilgrim Road, Rox., Public way, fro Brookline Avenue at the rear of 100 River Short Street and after an interval, fro	rway to		
13/14	37			Longwood Avenue to 1 Deaconess Road.	4		
02124				8 02215	10 10		
Pierce Street, H.P., Public way, from Arlington Street to 60 Fairmount Avenue.	n 28			Pilsudski Way, S.B. Note; see General Jozef Pilsudski Way.			
1 - 49, 2 - 96	18 13 5			Pinckney Street, B.P., Public way, Embankment Road between Mt. Vernor and Revere Street to 10 Joy Street.			
	8 02136			1 - 65, 2 - 86	5 3		
61 - 127, 100 - 130	18 15				8 1		
	5 8			(7.100	02114		
	02136			67 - 109	5 4		
Pier 4 Boulevard, S.B., from 390 Con Street to approximately 250 feet northe					8 1		
Northern Avenue.				88 - 120, 111 - 145	02114 5		
Public way, from 390 Congress Street to No Avenue.				00 - 120, 111 - 145	5 8		
*Private way, from Northern Avenu approximately 250 feet northeasterly.	e to 6				1 02114		
approximately 200 reet normeasterly.	12				02114		
02210	5			*Pine Avenue, H.P., Private way, from 34 Road to 72 West Milton Street.	18		
Pier Pont Road, W.R., from Playstead Ro the Walnut entrance to Franklin Park. Note; this is a park road, within Franklin this road is under the care control and co	Park,			5 02136	20 8		
this road, is under the care, control and cu of the City of Boston Parks and Recr Department.	eation 12			*Pine Road, W.R., Private way, from 19 Road to opposite 141 Dana Road.	20		
	77			6	15 6		
02132	6			02167	Ŭ		
Pierpont Road, W.R., Public way, from Church Street to opposite 78 Manthorne Ro				Pine Street, B.P., Public way, from 237 H Avenue to 900 Washington Street.	larrison 3		

Street	WdPrec	Dist PWD Zip	Street	Wd	Prec Dist PWD	Zip
	82 1			3 02126	7	
02111				*Pine Tree Lane, H.P., Private way, from	- 7	
*Pine Street, Chsn., Private way, from Mo Way to opposite 20 Vine Street.	2			Maple Leaf Drive to approximately 180 northeasterly.	feet 18	
02129	21 1			5 02136	19 8	
Pine Street, H.P., Public way, from 1286 Park Avenue to 53 Maple Street.	Hyde 18 18			Pinewood Street, H.P., Public way, from Birchcroft Road to 43 Taunton Avenue.	79 18 65	
5 02136	8			02126	8	
*Pinecliff Road, W.R., Private way, from Washington Street to approximately 578 northwesterly.				*Ping On Street, B.P., Private way, from Beach Street to 83 Essex Street.	68 3 82 1	
02132	6			02111		
Pinedale Road, W.R., from 1048 Cante Street to 46 Grew Avenue.	-			Pingree Street, H.P., Public way, from 6 D Avenue to 1283 Hyde Park Avenue.	18 18	
Public way, from 1048 Canterbury Stre approximately 650 feet southwesterly.				5 02136	8	
*Private way, from the end of the public w 46 Grew Avenue.	ay to 18 85 8			Pitsmoor Road, W.R., Public way, from Wyvern Street to approximately 212 northeasterly at the Stony Brook.	feet 19	
02131	0			6	12 2	
Pinefield Lane, H.P., Public way, from	n 14			02131		
Pinefield Road to 64 West Milton Street.	18 20 8			Plain Street, Dor., Public way, from Chickatawbut Street to opposite 106 Pic Avenue.		
02136				Odd	16	
Pinefield Road, H.P., Public way, from ne Pine Avenue to approximately 190 northwest of Pinefield Lane.				02	10 3 7 122	
5 02136	8			Even	16 9 3	
Pinehurst Street, W.R., Public way, from Belgrade Avenue to 132 Durnell Avenue.	n 82			02	7 122	
Odd Even	20 3 6 2131 20			Plainfield Street , W.R., Public way, from Williams Street to approximately 207 southwest of 55 Brookley Road.	111 feet 11 86 2	
Even	2			02130		
C	5 6 2131			Planet Street, W.R., Private way, from 11 Gr Avenue to southwesterly.	18 95	
Pine Lodge Road, W.R., Public way, from 4 Theresa Avenue to approximately 388 northeasterly.				02130	8	
6 02132	14 6			*Plant Court, Rox., Private way, from Bickf Street to Horan Way.	ford 10 66 10	
Pine Ridge Road, Dor., Public way, from Gallivan Boulevard to 1060 Morton Street.	n 53 17			02130		
	12			*Platt Road, Bri., Private way, from opposite Mt. Vernon Street to approximately 181		

Street	WdPrec	Dist PWD Zip	Street	Wd	Pre	e Dist PWD	Zip
southwesterly.	22 99			86 - 166	13 4		
02135	4				3 3		
Playstead Road, Dor., Public way, fro Savin Hill Avenue to near 44 Springdale	Street.			137 - 161	02125 13 6		
10	13 33				3		
02125					02125		
Playstead Road, W.R., from Pierpont Roa Walnut entrance to Franklin Park. Note; this is a park road, within Frankl this road, is under the care, control and of the City of Boston Parks and Re Department.	in Park, custody			Pleasant Street, H.P., Public way, fr Beacon Street to 855 Metropolitan Avenu 5 02136 * Pleasant Street Court, Chsn., Privat from opposite 42 Pleasant Street	e. 18 16 3 ee way, eet to		
02130	5			southeasterly.	2 31		
*Pleasant Avenue, W.R., Private way, the Westmount Avenue to southeasterly.	20			02129	1		
6 02132	13 6			Pleasantdale Road, W.R., Public way, fro Centre Street to 116 Stimson Street.	20 15		
Pleasant Street, Chsn., Public way, from 2				6 02132	6		
Street and 37 Monument Square to betw and 102 Main Street. 1 - 17, 2 - 14	2 1 1 1 02129			Pleasant Hill Avenue, Dor., Public way 119 Gallivan Boulevard to 1184 Morton S Odd	y, from Street. 17 12 3 7		
18 - 60, 21 - 53	2 3 1 02129			Even	02126 17 4 3 7 02126		
Pleasant Street, Dor., Public way, from a 252 East Cottage Street to 218 Hancock Street Hancock St				Pleasant Hill Terrace, Dor., Public way, f Pleasant Hill Avenue to approximately 1 northeasterly.			
1 - 57	13			02126			
2 - 8	6 3 02125 13			Pleasanton Street, Rox., Public way, fro Homestead Street to 173 Ruthven Street. 02121	om 152 12 97 10		
	7 3 3 02125			Pleasant Valley Circle, W.R., Public wa 434 West Roxbury Parkway to approx	imately		
10 - 50	13 8 3			450 feet southeasterly. 02132	20 66 6		
	3			Pleasantview Street, H.P., W.R., from	m 400		
52 - 82, 65 - 129	02125 13 9 3 02125			Cummins Highway to southwest of Roanoke Road. Public way, from 499 Cummins High- opposite 104 Roanoke Road. Private way, from 104 Roanoke Ro	of 104 way to		
	02125			southwesterly.	/au 10		

Street	WdPrec	Dist PWD Zip	Street	Wd	Prec	Dist PWD	Zip
1 - 131, 124 - 130	18			Odd	20		
,	8				13		
	5 8				6 6		
	02131			02	132		
2 - 120	18			Even	20		
	6 5				5 6		
	8				6		
	02131			02	132		
*Plover Street, W.R., Private way, from 1	93 St			Pompeii Street, Rox., Public way, from	32		
Theresa Avenue to approximately 32:				Allerton Street to 931 Massachusetts Avenue			
southwesterly.	• •				67 10		
Odd	20 5			02119	10		
	6			Ponce Way, Rox., Public way, from	39		
	6			McGreevey Way to 126 Ward Street.	10		
Even	02132 20				18		
Even	10			02120	10		
	6				-:4-		
	6 02132			Pond Circle, W.R., Public way, from oppo 230 Pond Street to 233 Pond Street.	19		
					26		
*Plummer Place, S.B., Private way,				02120	2		
opposite 30 Middle Street to northwesterly	r. 7 52			02130			
	5			*Pond Road, W.R., Private way, from Co			
02127				Road at the rear of 51 Chestnut Road to oppo			
Plympton Street, B.P., Public way, from	n near			26 Oak Road.	20 15		
535 Albany Street to 650 Harrison Avenue				6	2		
	12 1			02132			
02118	1			Pond Street, Dor., Public way, from	755		
Polk Street, Chsn., Public way, from 191 E	Bunker			Columbia Road to 252 East Cottage Street. 1 - 21, 2 - 10	7		
Hill Street to 240 Medford Street.	2			1 - 21, 2 - 10	9		
	41 1				2		
02129	1			02	3 125		
Pomeroy Street, Bri., from 15 Gordon St	reet to			24 - 34	13		
northwest of 44 Saunders Street.					7		
Public way, from 15 Gordon Street	to 45				3 3		
Saunders Street.				02	125		
*Private way, from 44 Saunders Stree northwesterly.	21			Pond Street, H.P., Public way, from 17 High	and		
northwesterry.	69			Street to 66 Williams Avenue.			
02124	4			Odd	18 17		
02134					4		
Pomfret Street , W.R., Public way, from Corey Street to 142 Maple Street.	n 199				8		
Odd	20			Even 02	136 18		
	20				16		
	6 6				5		
	02132			02	8 136		
Even	20						
	18 6			Pond Street, W.R., Public way, from 605 Ce Street to the Boston and Brookline Bound			
	6			Line.	-		
	02132			1 - 61, 2 - 100	19		
Pomona Avenue, W.R., Public way, fro	om 29				5 6		
Chesbrough Road to 60 Sanborn Avenue.					2		
				02	130		

Street	WdPrec	Dist PWD Zip	Street	Wd	Prec	Dist PWD	Zip
110 - 122	19				6		
	8				02131		
	6			181 - 423, 370 - 478	18		
	2 02130				9 5		
150 - 200	19				6		
	9				02131		
	6			480 - 660	18		
	2				22		
215 - 479, 230 - 500	02130 19				5 6		
215 479,250 500	2				02131		
	6			505 - 659	18		
	2				11		
	02130				5 6		
Pond Street Place, B.P., Private way, fr	om 113				02131		
Endicott Street to northeasterly.	3						
	41 1			Port Lane, S.B., from Congress Street t Lane Way.	o Silver		
02113	1			Note; this lane, is under the care, con	trol and		
	117			custody of the M.P.A.	6		
Pond View Avenue, W.R., Public way, fr Perkins Street to 66 Pershing Road.	om 116 19			-	12		
renkins street to oo renshing Road.	36			02210	5		
	2			02210			
02130							
Pontiac Street, Rox., Public way, fi	om 67						
Hillside Street to 1542 Tremont Street.							
1 - 75, 2 - 32	10						
	3 8						
	8 10						
	02120						
36 - 58	10						
	5						
	8 10						
	02120						
Pope's Hill Street, Dor., Public way, fro				Porter Street, E.B., from opposite 6 Ber	nington		
Neponset Avenue to opposite 855 Wil				Street at Central Square to the			
Morrissey Boulevard.				International Airport.	-		
Odd	16			Public way, from opposite 6 Bennington	Street at		
	7			Central Square to approximately 2 southeast of 167 Cottage Street.	10 feet		
	3			Private way, from a point approximately	210 feet		
	02122			southeast of 167 Cottage Street to the			
Even	16			International Airport.			
	5			Note; the portion of Porter Street, from Street to London Street, is under the			
	3 7			control and custody of the MassDOT.	ic care,		
	02122			1 - 119	1		
Derder Street WD Deblie men from 72					4		
Poplar Street, W.R., Public way, from 73 Street to 411 West Street.	2 South				1 9		
1 - 43, 2 - 28	20				02128		
	2			2 - 64	1		
	5				6		
	6 02131				1		
63 - 177, 425 - 503	18				9 02128		
	10			70 - 244	1		
	5				5		
	6				1		
76 - 360	02131 19				9 02128		
/0 500	19				02128		
	5						

Street	WdPrec	Dist PWD Zip	Street	Wd	Prec Dist PWD	Zip
151 - 243	1 2			Powell Street, W.R., from 34 Miami Terrace to Summer Street.) 3	
	1 9			Public way, from 3 Summer Street to opposite Cass Street.	29	
	02128			*Private way, from 29 Cass Street to 34 Mia	mi	
From Orleans Street to Logan Interna Airport.	ational				20	
import.	1				56 6	
	1			02132	0	
	9 02128			Powellton Road, Dor., Public way, from	93	
				Columbia Road to opposite 14 Glenarm Street		
Porter Street, W.R., Public way, from Amory Street to 13 Bismarck Street.	n 234 11				14	
Thirdly Successor 15 Distinuous Succes	66			6	43	
02130	2			02121		
				*Power House Street, S.B., Private way, from	n 1	
*Porter Terrace, W.R., Private way,				K Street to 779 Summer Street.	6	
opposite 108 Mt. Vernon Street to approxime 267 feet northeasterly.	mately 20				52	
207 feet normeasterry.	12			02127	5	
6	6					
02132				Power's Court, B.P., Public way, from betwee 14 and 20 Hanover Avenue to 378 North Stree		
Portina Road, Bri., Public way, from 1 Ch				Note; this street, is a public footway only.	3	
Terrace to opposite 37 Wiltshire Road.	22 99				11	
	4			02109	1	
02135					a.at	
Portland Street, B.P., Public way, fro				Poydras Street, H.P., from near 750 River Structure at 2 Belnel Road to southwesterly.	set	
Causeway Street to Merrimac Street oppor New Chardon Street.				Public way, from near 750 River Street at		
New Chardon Street.	3 61			Belnel Road to approximately 114 for	eet	
	1			southwest of Neponset Field Lane. Private way, from the end of the public way	to	
02114				southwesterly.	18	
Port Norfolk Street, Dor., Public way, fr					55	
Ericsson Street to 66 Redfield Street.	16 10			02126	8	
3	7				to.	
02122				Prairie Street, Dor., from 234 Almont Street Elene Street.	10	
Portsmouth Street, Bri., Public way, fro	om 58			Public way, from 234 Almont Street to	18	
Lincoln Street to 27 Waverly Street.	22			Wabash Street.		
	59 4			*Private way, from 18 Wabash Street to Ele Street.	ene 18	
02135	·				35	
Post Office Square, B.P., at the juncti	on of				7	
Congress Street, Milk Street, Pearl Stre				02126		
Water Street.	3			Prang Street, Rox.		
	61 1			Note; see Louis Prang Street.		
02109				Pratt Street, Bri., Public way, from 40 Ashfo		
Potomac Street, W.R., Public way, from	n 234				21 49	
Vermont Street to approximately 222	2 feet				4	
southeast of 11 Jennett Avenue.	20 12			02134		
6	6			Preble Street, S.B., Public way, from 5	98	
02132				Dorchester Avenue and near 390 Dorches	ter	
Potosi Street, Dor., Public way, from 18 M	/It. Ida			Street at Andrew Square to 313 Old Colo Avenue at Vinton Street.	ny 7	
Road to 25 Percival Street.	15				62	
	33 3				5	
02122	3			02127		
				Prentiss Street, Rox., Public way, from oppos 619 Parker Street to near 1199 Tremont Street		
				1		

Street	WdPrec	Dist PWD Zip	Street	Wd	Prec Dist PWD
	94				13
	7			9	4
10 02120				02135	
_				President Road, W.R., Public way, from	
*Presby Place, Rox., Private way, from				Buchanan Road to 141 Weld Street.	20 66
Winthrop Street to northeasterly.	8 77				6
	10			02131	
02119				*President Terrace, Bri., Private way, fi	
*Prescott Court, E.B., Private way, fro	m 93			between 41 and 47 Gardner Street	
Prescott Street to southwesterly.	1			approximately 80 feet southeasterly.	21 49
1	10 9				4
02128				02134	
*Prescott Place, Bri., Private way, fro	um 5			Preston Road, W.R., Public way, from 20 Cha	
Appian Way to northwesterly.	22			Avenue to 26 Westmount Avenue.	20 13
	29			6	6
02134	4			02132	
Prescott Street, Chsn., Public way, from	a tha			Price Road, Bri., Public way, from 83 Gleny	
junction of Devens Street and Harvard Str				Avenue to 27 Long Avenue.	21 79
5 Washington Street.	2				4
	11 1			02134	
02129				Priesing Street, Rox., Public way, from	
Prescott Street, E.B., Public way, from bet				Chestnut Avenue to 30 Mozart Street.	10 76
350 and 364 Bremen Street to opposite 250	5 East				2
Eagle Street. 1 - 37, 2 - 38	1			02130	
1 01,2 00	9			Primrose Street, W.R., Public way, from	
	1 9			Fairview Street to 95 Walter Street.	20 45
	02128				6
39 - 279, 40 - 284	1			02131	
	10 1			Primus Avenue, B.P., Private way, from	
	9			Phillips Street to southeasterly.	5 48
(02128				1
Prescott Street, H.P., from near 175 W	olcott			02114	
Square to southwest of 17 Millstone Road. Public way, from near 175 Wolcott Squa	re to			Prince Street, B.P., Public way, from Causeway Street and 600 Commercial Street	
opposite 17 Millstone Road.				1 Garden Court Street and 5 North Square.	<i>i</i> 10
*Private way, from opposite 17 Millstone				1 - 167, 2 - 68	3
to southwesterly.	18 20				3 1
5	8				1
02136				02 72 - 166	2113 3
Prescott Street, Rox., Public way, from				72 - 100	4
Dubois Street to 198 Eustis Street.	8 37				1
	10			02	1
02119				Prince Street, W.R., Public way, from 891 Ce	
Prescott Street Avenue, Chsn., Private way,				Street at Arborway to opposite 333 Per	
21 Prescott Street to 67 Rutherford Avenue	2			Street.	10
	1			1 - 99, 2 - 100	19 9
02129					6
Presentation Road, Bri., Public way, from				02	2 130
Washington Street to approximately 162 northeast of Bellamy Street.	feet 22			114 - 270, 115 - 265	19
2					2

Zip


Street	WdPrec	Dist PWD Zip	Street	Wd	Prec Dist PWD Zip
	6 2			5 02136	8
Princeton Place, E.B., Private way, f	02130 from 233			Prospect Street, Chsn., Public wa Lowney Way between Mt. Vernon S	
Princeton Street to southeasterly.	1 10			Tremont Street to 19 Tremont Street. 1 - 21	2
1	9			1 - 21	2
02128					1
Princeton Street, E.B., Public way, from Square between near 434 Chelsea Street East Eagle Street to 269 Meridian Street	t and 370			2 - 42	02129 2 3
1 - 189	1 6				1
	1				1 02129
	9			23 - 31	2
2 - 132	02128				4
2 102	7				1
	1 9				02129
	02128			Prospect Street, H.P., Public way, f	from 149
142 - 376	1			Milton Avenue to opposite 133	Williams
	9 1			Avenue.	18 16
	9			5	8
201 275	02128			02136	
201 - 375	1 10			*Prospect Terrace, Chsn., Private way	t from 11
	1			Prospect Street to northeasterly.	2
	9 02128				21 1
Deterille Deed Det from 76 Cheer				02129	1
 Priscilla Road, Bri., from 76 Chest Avenue to 33 Blenford Road and 75 Wa Road. Public way, from 76 Chestnut Hill A 	llingford			Providence Street, B.P., Public was Arlington Street between Boylston Stree James Avenue to 211 Berkeley Street.	
approximately 487 feet southeasterly.					12
*Private way, from 33 Blenford Roa				02116	1
Wallingford Road.	21 13			Providence Street, H.P., from 1249 H	ude Park
9	4			Avenue to 445 Metropolitan Avenue.	yuc Taik
02135 Proctor Street, Rox., Public way, fr				Public way, from 5 Westminster 3 approximately 410 feet southwest Arlington Street.	
Massachusetts Avenue to opposite 155 Avenue.	NOTIOIK 8			*Private way, from 1249 Hyde Park Av	venue to a
02119	67 3			point approximately 410 feet southwe Arlington Street and after an interva Westminster Street to 445 Metropolitan	est of 158 l, from 2
Prospect Avenue, W.R., Public way, f Brown Avenue to 131 Sycamore Street.				1 - 49, 2 - 48	18 13
-	10				5 8
5 02131	2				02136
	c 24			56 - 350, 57 - 249	18 14
Prospect Circle, H.P., Public way, Prospect Street to approximately					5
southeasterly.	18				8
5	16 8				02136
02136				Province Court, B.P., Public way, from Place near 347 Washington Street to 26 Street.	
*Prospect Park, H.P., Private way, f				Succe.	61
Warren Avenue to approximately a northeasterly.	325 feet 18			00100	1
······································	16			02108	

Street	WdPrec	Dist PWD Zip	Street	Wd	Prec Dist PWD	Zip
Province Street, B.P., Public way, fr Bromfield Street to 30 School Street.	rom 29 3			02115	1	
Bronneld Street to 50 School Street.	61			Public Alley No. 415, B.P., Public way, fro	om 4	
02108	1			Gloucester Street to 14 Hereford Street.	5	
Public Alley No. 101, B.P., Public wa	v. from				98 1	
Cross Street between Commercial Street and Fulton Street to Richmond Street between				02115		
Commercial Street and Fulton Street.	3			Public Alley No. 416, B.P. , Public way, fro Fairfield Street to 3 Gloucester Street.		
	11 1			Fairfield Street to 5 Gloucester Street.	5 88	
02113	-			02115	1	
Public Alley No. 102, B.P., Public wa Creek Square at the rear of 88 Blackstor				Public Alley No. 417, B.P., Public way, fro	om 5	
to Marshall Street.	3			Exeter Street to 8 Fairfield Street.	5 88	
	61 1				1	
02108				02116		
Public Alley No. 301, B.P., Public way, Pinckney Street to 70 River Street.	from 92 5 58			Public Alley No. 418, B.P., Public way, from Dartmouth Street to opposite 5 Exeter Street.		
	1			02116	1	
02114				Public Alley No. 419, B.P., Public way, from	274	
Public Alley No. 303, B.P., Public way, Pinckney Street to approximately (Clarendon Street to 321 Dartmouth Street.	5	
southeasterly, 72 feet northeasterly and	74 feet				78 1	
southwesterly.	5 38			02116		
02114	1			Public Alley No. 420, B.P., Public way, from		
Public Alley No. 401, B.P., Public way,	from 8			Berkeley Street to 279 Clarendon Street.	5 68	
Garrison Street to St. Botolph Street at H	Iarcourt			02116	1	
Street.	4 22			Public Alley No. 421, B.P., Public way, fro	um 3	
02116	1			Arlington Street to 301 Berkeley Street.	5	
	From 12				68 1	
Public Alley No. 402, B.P., Public way, Garrison Street to 261 West Newton Stree				02116		
	22 1			Public Alley No. 422, B.P., Public way, from		
02116	1			Arlington Street to 299 Berkeley Street.	5 68	
Public Alley No. 403, B.P., Public way,				02116	1	
Cumberland Street to 258 West Newton Street				Public Alley No. 423, B.P., Public way, from	282	
	71			Berkeley Street to 263 Clarendon Street.	5	
02116					68 1	
Public Alley No. 404, B.P., Public way,	from 1			02116		
Cumberland Street to Public Alley No. 4	05. 4 57			Public Alley No. 424, B.P., Public way, from		
	1			Clarendon Street to 303 Dartmouth Street.	5 68	
02116				02116	1	
Public Alley No. 405, B.P., Public way, from 2 Huntington Avenue to 203 St. Botolph Street.				Public Alley No. 425, B.P., Public way, from	312	
	57			Dartmouth Street to 18 Exeter Street.	5	
02115	1				78 1	
Public Alley No. 414, B.P., Public way,	from 11			02116		
Hereford Street to opposite 27 Massa	chusetts			Public Alley No. 426, B.P., Public way, from		
Avenue.	5 98			Exeter Street to 20 Fairfield Street.	5 88	

Street	WdPrec	Dist PWD Zip	Street	Wd	Prec Dist PWD	Zip
02116	1			02116	1	
Public Alley No. 427, B.P., Public way, fr Fairfield Street to 15 Gloucester Street.	5 88			Public Alley No. 439, B.P., Public way, from 2 Clarendon Street to 265 Dartmouth Street.	5 78	
02115	1			02116	1	
Public Alley No. 428, B.P., Public way, from Gloucester Street to 32 Hereford Street.	m 14 5 98 1			Public Alley No. 440, B.P., Public way, from 2 Dartmouth Street to 28 Exeter Street.	270 5 78 1	
02115	•			02116		
Public Alley No. 429, B.P., Public way, from Hereford Street to 60 Massachusetts Avenue				Public Alley No. 441, B.P., Public way, from Exeter Street to opposite 41 Fairfield Street.	33 5 88 1	
02115				02116		
Public Alley No. 430, B.P., Public way, from Hereford Street to 90 Massachusetts Avenue				Public Alley No. 442, B.P., Public way, from Fairfield Street to 49 Gloucester Street.	41 5 88 1	
02115				02116		
Public Alley No. 431, B.P., Public way, from Gloucester Street to 46 Hereford Street.	n 30 5 98 1			Public Alley No. 443, B.P., Public way, from Gloucester Street to 66 Hereford Street.	46 5 98 1	
02115				02115	•	
Public Alley No. 432, B.P., Public way, from Fairfield Street to 29 Gloucester Street.	m 29 5 88 1			Public Alley No. 444, B.P., Public way, fr Hereford Street between Boylston Street a Newbury Street to approximately 370 f southwesterly.	and	
02115					98 1	
Public Alley No. 433, B.P., Public way, from Exeter Street to 30 Fairfield Street.	m 25 5 88			02115 Public Alley No. 502, B.P., Public way, fr		
02116	1			Private Alley No. 501 to Public Alley No. 503 Note; this alley, runs parallel with and betwee Concord Square and Rutland Square.	3.	
Public Alley No. 434, B.P., Public way, from Dartmouth Street to 26 Exeter Street.				02118	47 1	
02116 Public Alley No. 435, B.P., Public way, from Clarendon Street to 283 Dartmouth Street.	-			Public Alley No. 503, B.P., Public way, from Concord Square to 52 Rutland Square.	4 47	
Chichaon Street to 205 Darthouth Street.	78			02118	1	
02116 Public Alley No. 436, B.P., Public way, from	1 1 260			Public Alley No. 539, B.P., Public way, from Braddock Park to 195 West Newton Street	12 . 4 32	
Berkeley Street to 233 Clarendon Street.	5 68 1			02116	1	
02116 Public Alley No. 437, B.P., Public way, from Arlington Street to 255 Parkelay Street	m 15			Public Alley No. 542, B.P., Public way, from Braddock Park to 10 Holyoke Street.	n 5 4 32	
Arlington Street to 255 Berkeley Street.	5 68			02116	1	
02116 Public Alley No. 438, B.P., Public way, from	1 m 19			Public Alley No. 543, B.P., Public way, from Holyoke Street to 208 West Canton Street.	4	
Arlington Street to 229 Berkeley Street.	5 68			02116	22 1	

Street	WdPrec	Dist PWD Zip	Street	Wd	Prec Dist PWD	Zip
Public Alley No. 701, B.P., Public way, from Shawmut Avenue to 584 Tremont Street.	m 327 3			237 Northampton Street.	9 37	
Shawmut Avenue to 304 Tremont Succi.	72 1				10	
02118	1			Public Alley No. 804, B.P., Public way, from 2	00	
Public Alley No. 705, B.P., Public way, from Shawmut Avenue to 512 Tremont Street.	3 72			Northampton Street to 224 Northampton Street		
02118	1			02118		
Public Alley No. 706, B.P., Public way, Newland Street between West Concord and Worcester Street to approximately 55	Street			Public Alley No. 807, Rox., Public way, fr 103 Hemenway Street to Private Alley N 807A at the rear of 133 Hemenway Street.		
northwesterly. Note; this alley, runs parallel with and be West Concord Street and Worcester Street.	tween 9				78 10	
West Concord Street and Wereester Street.	27			Public Alley No. 809, Rox., Public way, from	69	
02118	1			Gainsborough Street to 4 Symphony Road.	4 87	
Public Alley No. 710, B.P., Public way, opposite 28 East Brookline Street to 36					10	
Newton Street.	8 22 1			Public Alley No. 810, Rox., Public way, fro Public Alley No. 809 to Public Alley No. 811.	4	
02118					87 10	
Public Alley No. 714, B.P., Public way, fre East Springfield Street to Public Alley No.				02115		
Lust optimization officer to rubbe rubby rio.	82 21			5 5 1 5	11 4 87	
02118					10	
Public Alley No. 715, B.P., Public way, from				Public Alley No. 818, Rox., Public way, fro)m	
Massachusetts Avenue to Public Alley No.	716. 82 21			Public Alley No. 819 to 23 St. Stephen Street.	4 78	
02118				02115	10	
Public Alley No. 716, B.P., Public way, from Harrison Avenue between East Springfield Street and Massachusetts Avenue to Public					4 78	
Alley No. 715.	8 22			02115	10	
02118	1			Public Alley No. 820, Rox., Public way, fro 250 Huntington Avenue to 241 St. Botol		
Public Alley No. 718, B.P., Public way, free East Springfield Street to 1 Worcester Squares	ure. 8				4 87 10	
	22 1			02115		
02118 Public Alley No. 719, B.P., Public way, fro	m 811			Public Alley No. 821, Rox., Public way, fro Public Alley No. 820 to Public Alley No. 822.		
Harrison Avenue to Public Alley No. 718.	8 22				87 10	
02118	1			Public Alley No. 822, Rox., Public way, fro	om	
Public Alley No. 801, Rox., Public way, fr Gainsborough Street to opposite 23 St. St Street.				Public Alley No. 821 to 241 St. Botolph Street		
	87 10			10 02115		
02115	10			Public Alley No. 823, Rox., Public way, fro		
Public Alley No. 802, Rox., Public way, opposite 112 Camden Street to opposite op				238 St. Botolph Street to approximately 222 for southeasterly.	eet 4	

Street	WdPrec	Dist PWD Zip	Street	Wd	Prec	e Dist PWD	Zip
	87				12		
02115	10			02210	5		
Public Alley No. 901, Rox., Public way, fr Hemenway Street to 65 Hemenway Street				Purchase Street, B.P., Public way, from Federal Street at Summer Street to opposite High Street at the John F. Fitzgerald Express Surface Road.	200		
02115					61 1		
Public Alley No. 903, Rox., Public way, fi Edgerly Road to Haviland Street be Edgerly Road and Massachusetts Avenue.	etween 4 68			02110 Puritan Avenue, Dor., Public way, from opp 30 Richfield Street to approximately 255	osite		
02115	10			southwest of Wilrose Street. 1 - 17	15		
Public Alley No. 905, B.P., Public way, fro Marlborough Street to 51 Massac Avenue.				0	1 3 3 2121		
Note; there is a branch to Public Alley N from its bend to approximately 13: southwesterly.				2 - 12	15 2 4 3		
00115	10			0.	3 2121		
02115	450			19 - 29, 20 - 30	14 1		
Public Alley No. 908, B.P., Public way, fro Marlborough Street to 29 Massac Avenue.				0.	4 3 2121		
00115	1			Putnam Avenue, B.P., Private way, from	135		
02115 Public Alley No. 909, Rox., Public way, Hemenway Street to 141 Massachusetts A Note; there is a branch to Public Alley N from Haviland Terrace to Haviland Street.	venue. o. 909,			Charles Street to 78 West Cedar Street. 02120 *Putnam Place, Rox., Private way,			
02115	1			Malcolm X Boulevard at Roxbury Street t Putnam Street.	o 15 9		
Public Alley No. 1001 , Rox., Public way 68 Louis Prang Street to approximately 2 southwesterly.				02119	57 10		
8 02115	10 10			Putnam Square, E.B., at the junction of Put Street, Trenton Street and White Street.	tnam 1 81 9		
Public Alley No. 2001 , E.B., Public way 132 Marginal Street to 137 Webster Street				02128 Putnam Street, Chsn., Public way, from	-		
02128	9			Common Street to the MassDOT Highway.	2 11		
*Pulaski, Avenue, S.B., Private way, fro Athens Street to 317 West Third Street.	m 356 6 42 5			0212 Putnam Street, E.B., Public way, from betw 312 and 322 Bremen Street to 187 Co			
02127	3			Street. 1 - 75	1		
Pulaski Skyway, S.B., Dor. Note; see General Casimir Pulaski Skywa	у.			1-75	8 1 9		
Pulaski Square, S.B. Note; see General Casimir Pulaski Square				0. 2 - 114, 105 - 113	9 2128 1		
Pump Station Road, S.B., from the M.P.A. Road to 494 Summer Street. Note; this road, is under the care, contr custody of the M.P.A.					9 1 9 2128		
				1			





Street	WdPrec	Dist PWD Zip	Street	Wd	Prec Dist PWD
*Quail Street, W.R., Private way, from op 140 St. Theresa Avenue to southwesterly.	posite 20 56 6			81 - 209, 86 - 170	7 10 02121 13
02132	0				1 7
Quaker Lane, B.P., Public way, from Congress Street to opposite 45 Devon Street and from 21 Congress Street to 29 Street.	nshire State 3 61			174 - 264	3 02121 13 4 7 3
02109	1				02121
Quarley Road, W.R., Public way, from Wyvern Street to approximately 303 northeasterly at the Stony Brook.	feet 19 12			211 - 291	14 1 4 3 02121
6 02131	2			266 - 372, 303 - 401	15
Queen Street, Dor., Public way, from ne Claymont Terrace to 155 King Street.	ar 18 16 53 7			374 - 500	1 3 02125 15
02122					4 3
Queensberry Street, B.P., Public way, fro Park Drive to 211 Park Drive. 1 - 85, 2 - 88	m 41 5 2 8 10			403 - 497	3 02125 15 3 3
92 - 114, 93 - 111	10)2215 21 1 8 10)2215			Quinn Way, W.R., Public way, from 199 Street to approximately 550 feet sout and northeasterly.	
*Quincefield Place, Dor., Private way, fr Quincefield Street to southwesterly.	7			02132 Quint Avenue, Bri., Public way, f	
7 02125	10 3			Brighton Avenue to 39 Glenville Avenu 1 - 61	
Quincefield Street, Dor., Public way, fro Humphreys Street to opposite 15 Wen Street.					9 4 02134
7 02125	10 3			2 - 78	21 5 9 4
*Quincy Court, B.P., Private way, from North Street to southeasterly.	n 185 3 11			63 - 75	02134 21 7
02113	1				9 4 02134
*Quincy Place, Rox., Private way, fro Quincy Street to southwesterly.	12 67			*Radcliffe Road, Bri., Private way, Quint Avenue to northwesterly. Odd	
02121	10				6
Quincy Street, Rox., Dor., Public way, from Bowdoin Street to 434 Warren Street.	n 316				9 4 02134
1 - 75, 2 - 76	12 6			Even	21 7

Street	WdPrec	Dist PWD Zip	Street	Wd	Prec	Dist PWD	Zip
	9 4			Raldne Road, H.P., Public way, from opposite Stonehill Road to West Boundary Road.	18		
Radcliffe Road, Dor., H.P., Public wa				5 02136	19 8		
Greenfield Road to 43 Tileston Street 1 - 101, 2 - 72	18 6 5			Raleigh Street, B.P., Public way, from B Street between Charlesgate West and Deerf Street to 632 Beacon Street.	ield 5		
76 - 100	8 02126 18			8 02215	10 1		
	5 5 8 02126			Ralston Road, Dor., H.P., Public way, from Greenfield Road to 67 Oakcrest Road oppo 126 Taunton Avenue.	site 18		
Radcliffe Street, Dor., Public way Carmen Street to 95 Harvard Street.	14			02126	55 8		
02121	24 3			Ralwood Road, H.P., Public way, from oppo 24 Ralston Road to 27 Ranley Road.	osite 18 55		
Radford Lane, Dor., from 29 Carrur the M.B.T.A. Railroad. Public way, from 29 Carruth Street to				02126	8		
Bushnell Street. *Private way, from 69 Bushnell St M.B.T.A. Railroad.				Rambler Road, W.R., Public way, from 1 Centre Street to approximately 581 northwesterly.	051 feet 19 26		
	8 3 7			02130	6		
*Radford Place, H.P., Private way,	02124			Ramsdell Avenue, H.P., W.R., Public way, fi opposite 687 Hyde Park Avenue to opposite Navarre Street.			
River Street to approximately southeasterly.				02131	85 8		
5 02136	8			Ramsey Street, Dor., Public way, from Dudley Street to opposite 7 Hamlet Street.	7		
Radnor Road, Bri., Public way, from Street to opposite 64 Kirkwood Stree	t. 22 99			7 02125	10 3		
02135	4			*Rand Place, Rox., Private way, from 38 R Street to northeasterly.	and 13 17		
*Railroad Avenue, H.P., Private way Pierce Street and 1 Riverside Squa Arlington Street and Metropolitan	re opposite Avenue to			02125	3		
southeasterly. 5 02136	18 15 8			Rand Street, Rox., Public way, from betwee and 18 Brookford Street to 21 Julian Street.	en 9 13 17 3		
Railroad Street, W.R., Public way, fro 28 Corey Street to approximately northeasterly.				02125 *Randlett Place, Rox., Private way, from			
6 02132	18 6			Brookford Street to southeasterly.	13 47 3		
Rainier Road, Dor., H.P., Public wa	v, from 66			02125			
Greenfield Road to opposite 27 Ralw	2 ·			Randolph Street, B.P., Public way, from Albany Street to 518 Harrison Avenue.	439 3 72		
02126				02118	1		
Rainsford Island, Boston Harbor.	1						
	-			1			

Street	WdPrec	Dist PWD Zip	Street	Wd	Prec	Dist PWD	Zip
Ranelegh Road, Bri., Public way, fro					47		
Hobart Street to 29 Riverview Road.	22 19			02120	10		
02135	4			*Readfield Place, Dor., Private way, from	47		
Range Road, Dor., Public way, from op	-			West Cottage Street to northeasterly.	8 57		
2020 Dorchester Avenue to 40 Mercier Av	enue. 17			02125	3		
4	37			02125 Reading Street, Rox., Public way, from	100		
02124				Hampden Street, Rox., Public way, from Hampden Street to 39 Island Street.	8		
Rangeley Street, Dor., Public way, from					37 10		
Gallivan Boulevard to 10 Milton Street.	16 11			02119	10		
3 02124	7			Readville Street, H.P., Public way, from 1			
Ranley Road, Dor., H.P., Public way, fro	vm 78			River Street at Neponset Valley Parkway to West Milton Street.			
Greenfield Road to 11 Ralwood Road.	18			1 - 59, 2 - 51	18 19		
	55 8				5 8		
02126					8 136		
Ransom Road, Bri., Public way, fro Claymoss Road to 15 Colborne Road.	m 18 21			58 - 170, 69 - 173	18 20		
-	11				5 8		
9 02135	4			02	136		
Raven Street, Dor., Public way, from 39 Cr	escent			Realton Road, W.R., Public way, from 366 W			
Avenue to approximately 449 feet southwe	sterly. 13			Street to Willowdean Avenue at 8 Parkla Road.	awn 20		
7	33			6	19 6		
02125				02132	0		
Ravenna Road, W.R., Public way, fro				Rector Road, Dor., from 633 River Street to M.B.T.A. Railroad.	the		
Cerdan Avenue to 224 Weld Street.	20 66 6			Public way, from 633 River Street to Hollingsworth Street.	119		
02131	0			*Private way, from 119 Hollingsworth Stree	t to		
Rawson Street, S.B., Public way, from 96 H				the M.B.T.A. Railroad. Note; the private portion of Rector Road, 1	runs		
Street to approximately 300 feet southeaste	erly. 78			parallel, with Greenfield Road Footway to	the		
	25			M.B.T.A. Railroad. Odd	18		
02125					4 4		
Rawston Road, W.R., Public way, from op				00	8		
31 Ethel Street to 165 Metropolitan Avenu	10			Even	126 18		
5 02131	6				5 5		
Raymond Street, Bri., Public way, from	n 269			02	8 126		
Everett Street to 144 Franklin Street.	22 29			Reddy Avenue, H.P., Public way, from 917 R			
	4			Street to approximately 192 feet northwes	t of		
02134				Frazer Street at the Wesley G. Ross Playgrou 1 - 89, 2 - 90	nd. 18		
Raynes Road, H.P., Public way, from 8 Pr Street to approximately 220 feet southeaste					15 5		
16	18 58				8		
	50			02 97 - 149, 98 - 150	136 18		
02136 Bauman Cinala Day, Public way for					8 5		
Raynor Circle, Rox., Public way, fro Ruggles Street to 159 Ruggles Street.	m 81 9				5		

Street	WdPrec	Dist PWD Zip	Street	Wd	Prec	Dist PWD	Zip
	8 02136			Reedsdale Street, Bri., Public way, Brighton Avenue to 100 Linden Street a			
Redfield Street, Dor., Public way, fro	w William			rear of 1197 Commonwealth Avenue.			
T. Morrissey Boulevard at 410 Nepor				Odd	21		
at Neponset Circle to opposite 118 W					5 9		
at Water Street.	16				4		
	10				02134		
3 02122	7			Even	21		
02122					3		
*Redford Street, Bri., Private way	, from 75				9 4		
Brainerd Road to 1322 Commonweal					02134		
Odd	21						
	8 9			Regal Street, Bri., Public way, from 4 Crescent Circuit to 52 South Crescent C			
	4			Crescent Circuit to 52 South Crescent C	49		
	02134				4		
Even	21			02135			
	5			Regan Road, Dor., Public way, from or	posite 9		
	9 4			Galty Avenue to opposite 31 Range Roa			
	02134				43		
					7		
Redgate Road, W.R., Public way Emmonsdale Road to near 132 S				02124			
Avenue.	20			Regent Circle, W.R., Private way, f	rom 47		
i i onde.	14			Burroughs Street to northeasterly.	19		
6	6				56 10		
02132				02130	10		
Redlands Road, W.R., Public wa	y, from 3						
Alameda Road to 1765 Centre Street.				*Regent Place, Rox., Private way,	from 19		
1 - 111, 2 - 108	20			Regent Street to northwesterly.	12		
	18 6				17 10		
	6			02119	10		
	02132						
114 - 142, 115 - 141	20			*Regent Square, Rox., Private way,			
	20 6			Regent Street to southeasterly.	12 37		
	6				37 10		
	02132			02119	10		
Red Pine Road, H.P., Public way Milton Avenue to approximately	A (A)			Regent Street, Rox., from 101 Dale S opposite 136 Warren Street.	Street to		
southwesterly.	18			Public way, from 101 Dale Street to Circu	uit Street		
	16			between Fenwick Place and Herman S			
5 02136	8			after an interval, from 63 Alpine S opposite 136 Warren Street.			
Redwood Street, Dor., Public way,	from 271			*Private way, from 63 Alpine Street to			
Centre Street to 12 Whitten Street.	16			Street between Fenwick Place and	Herman		
	43 7			Street. 1 - 77, 2 - 66	12		
02122	/			1 - 77, 2 - 00	12		
02122					7		
					10		
Reed Street, B.P., Rox., Public way, fr	om Melnea			70 - 124	02119 12		
Cass Boulevard between Harrison A				/0 - 124	3		
Washington Street to 70 Northamptor					7		
Note: the portion of Reed Street, at M					10		
Boulevard, is not accessible.	8 37			95 125	02119		
	37 10			85 - 125	9 5		
02118	10				3 7		
					10		
					02119		

Street	WdPrec	Dist PWD Zip	Street	Wd	Prec Dist PWD	Zip
Regina Road, Dor., Public way, from 54 A Road to 464 Washington Street.	17			02128	9	
	34 7			Reverend Francis X. Coppens Square, Dor.,	at	
02124				the junction of Adams Street, Bowdoin Str and Church Street.	eet 15	
Regis Road, Dor., Public way, from 1525 Hill Avenue to 820 Cummins Highway.	18 21			3/4	33	
5 02126	7			02122		
Remington Street, Dor., Public way, from Centre Street to opposite 41 Nixon Street.	212 16 33 7				to 22 49	
02124	/			02135	4	
Rena Street, Bri., Public way, from 258 N Harvard Street to approximately 17 northeast of Travis Street.				Reverend James L. McGovern Footbrid Dor., passing over William T. Morriss Boulevard near Boston College High School. Note; this footbridge, is under the care, cont and custody of the D.C.R.	sey	
02134					33	
Rendall Road, W.R., Public way, from opp 152 Church Street to opposite 366 Weld Street				02125	3	
19	20 66			Reverend John M. Chmielinski Square , S.B., the junction of General William H. Devine W	/ay	
02132				and General Lawrence J. Logan Way.	7 6/	
Reservation Avenue, H.P., Private way, Commonwealth Road to Ruskin Road.	from 18 85			2 02127 Reverend Richard A. Burke Street, S.B., Pub	5 lic	
02136	8			way, from 266 Dorchester Street to 109 Mere Steet.		
Reservation Road, H.P., Public way, a between 1531 and 1587 Hyde Park Avenu Smith Field Road within the Stony B Reservation. 1 - 49, 2 - 50	ie to			2 - 32, 7	7 5 2 5 27	
0	18 18 5 8 2136 18			19 - 65, 40 - 64	7 6 2 5 27	
	19 5 8 2136				to 16 10	
195 - 257	18 12 5			3 02122	7	
0.	8 2136			Revere Street, B.P., Public way, fro Embankment Road between Pinckney Street a West Hill Place to 47 Irving Street.	om Ind	
Reservoir Road, Bri., Public way, from 2 Beacon Street to the Boston and Brook Boundary Line.	cline 21 16			1 - 93, 2 - 94	5 4 8 1	
9 02167	4			96 - 142, 97 - 141	5	
Reverend Anthony Ciao Footway, E.B., Pu way, from between and opposite 86 and Bremen Street to Gove Street at the rear of	102 120			021	5 8 1	
Orleans Street.	1 31			Revere Street, W.R., Public way, from Alveston Street to Roanoke Avenue opposite		

Street	WdPrec	Dist PWD Zip	Street	Wd	Prec	Dist PWD	Zip
Elm Street.	19 66 2			*Richard B. Ross Way, B.P., Private way, 1325 Boylston Street to 70 Van Ness Street	. 5		
02130	2				28 10		
Rexford Street, Dor., Public way, from Blue Hill Avenue to 876 Cummins Highwa				02215			
Odd	18 21 5			Richards Street, S.B., Public way, from A s between Iron Street and West First Street South Boston Haul Road.			
Even	7 02126 18			02210	5		
	4 4 7 02126			Richardson Street, Bri., Public way, opposite 11 Mackin Street to 482 We Avenue.			
Rexhame Street, W.R., Public way, from Belgrade Avenue to 41 Colberg Avenue.	n 292 20			02135	4		
02131	85 6			Richfield Park , Dor., Public way, from Richfield Street to approximately 185 southwesterly.			
Reynold Road, H.P., Public way, fro Chesterfield Street to 35 Como Road.	18			02125	3		
5 02136	20 8			Richfield Street, Dor., Public way, from Columbia Road at Columbia Terrace t			
Reynolds Court, B.P. Note; see Monsignor Reynolds Court.				Olney Street. 1 - 29, 2 - 32	15 1		
Reynolds Way, B.P. Note; see Monsignor Reynolds Way.					3 3		
Rhoades Street, Dor., Public way, from Blue Hill Avenue to between 668 and Morton Street.				31 - 81, 44 - 83	02125 15 2 4 3 02125		
02124	,						
*Rhoda Street, W.R., Private way, from Centre Street at the West Roxbury Parky 11 Colbert Street.				*Rich-Hood Avenue, H.P., Private way, 124 Summit Street to southeasterly. 5 02136	18 16 8		
02132				Richmere Road, Dor., Public way, from Cummins Highway to 97 Greenfield Road.	n 739 18		
Rice Street, Dor., Public way, from ne Taylor Street to 59 Walnut Street.	16 10			5 02126	21 8		
3 02122	7			Richmond Place, B.P., Private way, opposite 30 Parmenter Street to northeaster			
Rich Street, Dor., Public way, from opposi Delhi Street to 169 West Selden Street.	18 24			02113	31 1		
02126	7			Richmond Street, B.P., Public way, from	n 101		
*Richard Terrace, Dor., Private way, fro Wentworth Street to approximately 16 northwesterly.				Atlantic Avenue to 275 Hanover Street. 1 - 125, 2 - 118	3 1 1 1		
02124	7			(130 - 154, 135 - 155	02109 3 3 1		

Street	WdPrec Dist PWD Zi	p Street	Wd	Prec Dist PWD Zip
	1		Street.	20
	02109			36
Richmond Street, Dor., Public way, fro			02132	6
Adams Street to 1100 Washington Street			* D .1 (T WD D) (C
3	7		*Ridgecrest Terrace, W.R., Private v near 33 Ridgecrest Drive to approxim	
02124			feet southeasterly.	20
Richmond Street Entrance , Dor., from				36 6
2171 Dorchester Avenue to 90 Richmon Note; this is a pathway, passing			02132	0
Dorchester Park.	17		Ridgemont Street, Bri., Public way,	from 47
3	13 7		Gordon Street to approximately	
02124			southwest of 9 Eleanor Street. 1 - 47	21
Richview Street, Dor., Public way,	from 75			6
Hillsdale Street to 87 Hillsdale Street.	16 11			9 4
3	7			02134
02124			2 - 64, 63	21 9
Richwood Street, W.R., Public way, fro				9
Centre Street to 66 Montview Street.	20 12			4 02134
6	6		Dilation Annual Day Bablis	
02132			Ridgeview Avenue, Dor., Public way, River Street to approximately 83 feet	
Ricker Terrace, Bri., Public way, 1 Cufflin Street to the Boston and			of 18 Donwood Terrace.	18
Boundary Line.	22			44 7
	49		02126	
02135	4		Ridgeway Lane, B.P., Public way,	
Rickerhill Road, W.R., Public way, fi	om 197		Cambridge Street to Derne Street Hancock Street and Temple Street.	between 3
Manthorne Road to approximately			Hancock Street and Temple Street.	61
northeast of Brucewood Street. 1 - 9, 2 - 36	20		02114	1
. ,, 2 00	20			f
	6 6		Ridgewood Street, Dor., Public way, Draper Street to 90 Topliff Street.	ITOM 36
	02132		Odd	15
15 - 37	20 19			5 4
	6			3
	6 02132		Even	02122 15
Didas Data Dai Daiante anna faras 11				7
Ridge Road, Bri., Private way, from 11 Street to 139 Murdock Street.	22			3 3
	69			02122
02135	4		Ridlon Road, Dor., H.P., Public way,	
Ridge Street, W.R., Public way, from 17	2 Brown		Blake Street to 645 Cummins Highway	
Avenue to 171 Sycamore Street.			1 - 65, 2 - 70	18 6
1 - 37, 2 - 50	19 10			5
	5			8 02126
	2		71 - 79	18
47 - 51	02131 19			21 5
	13			8
	5 2			02126
	02131		*Riley Road, H.P., Private way,	
*Ridgecrest Drive, W.R., Private wa	ly, from		Neponset Valley Parkway to 45 Sierra	Road. 18 20
opposite 10 Mann Street to 5114 Wa				20

Stre	eet WdPrec	Dist PWD Zip	Street	Wd	Prec Dist
5 02136	8			River Street, Dor., H.P., Public wa Washington Street to the Boston	
southwest of opposite 1				Boundary Line. 1 - 141, 2 - 100	17 14
Street.	ancock Street to 14 Ware				3 7
Private way, from opp southwesterly.	osite 14 Ware Street to 15			102 - 514, 143 - 249	02126 18
	43 3			102 - 514, 145 - 249	1
02125	-				4 7
Auditorium to northe with Boylston Street, Center and from Boyls	ate way, from the Hynes asterly, running parallel in front of the Prudential ston Street to Huntington			295 - 633, 520 - 644	02126 18 4 7/9
Avenue.	4 22				7/8 02126
02115	1			637 - 811, 654 - 830	18 5
	Public way, from opposite				5
	osite 68 Waltham Street.				8 02126
	37 21			815 - 853	18 6
02118					5 8
	lic way, from 43 Harvard				02126
Street to 24 Vassar Stre				838 - 1070, 857 - 1067	18 15 5
02121	5				8 02136
	Public way, from 101 he Boston and Brookline 20 66			1072 - 1178, 1073 - 1141	18 13 5 8
02167	6			1145 - 1267, 1182 - 1378	02136 18
Rita Road, Dor., Public	e way, from 597 Gallivan 52 St. Brendan Road. 16				18 5 8
3	12 7			1275 1200	02136
02124	,			1275 - 1299	18 13
Ritchie Street, Rox., Columbus Avenue to 42	Public way, from 1542 Marcella Street				5 8
1 - 17, 2 - 18	11			1306 - 1445	02136 18
	4 6			1500 - 1445	12
	10 02119				5 8
19 - 107	11			1382 - 1916, 1455 - 1915	02136 18
	2 7			1562 - 1910, 1455 - 1915	19
	10 02119				5 8
20 - 108	11				02136
	1 7 10 02119			River Street Terrace, H.P., Private 946 River Street to approximate southeasterly.	ely 370 feet 18
Divor Streat D.D. Duk	02119			5	15 8
Street to Public Alley N				02136	-
	58 1			*Riverbank Place, Dor., Private	
02108				Gillespie's Lane to 430 River Street	. 18

Prec Dist PWD Zip

14 7

7

8

43

02126

Riverdale Road, Dor., Private way, from southeast of 23 Desmond Road, running parallel with the Neponset River Reservation to southwest of 15 Duxbury Road, running parallel with the Neponset River Reservation. 18 14

02126

Riverdale Street, Bri., Public way, from 52 Raymond Street to 203 Western Avenue. 22 29 4

02134

- **Rivermoor Street**, W.R., from Gardner Street at 59 Charles Park Road to approximately 1,493 feet southwesterly.
- Public way, from Gardner Street at 59 Charles Park Road to approximately 734 feet southwesterly.
- *Private way, from the end of the public way to approximately 759 feet southwesterly. 20 56 6

02132

- **Riverside Square,** H.P., from 760 Metropolitan Avenue to 976 River Street.
- Public way, from 760 Metropolitan Avenue to approximately 525 feet northeasterly and after an interval, from a point approximately 150 feet southeast 976 River Street to 976 River Street.
- *Private way, from a point approximately 525 feet northeast of 760 Metropolitan Avenue to a point approximately 150 feet southeast of 976 River Street. 18 15

5 02136

- Riverview Road, Bri., Public way, from 14Brooks Street to 234 Parsons Street.22111194021354
- **Riverway**, Rox., from near 259 Brookline Avenue at Pilgrim Road opposite Fenway to opposite 914 Huntington Avenue.
- Note; this is a park road, under the care, control and custody of the D.C.R. 100 - 314 4

100 514		-
		10
		8
		10
		02215
352 - 396)	10
		4
		8
		10
		02215
Roach Street,	Dor., Public	way, from 1175
Dorchester Av	enue to 142 Pl	easant Street. 15

Wd	Prec
	3
02125	5
Roanoke Avenue, W.R., Public way, from Alveston Street to opposite 36 Elm Street a opposite 3 Revere Street.	and 19 66
02130	2
*Roanoke Road, H.P., Private way, from near Wood Avenue to northwest of 121 Pleasanty: Street.	
50 - 116, 111 - 115	18 8 5
59 - 107 02	8 126 18 6 5 8
02	126
Robbart Lane, H.P., Private way, from opport 69 Prospect Street to southeasterly.	site 18 16 8
02136	0
Robert Street, W.R., Public way, from opport 22 Belgrade Avenue to 902 South Street. 1 - 9, 2 - 8	20 2 5
14 - 104, 15 - 97	6 131 20 4 5 6
	131
Robert S. Peabody Circle, W.R., from Franl Park Road to Glen Lane near and opposite (Blue Hill Avenue.	540
Note; this circle, is within Franklin Park, i under the care, control and custody of Boston Parks and Recreation Department.	the 12 77
02130	2
*Roberts Place, H.P., Private way, from 39 W Milton Street to southwesterly.	/est 18 20
5 02136	8

Robeson Street,W.R.,Public way,from70Forest Hills Street to 32 Sigourney Street.1176202130

Robey Street, Dor., Public way, from 53 Marshfield Street to approximately 263 feet southwest of opposite 52 East Cottage Street. 1 - 71, 2 - 72 8 6

179

77-105,75-104 0219 300 *105 *10216 *10216 Robin Street, W.R., Public way, from 105 La context of 322 Park Street. 0010 10 300 10 300 Robin Mod Street, One, Public way, from 105 02120 0010 10 300 10 300 10 300 Robin Mod Street, One, Public way, from 105 02121 0010 10 300 10 300 10 300 Robin Mod Street, One, Public way, from 105 02125 02125 02126 02126 Robin Mod Street, One, Public way, from 105 02125 02125 02126 10 300 Robinson Street, Dor, Public way, from 105 02125 02126 02126 10 300 10 300 Robinson Street, Dor, Public way, from 105 02125 02126 0210 10 300 10 300 </th <th>Street</th> <th>WdPrec</th> <th>Dist PWD Zip</th> <th>Street</th> <th>Wd</th> <th>Prec Dist PWD</th> <th>Zip</th>	Street	WdPrec	Dist PWD Zip	Street	Wd	Prec Dist PWD	Zip
77 - 105, 78 - 104 * * * * * * Street to Reckmount Street. 15 02119 0 0 0 0 0 0 0 Robin Street, Uo approximately 133 feet methesis of 392 Park Street. 0						8	
77-105,78-104 8 *Back Terrace, Dor., Pivate way, from 63 001 001 15 001 001 15 001 001 15 001 001 15 001 001 15 001 001 15 001 001 001 10 001 001 10 001 001 10 001 0011 11artiond Street, Dor., Public way, from 14 Rockdate Street, Dor., Public way, from 83 11artiond Street, Dor., Public way, from 15 16 001 12 00126 Robin Mood Street, Dor., Public way, from 15 16 001 12 00126 Robinson Street, Dor., Public way, from 161 8 Adames Street, Dor., Public way, from 15 16 02125 02119 Robinson Street, Dor., Public way, from 161 8 02120 02119 Robinson Street, Dor., Public way, from 15 10 1 10 10 1 10 10 2 <t< td=""><td></td><td>-</td><td></td><td></td><td>02126</td><td></td><td></td></t<>		-			02126		
02110 02112 Robin Street, W.R., Public way, from 105 1.a 02121 Grange Street to approximately 135 1ee 02121 Robin Hood Street, Der, Public way, from 14 10 1 001 20122 02121 Robin Hood Street, Der, Public way, from 14 Reckade Street, Der, Public way, from 853 1 001 20125 02126 Robins Street, Der, Public way, from 161 Adams Street to approximately 137 1ee 1 001 20125 02126 Rockford Street, Der, Public way, from 15 001 02125 1 001 2 02126 Robinson Street, Der, Public way, from 161 Adams Street to 31 Draper Street 1 107, 40, 40, 42, 48 5 02130 02130 02130 02130 02130 02130 02130 02130 02130 02130 02130 02130 02130 02131 02130 * Rock Annone, Nor, Private way, from 15 1 10 02130 02130 02130 02130 02130 02130 02130 02130 <t< td=""><td>77 - 105, 78 - 104</td><td>8 5</td><td></td><td></td><td>Olney Street to Rockmount Street.</td><td>63</td><td></td></t<>	77 - 105, 78 - 104	8 5			Olney Street to Rockmount Street.	63	
02119 02119 02121 Rohin Street, W. a., Public way, from 105 La contact of 3/2 Park Street. 0 02121 Fven 14 14 6 02123 02121 Rohin Hood Street, Dor., Public way, from 14 Reckale Street, Dor., Public way, from 15 02121 Rohin Hood Street, Dor., Public way, from 14 Reckale Street, Dor., Public way, from 15 18 0dd 1 02125 02126 Even 13 02125 02136 02122 02125 02130 02130 Robinson Street, Dor., Public way, from 161 Fven 1 Adams Street to 31 Draper Street. 15 10 02122 3 02130 1 Robinson Street, Dor., Public way, from 161 Fven 1 Adams Street to 31 Draper Street. 15 1 1 02122 3 02130 2 1 Robinson Street, Dor, Public way, from 15 1 1 1 1 02124 1 1 1 1 1					Odd		
Robin Street, W.R., Public way, from 105 La 02121 Grings Street to approximately 133 feet 14 6 0 6 0 7 02121 Robin Hoad Street, Dor, Public way, from 14 1atifold Street to opposite 40 Magnitis Street. 0122 0dd 13 2 02125 Even 14 0dd 13 2 02125 Even 13 02125 Chifwa Street, Dor, Public way, from 15 Cititon Street to 30 Dudgey Street. 0219 02120 0219 Robinson Street, Dor, Public way, from 536 0219 2 02130 Robinson Street, Dor, Public way, from 536 *Reck Hill Road, W.R. Private way, from 12 1 107, 40, 40, 42, 43 5 3 5 02130 2 02130 *Reck Hill Road, W.R. Private way, from 12 1 107, 40, 40, 42, 43 5 3 5 02130 6 6 7 02130 5 8 6 10		-					
Grange Street to approximately 135 feet 10 14 ontheast of 392 Park Street. 10 4 0 0 0 0 0 10 4 0 0 0 0 0 0 0 10 0 0 0 0 12 0 0 0 0 12 0 0 0 0 13 0 18 0 0 0 13 0 0 14 1 10 10 10 10 10 10 0 0 12 0 0 12 0 0 12 0 0 12 0 0 10<	Robin Street WR Public way from	105 La					
nonflass of 392 Park Street. 20 6 02132 000000000000000000000000000000000	Grange Street to approximately 1	33 feet					
6 6 3212 Robin Hood Street, Dor, Public way, from 14 Hattford Street to opposite 40 Magnolia Street, Od 3 02125 8 02125 8 02125 8 02125 7 02126 8 02127 8 02126 8 02127 8 02128 8 02129 3 02120 3 02121 3 02122 3 02123 8 02124 7 02125 7 02126 8 02127 3 02128 7 02129 3 02120 3 02121 3 02122 3 02123 7 02124 10 02125 10 02126 10 02127 10 02128 10 02129 10 1 - 107, 40, 402, 42, 48 10 1 - 107, 40, 402, 42, 48 10 1 - 107, 40, 402, 42, 48 10 1 - 107, 40, 402, 42, 48 10 1 - 107, 40, 402, 42, 48 <t< td=""><td>northeast of 392 Park Street.</td><td></td><td></td><td></td><td></td><td>1</td><td></td></t<>	northeast of 392 Park Street.					1	
02132 02121 Harford Street, Dor, Public way, from 14 Rockdale Street, Dor, Public way, from 853 Odd 13 7 02126 8 02126 Fven 13 02125 Rockford Street, Dor, Public way, from 15 0100 7 02125 02126 8 7 02125 02126 8 7 02125 02126 8 7 02125 02126 8 7 02125 02130 8 7 02122 3 02122 3 02122 3 02123 02119 4 6 02124 7 1 107, 40, 40, 42, 48 1 107, 40, 40, 42, 48 1 107, 40, 40, 42, 48 1 107, 40, 40, 42, 48 1 107, 40, 40, 42, 48 1 107, 40, 40, 42, 48 1 107, 40, 40, 42, 48 1 107, 40, 40, 42, 48 1 10 02130 6 02130 6 02130 6 02130 6 <t< td=""><td>6</td><td></td><td></td><td></td><td></td><td></td><td></td></t<>	6						
Harford Street to opposite 40 Magnolia Street. Odd 7 Odd 7 Cummins Highway to 11 Rector Way, 10th 603 7 Odd 7 1 Rector Road, 11 Rector Way, 10th 603 7 Odd 7 1 Cutron Street, Dor., Public way, from 15 Cutron Street, Dor., Public way, from 161 7 Odd 7 1 Cutron Street, Dor., Public way, from 161 7 Odd 7 1 Cutron Street, Dor., Public way, from 15 7 02125 Rockingham Avenue, W.R., Private way, from 15 7 02130 7 1 Cutron Street, Dor., Public way, from 15 7 02130 6 7 1 Cutron Street, Dor., Public way, from 15 7 1 Cutron Street to approximately 315 7 1 Cutron Street, Dor., Public way, from 15 7 1 Cutron Street to 28 Paul Gore Street to 38 Paul Gore Street to 39 Paul Gore Street to 30 Paul Gore Street to 31 Paul Gore Street to 30 Paul Gore Street to 31 Paul Gore Street to 31 Paul Gore Street to 31 Paul Gore Street to 30	02132				02		
Odd 13 2 3 02126 Cummin ingitively is 11 fector Kolu. 14 8 9 02126 Even 13 4 02125 Ockford Street, Dor., Public way, from 15 Control Street, Dor., Public way, from 16 Adams Street to 31 Draper Street. 15 10 10 10 10 10 10 10 10 10 10 10 10 10						853	
4 4 02125 0216 Even 13 02125 0217 Rokkord Street, Dor., Public way, from 161 02119 Adams Street, Dor., Public way, from 161 6 Adams Street, Dor., Public way, from 536 7 Centre Street to 31 Draper Street. 93 3 02122 Robinson Arenue, W.R., Public way, from 536 *Rack Hill Road, W.R., Private way, from 12 Centre Street to opposite 40 Rockview Street. 10 1 - 107, 40, 40A, 42, 48 19 2 02130 2 02130 66, 72 10 66, 72 10 66, 72 10 66, 72 10 66, 72 10 7 10 66, 72 10 66, 72 10 66, 72 10 66, 72 10 7 1 66, 72 10 7 10 7 10 7 10 10 10 11 10 12 10 13 10 14 10 15 10 10 10					Cummins Highway to 11 Rector Road.		
02126 Rockford Street, Dor., Public way, from 15 13 Chinos Street, Dor., Public way, from 161 Adams Street, Dor., Public way, from 161 02119 Robinson Street, Dor., Public way, from 161 02119 Robinson Street, Dor., Public way, from 36 02119 Centre Street to 31 Draper Street. 15 3 02122 Robinson Street, Dor., Public way, from 536 Centre Street to opposite 40 Acokiew Street. 1 107, 40, 40A, 42, 48 2 02130 *Rock Itill Road, W.R., Private way, from 12 02130 2 102130 *Rockingham Avenue, W.R., Private way, from 15 02130 02130 *Rockingham Road, Dor., Public way, from 15 02130 02130 02130 *Rockingham Road, Dor., Public way, from 15 1 50 02130 20130 *Rockingham Road, Dor., Public way, from 15 1 50 02130 *Rock Kined Avenue, Rox, Public way, from 15 1 50 02130 2131 *Rock Avenue, Dor., Private way, from 15 Rocking Avenue, Rox, Public way, from 55 02131 *Rock Kined Avenue, Rox, Pub		2					
02125 Rockford Street, Dor., Public way, from 15 Even 13 4 0 02125 0 Robinson Street, Dor., Public way, from 161 0 Adams Street to 31 Draper Street. 15 93 0 02122 0 Robinson Street, Dor., Public way, from 161 0 Adams Street to 31 Draper Street. 15 93 3 02122 0 Robinwood Avenue, W.R., Public way, from 536 * Centre Street to opposite 40 Rockview Street. 1 1 - 107, 40, 40A, 42, 48 9 02130 2 2 - 108, Except for above and below 36 addresses. 9 02130 2 66, 72 19 02130 66, 72 1 5 2 02130 2 02130 66, 72 19 02130 66, 72 1 56 2 1 1 56 2 10 2					02126		
7 02125 1 3 3 1 5 7 3 Robinson Street, Dor, Public way, from 161 Adams Street to 31 Draper Street. 93 3 15 3 3 Even 8 7 3 02119 Robinson Street, Doposite 40 Rockview Street. $1 - 107, 40, 40A, 42, 48$ 2 $2 - 108, Except for above and belowaddresses.^{4}Rock Hill Road, W.R., Private way, from 12Paul Gore Street to 38 Paul Gore Street.16222 - 108, Except for above and belowaddresses.^{4}Rockingham Avenue, W.R., Private way, from5095 Washington Street to approximately 315feet northwesterly.366222222222222222Rockingham Avenue, W.R., Private way, from5095 Washington Street to approximately 315feet northwesterly.362222222222222222222Rockingham Avenue, Rox., Public way, from 7112222222222Rockingham Koad, Dor., Public way, from 711222322222222Rockingham Koad, Dor., Public way, from 43210Robken Road, W.R., Public way, from 15Hazelmere Road to oposite 44 Selvs yriset.1212Rockingham Koad, Dor., Public way, from 95 DaleStreet to 20 Rockiand Street, Rox., Public way, from 95 DaleStreet.1 - 27, 2 - 81 - 27, 2 - 81 - 27, 2 - 81 - 27, 2 - 81 - 219*Rock Road, Dor, H.P., Private way, from 158Greenfield Road to southwesterly.181221 - 27, 2$	Even	02125				15	
$ \begin{array}{c} 3\\ 02125\\ Robinson Street, Dor, Public way, from 161\\ Adams Street to 31 Draper Street. 15\\ 93\\ 02122\\ 02122\\ 02122\\ 02122\\ 02122\\ 02122\\ 02122\\ 02122\\ 02122\\ 02122\\ 02122\\ 02122\\ 02130\\ 02132\\ 02130\\ 02132\\ 02130\\ 02130\\ 02132\\ 02130\\ 02132\\ 02130\\ 02132\\ 02130\\ 02132\\ 02130\\ 02132\\ 02130\\ 02132\\ 02130\\ 02132\\ 02130\\ 02126\\ \textbf{Rockingham Avenue, W.R., Public way, from 711\\ Cumming Hayay to 125 Greenfield Road. 18\\ 02126\\ \textbf{Rockand Avenue, Rox., Public way, from 711\\ Cumming Hayay to 125 Greenfield Road. 18\\ 02126\\ \textbf{Rockand Avenue, Rox., Public way, from 43\\ 02126\\ \textbf{Rockand Avenue, Rox., Public way, from 43\\ 02126\\ \textbf{Rockand Street to 20 Rockand Street. 12\\ 1\\ 02119\\ \textbf{Rockand Street, Rox., Public way, from 95 Dale Street to Kensington Park near 3 Sherman Street. 12\\ 1 - 27, 2 - 8 12\\ 1 - 27, 2$					Odd		
OutputOutputOutputRobinson Street, Dor, Public way, from 161 Adams Street to 31 Draper Street.Street.OutputOutputNewn $3 \\ 3 \\ 3 \\ 02122$ Robinwood Acenne, W.R., Public way, from 536 Centre Street to opposite 40 Rockview Street.Paul Gore Street to 38 Paul Gore Street.Output* Rock Hill Road, W.R., Private way, from 12 Paul Gore Street to 38 Paul Gore Street.Output2Output2Output2Output2Output2Output2Output2Output2Output3Output4Colspan="2">Output4Rock Hill Road, W.R., Private way, from 12 Paul Gore Street to 38 Paul Gore Street.1Output2Output4Colspan="2">Output4Colspan="2">Output5Colspan="2">Output6Output6Output6Output6Output6Output6Output6Output6Output7Output7Output <td></td> <td></td> <td></td> <td></td> <td></td> <td></td> <td></td>							
Robinson Street, Dor, Public way, from 161Even8Adams Street to 31 Draper Street.15793939220212202119Robinwood Avenue, W.R., Public way, from 536*Rock Hill Road, W.R., Private way, from 121 - 107, 40, 40A, 42, 485222021302 - 108, Except for above and below62021302 - 108, Except for above and below620213066, 7219620213066, 7215021302620213066, 72150213026202130156215602130215602131*Rock Avenue, Nox, Public way, from 15Hazelmere Road to opposite 44 Selwyn Street.15602131*Rock Avenue, Dor, Private way, from 229Norfolk Street to northwesterly.77777777777777777777777777777777						3	
Adams Street to 31 Draper Street.15 93 3Iven0212202119Robinwood Avenue, W.R., Public way, from 536 Centre Street to opposite 40 Rockview Street.* Rock. Hill Road, W.R., Private way, from 12 Paul Gore Street to 38 Paul Gore Street to 19 2021302 - 108, Except for above and below addresse.19 2 2 2021302 - 108, Except for above and below addresse.19 2 2 28021306, 7219 5 2 2 20213066, 7219 5 2 2 2 180213067, 7219 5 2 2 2 180213066, 7219 5 2 2 2 1802130720 2 2 21080bken Road, W.R., Public way, from 15 Hazelmere Road to opposite 44 Selwyn Street.12 20 2130120 2 21560213120 2* Rock Avenue, Dor., Private way, from 229 Norfolk Street to northwesterly.17 74 74 74774 74 74021241 7 74 74* Rock Road, Dor., H.P., Private way, from 158 Greenfield Road to southwesterly.18* Rock Road, Dor., H.P., Private way, from 158 Greenfield Road to southwesterly.18	Robinson Street, Dor., Public way, fr	om 161					
$\begin{array}{c c c c c c c c c c c c c c c c c c c $	Adams Street to 31 Draper Street.				Even		
02122 0^{2119} Rock measuresRock Hill Road , W.R., Public way, from 536Centre Street to opposite 40 Rockview Street.1 - 107, 40, 404, 42, 4819620213022 - 108, Except for above and below addresses.196202130* Rockingham Avenue, W.R., Private way, from 5095 Washington Street to approximately 315 feet northwesterly.66, 7219021300213266, 7219021300213266, 7219021300213266, 72190213002132715621021302126Rockingham Road, Dor., Public way, from 15 Hazelmere Road to opposite 44 Selwyn Street.15602131* Rock Avenue, Dor., Private way, from 229 Norfolk Street to northwesterly.77702124* Rock Road, Dor., H.P., Private way, from 158 Greenfield Road to southwesterly.7702124* Rock Road, Dor., H.P., Private way, from 158 Greenfield Road to southwesterly.777777777777777777777777 <td< td=""><td></td><td></td><td></td><td></td><td></td><td></td><td></td></td<>							
Robinwood Avenue, W.R., Public way, from 536 Centre Street to opposite 40 Rockview Street. 19 2 *Rock Hill Road, W.R., Private way, from 12 Paul Gore Street to 38 Paul Gore Street. 19 16 2 02130 02130 *Rockingham Avenue, W.R., Private way, from 5095 Washington Street to approximately 315 feet northwesterly. 10 20 02130 *Rockingham Avenue, W.R., Private way, from 5095 Washington Street to approximately 315 feet northwesterly. 36 20 02130 6 2 02130 6 2 6 2 02 02130 6 2 6 2 02 6 2 02 02130 6 2 6 2 02 02130 6 2 6 2 02 02130 6 2 8 02130 02130 9 02126 8 8 02126 8 1 56 37 1 20 37 10 02119 02119 *Rock Avenue, Dor, Private way, from 229 Norfolk Street to northwesterly. 17	02122	5			00	-	
0213022021302021302021302196262626262626262626262626262626271962710580213082082082015613602131* Rock Avenue, Dor, Private way, from 229Norfolk Street to northwesterly.777702124* Rock Road, Dor, H.P., Private way, from 1586702124* Rock Road, Dor, H.P., Private way, from 158671717177777771010101010101011121213141515161717181819101010	Centre Street to opposite 40 Rockview S	treet. 19			*Rock Hill Road, W.R., Private way, from	n 12 19	
2021302 - 108, Except for above and below addresses.19456262626262626263660213066, 7219560213066, 7280213066, 7219560213021307502130213280213280213080213080213080213080213080213080213080213091092015615610219156021317*Rock Avenue, Dor., Private way, from 229Norfolk Street to northwesterly.7402124*Rock Road, Dor., H.P., Private way, from 1586702124*Rock Road, Dor., H.P., Private way, from 15867101010101011121314151516171718181919							
2 - 108, Except for above and below addresses.19*Rockingham Avenue, W.R., Private way, from 5095 Washington Street to approximately 315 feet northwesterly.623662671966267196626205802130021302126Robken Road, W.R., Public way, from 15 Hazelmere Road to opposite 44 Selwyn Street.1156370213120* Rock Avenue, Dor., Private way, from 229 Norfolk Street to northwesterly.1774 0212474774 10021247* Rock Road, Dor., H.P., Private way, from 158 Greenfield Road to southwesterly.18					02130	_	
addresses.45095 Washington Street to approximately 315 feet northwesterly.0213066262626262626262626262626262627215602130021307201567100213102119*Rock Avenue, Dor., Private way, from 229 Norfolk Street to northwesterly.77021247*Rock Road, Dor., H.P., Private way, from 158 Greenfield Road to southwesterly.770212477171071071010117107101011710101219					*Rockingham Avenue W.R. Private way t	from	
$\begin{array}{cccccccccccccccccccccccccccccccccccc$		19			5095 Washington Street to approximately	315	
02130 02132 66, 72 19 5 6 2 02130 Rokingham Road, Dor., Public way, from 711 Cummins Highway to 125 Greenfield Road. 18 2 21 02130 21 Rokingham Road, Dor., Public way, from 711 Cummins Highway to 125 Greenfield Road. 18 2 21 02130 5 Rokkand Avenue, Rox., Public way, from 43 Dale Street to 20 Rockland Street. 12 1 56 02131 02119 Rockland Street, Rox., Public way, from 95 Dale Norfolk Street to northwesterly. 17 7 7 02124 1 * Rock Road, Dor., H.P., Private way, from 158 10 Greenfield Road to southwesterly. 18							
66, 7219 5 6 2 02130Rockingham Road, Dor., Public way, from 711 Cummins Highway to 125 Greenfield Road. 18 21 5 02126Robken Road, W.R., Public way, from 15 Hazelmere Road to opposite 44 Selwyn Street. 20 120 20 					02132	6	
SolutionCummins Highway to 125 Greenfield Road.1802130215802130502126Robken Road, W.R., Public way, from 152010Hazelmere Road to opposite 44 Selwyn Street.201215637021315610*Rock Avenue, Dor., Private way, from 2291710Norfolk Street to northwesterly.1717747410212411*Rock Road, Dor., H.P., Private way, from 15810Greenfield Road to southwesterly.1810	66, 72					711	
$\begin{array}{c} 2\\ 02130\\ \hline \\ \\ Rokken Road, W.R., Public way, from 15\\ Hazelmere Road to opposite 44 Selwyn Street. 20\\ 1 & 20\\ 1 & 56\\ \hline \\ 02131\\ \hline \\ \\ \\ \\ \\ \\ \\ \mathbf{Rock Avenue, Dor., Private way, from 229\\ Norfolk Street to northwesterly. 17\\ 74\\ \hline \\ 02124\\ \hline \\ \\ \\ \\ \\ \\ \\ \\ \\ \\ \\ \\ \\ \\ \\ \\ \\ \\$							
0213002126Robken Road, W.R., Public way, from 15 Hazelmere Road to opposite 44 Selwyn Street.02126120 20 137 1015637 100213102119*Rock Avenue, Dor., Private way, from 229 Norfolk Street to northwesterly.Rockland Street, Rox., Public way, from 95 Dale Street to Kensington Park near 3 Sherman Street.77 1021241 7 1*Rock Road, Dor., H.P., Private way, from 158 Greenfield Road to southwesterly.18					5		
Hazelmere Road to opposite 44 Selwyn Street.20 20 37Dale Street to 20 Rockland Street.12 37156021190213102119*Rock Avenue, Dor., Private way, from 229 Norfolk Street to northwesterly.17 74 740212474 7*Rock Road, Dor., H.P., Private way, from 158 Greenfield Road to southwesterly.18		02130				8	
12037021310211902119*Rock Avenue, Dor., Private way, from 229 Norfolk Street to northwesterly.17Rockland Street, Rox., Public way, from 95 Dale Street to Kensington Park near 3 Sherman Street.0212471 - 27, 2 - 812*Rock Road, Dor., H.P., Private way, from 158 Greenfield Road to southwesterly.1802119		Street.					
0213102119*Rock Avenue, Dor., Private way, from 229 Norfolk Street to northwesterly.17 74 74 7Rockland Street, Rox., Public way, from 95 Dale Street to Kensington Park near 3 Sherman Street. 1 - 27, 2 - 8021247*Rock Road, Dor., H.P., Private way, from 158 Greenfield Road to southwesterly.18	1						
Norfolk Street to northwesterly.17 74Street to Kensington Park near 3 Sherman Street.0212471 - 27, 2 - 812*Rock Road, Dor., H.P., Private way, from 158 Greenfield Road to southwesterly.1802119	02131				02119	10	
7 1 - 27, 2 - 8 12 02124 1 *Rock Road, Dor., H.P., Private way, from 158 7 Greenfield Road to southwesterly. 18 02119		17			Street to Kensington Park near 3 Sher		
*Rock Road, Dor., H.P., Private way, from 15810Greenfield Road to southwesterly.1802119	02124						
Greenfield Road to southwesterly. 18 02119	*Rock Road. Dor HP Private way f	rom 158					
		18			0.		

Street	WdPrec	Dist PWD Zip	Street	Wd	Prec Dist PWD
10 - 124, 29 - 91	12 3 7 10 02119			 188 Warren Street to approximately 35 southeasterly to approximately 38 northeasterly. Public way, from 162 Warren Stree approximately 225 feet northeasterly and 188 Warren Street to approximately 35 	feet eet to 1 from
Rockland Street , W.R., Public way, fre Washington Street to the Boston and Boundary Line				 *Private way, from a point approximately 35 	
Boundary Line. 6 02132	15 6			feet northeast of 162 Warren Stre approximately 38 feet northeasterly.	2 to 12 17 10
Rockledge Street, Rox., Public way, Lambert Avenue to 9 Thornton Street.	9			02119	
02119	57 10			*Rockway Street, Dor., Private way, free Regis Road to 19 Rexford Street.	om 61 18 21
Rockmere Street, Dor., Public way, Caspian Way to 15 Grampian Way.	from 26 13			5 02126	7
3 02125	10 3			Rockwell Street, Dor., Public way, fro Milton Avenue to 801 Washington Street. Odd	om 90 17
*Rockmount Street, Dor., Private way, Puritan Avenue to 10 Rock Terrace.	from 12 15 24				8 4 7 02124
02121	3			Even	17 10
Rockne Avenue, Dor., Public way, fr Gallivan Boulevard to 61 Hill Top Stree	t. 16				4 7 02124
3 02124	12 7			Rockwood Street, W.R., Public way, from Pond Street to the Boston and Bro	m 295
Rockvale Circle, W.R., Public way, fro Washington Street to approximately southeasterly.				Boundary Line.	19 26 2
sourcestorry.	76			02130	
02130	6			Rockwood Terrace, W.R., Public way, fr Rockwood Street to approximately 48 easterly and southerly.	
*Rockview Place, W.R., Private way, Rockview Street to southeasterly.	19 46			02130	26 2
02130	2			Rocky Nook Terrace, W.R., Public way, fr Glen Road to approximately 260	
Rockview Street, W.R., Public way, Green Street to 57 Spring Park Avenue. 1 - 25, 2 - 70				northeasterly.	11 76 2
1 20,2 70	4			02130	2
49 - 91	6 2 02130 19			Rodman Street, W.R., Public way, fro Patten Street to 170 Wachusett Street.	19 76
	5 6			02130	2
78 - 118, 93 - 115	2 02130 19 6			*Rodney Street, Bri., Private way, from Cambridge Street to northeasterly.	21 69
	6 2			02135	4
Rockville Park, Rox., from 162 Warren approximately 225 feet northeasterly a	02130 Street to			Rogers Street, S.B., Public way, from Dorchester Street to 32 General Willia Devine Way.	

Street	WdPrec Dist PWD Zij	p Street	Wd	Prec Dist PWD Zip
	62 5		*Private way, from the end of the public wat the M.B.T.A. Railroad.	ay to 14
02127			the W.D.T.A. Rambad.	44
Rogers-Crowley Way, S.B. Note; see Crowley-Rogers Way.			02121	3
Rogers Park Avenue, Bri., Public was opposite 120 Foster Street to 217 Lake St 1 - 17			Ronan Street, Dor., Public way, from Bellevue Street to approximately 378 southeasterly.	
	9			3
2 - 66	4 02135 22 10 9		02125 Rosa Street, H.P., Public way, from 943 F Street to approximately 580 feet northwes at the Wesley G. Ross Playground.	
21 - 65	4 02135 22		1 - 91, 2 - 110	18 15 5
	9 9 4 02135		0. 99 - 151, 118 - 166	8 2136 18 8 5
Roland Street, Chsn., Public way, fr M.B.T.A. Railroad to the Boston and Sor	nerville			8 2136
Boundary Line.	2 71 1		Rosaria Street, Dor., Public way, from Chickatawbut Street to 89 Oakton Avenue.	1 59 16 93
02129				7
Rollins Place, B.P., Private way, from 25			02122	
Street to northwesterly.	5 48 1		Rosebery Road, Dor., H.P., Public way, from Greenfield Road to 98 Taunton Avenue.	
02114			Odd	18 6
*Rollins Street, B.P., Private way, from b 519 and 535 Harrison Avenue to Washington Street.			0. Even	5 8 2126 18 5 5
02118				8
*Romar Terrace, Rox., Private way, free Cedar Street to southwesterly. 02119	om 140 11 17 10		0 Roseclair Street, Dor., Public way, from Boston Street to 857 Dorchester Avenue a Mt. Vernon Street.	
_				3
*Romsey Circle, Dor., Private way, f. Romsey Street to southwesterly.	rom 29 13 83		02125 Rosecliff Street, W.R., Public way, from opp	
02125	3		130 Kittredge Street to 4374 Washington Str	18
02125 Romsey Street, Dor., Public way, from			10	56
Dorchester Avenue to opposite 115 Street.	Sydney 13		02131	
02125	83 3		Rosecliff Terrace, W.R., Public way, from Rosecliff Street to approximately 235 southwesterly.	
			5	10
Ronald Street, Dor., from 9 Brinsley Stree M.B.T.A. Railroad. Public way, from 9 Brinsley Str			5 02131	6
approximately 88 feet southeast of 23 Street.			Rosedale Street, Dor., Public way, from Washington Street to 73 Whitfield Street.	533 17 34

Street	WdPrec	Dist PWD Zip	Street	Wd	Prec	Dist PWD	Zip
02124	7			Roslin Street, Dor., Public way, from 60 Occ Street to between 726 and 740 Washing			
Rose Garden Circle, Bri., Public way, fro	om 242			Street. Street.	17		
Foster Street to approximately 233					94 7		
southeasterly.	99			02124	10.4		
02135	4			Roslindale Avenue, W.R., Public way, from 7 West Roxbury Parkway between Niki	sch		
Roseglen Road, H.P., Public way, from Birchcroft Road to approximately 21				Avenue and Orange Street to approximately feet northeast of 107 Albano Street.			
northeasterly.	18 65			68 - 128, 73 - 151	20 2		
0010/	8				5 6		
02126				122 288 155 280	131 20		
Roseland Street, Dor., Public way, from Dorchester Avenue to opposite 43 Sa				132 - 288, 155 - 289	9		
Street.	16				5 6		
	33 7			02			
02124				*Roslyn Place, W.R., Private way, from	51		
Rosemary Street, W.R., Public way, fro				Chestnut Avenue to northwesterly.	19		
South Street to approximately 510 southeasterly at the M.B.T.A. Railroad.	11				16 2		
6	10 2			02130			
02130	2			*Ross Place, S.B., Private way, from 130	0		
*Rosemere Court, W.R., Private way,	from			Street to easterly.	6 92		
between 12 and 24 Florence Stre	eet to				5		
approximately 125 feet northeasterly.	19 10			02127			
5 02131	2			*Ross Road, Dor., Private way, from 5 Gallivan Boulevard to 176 Minot Street.			
Rosemont Street, Dor., Public way, from	m 496			Gamvan Boulevard to 176 Minot Street.	16 93		
Adams Street to opposite 74 Train Street.				02124	7		
Odd	16 7						
	3 7			*Ross Way, B.P. Note; see Richard B. Ross Way.			
	02122			Rosselerin Road, Dor., Public way, from 40 D	aly		
Even	16 5			Street to opposite 112 Train Street.	16 73		
	3				7		
	7 02122			02122			
Rosemont Street, H.P., Public way, from	m 107			Rosseter Street, Dor., Public way, from Bowdoin Avenue to 39 Eldon Street.	96 14		
Taunton Avenue to 19 Tileston Street.	18 55				44		
	8			02121	3		
02126				Rossmore Road, W.R., Public way, from 2	281		
Roseway , W.R., Public way, from 470 Street to approximately 506 feet southeast				Forest Hills Street to 3520 Washington Street.	11 86		
3	62			02130	2		
02130				Roswell Street, Rox., Public way, from			
Rosewood Street, Dor., Public way, from				Langdon Street between George Street a Norfolk Avenue opposite Cedric Street			
Cummins Highway to 27 Rector Road.	18 44			opposite 89 Shirley Street.	8 67		
	8				3		
02126				02119			

* Roogenont Place, Rox., Private way, from apposite 1926 Columbus Avenue nar 22 West approximately 238 rear north-assterly of 10 10 10 10 10 10 10 10 10 10 10 10 10	Street	WdPrec	Dist PWD Zip	Street	Wd	Prec Dist PWD
0119 02120 02120 Rondu Hill Street, Rox, Public way, from 60 Rochury, Street, Rox, Public way, from Anita 02130 1-321, 2-286 9 * Kowe Court, W.R., Private way, from 134 0119 02130 0119 * Kowe Street, IN R, Public way, from 104 02130 0119 0119 * Kowe Street, W.R., Private way, from 134 0119 0219 0219 5 2 0219 0219 0219 5 2 0219 0219 0219 5 2 0219 0219 0219 5 2 02119 0219 0219 5 2 02119 0219 0219 5 2 02121 02121 02119 5 2 02121 02121 02121 02121 Codd 13 02121 02121 02121 02121 Codd 14 2 02124 02131 02131 02131 02131 02131 02131 0	opposite 1926 Columbus Avenue near 22	West 11			Malcolm X Boulevard and Roxbury Street approximately 238 feet northeasterly.	to 9 57
Output Round Hill Street, Rox., Public way, from Ania Terrace to Malcolm X Boulevand and after an interval. from and S Malcolm X Boulevand and 2349 Washington Street. 02130 10 *Rowe Court, W.R., Private way, from 134 02131 1 *Rowe Street, 0.45 Rowe Street. 0 02130 7 *Rowe Street, W.R., Public way, from 161 Brown Avenue to poposite 71 Seymour Street. 0 02131 10 Street, Dor., Public way, from 66 Cualing Avenue to 90 Hancock Street. 0 02125 2 *Rowe Court, W.R., Private way, from 65 Cualing Avenue to 90 Hancock Street. 0 02125 1 02130 2 *Rowel Street, Dor., Public way, from 65 Cualing Avenue to 90 Hancock Street. 0 02125 2 02126 1 02130 2 *Rowel Street, Dor., Public way, from 13 Unon Avenue to northwesterfy. 11 02126 2 7 02124 *Rower Name, Hy, Private way, from 76 	00110					10
02130 1.321, 2.286 9 *Rowe Court, W.R., Private way, from 134 7 10 Sove Street, W.R., Public way, from 14 10 10 Rowe Street, J. 19 22 - 316 11 02131 10 10 Rowe Street, J. 19 10 10 Source to opposite 71 Seymour Street 19 10 02131 2 Roxton Street, Dor, Public way, from 150 02131 13 10 Source to 90 Hancock Street. 13 Odd 13 02125 02121 Rowel Street, Dor, Public way, from 65 02121 Collage Road to near 500 Lincoin Street. 21 Vinon Avenue to northwesterly. 11 02125 02124 * Rowen Street, Dor, Public way, from opposite 32 02130 2 * Rowen Street, Dor, Public way, from opposite 33 0214 83 * Rower Street, Dor, Public way, from opposite 33 02130 2 * Rower's Wharf, B.P. Private way, from 4 0214 2 * Rower's Wharf, B.P. Private way, from 3 02124 2 * Rower's Wharf, B.P. Private way, from 3 02130 1	Round Hill Street, Rox., Public way, fro	10 66			Roxbury Street, Rox., Public way, from An Terrace to Malcolm X Boulevard and after interval, from near 55 Malcolm X Boulevard	an
*Rove Court, W.R., Private way, from 134 Rove Street, D48 Rove D4 Rancek Street, D48 Rove	02130	10				
						7
21312Rove Street, NR, Public way, from 161 Brown Avenue to opposite 71 Seymour Street.19521052106213110Cashing Avenue to 90 Hancock Street.10Odd13Cashing Avenue to 90 Hancock Street.10Odd130212510Even130212510Fven130212510810102111112111312141215131614171417141814191419141014101411151115111512141415151515161617171818181914191410141014111512101412141613161417151616171718181819141914101510141116121416141715 <t< td=""><td></td><td>10</td><td></td><td></td><td></td><td></td></t<>		10				
Avenue to opposite 71 Seymour Street. 19 02119 5 2 02131 00 6 00 02131 00 0d 13 0dd 13 02125 14 02125 19 02130 13 *Roven Court, W.R., Private way, from 13 02134 Union Avenue to orthwesterly. 11 02125 14 02130 12 Roven Street, Dor., Public way, from opposite 32 15 Bushnell Street to 21 Carruth Street. 16 16 14 17 10 18 10 19 10 2124 76 10 2130 Roye Street, Dor., Public way, from 14 10 1 10 1 10210 1 Rowes Street, Dor., Public way, from 14 11 10 1210 1 Rowes Street, Dor., Public way, from 14	02131					1 7
52Roxin Street, Dor, Public way, from 150 Genway Street to 99 Greenwood Street.24 2Rowell Street, Dor, Public way, from 65 Cushing Avenue to 90 Hancock Street.3 2121 Rowell Street, Dor, Public way, from 65 Cold22Odd13 Coldge Road to near 500 Lincoln Street. Odd22 						
Rowell Street, Dor, Public way, from 653Odd136Odd632121Royal Street, Bri., Public way, from opposite 53Coolidge Road to near 500 Lincoln Street.0212502125Even13021259* Roven Court, W.R., Private way, from 1302134Union Avenue to northwesterly.11021307Rowena Street, Dor, Public way, from poposite35 Bushnell Street to 21 Carruth Street.160212470213072021307202130720213072021302awee's Wharf, B.P., Private way, fromAtlantic Avenue between East India Row and Seaport Boulevard opposite I 1617021107Rowe's Street, Dor, Public way, from 94100107117021207021307* Rowe's Street, Dor, Public way, from 941011071021207202120720212072021207202120720212072021207202120720212072021207202120720212072021207202120720212072021207202120720212072021207 <t< td=""><td>5</td><td>10</td><td></td><td></td><td>Glenway Street to 99 Greenwood Street.</td><td>14</td></t<>	5	10			Glenway Street to 99 Greenwood Street.	14
Odd13 6 3Royal Street, Bri., Public way, from opposite 53 Coolidge Road to near 500 Lincoln Street. Odd22Even13 5 71 4 4021251 9*Rowen Court, W.R., Private way, from 13 Union Avenue to northwesterly. 202134 9Uiton Avenue to northwesterly. 21 92021304 4 02134Rowena Street, Dor., Public way, from opposite 35 Bushnell Street to 21 Carruth Street. 7 021246 83 7 7*Rowe's Wharf, B.P., Private way, from 4 0211083 7 7Rowe's Wharf, B.P., Private way, from 94 Houghton Street to Worrell Street near Pope's Hill Street. 3 20212280 61 7 7Rowea Street, Dor., Public way, from 94 Houghton Street to Worrell Street near Pope's Hill Street.61 7 7 62 7021207 7Rowas Street, I.P., Public way, from 1467 River Street to opposite 27 Sunnyside Street. 5 2021267 202122Rosana Street, I.P., Public way, from 1467 River Street to opposite 27 Sunnyside Street. 19 5 202167 2122Rosana Street, I.P., Public way, from 1467 River Street to opposite 27 Sunnyside Street. 18 5 22 58 8		n 65				
6Royal Street, B.n., Public way, from opposite 53021250Even135021256*Rowen Court, W.R., Private way, from 1302134Union Avenue to northwesterly.110102021304702134Rowena Street, Dor., Public way, from opposite3021247*Rowe's Wharf, B.P., Private way, from70213470213487021303877021348702130387716910107111011101210131014111412151116121712187191210710131114121414141516161717181818191510161112121613161417151816191719181919101010111012216131614<		13				
Even13 513 114 113 13 1013 10212514 102134*Rowen Court, W.R., Private way, from 13 Union Avenue to northwesterly.11 10 1202134*Rowen Street, Dor., Public way, from opposite 35 Bushnell Street to 21 Carruth Street.16 1602134*Rowe's Wharf, B.P., Private way, from 121083 702130*Rowe's Wharf, B.P., Private way, from 121016 1102134Rowe's Wharf, B.P., Private way, from 121035 12Rowe's Street, Dor., Public way, from 94 Hulphton Street to Worrell Street near Pope's 1102130Rowley Street, Dor., Public way, from 94 Hulphton Street to Worrell Street near Pope's 1102130Rowley Street, Dor., Public way, from 1467 River Street to opposite 27 Sunnyside Street, 18 1370 2122Rosana Street, H.P., Public way, from 1467 River Street to opposite 27 Sunnyside Street, 18 19 5 2136858		6 3			Coolidge Road to near 500 Lincoln Street.	
Even13 7 34 22 		-				1
3 02125Even22 2 9*Rowen Court, W.R., Private way, from 13 Union Avenue to northwesterly.11276 0213076Royce Road, Bri., Public way, from 29 Brainerd Road to 1246 Commonwealth Avenue.2102130837Rowen Street, Dor., Public way, from opposite 35 Bushnell Street to 21 Caruth Street.1620772130* Rowe's Wharf, B.P., Private way, from Atlantic Avenue between East India Row and Scaport Boulevard opposite High Street.3620130Rowley Street, Dor., Public way, from 94 Houghton Street to Worrell Street near Pope's Hill Street.61760212070213076Rowley Street, Dor., Public way, from 94 Houghton Street to Worrell Street near Pope's Hill Street.167677021227Rozella Street, H.P., Public way, from 1467 River Street to opposite 27 Sunnyside Street.165358225	Even	-				4
*Rowen Court, W.R., Private way, from 13 Union Avenue to northwesterly.11 76 2021340213076 2Royce Road, Bri., Public way, from 29 Brainerd Road to 1246 Commonwealth Avenue.21 2130Rowena Street, Dor., Public way, from opposite 35 Bushnell Street to 21 Carruth Street.16 83 7 70213402134*Rowe's Wharf, B.P., Private way, from Atlantic Avenue between East India Row and Seaport Boulevard opposite High Street.3 61 20213002130Rowley Street, Dor., Public way, from 94 Houghton Street to Worrell Street near Pope's Hill Street.61 1 20213002130Rowley Street, H.P., Public way, from 1467 River Street to opposite 27 Sunnyside Street.18 19 5 2Roy Street, H.P., Public way, from 25 Lodgehill Road to 161 Sherrin Street.18 22 235 021368 258		3				22
Union Avenue to northwesterly.112762223502130259Rowena Street, Dor., Public way, from opposite35 Bushnell Street to 21 Carruth Street.1683830212476* Rowe's Wharf, B.P., Private way, from Atlantic Avenue between East India Row and Seaport Boulevard opposite High Street.30211061Rowley Street, Dor., Public way, from 9416Houghton Street to Worrell Street near Pope's Hill Street.1675321220212270212473021307Rowley Street, H.P., Public way, from 94Houghton Street to Worrell Street near Pope's Hill Street.1675302122702124535858585858						
2Index and the last of the l		11				34
Rowena Street, Dor., Public way, from opposite 35 Bushnell Street to 21 Carruth Street.16 83 735 Bushnell Street to 21 Carruth Street.16 83 7021247 76*Rowe's Wharf, B.P., Private way, from Atlantic Avenue between East India Row and Seaport Boulevard opposite High Street.3 61 61 02110Rowley Street, Dor., Public way, from 94 Houghton Street to Worrell Street near Pope's Hill Street.61 61 53 7021227 02122Roxana Street, H.P., Public way, from 1467 River Street to opposite 27 Sunnyside Street.18 19 5 558	02120				Road to 1246 Commonwealth Avenue.	21
35 Bushnell Street to 21 Carruth Street. 16 83 7 7 7 02124 7 76 *Rowe's Wharf, B.P., Private way, from Atlantic Avenue between East India Row and Seaport Boulevard opposite High Street. 3 76 02110 61 2 02130 Rowley Street, Dor., Public way, from 94 10 02130 Houghton Street to Worrell Street near Pope's Hill Street. 16 53 02122 7 53 7 Roxana Street, H.P., Public way, from 1467 19 5 8 5 8 22 5 8		.,				
7Avenue to 39 Lamartine Street.100212476*Rowe's Wharf, B.P., Private way, from Atlantic Avenue between East India Row and Seaport Boulevard opposite High Street.02130861021300211061000000000000000000000000000000000		16				
*Rowe's Wharf, B.P., Private way, from Atlantic Avenue between East India Row and Seaport Boulevard opposite High Street.02130Atlantic Avenue between East India Row and Seaport Boulevard opposite High Street.302130021106102130Rowley Street, Dor., Public way, from 94 Houghton Street to Worrell Street near Pope's Hill Street.16Note; this bridge, is under the care, control and custody of the MassDOT.Roxana Street, H.P., Public way, from 1467 River Street to opposite 27 Sunnyside Street.185358225822558	02124	7				10 76
Seaport Boulevard opposite High Street.3Roy Smith Bridge, Dor., that portion of the Southeast Expressway, over the Neponset River, connecting with the Sargent William G. Walsh Memorial Expressway. 					02130	2
Rowley Street, Dor., Public way, from 94 Houghton Street to Worrell Street near Pope's Hill Street.Note; this bridge, is under the care, control and custody of the MassDOT.Roxana Street, H.P., Public way, from 1467 River Street to opposite 27 Sunnyside Street.16 53 77 02122Roxana Street, H.P., Public way, from 1467 River Street to opposite 27 Sunnyside Street.18 19 5 87 22 558 22 558 8	Seaport Boulevard opposite High Street.	3 61			Southeast Expressway, over the Neponset Riv connecting with the Sargent William G. Wa	er,
Hill Street.16 53 7Rozella Street, Dor., Public way, from 440 Adams Street to opposite 15 Elmdale Street.021227 	Rowley Street, Dor., Public way, from					nd
0212202122Roxana Street, H.P., Public way, from 1467 River Street to opposite 27 Sunnyside Street. 18 1902122586226585	Hill Street.	16 53				16 53
River Street to opposite 27 Sunnyside Street.18Ruffing Street, H.P., Public way, from 251919Lodgehill Road to 161 Sherrin Street.1858220213658		1467			02122	1
02136 5 8		et. 18			Lodgehill Road to 161 Sherrin Street.	18
		8			5	

Street	WdPrec	Dist PWD Zip	Street	Wd	Prec Dist PWD
Rugby Road, Dor., Public way, from Cummins Highway to 149 Greenfield R				*Private way, from 89 Chesbrough Ro Sanborn Avenue.	ad to 106
1 - 23, 2 - 46	18			1 - 19	20
	21				5
	5 8				6
	02126				6
25 - 41	18			2 20	02132
	6			2 - 20	20 17
	5				6
	8				6
	02126				02132
Rugdale Road, Dor., Public way, from 1	4 Valley			23 - 37, 24 - 32	20
Road to 1020 Washington Street.	-				13
Odd	17				6
	13				6 02132
	3 7				02132
	02124			Rundel Park, Dor., from 297 Ashmont	Street to
Even	17			near 40 Elmer Road.	~
2.101	4			Public way, from 297 Ashmont	street to
	3			approximately 253 feet southeasterly.	
	7			*Private way, from the end of the publ	
	02124			near 40 Elmer Road.	16
Rugg Road, Bri., Public way, from 84 l	Braintree				83 7
Street to 441 Cambridge Street.	22			02124	1
	29			02124	
	4			*Running Brook Road, W.R., Private	way, from
02134				69 Woodley Avenue to opposite 136	
Ruggles Court, Rox., Public way, from	opposite			Avenue.	20
13 Ruggles Street to approximately					36
southwesterly.	9			02122	6
	57			02132	
02119	10			Rusfield Street, Rox., Public way, from Allerton Street to 953 Massachusetts A	venue. 8
Ruggles Street, Rox., Public way, from	opposite				67
499 Huntington Avenue to 1175 Tremo				02110	10
opposite Whittier Street and after an				02119	
from opposite 1155 Tremont Street at C	olumbus			Rushmore Street, Bri., from 97 Acad	emy Hill
Avenue to 2193 Washington Street.	0			Road to 28 Mt. Vernon Street.	
1 - 237, 148 - 238	9 4			Public way, from 97 Academy Hill	Road to
	7			approximately 420 feet northwesterly.	
	10			*Private way, from the end of the publ	
	02119			28 Mt. Vernon Street.	22
2 - 40	9				99 4
	5			02135	4
	7				
	10 02119			Ruskin Road, H.P., Private way, from	
42 - 144	9			Avenue at 129 Wood Avenue to 9	19 Farrar
12 111	5			Avenue. Note; the portion of Ruskin Road,	from 00
	7			Farrar Avenue to approximately	
	10			northerly, is open to public travel.	18
	02120			, , , , , , , , , , , , , , , , , , ,	85
245 - 379, 250 - 380	4				8
	9			02136	
	7 10			Ruskin Street, W.R., Public way, f	rom 225
	02115			Corey Street to between 608 and 6	
				Street.	20
Rumford Road, W.R., from 367 Baker	Street to				20
106 Sanborn Avenue. Public way from 367 Baker Street	to 06			6	6
Public way, from 367 Baker Street Chesbrough Road.	10 90			02132	

Street	WdPrec	Dist PWD Zip	Street	Wd	Pre
Ruskindale Road, H.P. opposite 40 Ralston Road 1 - 165, 2 - 164 171 - 211, 172 - 210	l to 122 Wood Avenue. 18 6 5 8 02126			Rutherford Avenue, Chsn., Public way New Rutherford Avenue near City Squar Union Street and after an interval, from Rutherford Avenue near West School S 24 Cambridge Street at Sullivan Square. 1 - 269, 2 - 330	re to 31 n New
	5 5 8 02126			277 - 419	1 02129 2 6 1
Russell Street, Chsn., 1 Auburn Street to 36 Pearl 1 - 15, 2 - 16	5,			350 - 628, 425 - 627	1 02129 2 7
15B - 49	1 02129 2 6			*Ruthven Park, Rox., Private way, fr	1 1 02129 rom 71
18 - 120, 93 - 119	1 02129 2			Ruthven Street to southwesterly.	12 97 10
51 - 91 1/2	6 1 02129 2 5 1 1			Ruthven Street, Rox., Public way, from Hill Avenue to 346 Walnut Avenue. 1 - 25, 2 - 106	55 Elm 12 8 7 10
Russett Road, W.R., Publ Road to the Boston and Line.	d Brookline Boundary			53 - 187, 122 - 198	02121 12 9 7 10
1 - 75, 2 - 76 80 - 180, 83 - 185	20 7 6 02132 20			Rutland Square, B.P., Public way, fro Columbus Avenue to 705 Tremont Street.	02121 om 488
	19 6 6 02132			02118 Rutland Street, B.P., Public way, fro Tremont Street to near 1601 Washington S Odd	
Rustic Road, W.R., Pu Bellevue Street to 52 Emm 6 02132				Even	1 2 1 02118 9
Rustlewood Road, W.R., Corey Street to appr southwesterly.					2 7 1 02118
6 02132 Ruth Street, E.B., Publi Street to 210 Marginal S				Rutledge Street, W.R., Public way, fr Bellevue Street to 167 Park Street. 1 - 29, 2 - 12	20 11
02128	1 11 9			16 - 30	9 6 02132 20 14
				1	

Prec Dist PWD Zip

Street	WdPrec	Dist PWD Zip	Street	Wd	Prec Dist PWD	Zip
	9 6 02132			Ryan Road, Bri., Public way, from near Keenan Road to approximately 96 northeasterly and approximately 150		
Ruxton Road, Dor., Public way, from Road to 21 Rugby Road.				southwesterly.	22 12	
Odd	18 21			9 02135	4	
	5 8 02126			Ryder Hill Road, Bri., Public way, from Brayton Road to approximately 176 southwesterly.		
Even	18 6			southwesterry.	49 4	
	5 8			02135		
	02126					



Street	WdPrec	Dist PWD Zip	Street	Wd Prec	Dist PWD Zip
Sachem Street, Rox., Public way, Calumet Street to 80 Parker Hill Avenu					21 1
1 - 19, 2 - 12	10			02113	
	3 8 10 02120			Salem Street, B.P., Public way, from 4 Street to near 46 Cross Street betwee Street and Hanover Street.	
16 - 42, 35 - 41	10			1 - 169, 2 - 76	3
	5 8 10				3 1 1
46 90 47 91	02120				02113
46 - 80, 47 - 81	10 4 8 10			78 - 134	3 4 1
	02120				02113
Sackville Street, Chsn., Public way, Bunker Hill Street to 354 Medford Stre	et. 2 51			136 - 160	3 3 1
02129	1				02113
Saco Street, Dor., Public way, from 12 Avenue to approximately 297 feet north				162 - 202, 171 - 211	3 2 1
2	16 37				1 02113
02122				Salem Street, Chsn., Public way, from	
Safford Street, H.P., Public way, f Metropolitan Avenue to 175 Wood Ave	nue. 18			Street to 271 Main Street.	2 61 1
	85 8			02129	
02136 Sagamore Street, Dor., Public way,				Salem Street Avenue, Chsn., Public 108 High Street to 8 Salem Street.	way, from 2 61
Savin Hill Avenue to opposite 52 Sudar 1 - 31, 2 - 50	n Street. 13 9			02129	1
	3 3 02125			*Salem Hill Court, Chsn., Private opposite 7 Holden Row to 8 Pearl Stre	et. 2 61
35 - 49	13 10 3			02129	1
51 - 75, 54 - 74	3 02125 13			*Salerno Place, S.B., Private way, from Seventh Street to northerly.	n 528 East 7 22
	8			02127	5
	3			02127	
Salcombe Street, Dor., Public way,	02125 from 108			Salina Road, Dor., Public way, from Hill Street to 12 Southwick Street.	n 5 Pope's 16 73
Cushing Avenue to 125 Stoughton Stree Odd	et. 13			02122	7
Odd	6			02122	
	3 3			*Salisbury Park, Dor., Private way, Park Street to northwesterly.	16
Even	02125 13				13 7
Even	9			02122	/
	3			Salman Street, W.R., Public way,	from 39
	3 02125			Crosstown Avenue to opposite 42 Road.	3 Fairlane 20
Salem Court, B.P., Private way, from 1 Street to southeasterly.	83 Salem 3				15

Street	WdPrec	Dist PWD Zip	Street	Wd Prec	Dist PWD Zip
6 02132	10			*Sandpiper Lane, W.R., Private way, 1 Kingbird Road to Osprey Way.	from 14
Salt Lane, B.P., Public way, from Creek S					94 7
at Scott Alley to 25 Union Street.	3 61			02124	7
	1			Sanford Street, Dor., Public way, from 49 C	edar
02108				Street to 1221 Washington Street.	17
Salutation Street, B.P., Public way, from Commercial Street to 439 Hanover Street.	n 372 3			3	14 7
commercial street to 459 manover street.	11			02126	
02109	1			*Sanford Street, H.P., Private way, from	64
Sammett Avenue, W.R., Public way,	from			Vallaro Road to the Boston and Ded	
Toppan Avenue to approximately 290	feet			Boundary Line. Odd	18
northerly and approximately 260 feet south	erly. 18				19
7	52				5 8
02131					2136
	167			Even	18 20
Samoset Street, Dor., Public way, from Centre Street to 144 Welles Avenue.	1 107				5
	33 7			02	8 2136
02124	/			Sanger Street, S.B., Public way, from 474	East
*Samuel Morse Way, Chsn., Private way	from			Eighth Street to 447 East Seventh Street.	7
25 Corey Street to 66 Decatur Street.	2				32 5
	21 1			02127	
02129	I			San Juan Street, B.P., Public way, from Shawmut Avenue to 419 Shawmut Avenue.	9 12
Sanborn Avenue, W.R., Public way,				02118	1
opposite 18 Tarleton Road to 366 Ve Street.	rmont			Santuit Street, Dor., Public way, fron	1 9
1 - 139, 64 - 140	20			Roseland Street to 156 Welles Avenue.	16
	13 6				33 7
	6			02124	
2 - 60	02132 20			Saranac Street, Dor., Public way, from	
	5			Adams Street to 155 Minot Street.	16 93
	6 6			02122	7
	02132			02122	
143 - 153, 144 - 154	20 17			Saratoga Place, E.B., Private way, from oppo 13 Saratoga Street to northwesterly.	osite 1
	6				61
	6 02132			02128	9
Sanderson Place, Bri., Public way, fro				Saratoga Street, E.B., Public way, from Cen	ntral
Faneuil Street to approximately 345	feet			Square at 219 Border Street to the Boston	
southwesterly.	22 12			Winthrop Boundary Line. 1 - 259, 2 - 258	1
9	4			1 237, 2 230	6
02135					1 9
Sandgrav Road, Chsn., Public way, from Rutherford Avenue opposite 46 Ruth					2128
Avenue to approximately 365 feet southwe				301 - 601, 302 - 586	1 10
	21 11				1
	11			00	9 2128
02129					-

Street	WdPrec	Dist PWD Zip	Street	Wd	Prec	Dist PWD Zip
588 - 864, 603 - 863	1					5
	11					7
	1			10.000		02126
	9 02128			136 - 250), 139 - 249	18 21
865 - 979, 866 - 986	1					5
	13					7
	1					02126
	9			Saville Street.	W.R., Public way	from 334 Park
992 - 1276, 993 - 1275	02128 1				Woodard Road t	
<i>yyz</i> 1270, <i>yys</i> 1275	12			Street.		• •
	1			Odd		20 11
	9					6
	02128					6
*Sargent Crossway, W.R., Private wa	y, from					02132
329 Perkins Street to the Boston and B	rookline			Even		20 10
Boundary Line.	19					6
	36 2					6
02146	2					02132
	of the			Savin Street,	Rox., Public way	, from opposite
Sargent Square, Rox., at the junction entrance to Franklin Park, Seaver Str				270 Blue Hill	Avenue to 390 Wa	
Walnut Avenue.	12					67
	87			02119		10
02120	2					
02130					enue, Dor., Publi et to and then arou	
Sargent Street, Dor., Public way, f				432 Savin Hill		
Hartford Street to 94 Howard Avenue.	13 47				idge, crossing over	er the Southeast
	3				nd the M.B.T.A. R	
02125					Marr Bridge, this ol and custody of t	
Sargent's Wharf, B.P., Private way	. from			1 - 37	of and custody of t	15
opposite 266 Commercial Street at the						4
Eastern Avenue.	3					3
	11 1					3 02125
02109	1			2 - 82		13
	emorial			-		9
Sargent William G. Walsh M Expressway, Dor., the portion of the S						3
Expressway, from its connection w						3 02125
General Casimir Pulaski Skyway to t	he Roy			39 - 81		15
Smith Bridge.	0.0 <i>m</i> t = 0.1					6
Note; this expressway, is under the care, and custody of the MassDOT.	, control					3
-	507					3 02125
Saunders Street, Bri., Public way, fr Cambridge Street to 78 North Beacon St				83 - 389,	84 - 432	13
Cumphage bucct to 76 North Deacon St.	69					10
	4					3
02134						3 02125
Savannah Avenue, Dor., from 118 Almos	nt Street				urt, Dor., Public venue to approxir	
to 700 Cummins Highway. Public way, from 118 Almont Street	to 25			northeasterly.	ende to approxim	13
Monterey Avenue and after an interval						10
point approximately 124 feet north				3		3
between 57 and 75 Messinger Street	to 700			02125		
Cummins Highway.	100000 Å-				ne, Dor., Private	
*Private way, from near 20 Monterey Av a point approximately 124 feet north				Savin Hill Ave	enue to southeaster	ly. 13 10
between 57 and 75 Messinger Street.	10451 01			3		3
1 - 137, 2 - 132	18			02125		
	3					

Street	WdPrec	Dist PWD Zip	Street	Wd Prec	Dist PWD Zip
*Savin Hill Terrace, Dor., Private way 225 Savin Hill Avenue to southeasterly.	13 10			*Sayward Place, S.B., Private opposite 19 Woodward Street to no	rtheasterly. 7 52
3 02125	3			02127	5
Savoy Street, B.P., Public way, from Harrison Avenue to 1284 Washington Stree	et. 3 72			Sayward Street, Dor., Public way, t 61 Bird Street to 468 Columbia Roa	ad. 15 13
02118	1			02125	3
Sawyer Avenue, Dor., Public way, fro Cushing Avenue to 85 Pleasant Street. 1 - 113, 20 - 78	om 95 13 9 3 3			Schiller Road, W.R., Public wa Rockland Street to the Boston Boundary Line. 6 02132	
80 - 114	02125 13 6 3 3			Schiller Street, Rox., Public wa Heath Street to 91 Minden Street.	y, from 188 10 66 10
	02125			02130	
*Sawyer Terrace, Bri., Private way, fr Ashford Street to approximately 255 northeasterly.				Schirmer Road, W.R., Public wa Church Street to 121 Willow Street 1 - 89, 2 - 88	20
1 - 15, 16 - 20	21 3 9				19 6 6 02132
2 - 12	4 02134 21 4 9			92 - 126	20 18 6 6
	4 02134			93 - 125	02132 20 20 6
Saxton Street, Dor., Public way, from 67 R Street to 84 Savin Hill Avenue. 1 - 83, 58 - 76	13 10 3 3			School Street, B.P., Public way, fror Street to 283 Washington Street. Note; there is a branch to School S	6 02132 n 58 Tremont treet, from 10
2 - 56	02125 13 9 3			School Street to 315 Washington St 02108	reet. 3 61 1
87 - 115, 90 - 120	3 02125 13 8 3			School Street, Bri., Private way, fr Waverly Street to southwesterly.	rom 46 South 22 59 4
	3			02135	
Saybrook Street, Bri., Public way, from Dustin Street to 218 Market Street. 02135	02125 n 102 22 69 4			School Street, Chsn., Public way, 1 220 and 230 Bunker Hill Street Street. 1 - 21	
*Saybrook Terrace, Bri., Private way, fr Saybrook Street to northeasterly.	22			2 - 22	1 02129 2
02135	69 4				6 1 1 02129

Street	WdPrec Dist	PWD Zip S	Street	Wd Prec	Dist PWD Zip
26 - 90, 27 - 91	2 5 1 1			Schuyler Street, Rox., Public way, from Blue Hill Avenue to 90 Elm Hill Avenue.	515 12 77 10
	02129			02121	
School Street, Dor., Public way, from 7 Street at Thane Street to 427 Washington	0 Harvard on Street. 17			*Science Drive, Bri., Private way, fi Academic Way to Stadium Road.	rom 22
1	43				19 4
02124				02134	
School Street, Rox., W.R., Public v between 170 and 186 Amory Stree Walnut Avenue.				Scollay Square, B.P., Public way, from C Street and Tremont Street to Somerset Street Sudbury Street.	and 3
1 - 91, 2 - 90	11				61 1
	5 7			02114	
	2 02119			Scotia Street, Rox., Public way, from 40 Da Street to St. Cecilia Street.	4
94 - 188, 95 - 179	11 4				68 1
	6			02115	1
	2 02119			Scott Alley, B.P., Public way, from Creek Squ at Salt Lane to 24 North Street.	3
*School Street Place, W.R., Private					61 1
16 Cleaves Street to 37 School Street.	11 57			02108	•
02119	2			*Scott Place, S.B., Private way, from 708 Fifth Street to northerly.	East 6
*School House Court, Chsn., Private	way, from			5	82
Charles Street Place to approximately southeasterly.	2 177 feet			02127	5
02129	71 1			Scottfield Road, Bri., Public way, from 1 Commonwealth Avenue to 208 Kelton Street	
*Schortmann's Terrace, W.R., Priv	vate way,			02134	4
from opposite 27 Goethe Street to 65 Street.	Rockland 20			Scribner Road, H.P., Public way, from	
6	15 6			Sunnyside Street to approximately 194 northwesterly.	18
02132	-			-	19 8
*Schrepel Place, S.B., Private way,	from 550			5 02136	8
East Third Street to northerly.	6 52			Seaborn Street, Dor., Public way, from 74 Ce Street to 45 Kenwood Street.	ntre 17
02127	5				64 7
Schroeder Plaza, Rox., near 1199 Trem between Prentiss Street and Ruggles St				02124	
Note: this is the location of the City Police Headquarters.				*Seafood Way, S.B., Private way, from Kennedy Avenue to northeasterly.	Fid 6
ronoe rieuquarters.	47				12
02120	10			02210	5
				Seager Court, Bri., Private way, from 16 Fan	euil
*Schubert Street, W.R., Private way, a Washington Street to approximately				Street to southwesterly.	22
northwesterly at the West Roxbury Par	kway. 20			9	12 4
	95 6			02135	
02131	-			Seaport Boulevard, B.P., S.B., Public way, fi 440 Atlantic Avenue to D Street at 212 North Avenue.	

Street	WdPrec	Dist PWD Zip	Street	Wd P	rec	Dist PWD Zip
Note; the portion of Seaport Boulevard, fre Street to D Street at 212 Northern Avenue	ie, is				021	3 21
under the care, control and custody or M.P.A.	61 5			Seaver Street, E. Sumner Street to 1		03 1 11
02210	3			02128		9
Seaport Lane, S.B., Private way, from Con Street between D Street and World Trade C Avenue to 200 Seaport Boulevard. Note; this lane, is under the care, contro	enter			Seaverns Avenue,		
custody of the M.P.A.	6 12			02130		2
02210	5				e, E.B., Public way, fro in Road to 99 Orient Avenu	
Searle Road, W.R., Public way, from 8 Grange Street to opposite 78 Maplewood St	reet.			14		1 19
10	20 66			02128		
02132				*Sea View Terrac Savin Hill Avenue	e, Dor., Private way, from 3 to northeasterly.	49 13
Seattle Street, Bri., Public way, from Cambridge Street to approximately 398 northwest of 46 Hopedale Street.	feet 22			3 02125		10 3
02134	19 4			Street between Fi	hsn., Private way, from Six rst Avenue and Third Aven et between First Avenue a	ue
*Seaver Place, B.P., Private way, from Tremont Street to opposite 80 Warrenton St				Third Avenue. 02129		2 21 1
02116	21				H.P., Public way, from 1 N Fairmount Avenue to Wali	
Seaver Square, Rox., at the junction of C Street and Ruggles Street.	Cabot 9 47			Street.		18 13 8
	10			02136		
02120 Seaver Street, Dor., Rox., Public way, fro Erie Street to 366 Walnut Avenue. 2 - 44	m 37 12			Beaumont Street to		
52 - 88	8 7 10/2 2121 12 9 7			02124 Sedgwick Street, W A. Andrew Street 1 1 - 119, 100 -		19 6 6
0 94 - 304 and Franklin Park.	10/2 2121 12 7 7 10/2			2 - 88		19 9 6 2
0 315 - 365, 324 - 364	2121 14 3 4 3					64
380 - 432, 381 - 431	2121 14			5 02131		2
	6 4				., H.P., Public way, from 1 o 33 Mariposa Street.	96 18

Street	WdPrec Dist PWD Zip	Street	Wd Prec	Dist PWD Zip
	65 8		Avenue.	18 65
02126			02126	8
Segel Street, W.R., Public w Chestnut Avenue to approxim northwesterly. Odd			Semont Road, Dor., Public way, Dorchester Avenue to opposite 30 Road.	
	6 2		02124	7
	02130			C
Even	19 6 6 2		Senator Bolling Circle, W.R., Public 367 Harvard Street to 401 Harvard St	
	02130		02124	
Selden Street, Dor., Public way, f Avenue to between 920 and 952 1			Senders Court, H.P., Public way, fro Road to approximately 450 feet so and southwesterly.	
10	47		5	8
02124			02136	
Selkirk Road, Bri., Public v Chiswick Road to 143 Kilsyth Ro 1 - 25, 2 - 24			Sentry Hill Place, B.P., Private wa Revere Street to northeasterly.	5 48
	14 9		02114	1
44 - 58, 45 - 63	4 02146 21 13 9 4 02146		Service Place, Rox., Public way, fror A. Glynn Way at the rear of 133 So Street to approximately 146 feet north 02118	outhampton
*Selma Street, E.B., Private	way from 93		Service Road, E.B., from Lovell	Street to
Gladstone Street to 98 Orient Ave			Neptune Road. Note; this road, is under the care, custody of the MassDOT	control and 1
02128			1	10 9
Selwyn Street, W.R., from oppos Street to Morrison Street at the r			02128	
Street. Public way, from opposite 50 Farq Robken Road.			Seventh Street, Chsn., Public way, Avenue between Ninth Street and S to 38 Third Avenue.	ixthe Street 2
*Private way, from 1 Robken Ro				21 1
Street at the rear of 16 Weld Street 1 - 131, 66 - 132	20		02129	
,	1 5 6		Sewall Street, Rox., Public way, fro Avenue to 1466 Tremont Street.	10 28
2 - 64	02131 20		02120	10
2 01	4			
	5 6 02131		*Sexton Court, Dor., Private way, Boston Street to northwesterly.	7 92
Seminary Street, Chsn., Public			02125	3
Austin Street to opposite 16 Law	11 1		Seymour Road, W.R., Private opposite 6 Banks Street to 354 Corey	Street. 20
02129			6	17 6
Seminole Street, Dor., H.P., Pu 575 Cummins Highway to opp			02132	-

Street	WdPrec	Dist PWD Zip	Street	Wd	Prec	Dist PWD Zip
Seymour Street, W.R., Public way, from Brown Avenue to near 1017 Canterbury St	reet.			51 Roxbury S	nue, B.P., Rox., Po Street at Malcolm	
10	19 58			330 Tremont S 1 - 209	Street.	5 1
02131						1 2 1
Shabazz Way, Rox., Public way, from op 15 Bethune Way to 1130 Harrison Avenue	. 8 47			2 - 208		02118 3 8
02119	10					2 1
Shafter Street, Dor., Public way, from op 25 Vassar Street to 5 Waterlow Street.	24 3			211 - 333	3, 212 - 346	02118 3 7 2
02121	3					1 02118
Shandon Road, W.R., Public way, fro Franklin Hill Avenue to 45 Franklin Avenue.				335 - 453	3, 348 - 452	9 1 2 1
02124	7			454 - 534	4, 457 - 533	02118 9
Shanley Street, Bri., from 446 Washington to southwesterly at Rogers Park.Public way, from 446 Washington Str approximately 283 feet southwesterly.				535 674	5, 540 - 676	2 7 1 02118 9
*Private way, from the end of the public v southwesterly at Rogers Park.	way to 22 10			555 - 075	5, 340 - 070	3 7
9 02135	4			677 - 753	3, 686 - 750	10 02118 9
Shannon Street, Bri., Public way, from 63 Street to 230 Washington Street.	22 39					4 7 10 02119
02135	4			757 - 839	9, 762 - 840	9 5
Sharon Court, E.B., Private way, from Havre Street to northwesterly.	n 186 1 61 9					7 10 02119
02128	9			Shawmut Street	eet, B.P., Public to Coconut Grove	way, from 69 Lane. 5
Sharp Street, Dor., Public way, from 13 A Street to approximately 324 feet northeast the M.B.T.A. Railroad.				02116		12 1
02124	7			Street to the M	oad, E.B., from A.B.T.A. Railroad. om 124 Bayswater	-
*Shattuck Street, Rox., Private way, Binney Street between Children's Wa Francis Street to southeasterly.				Saratoga Stree Barnes Aven northeasterly a	et and after an int uue to approxima at the M.B.T.A. Ra	erval, from 127 ately 147 feet ilroad.
8 02115	10 10			Barnes Avenu	from 1132 Saratoge.	1 12
Shaughnessy Square, Rox. Note; see Herbert P. Shaughnessy Square.				1 02128		9
Shaw Street, W.R., Public way, from 1 Grange Street at 4 Brier Road to 14 Sp Street.	20 10				B.P., Public way, a seen 19 and 31 Snow	
6 02132	6					•

Street	WdPrec	Dist PWD Zip	Street	Wd Prec	Dist PWD Zip
Even	1 02113 3 3			Shepherd Avenue, Rox., Public way, Huntington Avenue to approximately southerly.	160 feet 10 48
	1 1 02113			02115	10
*Sheafe Street, Chsn., Private way, Cook Street to opposite 7 Cook Street C	from 12			Shepton Street, Dor., Public way, fr Dorchester Avenue to 51 Florida Street.	
02129	1			02124	
Sheffield Road, W.R., Public way,	from 96			*Shepton Terrace, S.B., Private way, East Eighth Street to southerly.	from 679 7
Selwyn Street to 22 Walter Street.	20 15 6			02127	12 5
02131	0				
Shelby Street, E.B., Public way, fr Lexington Street to 472 Saratoga Street.				Sherbrook Street, W.R., Public way, z La Grange Street to 189 Temple Street. 7 - 23, 8 - 24	
1 - 19, 2 - 20	1 9			, _2, 0 _1	12 6
	1				6
	9			27 50 50	02132
21 - 41, 22 - 38	02128			37 - 59, 58	20 13
21 11,22 30	10				6
	1 9				6 02132
	02128				0
Sheldon Street, W.R., Public way, fr Cummins Highway to opposite 53	Prospect			*Sheridan Place, Rox., W.R., Private v 97 Forbes Street to 100 Sheridan Street	
Avenue.	19 10			02130	2
5 02131	2			Sheridan Square, B.P., Rox., at the ju Albany Street and Northampton Street.	
Shenandoah Street, Dor., Public wa opposite 76 Carruth Street to Wessex Str	reet. 16			2/3	0
3	11 7			2/7	10
02124	1			02119	
*Shepard Court, H.P., Private way, f				Sheridan Street, Rox., W.R., Public w 376 Centre Street to 115 Chestnut Aven	ue. 19
Reservation Road to northeasterly.	18 12				16 2
5 02136	8			02130	
	S			*Sherman Court, S.B., Private way,	from 273
Shepard Place, Bri., Private way, the Shepard Street to northwesterly.	22			Athens Street to 338 West Broadway.	6 32
	38 4			02127	5
02135					
Shepard Street, Bri., Public way, from 8 Street to 256 Washington Street.	39 Union 22 38 4			*Sherman Road, W.R., Private was Independence Drive at the Boston and I Boundary Line to the Boston and I Boundary Line.	Brookline
02135				107 - 135, and all of the even num	
Shepard Way, Bri., Private way, f	from 36				20 6
Shepard Street to southeasterly.	22 38				6 02167
02125	4			*	
02135				*Sherman Square, Chsn., Private w near 3 Mystic Avenue between Dorrar	

Street	WdPrec	Dist PWD Zip	Street	Wd	Prec	Dist PWD Zip
and Sherman Street.	2			Note; see Govern	or Shirley Square.	
02129	71 1			Dudley Street 1	Rox., Public way, from to near 1033 Massach	
*Sherman Street, Chsn., Private way, fr 3 Mystic Avenue at Sherman Square Boston and Somerville Boundary Line.	to the 2 71			Avenue. 1 - 51, 2 - 50		8 5 7 3)2119
02129	1			55 - 171, 72		8
Sherman Street, Rox., Public way, from Street to 10 Rockland Street at Kensington						6 7 3
3	12 7				()2119
10 02119					V.R., Private way, from opposite and near 19 Ove	
*Sherman Street, W.R., Private way, Hawthorne Street to 182 Poplar Street.	from 61 19 10			6 02132		15 6
5 02131 Sharrin Street U.B. from 05 Data 6	6				hsn., Public way, from t to 526 Medford Street.	2
 Sherrin Street, H.P., from 95 Dale S opposite 18 Magee Street. Public way, from opposite 18 Magee Street Beechmont Street and after an interval point approximately 68 feet southwest Windham Road to a point approximation feet northeast of 120 Windham Road. 	et to 779 , from a t of 127				B., Private way, from opp Street to northwesterly a d.	
*Private way, from opposite 779 Bed Street to a point approximately southwest of 127 Windham Road and interval, from a point approximately northeast of 120 Windham Road to Street. 5 02136	68 feet after an 111 feet				Rox., Private way, from ue to opposite and near	9 331
*Sherwood Court, Rox., Private way, Shetland Street to 121 Shirley Street.	8 67				ce, Chsn., Private way, Street to northwesterly.	2 71
02119	3			02129		1
Sherwood Street, W.R., Public way, fr Cummins Highway to between 205 a Florence Street. 5 02131					bad, W.R., Private way, Street to 2 Veterans of Fo	
Shetland Street, Rox., Public way, fr Norfolk Avenue to 145 Shirley Street.	om 176 8 67 3				W.R., Public way, from 23 Kenton Road.	m 24 11 76 2
02119				02130		
Shipway Place, Chsn., Private way, fr First Avenue between Ninth Stree Thirteenth Street to Boston Harbor.					i., Public way, from op oad to 1847 Commonv	
02129	-			02135		Ŧ
Shirley Square, Rox.						

Street	WdPrec	Dist PWD Zip	Street	Wd	Prec	Dist PWD Zip
Sidley Road, W.R., Public way, from 84 C Street to approximately 219 feet southw Ardmore Rd. 11				Dorchester Av the South Bo southeasterly		hwesterly side of l, then from the uth Boston Haul
17 - 25	20 7 6 02132			183 - 275	5, 186 - 276	1 2 5 02127 6 3
Sierra Road, H.P., from 284 Neponset Parkway to 20 Riley Road.	Valley			277 - 383	3, 278 - 376	2 5 02127 6 4 2
 Public way, from 284 Neponset Valley Pa to approximately 200 feet northeasterly. *Private way, from the end of the public v 20 Riley Road. 5 	-			Northern Aver	Way, S.B., from nue. ray, is under the	5 02127 m D Street to
02136 Sigourney Street, W.R., Public way,	from			custody of the		6 12 5
opposite 79 Glen Road to 495 Walnut A Peter Parley Road. 1 - 25, 2 - 66	11 7 6 2				H.P., Public way, oximately 490 fe erly.	
From 27 Sigourney Street to V Avenue, on the southeasterly sig Sigourney Street only.				02136 *Simbroco Str	reet, W.R., Priva eet to approxim	te way, from 83
Silber Way, B.P., Public way, from Back between Deerfield Street and Granby Str 595 Commonwealth Avenue. 8 02215					d, Bri., Private wa to northeasterly.	ay, from 45 North 22 59 4
Silloway Street, Dor., Public way, from 7 N Street to between 115 and 125 Melville Av 3				Sixteenth Str Chelsea Street	reet, Chsn., Pul t to First Avenue.	blic way, from 2 21 1
02124				02129		
*Silva Place, Rox., Private way, fro Hazelwood Street to southwesterly.	m 30 12 67			Avenue to Thi	Chsn., Public wa ird Avenue.	y, from 34 First 2 21 1
02110	10			02129		
02119 *Silver Place, B.P., Private way, from Charles Street to easterly.	5 58			Prospect Streenorthwesterly.	I, H.P., Public eet to approxin	
02114	1			02136		

9 4

22 1 9

02134

From north of Babcock Street to Everett

Street	WdPrec	Dist PWD Zip	Street	Wd Prec	Di
Slayton Way, Rox., Public way, from I Street at Columbus Avenue to approxi	mately			02113	1
455 feet southerly, easterly and southerly.	11 27 10			Snow Place, B.P., Private way, from Street to 82 Hawley Street.	85 Arch 3 61
02119				02110	1
				Snow Street, Bri., Public way, from Street to 212 Washington Street.	22 39
				02135	4
Sleeper Street, S.B., Public way, from Congress Street to opposite 12 No Avenue. Note; there is still a portion of the o	orthern			Snowden Way, W.R., Public way, from Bolling Circle to 45 Senator Bolling C	
Sleeper Street (before it was reloca	ted in			02124	/
"2012"), that runs parallel with the location of Sleeper Street, (from N- Avenue to below Seaport Boulevard), that a public way. Note; see Old Sleeper Street	orthern t is still t. 6 12			Snow Hill Street, B.P., Public way, from 109 Charter Street to 101 Prince Street 1 - 23, 2 - 38	t. 3 3
02210	5				1 1
Slocum Road, W.R., Public way, from 17: Hill Road to approximately 750 feet no and northwest of Surreyhill Lane.				27 - 59, 42 - 60	02113 3 2 1
02130	2				02113
*Smith Court, B.P., Private way, from Street to westerly.	46 Joy 3 61			Sojourner Truth Court, Rox., Public Melnea Cass Boulevard between Avenue and 63 Ruggles Street.	
	1			02120	10
02114				02120	002 Dim
Smith Street, Rox., Public way, from Huntington Avenue to 34 Worthington and after an interval, from 22A St. Alp Street to 673A Parker Street.	Street honsus			Solaris Road, H.P., Public way, from 1 Street to the Boston and Dedham Line.	
1 - 35, 2 - 148	$10 \\ 2$			02136	0
43 - 149	8 10 02120 10 1			Soldiers Field Place, Bri., Public way, Soldiers Field Road to approximately southeasterly.	y 720 feet 22 19
	8			02134	4
Smith Way, Dor. Note; see Bishop Joe L. Smith Way.	10 02120			Soldiers Field Road, Bri., from th University Bridge thru the Char Reservation to Western Avenue. Note; this is a park road, under the ca	les River
Smith Field Road, H.P., from Enneking Pa to Turtle Pond Parkway. Note; this is a park road, under the care, and custody of the D.C.R.	-			and custody of the D.C.R. From north of Babcock Street to t University Bridge.	

58

12/19 02136

Snelling Place, B.P., Private way, from	7 Hull
Street to northeasterly.	3
	21

201	

Street.

Street	WdPrec	Dist PWD Zip	Street	Wd Prec	Dist PWD Zip
	4			1 - 61, 2 - 30	19
From Everett Street to Western	02163				9 6
From Everen Sueer to western	Avenue. 22				2
	9			22.50	02130
	4 02134			32 - 58	19 6
					6
					2 02130
Soldiers Field Road Extension, Br	i., from Leo			60 - 90, 67 - 97	11
M. Birmingham Parkway and West to North Beacon Street.	tern Avenue				9
Note; this is a park road, under the					9 2
and custody of the D.C.R.	22 12				02130
9	4			92 - 260, 101 - 249	11 10
02135					9
Soley Street, Chsn., Public way					2 02130
Monument Square to 55 Warren Stre	et. 2 31			251 - 399, 264 - 400	19
	1				7
02129					6 2
Somerset Street, B.P., Public wa					02130
Beacon Street to 98 Cambridge Street	et. 3 61			401- 503, 402 - 500	19 7
	1				6
02108					2
Songin Way, S.B.				502 - 534, 505 - 541	02131 19
Note; see Father Anthony Songin Wa	-				2
Sonoma Street, Rox., Public way, fr	om 108 Elm 12				6 2
Hill Avenue to 83 Maple Street.	12 77				02131
02121	10			555 - 679, 562 - 680	19
02121					11 5
Sorrento Street, Bri., Public way Cambridge Street to approximatel					2
northwesterly.	22			702 - 760, 703 - 785	02131 20
	19 4				2
02134	4				5 2
South Street, B.P., Public way,	from 178				02131
Kneeland Street to Essex Stre				805 - 873, 810 - 990	20
Atlantic Avenue and Lincoln Street.	3 82				4 5
	1				6
02111				881 - 931	02131 20
South Street, Bri., Public way,					1
Chestnut Hill Avenue to 1987 Con Avenue.	nmonwealth				5 6
Odd	22				02131
	9 9			992 - 1102, 941 - 1101	20
	9 4				7 6
E.	02135				6
Even	21 16				02131
	9			South Street Footway, W.R., Pub	
	4 02135			Conway Street to southeasterly, u of the M.B.T.A. Railroad to the	
Courth Characte W/D D 11				line of the M.B.T.A. Railroad.	20
South Street, W.R., Public way, fro 789 Centre Street to 1638 Centre Str					45 6
				02131	-
				1	

Street	WdPrec	Dist PWD Zip	Street	Wd Prec	Dist PWD Zip
Southampton Street, Rox., S.B., Public from near 573 Dorchester Avenue at A Square to near 875 Massachusetts Avenue. Note; the portion of Southampton Street the M.B.T.A. Railroad near Ellery Street M.B.T.A. Railroad near Newmarket Squa	ndrew , from to the			95, 98	19 7 6 2 02130
under the care, control and custody of MassDOT. 1 - 55					, E.B., Public way, from ween 209 and 239 Sumner
	3 7 1			02128	31 9
2 - 270	02118 8 2 2			*South Campus Driv North Harvard Street t	19
63 - 271	1 02118 8			02134	4 B.P., Private way, from 18
	6 7 1			Winchester Street to se	butheasterly. 5 12
289 - 399	02118 7 8			02116 South Charlame Cour	l rt, Rox., Public way, from
	2 1 02118 7				approximately 160 feet 12 57
290 - 398	7 5 2			02119	10
400 - 436	1 02118 7 5				race, Rox., Public way, to approximately 166 feet 12 57
	2 1 02127			02119	10
401 - 425	7 8 2 1			South Conway Street opposite 814 Robert South Fairview Street	45
438 - 508, 457 - 509	02127 7			02131	6
	6 2 1 02127				49
South Bay Avenue, Rox., Public way, fro Atkinson Street to near 17 Moore Street.	8			02135	4
02118 South Boston Have Bood, S.D., from Fr	22 1			Southeast Expressway Note; see General Ca Sargent William Expressway.	r, Dor., Rox. Isimir Pulaski Skyway and G. Walsh Memorial
 South Boston Haul Road, S.B., from Free Road to Northern Avenue. Note; this haul road, is under the care, c and custody of the MassDOT. Southbourne Road, W.R., Public way, free 	control			Souther Road, Dor., 1 southwesterly. Public way, from approximately 230 fee	from 683 Adams Street to 683 Adams Street to et southwesterly. end of the public way to
Eastland Road to opposite 335 Hyde Avenue.	Park			southwesterly.	16 83 7
7 - 85, 6 - 84	19 12			02122	
	6 2 02130				r., Public way, from near w England Avenue to 583

Street	WdPrec	Dist PWD Zip	Street	Wd Prec	Dist PWD Zip
1 - 39	17			Drive.	13
	3 4				33 3
	4			02125	5
0 100 55 107	02124			South Quincy Place, Chsn., Private v	way from 38
2 - 138, 55 - 137	17 5			St. Martin Street to northwesterly.	2
	4				71
	7 02124			02129	1
				South Russell Street, B.P., Public w	av from 206
South Fairview Street, W.R., Public w 814 South Street to near 30 South Wal				Cambridge Street to 35 Myrtle Street	
at Fallon Field.	20			Odd	3
	45				5 8
02131	6				1
South Hobart Street, Bri., Public way,	from 188			Even	02114
Faneuil Street to 53 Oakland Street.	10111 100			Liven	6
1 - 29, 35 - 79, 50 - 80	22				1
	10 9				02114
	4			South Sydney Street, Dor., Public	
2 - 16	02135 22			opposite 65 Bay Street to 109	
2 - 10	11			Avenue.	13
	9			3	10 3
	4 02135			02125	5
20 - 46	22			Southview Street, Dor., Public wa	v. from 191
	12			Savin Hill Avenue to approximate	
	9 4			southwesterly and southeasterly.	13 10
	02135			3	3
South Huntington Avenue, Rox., W.R	., Public			02125	
way, from 451 Centre Street to 914 He	untington			South Walter Street, W.R., Public w	
Avenue. 1 - 321, 2 - 246	10			South Street to 55 South Fairview St	treet. 20 45
- , -	8				6
	8 10			02131	
	02130			South Waverly Street, Bri., Public	way, from
252 - 390, 335 - 389	10			opposite 31 Duval Street and	
	9 6			Waverly Street to 94 Lincoln Street.	22 59
	2				4
202 422 204 422	02130 19			02135	
393 - 433, 394 - 432	3			South Whitney Street, Rox., Publi	
	6			1568 Tremont Street to approximate southwesterly.	10
	2 02130				38
Sautherian David Dam Dall's arrest				02120	10
Southmere Road, Dor., Public way, Ledgebrook Road to opposite 295 River					6 571
	18			Southwick Street, Dor., Public wa Freeport Street to 218 Neponset Ave	
1	47				73
02126				02122	7
South Munroe Terrace, Dor., Public w	vav. from				
151 Neponset Avenue to 104 Train Stre	et. 16			Southwood Street, Rox., Public wa Blue Hill Avenue to 48 Edgewood S	
	73 7				47
02122	/			02110	10
South Point Drive, Dor., Private w	av. from			02119	0 107
opposite 401 Mt. Vernon Street to No				Spalding Street, W.R., Public way South Street to approximately	

Street	WdPrec	Dist PWD Zip	Street	Wd Prec	Dist PWD Zip
southeasterly.	11 10			127 - 151, 128 - 156	17 5
6 02130	6				4 7
Sparhawk Street, Bri., Public way	from				02124
between 715 and 731 Cambridge Street Market Street.				Spice Street, Chsn., Public v Cambridge Street to approxim	ately 419 feet
1 - 3	22 6			southeasterly at the M.B.T.A. Rai	lroad. 2 71
	9				1
	4 02135			02129	
2 - 50, 5 - 51	22			Spinney Street, W.R., Public Cowing Street to 26 Sparrow Street	
	3 9				10
	4 02135			6 02132	6
Strauman Streat W.D. From 222 St					
Sparrow Street, W.R., from 222 St. Avenue to southeasterly. Public way, from 222 St. Theresa Avenu				Spofford Road, Bri., Public wa Commonwealth Avenue to oppos Avenue.	
Partridge Street. *Private way, from 70 Partridge St	maat ta			Odd	21
southeasterly.	20				5 9
	10				4
6 02132	6			Even	02134 21
Spaulding Street, Dor., Public way	, from			Lven	7
opposite 37 Daly Street to 93 Train Stree	t. 11				9 4
	73 7				02134
02122				*Sprague Place, H.P., Private	way, from 45
Speare Place, Rox., Private way, from 10				Sprague Street to northeasterly.	18 20
Street to 121 St. Stephen Street at Opera	48			5	8
10	7			02136	
02115				Sprague Street, H.P., Public way, West Milton Street to the Bosto	
Spectacle Island, Boston Harbor.	1			Boundary Line.	18
*Speedway Avenue, Bri., Private way	v. from			5	20 8
McDonald Avenue to 273 Western Avenue	22			02136	C C
	19 4			Spring Lane, B.P., Public way,	
02134				Devonshire Street to 278 Washing	gton Street. 3 61
Speedwell Street, Dor., Public way, fro				00100	1
Hamilton Street to 30 Topliff Street.	15 73			02109	
02122	3			Spring Lane, H.P., Private Reservation Avenue to southwest	
Spencer Street, Dor., Public way, from a 85 Harvard Street to 270 Talbot Avenu Aspinwall Road.				02136	8
1 - 59, 2 - 58	17 1 4			*Spring Road, W.R., Privat Overlook Road at the rear of 52 Street to northwest of 251 Cottag	27 Washington
	3 02124			6	15 6
77 - 109, 78 - 110	17			02132	U
	3 4			Spring Street, W.R., Public wa	
	7 02124			Centre Street at Temple Street to Dedham Boundary Line.	the Boston and

Street	WdPrec Dist PV	D Zip Street	Wd	Prec	Dist PWD Zip
1 - 355, 2 - 94	20 5		*Spruce Place, Street to northe	B.P., Private way, from 3 S	Spruce 5
	6 6		Succetto horaite	astorry.	38
	02132		02100		1
102 - 354	20		02108		
	16			B.P., Public way, from 49 E	
	6 6		Street to oppos	ite 31 Chestnut Street.	5 38
	02132				1
*Springdale Street, Dor., Private wa	y from		02108		
opposite 28 Denny Street to the south side of the State Highway.	neasterly 13		North Harvard	ri., Public way, from opposi I Street to between 216 an	
2	10		Western Avenu Odd	.e.	22
3 02125	3				2
					9
Springer Street, S.B., Public way, from Eighth Street to 489 East Seventh Street.					4 02134
	22		Even		22
00107	5				1
02127					9 4
Spring Garden Street, Dor., Public way					02134
Crescent Avenue to 66 Harbor View Stre	137 3 3			ad, Rox., Public way, fro to 779 Huntington Avenue.	om 22
02125			1 - 9, 2 - 3		10
Spring Hill Road, H.P., Public way, fr	om 101				3 8
Highland Street to 92 Milton Avenue.	18				10
5	16 8				02115
02136	0		11 - 55		10 4
Spring Park Avenue, W.R., Public wa	y from				8
512 Centre Street to 183 Chestnut Avenu					10
1 - 81, 42 - 80	19				02115
	4 6				
	2		St. Alphonsus	Street, Rox., Public way,	from
2 28	02130			Street to between 620 an	
2 - 38	19 3		Huntington Av		10
	6		1 - 67, 2 -	62	10 1
	2				8
	02130				10
Springvale Avenue, W.R., Public way,			73 - 123, 8		02120 10
Spring Street to approximately 20 northwesterly.	20		,5 125,0	, 121	2
	56				8
02132	6				10 02120
			129 - 181,	, 130 - 182	10
Spring Valley Road, W.R., Public was opposite 188 Spring Street to approxima					3
feet northwesterly.	20				8 10
5	56				02120
02132	6		St. Andrew F	Road, E.B., Public way,	from
			opposite 20 Annavoy Street to 22 Bayswater		
Spruce Court, B.P., Private way, from 3 Street to northeasterly.	3 Spruce 5		Street.		1
Succe to northeasterry.	38		1		12 9
	1		02128		-
02108			St. Botolph Str	eet, B.P., Rox., Public way	, from
			near 7 Harcour	rt Street to approximately 23 0 Gainsborough Street.	

Street	WdPrec	Dist PWD Zip	Street	Wd Prec	Dist PWD Zip
1 - 99, 2 - 84	4			Newton Street.	8
	2				22
	2 1			02118	1
	02116			St. Germain Street, Rox., Pub	lic way from
86 - 214, 101 - 213	4 5 7			Dalton Street between Belvide Clearway Street to 168 Massachus	re Street and setts Avenue.
	1				46 81
229 - 295, 230 - 296	02115 4				
	8			02115	
	7 10 02115			St. Gregory Street, Dor., Public v Dorchester Avenue to opposite 7 Avenue.	
St. Brendan Road, Dor., Public way, f				1 - 59, 2 - 104	17
Gallivan Boulevard to opposite 40 l					13 3
Street.	16 12				3 7
3	7			<i>(</i> 1 , 1 , 0 , 1 , 1 , 0 , 1	02124
02124				61 - 103	17 4
St. Casimir Street, S.B., from 10B Flahe	erty Way				3
to 201West Broadway. Public way, from 201 West Broadwa	v to 44				7 02124
Crowley-Rogers Way.	y 10 44				
*Private way, from 73 Crowley-Rogers	Way to			St. James Avenue, B.P., Public opposite 50 Arlington Street to 2	5,
10B Flaherty Way.	6			Street at Copley Square.	
	12 5			1 - 59, 2 - 60	5 1
02127					2
St. Cecilia Street, Rox., Public way,					1 02116
Belvidere Street to Boylston Street Cambria Street and Dalton Street.	between 4			85 - 107, 116 - 152	4
Cambria Street and Darton Street.	68				2 2
02115	1				2 1
	0 (0				02116
St. Charles Street , B.P., Public way, Chandler Street to approximately 2 northwesterly at the M.B.T.A. Railroad.	220 feet 5 12			St. James Place, Rox., Private wa James Street to southwesterly.	ay, from 62 St. 12 17 1
02116	1			02119	1
St. Clare Road, Dor., Public way, from	hatwaan			St. James Street, Rox., Publi	c way, from
27 and 39 Boutwell Street to approxima feet northwesterly.				opposite 138 Warren Street to bet 2570 Washington Street.	ween 2500 and 12 17
	73 7				1
02122	,			02119	
St. Cyprian's Place, Rox., Public way, 1 Columbus Avenue to 1065 Tremont Stree	et. 9			St. John Street, W.R., Public v Centre Street to opposite 96 Rock Odd	
	47 10				6
02120					6 2
St. Edward Road, E.B., Public way,				-	02130
Bayswater Street to approximately northeast of 90 Barnes Avenue at the M				Even	19 5
Railroad.	1				6
1	12 9				2 02130
02128	J			St. Loganh Stugat W/D D-11:	
St. George Street, B.P., Public wa opposite 20 East Brookline Street to				St. Joseph Street, W.R., Public Marborway to opposite 84 South St	

Street	WdPrec	Dist PWD Zip	Street	Wd	Prec	Dist PWD Zip
02120	2					17 10
02130				02119		10
*St. Jude Terrace, Dor., Private way, from King Street to southeasterly.	n 167 16 53			Arborway to 9	t, W.R., Public way, 5 Jamaica Street and	
02122	7			Street. 1 - 41, 2 -	106	11
St. Lukes Road, Bri., Public way, fror	n 32					10 6
Brighton Avenue to 1139 Commonw	ealth					2
Avenue.	21 39			45 - 131		02130 11
02124	4					9
02134	226					6 2
St. Margaret Street, Dor., Public way, from Boston Street to 74 Roseclair Street.	n 226 7					02130
02125	92 3				eet, Rox., Public way Avenue at 2 Westland	
				1 - 29	opera i lace.	4
*St. Mark Street, W.R., Private way, from South Street to southeasterly at the M.B						7 8
Railroad.	11					10
6	10 2			35 - 121, 2	2 - 122	02115 4
02130						8 7
St. Marks Road, Dor., Public way, from						10
Adams Street to 1722 Dorchester Avenue.	16 43					02115
02124	7			Street to 120	venue, W.R., from 2 Maplewood Street at	
 St. Martin Street, Chsn., Public way, opposite 370 Bunker Hill Street to 460 Mer Street. Note; the portion of St. Martin Street, bet 24 St. Martin Street and 36 St. Martin Street 	lford ween t, is a			approximately Road and after	from 2092 Centre 50 feet southeast of r an interval, from 3 Maplewood Street at	78 Howitt 1 Crocker's
public stairway.	2 71 1			southeast of 7	rom a point approxima 8 Howitt Road to 3	
02129				Lane. 1 - 195, 15	50 - 186	20
St. Mary's Street, B.P., Brookline, Public from 728 Commonwealth Avenue to the B and Brookline Boundary Line.	way, oston 21 18					5 6 6
	10			2 - 146		02132 20
02215						14 6
St. Paul's Avenue, Brookline, W.R., Private from 35 Hopkins Road to near 464 Pond Sti Note; St. Paul's Avenue runs parallel wit	eet. h the			190 - 222,	205 - 225	6 02132 20
Boston and Brookline Boundary Line. The numbered addresses are on the City of B side.				,		10 6 6
	26 10					02132
02130	10			St. Thomas Mo	re Road, Bri., from Cl	hestnut Hill
St. Peter Street, W.R., Public way, from Boylston Street to 79 Paul Gore Street.	19				50 Commonwealth Av park road, under the c the D.C.R.	
	16 2			-		16
02130				9 02167		4
St. Richard Street, Rox., Public way, from and opposite 39 Walnut Avenue approximately 350 feet southeasterly.					treet, Dor., Public uckland Street to 1050	

Street	WdPrec	Dist PWD Zip	Street	Wd	Prec	Dist PWD Zip
Avenue.	13 93			1 - 137, 7	2 - 134	3 5
02125	3					8 1
Stacey Street, Chsn., Public way, from 25 Street to approximately 128 feet southwes Odd	sterly. 2 6			7 - 52		02114 3 6 1 1
	1 1					02114
Even	02129 2 1 1 02129			Street to south Public way, fr approximately Street.	westerly. om near 17 B 120 feet sou	near 17 Bellevue sellevue Street to uthwest of Kane the public way to
*Stack Street, Chsn., Private way, fron	n Hood			southwesterly.		15
Park Drive to Supertest Street.	2 71 1			02125		13 3
02129	1					vay, from opposite
Stadium Road, Bri., Private way, from Harvard Street to Soldiers Field Road.	22 19			32 Evans Stree	et to 234 Norfoll	c Street. 17 74 7
02134	4				et, Dor., Rox.,	Public way, from
*Stadium Road, Bri., Private way, from Drive to Western Avenue.	22			424 Blue Hill A		Columbia Road. 14 14 3
	19 4			02121		
02134 Stafford Street, Rox., Public way, from 8 Hill Avenue to opposite 50 Dennis Street.					errace, Dor., R rood Street to no	14
11	77 3			02121		3
02119 Stanbro Street, H.P., Public way, fr					W.R., Private posite Cliffm	way, from Grew ont Street to 18
Prescott Street to approximately 25 southeast of Meadowview Road at the Ne River Reservation.				02131		95 8
5	20 8					
02136 Standard Street, Dor., Public way, from o 164 River Street to 16 Woodbole Avenue.	pposite			point approxin Byrd Avenue approximately	mately 275 fee at the Stony	vate way, from a tt northeast of 28 Brook to a point west of 59 Charme
02126	14 7			Avenue.		18 75 2
Standish Street, Dor., Public way, fro Harvard Street to 623 West Park Street.	m 124 14 24			02131		
02124	3			Silver Lane Wa	ay.	Congress Street to
Stanhope Street, B.P., Public way, fro Berkeley Street to 127 Clarendon Street.	4 22			Note; this lar custody of the		e care, control and 6 12 5
02116	1			02210		
Staniford Street, B.P., Public way, fro Cambridge Street to 53 Causeway Street.	om 115					way, from 116 52 Roland Street. 27

Street	WdPrec	Dist PWD Zip	Street	Wd	Prec	Dist PWD Zip
	11				W.R., Public way, from to 4100 Washington Street.	1 84 19
02129					to 4100 washington Street.	13
*Starling Street, W.R., Private way,	from			5 02131		2
Toucan Road to Willet Street.	20			Sterling Square,	SB	
6	10 6				v Sterling Square.	
02132				*Stillings Stree	t, S.B., Private way, from	368
Starr Lane, W.R., Public way, from 652 Street to 38 Seaverns Avenue.	Centre 19			Congress Stree northeast of Cal	et to approximately 100	feet 6
Sheet to 56 Seavenis Avenue.	66			northeast of Car	viii i lace.	12
02130	2			02210		5
*Starr King Court, Chsn., Private way, fi				_	e, B.P., Private way, from	54
Medford Street to Moulton Street.	2				to Cross Street between Co	
	21 1			Street and Stilln	nan Street.	3 41
02129	1					1
State Street, B.P., Public way, from Old A				02113		
Avenue at Long Wharf to 208 Wash Street.	ington				B.P., Public way, from C Endicott Street and Stil	
Note; State Street goes around th Massachusetts State House to Wash				Place to 76 Sale 1 - 59, 38 -		3
Street.	3			1 59, 50	50	4
	61 1					1
02109				2 - 34	0	2113
Station Street, Rox., Public way, from M Street between Halleck Street and the M.				2 - 34		3
Railroad to opposite 663B Parker Street.	9					1
	47 10				0	2113
02120					d, W.R., Private way,	
Stearns Road, W.R., from 5031 Wash Street to approximately 955 feet northwest				opposite 227 Co	ottage Road to 71 Stimson St	reet. 20
Public way, from 5031 Washington Str				15		66
approximately 590 feet northwesterly. *Private way, from the end of the public v	you to			02132		
approximately 365 feet northwesterly.				Stimson Street	, W.R., Public way,	from
	36 6			Crosstown Ave Grove Street.	enue to between 285 and	287 20
02132	-					15
Stedman Street, W.R., from 91 Williams				6 02132		6
to approximately 230 feet southwest Brookley Road.					or., Public way, from 86 M	
Public way, from 91 Williams Street to be 34 and 46 Rossmore Road.	etween			Street to approx	imately 502 feet southeaster	ly. 16
*Private way, from 37 Rossmore Ro				9		37
approximately 230 feet southwest of Brookley Road.	of 35 11			02122		
	86				, Dor., Public way, from	
02130	2			Milton Avenue	to 825 Washington Street.	17 10
Steel Road, Bri.				4		7
Note; see Harvey Steel Road.				02124 Stockwell Stre	et, Rox., Public way,	from
*Stella Road, W.R., Private way, from				opposite 15 Frav	wley Street to 35 Wait Street	•
Canterbury Street to 562 Hyde Park Avenu	75			From Frav Odd.	wley Street to Mission St	treet, 10
02131	2					4 8
-						0
			21	10		

Street	WdPrec Dist PWD Zip	Street	Wd Prec	Dist PWD Zip
From Mission Street to Wait Str	10 02120 eet, Odd. 10 3 8		Town Street, Turtle Pond Parkway, Street and West Boundary Road. Note; the Stony Brook Reservation, care, control and custody of the D.C.I 18/20	is under the
Even	10 02120 10 4 8		*Storey Place, W.R., Private way Greenough Avenue to southwesterly.	, from 15 19 96 2
	10		02130	
Stone Terrace, Dor., Public way,			Storrow Memorial Drive, B.P. Note; see James J. Storrow Memorial	Drive.
Gallivan Boulevard to approximate southeasterly.	17 43 7		Story Street, S.B., Public way, from to 125 H Street.	7 32
02124			02127	5
*Stonecrest Road, Dor., Private Harvard Street between Cummins H Walk Hill Street to opposite 41 Street.	ighway and		Stoughton Street, Dor., Public way, Columbia Road to between 57 and Street at Whitby Terrace.	65 Pleasant
5 02126	21 7		1 - 71	13 5 7 3
Stonehill Road, H.P., Public way, fro Street to 19 Alwin Street.	18		2 - 76	02125 7 10
5 02136	19 8			7 3 02125
Stonehill Terrace, H.P., Public wa Stonehill Road to approximately southeasterly.			75 - 127, 78 - 156	13 6 3 3
5 02136	8		129 - 157	02125 13
Stoneholm Street, Rox., Public wa Edgerly Road to 103 Norway Street.	y, from 15 4 68 10			9 3 3 02125
02115 Stonehurst Street, Dor., Public way Hamilton Street to 24 Topliff Street.			Stoughton Street Place, Dor., Public 57 Stoughton Street to approximate southwesterly.	ly 152 feet 13
Odd	15 7 3		02125	57 3
Even	3 02122 15 2 4		*Stoughton Terrace, Dor., Private w Stoughton Street to northeasterly.	ay, from 92 13 63 3
	3 02122		02125 Stow Road, Dor., Public way, from Road to approximately 322 feet south	
Stonley Road, W.R., Public way Brookley Road to approximately southwesterly.			Doone Avenue.	18 14 7
02130	2			from 25
Stony Brook Reservation, H.P., W.I by Brainard Street, Dedham S Boundary Road, Mt. Ash Road, R	treet, East		Stratford Street, W.R., Public way Bellevue Hill Road to approximate northwest of between 109 and 12 Avenue at the M.B.T.A. Railroad.	ly 157 feet


Street	WdPrec	Dist PWD Zip	Street	Wd	Prec	Dist PWD Zip
1 - 201, 2 - 128	20 11			103 - 341,	, 106 - 340	5 1
132 - 296, 207 - 293	6 6 02132 20			347 - 505,	, 348 - 506	2 1 02116 4
	10 6 02132					2 2 1 02116
Strathcona Road, Dor., Public way, Brinsley Street to 124 Washington Street					eet, Dor., Public 64 Sanford Stree	c way, from 75 t. 17 14 7
02121	3			02126		1
Strathmore Road, Bri., Public way, f Chestnut Hill Avenue to the Bos Brookline Boundary Line. 39 - 75, 42 - 72	ston and 21			opposite 352 La Public way, from	a Grange Street.	ellevue Street to La Grange Street easterly.
	14 9 4			*Private way, fr 87 Bellevue Str		ne public way to 20 14
76 - 130, 79 - 129	02146 21 15			6 02132		6
131 - 199	9 4 02146 21			77 Park Street t	to 90 Parkman St	ear and opposite reet. ite 77 Park Street
	15 9 4 02135			*Private way, fr 90 Parkman Str		Gibson Street to 16 23
140 - 200	21			02122		7
	16 9 4 02135				Dor., Public venue to 136 Sydne	ey Street. 13 83
Stratton Street, Dor., Public way, from 93 Ames Street to 970 Blue Hill A Westview Street.				02125 Sudbury Stree	et, B.P., Public	3 way, from 65
1 - 53	14 12 4				eet to Cross Stree	
	7 02124			02114		
2 - 180, 57 - 205	14 10				oh F. Sullivan Squ	
	4 7 02124				eet to 297 Main	way, from 256 Street. 2 6
*Strong Place, B.P., Private way, f Cambridge Street to southerly.	rom 288 5 48					1 1 02129
02114	1			61 - 83, 80	0 - 84	2 5
Stuart Street, B.P., Public way, from op Huntington Avenue to 707 Washington 1 - 77, 1 - 78	Street. 3					1 1 02129
	8 2 1 02116			Sullivan Way, E Note; see Paul		

Street	WdPrec	Dist PWD Zip	Street	Wd	Prec	Dist PWD Zip
				5 02136		8
Summer Street, B.P., S.B., Public way, between 688 and 706 East Second Street t Washington Street.				Commonwealth Brookline Boun	e, Bri., Public way, from Avenue to the Bosto dary Line.	n and
1 - 249	3			268 - 330		21 10
	8 2					9
	1/5					4 02146
2 - 250)2110 3			269 - 309		21
2 - 250	6					8
	1					9 4
	1/5)2110					02146
252 - 678, 253 - 501	6			311 - 341		21 9
	1 2					9
	5					4 02146
509 - 655)2210 6					
509 - 055	4				e, H.P., Private way, fro	
	2			southeasterly.	to approximately 19:	18 18
	5)2127			-		16
727 - 855	6			5 02136		8
	5 2					70
	5)2127				H.P., Public way, from the Boston and	
736 - 852	6 7			1 - 133, 2 -	132	18
	2					16 5
	5					8
	02127			140 - 160,	141 - 155	02136
Summer Street, Chsn., Public way, from 10 Street to 37 School Street.	Elm 2			140 - 100,	141 - 155	17
Sheet to 37 Sender Sheet.	51					5 8
02129	1					02136
	0.1			**		
Summer Street, H.P., Public way, from Gordon Avenue to near 182 West Street.	n 21 18 12				ue, W.R., Private way, fr way to southwesterly.	
5	8			5		6
02136				02131		
Summer Street, W.R., from 56 Spring Str southeast of 4 Ashland Avenue. Public way, from 56 Spring Street to 15 Au					or., Public way, from 83 S imately 192 feet northwes	
Street.				10		73
*Private way, from opposite 15 Autumn Str southeast of 4 Ashland Avenue.	eet to 20 56			02125		
02132	6			*Sumner Place Sumner Street to	e, E.B., Private way, from o southwesterly.	m 383 1 11
*Summer Street Court, Chsn., Private	way,			02120		9
from 7 Summer Street to northeasterly.	2 51			02128		
02129	1				re, Dor., Private way, fr to approximately 170) feet 13
*Summer Street Place, H.P., Private way,						63 3
25 Austin Street to 38 Summer Street.	18 12			02125		3

Street	WdPrec	Dist PWD Zip	Street	Wd Prec	Dist PWD Zip
Sumner Street, Dor., Public way, from Cottage Street to 76 Stoughton Street.	n 187 East			02126	8
1 - 95	7 10 7 3			Sunderland Street, Rox., Public way, from Blue Hill Avenue to 624 Warren Street.	12 2 7
4 - 36	02125 7			02121	10
4-30	9 7 3 02125			Sunnybank Road, W.R., from 111 Maple Str to northeasterly. Public way, from 111 Maple Street	
40 - 96	13 6 3 3			approximately 240 feet northeasterly.*Private way, from the end of the public way northeasterly.	20 18
	02125			6 02132	6
 Sumner Street, E.B., from 1 New southeast of 40 Jeffries Street. Public way, from 1 New Street to appr 250 feet southeast of 40 Jeffries Street. Private way, from the end of the public street. 	oximately			Sunnyside Street, H.P., Public way, from 2 Reservation Road to Town Street. 5 02136	200 18 19 8
southeasterly. 1 - 333, 66 - 336	1 3 1 9 02128			Sunnyside Street, Rox., Public way, from 3 Centre Street to opposite 44 Creighton Street. Odd	10 6
34 - 42	1 4 1 9			02) Even	10
343 - 561, 344 - 564	02128 1 1 1			021	9 6 10 130
Sumner Terrace, Dor., Public way,	9 02128 from 19			*Sunset Avenue, W.R., Private way, from Wenham Street to southeasterly.	63 19 76 2
Sumner Street to approximately northwesterly.	7			02130	2
7 02125	10 3			*Sunset Lane, Dor., Private way, from 8 Adams Street to northwesterly.	883 16 11
Sumner Tunnel, B.P., E.B., from Cros Boston Proper to Porter Street in East Note; this tunnel, is under the care, c	Boston.			3 02124 Sunset Street, Rox., Public way, from 1	7
 custody of the MassDOT. *Sunapee Lane, W.R., Private w opposite 53 Pleasantdale Road to appr 160 feet southeasterly. 				Hillside Street to 70 Parker Hill Avenue.	10 48 10
6 02132	15 6			Sunset Hill Path, W.R., Public way, from 15 Centre Street to 18 Sunset Hill Road.	20 66
Sun Court Street , B.P., Public way, fro Street opposite North Square to opp North Street.				02131 Sunset Hill Road, W.R., Public way, from	
02113	1			Montclair Avenue to 410 West Roxbu Parkway.	ury 20 66 6
Suncrest Road, H.P., Public way, from Street to approximately 540 feet nor at Baldwin Street.				02131	v

Street	WdPrec	Dist PWD Zip	Street	Wd Pro	ec	Dist PWD Zip
*Supertest Street, Chsn., Private way, fr Rutherford Avenue to approximately 8 southwesterly.	29 feet 2 71			96 - 150		21 13 9 4
02129	1			141 - 161	2	21
Supple Road, Dor., Public way, from 51 Hill Avenue to 94 Columbia Road.	2 Blue 14 34 3				0214	9 4
02121	3			Sutton Street, Don Morton Street to 48	., Public way, from 79 Woolson Street	01 4
Surface Artery, B.P. Note; see John F. Fitzgerald Expressway.						54
Surrey Street, Bri., from 413 Market S southwest of 1 Foster Street. Public way, from 413 Market Street to 4 Street.	Foster			02126 Swallow Street, S.E Street to 137 O Street		6 32
*Private way, from 1 Foster Str southwesterly. 1 - 49, 2 - 78	22			02127		
55 - 97, 86 - 90	22 3 9 4 02135 22 10			Leverett Avenue to 1 02128	ļ	1 2
	9 4 02135			Richmond Street to		17
Surreyhill Lane, W.R., Public way, fro Moss Hill Road to 25 Slocum Road.	135 19 26 2			02124 Swan Street, W.R., Grange Street to 26		La 20 0
02130 Susanna Court, H.P., Public way, from 1	0 Diatz			6 02132	6	
Road to approximately 200 feet northwes					, Public way, from 59	97
19	58			Saratoga Street to 2 Easterly side.		1
02136					1	1 1
Sussex Street, Rox., from 80 Hammond S southeasterly. Public way, from 80 Hammond Street Warwick Street.				Westerly side.	0212	9 28 1 10
Private way, from 12 Sussex Str southeasterly.	9					1 9
02120	37 10			Swift Terrace, E.B	0212 ., Public way, from Swi	
Sutherland Road, Bri., Public way, from Beacon Street at Cleveland Circle to Commonwealth Avenue. 1 - 137					ort Street to approximate rly at the M.B.T.A. Railroa 1 1	d.
2 - 86	21 14 9 4 02146 21 15			to 68 Kittredge Stree	R., from 175 Florence Stre et. 75 Florence Street to 15	
	9 4 02146			*Private way, from Kittredge Street.	157 Poplar Street to 6	58

Street	WdPrec Dist PWD Zip	Street	Wd Prec	Dist PWD Zip
1 - 17, 2 - 18 21 - 171, 22 - 88	18 10 5 6 02131 19 10		 Sylvester Road, Dor., Public way, from Gallivan Boulevard to 54 Minot Street. 02122 Sylvia Street, W.R., Public way, from 55 F Hills Street to 3288 Washington Street. 	16 93 7
110 - 204, 175 - 203	5 6 02131 19 13 5 6 02131		02130 Symmes Street, W.R., Public way, from Fairview Street to 57 Walter Street.	66 6
Sydney Street, Dor., Public way, fro			02131	
68 Moseley Street to 110 Savin Hill Av 1 - 107, 2 - 98	13 10 3 02125		Symphony Road, Rox., Public way, fron Hemenway Street to 27 St. Stephen Street. Odd	4 7 8 10
100 - 160, 109 - 215	13 8 3 02125 12		Even)2115 4 8 7 10
162 - 216	13 7 3 3 02125)2115



Street	WdPrec	Dist PWD Zip	Street	Wd	Prec Dist PWD
Taber Street, Rox. , Public way, from Harrison Avenue to 22 Warren Street.	1135 8 47			315 - 339, 316 - 348	17 5 4
02119	10				7 02124
Tacoma Street, H.P., Public way, from Bradlee Street to 149 Wood Avenue.	18			352 - 410, 363 - 451	17 6 4
	85 8				7 02124
02136				412 - 560	16
Taft Street, Dor., Public way, from Dorchester Avenue to 16 Pleasant Street.	983 13 83 3				3 3 7 02124
02125	5			465 - 573	17
Tafthill Park , W.R., Public way, from 20 Ta Terrace to approximately 190 feet northwest					9 4 7 02124
2	56				
02131				*Talbot Place, Dor., Private way, Talbot Avenue to northeasterly at the Railroad.	
Tafthill Terrace, W.R., Public way, from South Street to approximately 540 northeasterly.				02124	33 7
02131	6			Tampa Street, Dor., H.P., Public opposite 564 Cummins Highway to	opposite 54
Tai Tung Street, B.P., Public way, from Hudson Street to near 106 Tyler Street.	3 82			Seminole Street.	18 65 8
02111	1			Tamworth Street, B.P., Public wa	v from 52
Talbot Avenue, Dor., Public way, from 870 Hill Avenue at Harvard Street to oppos Norfolk Street and after an interval, from Washington Street to 174 Ashmont Stree	site 6 n 618 t and			Boylston Street, D.A., Fusile wa Boylston Street. 02116	
opposite 1894 Dorchester Avenue at Pea Square.	ibody			Tanglewood Road, Dor., Public way	from 1113
1 - 141, At Franklin Field.	14 10 4			Washington Street to approximatel southwesterly.	
2 - 100	7)2124 14			3 02124	7
	7 4 7 02124			Tappan Street, W.R., Public way. South Street to approximately northeasterly.	
102 - 198, 147 - 195	14 2			02131	6
	4 7)2124			Tarleton Road, W.R., Public wa Chesbrough Road to 82 Temple Street	
204 - 292, 215 - 291	17 5 4			1 - 13	20 13 6 6
297 - 303, 306 - 312	7 02124 17 3			2 - 36, 17 - 35	02132 20 5 6
(4 7 02124				6 02132

Street	WdPrec	Dist PWD Zip	Street	Wd	Prec	Dist PWD	Zip
Taunton Avenue, H.P., Public way opposite 67 Oakcrest Road and 60 Ralst					5 02127		
to 132 Wood Avenue. 1 - 79, 2 - 94	18			Telford Street, Bri., from 113 Holton 1256 Soldiers Field Road.	Street to		
	6 5 8			Public way, from 1256 Soldiers Field Ro Western Avenue.	ad to 355		
81 - 109, 98 - 126	02126 18			*Private way, from 113 Holton Stree Western Avenue.	et to 380		
61 - 109, 96 - 120	5			100 - 124	22		
	5 8				2 9		
Taylor Street, B.P., Public way, from 12	02126 Dwight				4 02135		
Street to opposite 2 Milford Street.	3				22 5		
	72 1				9 4		
02118 Tenders Street Der Deltie erze fr	479				02135		
Taylor Street, Dor., Public way, fro Neponset Avenue to 5 Rice Street and interval, from the M.B.T.A. Railroad to	after an			Temple Place, B.P., Public way, f Tremont Street to 481 Washington Stree	et. 3		
Water Street.	16 10				82 1		
3 02122	7			02111			
*Taylor Terrace, Dor., Private way, 1	from 16			Temple Street, B.P., Public way, f Cambridge Street to 16 Derne Street.	3		
River Street to southeasterly.	17				61 1		
3	14 7			02114			
02126				*Temple Street, Chsn., Private way, Dorrance Street to northwesterly.	from 10 2		
*Tearsen Street, H.P., Private way, fro Street to opposite 8 B Street.	om 7 A 18			Donance Street to northwesterry.	71		
5	18 8			02129	1		
02136	0			Temple Street, Dor., Public way, 1 Manchester Street to opposite 46 River			
Tebroc Street, Dor., Public way, fro Bowdoin Street to 16 Levant Street.	om 157				14		
Odd	15 5			3 02126	7		
	4 3			Temple Street, W.R., Public way, Baker Street to 2105 Centre Street and			
Even	02122			Street. 1 - 49, 2 - 56	20		
	2 4				5 6		
	3 02122				6 02132		
Teddy Corcilius Way, W.R., Public way,				67 - 271, 68 - 248	20 13		
Brown Avenue to 57 Johnswood Road.	19 10				6 6		
5 02131	2			252 - 350, 279 - 341	02132 20		
Telegraph Street, S.B., Public way, fr Dorchester Street to 53 Old Harbor Street	et.			232 - 330, 279 - 341	17 6		
1 - 45, 2 - 38	7 5				6 02132		
	2 5			Temple Terrace, W.R., Public way, Parham Streat to 341 Tample Streat			
46 - 68, 47 - 77	02127 7			Perham Street to 341 Temple Street.	20 17		
11 11 11	4 2			6 02132	6		
	2			Templeton Street, Dor.			

Street	WdPrec	Dist PWD Zip	Street	Wd	Prec Dist PWD	Zip
Note; see Monsignor Patrick J. Lydon Way				Terminal Wharf, Chsn., Private way, at the of Terminal Street.	end 2	
*Templeton Way, Dor., Private way, from Monsignor Patrick J. Lydon Way				2/7	11	
northeasterly.	63			02129		
02124	7			Termine Avenue, W.R., Public way, from Cranston Street to 33 Sheridan Street.	1 24 19	
Tenean Street, Dor., Public way, from				Clansion Shoet to 55 Shortaan Shoet.	16	
William T. Morrissey Boulevard to northwesterly side of the State Highwa after an interval, from the southeasterly s	y and			02130	2	
the State Highway at Conley Street to op 13 Lawley Street.	posite 16			Terrace Street, Rox., Public way, from oppo 38 New Heath Street to near and opposite 1 Tremont Street.		
3	10 7			Tenion Steet.	58	
02122				02120	10	
Tennis Road, Dor., from 101 Almont Str 1425 Blue Hill Avenue. Public way, from 1425 Blue Hill Aver approximately 759 feet northwesterly.	ue to			*Terry Way , H.P., Private way, from Cir Avenue to Commonwealth Road.	18 85	
*Private way, from the end of the public v 101 Almont Street.	vay to 18			02136	8	
02126	35 7			Tesla Street, Dor., Public way, from Edgewater Drive to 578 River Street.	33 18 44	
Tennyson Street, W.R., Public way, from 1	83 La				8	
Grange Street to 76 Woodard Road.	20 10					
6 02132	6			Tetlow Street, Rox., Public way, from Ev Way to 115 Palace Road.	vans 4 10	
Tenor Lane, Rox., Public way, from Restructed to Whittier Street.	9			8 02115	10	
02120	47 10			*Thacher Court, B.P., Private way, from Thacher Street to northwesterly.	29 3 41	
Teragram Street, E.B., Public way, fror Bayswater Street to between 1159 and				02113	1	
Saratoga Street.	1 12 9			Thacher Street, B.P., Public way, from 91 N Washington Street to opposite 97 Prince Stre		
02128					34 11	
*Teresa Terrace, H.P., Private way, from Metropolitan Avenue to approximately 28				02113		
southwesterly. 5 02136	18 16 8			Thane Street, Dor., Public way, from 70 Harv Street to 551 Park Street.	vard 17 14 3	
Terminal Street, Chsn., Public way,	from			02124	5	
Chelsea Street at Mystic Terminal to Medford Street. Odd				Thatcher Street , H.P., Public way, from Bradlee Street to 986 Hyde Park Avenue. 1 - 37, 2 - 38	24 18	
	2 1 1			1 - 57, 2 - 50	14 5	
Even	02129 2 7			42 - 80, 45 - 81	8 2136 18 8	
	1 1 02129			02	5 8 2136	

Street	WdPrec	Dist PWD Zip	Street	Wd	Prec Dist PWD	Zip
*Thatcher Terrace, Dor., Private way, fi Windermere Road to southeasterly.	rom 12 13 63 3				et at 18	
02125	U				16 3	
*Thayer Street, B.P., Private way, from A Street between Paul Sullivan Way and Ra Street to 450 Harrison Avenue.				02136 *Third Street Court, S.B., Private way, fro 292 Athens Street to 257 West Third Street.	6	
02118	1				32 5	
Thelma Road, Dor., Public way, from	n 105			02127		
Neponset Avenue to 42 Train Street.	16 52 7				6 32	
02122	,			02127	5	
Theodore Street, Dor., Public way, from op 47 Middleton Street to 754 Morton Street. Odd				 Thirteenth Street, Chsn., from Chelsea Street southeasterly. Public way, from Chelsea Street to opposite 1 First Avenue. Private way, from 110 First Avenue 	10	
_	02124			southeasterly.	2 21	
Even	14 5					
	4 7			02129 Therese Beach C.D. Bablie area from 75	C	
Theodore A. Glynn Way , Rox., Public from 960 Massachusetts Avenue to Southampton Street.	02124 c way, c 133 8 67			Thomas Park, S.B., Public way, from 75 Street, going around Telegraph Hill to 40 O Harbor Street and from opposite 61 Old Harb Street, going around Telegraph Hill to oppos 96 G Street. 1-14, 56 - 69	ld or	
02118	1				2 5	
Theodore Parker Road, W.R., Public way 14 Ardmore Road to 416 Weld Street. 1 - 67, 2 - 100	y, from 20 7 6 6			021	27 7 4 2 5	
71 - 165, 106 - 168	02132 20 19 6				19 36	
	6 02132			02130	2	
Thetford Avenue, Dor., Public way,				Thompson Island, Boston Harbor.	1	
opposite 14 Evans Street to opposit Norfolk Street.				Thompson Square, Chsn., at the junction Dexter Row, Main Street and Warren Street.	of 2	
02124	7			1/3	11	
02124 Third Avenue, Chsn., Public way, from op	nnosite			02129		
110 Sixth Street to Ninth Street and a interval, from opposite 149 Thirteenth Str 75 Sixteenth Street.	fter an reet to 2 21				et 18 19	
02129	1			5 02136	3	
				 *Thomson Place, S.B., Private way, from ne 354 Congress Street to 73 Seaport Boulevard. 		

Street	WdPrec	Dist PWD Zip	Street	Wd	Prec Dist PWD	Zip
	12				7	
02210	5			021	10 119	
*Thor Terrace, Bri., Private way, from	410			61 - 193, 96 - 194	11	
Cambridge Street to southwesterly.	21				2 7	
	49 4			02	10	
02134	7					
Thoreau Path, B.P., Public way, from Cl				*Thornton Terrace, Rox., Private way, from 184 Thornton Street to southeasterly.	om 11	
Street between Blossom Street and Martha to opposite 68 William Cardinal O'Connell					27	
	35			02119	10	
	81			*Thrush Street, W.R., Private way, from	66	
02114				Heron Street to 15 Willet Street.	20	
*Thorn Street, B.P., Private way,				6	10 6	
southwest of East Brookline Street at the r 615 Albany Street to northeast of East C				02132	-	
Street at the rear of 595 Albany Street	. 8			Thurlow Street, W.R., Public way, from 1		
1/2	21			Dent Street to 568 La Grange Street.	20 12	
02118				6 02132	6	
Thorn Street, H.P., from 745 River Street	hat to			Thurston Street, E.B., Public way, from oppos	vita	
northeast of Johnray Road.				8 Barnes Avenue to 57 Bayswater Street.	1	
Public way, from 745 River Stree approximately 250 feet northeasterly.	t to			1	12 9	
Private way, from the end of the public w				02128	-	
northeast of Johnray Road.	18 55			Thwing Street, Rox., Public way, from 1		
02126	8			Highland Street to approximately 490 f northwesterly.	11	
Thorndike Street, B.P., Public way,	from				17 10	
Harrison Avenue between Melnea	Cass			02119	10	
Boulevard and Newcomb Street to Washington Street.	1946 8			Tibbett's Town Way, Chsn., Public way, fr		
	37			Essex Street at the rear of 358 Main Street 318 Main Street.	to 2	
02118	1				61	
Thorndike Street, Bri., Public way, from				02129	1	
Commonwealth Avenue to the Boston Brookline Boundary Line.	and 21			Ticknor Street, S.B., Public way, from 16	640	
Brookine Boundary Ene.	39			11	7 12	
02146	4				5	
Thornley Street, Dor., Public way, from	1075			02127		
Dorchester Avenue to 62 Pleasant Street.	13			Tide Street, S.B., Private way, from Dry Do Avenue to Fid Kennedy Avenue.	ock 6	
	93 3				12	
02125				02210	5	
*Thornton Place, Rox., Private way,				Tilesboro Street, Dor., Public way, from 1	28	
Thornton Street between Vale Street Valentine Street to southeasterly.	and 11			Neponset Avenue to Worrell Street McMorrow Playground.	at 16	
,	27				53	
02119	10			02122	7	
Thornton Street, Rox., Public way,	from			Tileston Place, B.P., Private way, from betwee	een	
between 16 and 32 Guild Street to opposite Marcella Street.	te 14			11 and 15 Tileston Street to northeasterly.	3	
1 - 59, 2 - 90	9				11 1	
	5			02113		

Street	WdPrec	Dist PWD Zip	Street	Wd	Prec	Dist PWD	Zip
Tileston Street, B.P., Public way, from Hanover Street to 181 Salem Street.	m 352			02122	3		
1 - 39	3			Toll Gate Way, W.R., Public way, from o	nnosita		
	1			168 Hyde Park Avenue to between 38			
	1			3880 Washington Street.	19		
	02113				76 2		
2 - 36	3 3			02131	2		
	1			Tolman Street, Dor., Public way, fro			
	02113			Neponset Avenue to opposite 3 Norwood Note; Tolman Street, is separated by Wi			
40 - 56, 43 - 53	3			Morrissey Boulevard.	16		
	2 1			2	10		
	1			3 02122	7		
	02113						
Tileston Street, H.P., Public way, fro Radcliffe Road to near 797 River Street.	m 105 18			Tonawanda Street , Dor., Public way, f Claybourne Street to 481 Geneva Ava Waldeck Street.			
	55			1 - 135, 2 - 126	17		
02126	8				2		
	10.10				4		
Tilman Street, Dor., Public way, from Dorchester Avenue to approximately 2					02124		
northwesterly.	16			130 - 142	17		
	33				3 4		
02124	7				3		
				107 110	02124		
*Tina Avenue, H.P., Private way, fr				137 - 143	17 1		
Oakwood Street to 168 Wood Avenue.	18 65				4		
	8				3		
02136					02124		
Tip Top Street, Bri., Public way, from o 46 Tremont Street to 652 Washington Street				Topalian Street, Dor., Public way, from b 49 and 69 Edgewater Drive to 596 River	Street.		
C	49			5	18 58		
02135	4				50		
	.,			02126			
Tiverton Road, Dor., Public way, from o 29 Lorna Road to approximately 8				Topeka Street, Rox., Public way, fro	m 130		
southeast of 2 Glenhill Road.				Southampton Street to 75 South Bay Aver			
	14				22 1		
02126	7			02118			
Tobin Bridge, Chsn., Chelsea. Note; see Maurice J. Tobin Bridge.				Topliff Street, Dor., Public way, fro Bowdoin Street to 392 Geneva Avenue.	m 189		
-				1 - 31, 2 - 24	15		
Tobin Road, W.R., Public way, from opport Pleasantdale Road to 5295 Washington St					2 4		
r leasandare Road to 5275 washington St	15				3		
6	6				02122		
02132				28 - 92	15 7		
*Toland Court, Rox., Private way, fro	m 202				3		
Norfolk Avenue to northeasterly at the M					3		
Railroad.	8 67			37 - 97, 94 - 108	02122 15		
	3			57 - 57, 54 - 100	5		
02119					4		
Toledo Terrace, Dor., Public way, fro	om 24				3 02122		
Arcadia Street to Charles Street Footway.	15						
	83			Toppan Avenue, W.R., Public way, fr Charme Avenue to 26 Sammett Avenue.	om 29 18		

Street	WdPrec	Dist PWD Zip	Street	Wd	Prec	e Dist PWD	Zip
	75				7		
	6				10		
02131				200 - 260	02121 12		
Torpie Street, Rox., Public way, from				200 - 200	6		
Tremont Street to approximately 111 southwesterly.	feet 10				7		
	38				10 02121		
02120	10			Tracton Avenue, H.P., from 28 Tileston S			
				southwesterly.	lieet to		
Torrey Street, Dor., Public way, from Washington Street to 42 Wentworth Street.	17			Public way, from 28 Tileston Struapproximately 128 feet southwesterly.	et to		
	84 7			Private way, from the end of the public			
02124	/			southwesterly.	18 55		
*Toucan Road, W.R., Private way, from Sta	rlina				8		
Street to approximately 294 feet northwe				02126			
and southeasterly.	20						
6	10			Tusin Stugat Day Public way from	m 504		
6 02132	6			Train Street, Dor., Public way, from Ashmont Street to opposite 14 Victory Ro			
	ocito			1 - 75, 2 - 104	16		
Tovar Street, Dor., Public way, from opp 387 Bowdoin Street to 34 Cameron Street.	15				5		
	43				3 7		
02122	3				02122		
				81 - 183, 106 - 180	16 7		
*Tower Street, E.B., Private way, from opp					3		
136 Gladstone Street to 162 Orient Avenue.	1 13				7		
1	9				02122		
02128				*Transit Street, S.B., Private way, fro	m 573		
Tower Street, W.R., Public way, from 2				Dorchester Avenue to approximately a			
Park Avenue at 3724 Washington Stre				westerly.	7 62		
approximately 1,111 feet southeasterly a Forest Hills Cemetery.	t the				5		
	86			02127			
02120	2			Trapelo Street, Bri., Public way, fro	om 21		
02130				Glenmont Road to 201 Lake Street.	22		
Town Street, H.P., Public way, from opposite Charles Street to 96 Sunnyside Street.				1 - 59, 2 - 16	8		
Charles Succe to 90 Sumiyside Succe.	19				9		
5	8				4 02135		
02136				22 - 60	22		
Townsend Street, H.P., Private way, from					9		
Braeburn Road to 31 Hale Street.	18 12				9 4		
5	8				02135		
02136				Trask Street, B.P., Public way, from	n 849		
Townsend Street, Rox., Public way, from	435			Harrison Avenue to 6 Parmelee Street at			
Warren Street to 2878 Washington Street. 1 - 75, 2 - 76	11			of 659 Massachusetts Avenue.	8		
1 - 73, 2 - 70	3				22 1		
	7			02118			
(10 2119			Traveler Street, B.P., Public way, from	Albany		
79 - 117, 80 - 114	12			Street between East Berkeley Street and			
	8			Street to Washington Street between Berkeley Street and William E. Mullins W			
	7 10			Zenterey Subor and Winnam E. Wullins V	82 82		
	2121			02118	1		
116 - 198, 121 - 259	12 2			02118			
	2						

Street	WdPrec	Dist PWD Zip	Street	Wd	Prec Dist PWD Zip
Travis Street, Bri., Public way, from op Rena Street to 168 Western Avenue.	posite 10 22 19 4			552 - 590	1 02116 3 7
02134					2
Treadway Road, Dor., Public way, Savin Hill Avenue to approximately northwest of Doris Street.	68 feet 13 93			557 - 647	$ \begin{array}{c} 1 \\ 02118 \\ 4 \\ 1 \\ 2 \end{array} $
02125	3				1 02118
Trelawney Street, H.P., Private way, Blake Street to 30 Orchard Street.	from 48 18 65 8			592 - 692	9 1 2 1
02126	0			(55, 602	02118
Tremlett Street, Dor., Public way, from 17 Waldeck Street to 482 Washington S				655 - 683	4 3 2 1
02124	/			685 - 763	02118 4
*Tremont Place, B.P., Private way, Beacon Street to southeasterly at the Burying Ground.				694 - 780, 765 - 781	4 7 1 02118 9
	1			094 - 780, 705 - 781	2
02108					7 1
Tremont Place, Bri., Private way, Tremont Street to southwesterly.	from 86 22 49 4			782 - 920, 783 - 791	02118 9 3 7
02135					10
Tremont Street, B.P., Rox., Public way, Huntington Avenue to Scollay Square Street.	at Court			793 - 921	02118 9 4 7
Boston Common.	5 3 8 1 02111			922 - 998	10 02118 9 3
1 - 129, 2 - 128	3 6 1				7 10 02120
130 - 186, 131 - 183	1 02108 3			923 - 1447, 1002 - 1398	9 4 7
	8 2 1 02111			1404 - 1454	10 02120 10 5
188 - 300	3 8 2				8 10 02120
191 - 555, 302 - 498	1 02116 5 1			1451 - 1617, 1456 - 1542	10 2 8 10 02120
500 - 544	1 02116 3 7			1548 - 1634, 1621 - 1637	10 3 8 10
	2				02120

Street	WdPrec	Dist PWD Zip	Street	Wd	Prec Dist PWD Zip
Tremont Street, Bri., Public way, from 618 and 640 Washington Street at Oak S the Boston and Newton Boundary Line.				Trident Street, E.B., Public way, from Bennington Street to between 911 ar Saratoga Street.	
02135	4			1 02128	9
Tremont Street, Chsn., Public way Lowney Way between Bunker Hill Str Prospect Street to 14 Monument Square. 1 - 21				Trinity Place, B.P., Public way, from St. Avenue between Clarendon Street Dartmouth Street to approximately 11 southeast of 430 Stuart Street. 02116	and
1 - 21	3				
2 - 48, 43 - 51	1 1 02129 2			Trinity Terrace, Dor., Public way, fro Norwell Street to approximately 30 southeasterly. Note; the island, within Trinity Terrace.	0 feet
2 10, 15 51	4			part of the Public way.	14 24
	1				3
	02129			02121	
50 - 94, 53 - 89	2 2 1 1 02129			*Trotter Court, B.P., Private way, from k Street near Shawmut Avenue to oppos Lenox Street.	site 59 9 37
Trent Street, Dor., Public way, from 8 C	larkson			02118	1
Street to 7 Coleman Street.	15 43 3			Trull Street, Dor., Public way, from betw and 26 Bellevue Street to 79 Hancock Street	
02125	-			Odd	15 1
Trenton Street, Chsn., Public way, f Bartlett Street to 170 Bunker Hill Street.	rom 15 2 41				3 3 02125
02129	1			Even	15 4
Trenton Street, E.B., Public way, from 2 Eagle Street to 325 Meridian Street. 1 - 157, 2 - 108	291 East 1				3 3 02125
110 - 160	7 1 9 02128			Truman Parkway, H.P., from 312 Net Valley Parkway to the Boston and Boundary Line and after an interval, fro Boston and Milton Boundary Line Cranmore Road to the Boston and	Milton om the e near
110 100	8 1 9 02128			Note; this parkway, is under the care, and custody of the MassDOT. 480 - 722, 561 - 605	
159 - 247, 192 - 234	1 9 1 9				16 5 8 02136
	02128			691 - 783, 726 - 870	18 18
Trescott Street, Dor., Public way, f Bakersfield Street to 45 Pleasant Street.	13 63				5 8 02136
02125	3			890 - 1084, 1065	18 17
*Trevore Street, W.R., Private way, from	n 77 De				5
Soto Road to 74 Edgemere Road.	n // De 20 36			1233	8 02136 18
02132	6			1233	20

Street	WdPrec	Dist PWD Zip	Street	Wd	Prec Dist	PWD
	5				9	
	8 02136				4 02135	
*Trustman Terrace, E.B., Private way. Brandywyne Drive to approximately northwesterly.				Turquoise Way, Rox., Public way, fr McGreevey Way to 23A Smith Street.	om 22 10 18	
-	13			02120	10	
1 02128	9			Turtle Pond Parkway, H.P., from the D)edham	
Tucker Street, Dor., Public way, Callender Street to 39 Woodrow Avenue 4 02124				Parkway and Enneking Parkway throu Stony Brook Reservation to between 16 1724 River Street at Alvarado Avenue. Note; this is a park road, under the care, and custody of the D.C.R.	gh the 00 and control 18	
Tuckerman Street, S.B., Public way, 1	from 327			5	19 8	
Dorchester Street to 19 Middle Street.	7			02136	0	
02127	52 5			Tuttle Street, Dor., Public way, from 1 H Street to 92 Savin Hill Avenue.	13	
Tudor Street, S.B., Public way, from Street to 187 Dorchester Street.	n 157 D			3 02125	10 3	
95 - 147, 106 - 142	6			Twombley Place, Rox., Private way, fro	vm 781	
	2 2 5			Parker Street to northwesterly.	10 58	
	02127			02120	10	
148 - 198, 153 - 197	6 3					
	2 5 02127			*Twomey Court, S.B., Private way, opposite 870 East Fifth Street to betwe East Sixth Street and Farragut Road.		
202 - 230, 203 - 321	7 5				92 5	
	2 5			02127		
Tuffe Street D.D. Dublic way from	02127			Tyler Street, B.P., Public way, from 55 Street to Oak Street at the rear of 200 H Avenue.		
Tufts Street, B.P., Public way, from 3 Street to approximately 55 feet northwe					82 1	
Lincoln Street.	3 82			02111	1	
02111	1			Tyler Street, H.P., Public way, from ne		
02111 Teste Street Chen Public room from 5	5 Decelera			Truman Parkway to 137 Washington Stree 14 - 38	et. 18	
Tufts Street, Chsn., Public way, from 5 Hill Street at 49 Vine Street to 98					18	
Street.	2 21				5 8	
02120	1			15 - 71, 60 - 72	02136 18	
02129	(Osimum				17	
Tupelo Street, Rox., Public way, from 1 Street to 27 Savin Street.	12 67				5 8 02136	
02119	3			Tyndale Street, W.R., Public way, fr		
Turner Street, Bri., Public way, from	opposite			Guernsey Street to 25 Walworth Street. 1 - 57	20	
281 Faneuil Street to 517 Washington S 1 - 95					4 5	
1 - 75	10				6	
	9 4			2 - 60	02131 20	
2.04	02135			_ ~~~	2	
2 - 94	22 7				5	

Street	WdPrec Dist PWD Zip	Street	Wd	Prec Dist PWD Zip
59 - 133, 62 - 150	6 02131 20			6 6 02131

Street	WdPrec	Dist PWD Zip	Street	Wd	Prec Dist PWD
Ufford Street, Dor., Private way, from 10 Street to northwesterly.	Dyer 17 74 7			37 - 115	9 4 02135 22
02124	/			57 - 115	3
Ukraine Way , W.R., Public way, from op 76 Hyde Park Avenue to between 3699 and Washington Street.	posite 1 3841 19 76 2			72 - 116	9 4 02135 21 13
02131	2				9 4
Undine Road, Bri., Public way, from 34 Street to 58 Lake Street.	Lake 22 89			Union Street, Chsn., Public way, from 4	02135 3 Lynde
02135	4			Street to 116 Main Street.	2 11 1
Union Avenue, W.R., from 183 Green Str	eet to			02129	Ĩ
Washington Street between and opposite K Road and Rockvale Circle. Public way, from 183 Green Stre approximately 794 feet southwesterly (nea	et to			Union Wharf , B.P., Private way, fro Commercial Street to southeasterly.	om 343 3 11
Union Avenue). *Private way, from the end of the public v				02109	-
Washington Street between and opposite K Road and Rockvale Circle.	enton 11			Union Park Street, B.P., Public way, f Albany Street to 314 Shawmut Avenue. 1 - 27, 2 - 134	rom 473 3
	76 2				7 2
02130					1
*Union Court, Chsn., Private way, from Main Street to southwesterly.	2 11			33 - 121	02118 8 1 2
02129	1				1
Union Park, B.P., Public way, from Montgomery Street to 315 Shawmut Avenu				Unity Court, B.P., Private way, from	
1 - 53, 2 - 52	3 7 2			Street to northwesterly and northeasterly 02113	. 3 21 1
54	1 02118 4			Unity Street, B.P., Public way, from 24 Street to 39 Tileston Street.	Charter
	1 2 1			Odd	3 2 1
	02118				1 02113
Union Square, Bri., at the junction of Br Avenue, Cambridge Street and North E Street. 21/22	•			Even	3 1 1
2/6	94				1 02113
02134				Unity Way, W.R., Public way from Be	eechland
Union Street, B.P., Public way, from Hanover Street to 6 North Street at	Dock			Circle to Beechland Circle.	18 11 6
Square.	3 61			02131	
02108	1			University Bridge, B.P., Cambridge. Note; see Boston University Bridge.	
Union Street, Bri., Public way, from 56 Ch Hill Avenue to 55 Monastery Road. 1 - 31, 2 - 70	21 11			University Road, B.P., Public way, from 685 and 785 Commonwealth Avenue to Storrow Memorial Drive.	

Street	WdPrec	Dist PWD Zip	Street	Wd	Prec Dist P	PWD	Zip
02215	1			*Private way, from 100 Beach Street to 7 Street between Lincoln Street and South Str			
Upcrest Road, Bri., Public way, from 139	Brooks			Street between Encom Street and South Str	38		
Street to between 15 and 47 Dunboy Street					21		
02125	4			02111			
02135				*Vale Court, Rox., Private way, from 38	Vale		
Upham Avenue, Dor., Public way, fro Hancock Street to near and opposite	4 Mt.			Street to southwesterly.	11 27		
Cushing Terrace.	13 57			02119	10		
	3				0.0110		
02125				Vale Street, Rox., Public way, from 47 Mar Street to opposite 184 Thornton Street.	11		
Upham's Court, Dor., Private way, opposite 632 Columbia Road to southeaste					27		
opposite 052 Columbia Road to southeast	10			02119	10		
7	3			Valencia Road, H.P., Public way, from	26		
02125				Linwood Street to approximately 59			
Upland Avenue, Dor., Public way, from Melville Avenue to opposite 261 Park Stree				southwest of 28 Avila Road.	18		
1 - 7, 2 - 36	17			5	12 8		
	3			02136	0		
	4 7			Valenti Way, B.P.			
9 - 27	02124 16			Note; see Anthony "Rip" Valenti Way.	2		
5 21	1			Valentine Street, Rox., Public way, opposite 39 Fulda Street to 2789 Washin			
	2 7			Street.	11		
	02124				27 10		
Upton Street, B.P., Public way, fror	n 331			02119	10		
Shawmut Avenue to 590 Tremont Street.				Vallar Road, E.B., Public way, from opp	osite		
Odd	3 7			154 Faywood Avenue to approximately 1			
	2			feet northwesterly.	1 14		
	1			1	9		
Even	02118 9			02128			
	1 2			Vallaro Road, H.P., Public way, from 1838 F Street to 32 West Milton Street.	liver		
	1			1 - 71, 2 - 64	18		
	02118				20 5		
*Upton Street, H.P., Private way, fro	om 42				8		
Vernon Street to southeasterly.	18 19			0. 90, 91 - 99	2136 18		
5	8			90, 91 - 99	18		
02136					5		
*Utica Place, B.P., Private way, from				0.	8 2136		
Street between Beach Street and Kn	-			Valley Road, Dor., Public way, from	2123		
Street to southeasterly.	3 82			Dorchester Avenue to 1008 Washington Stre			
	1			1 - 61, 20 - 62	17 4		
02111					3		
Utica Street, B.P., from Tufts Street be Lincoln Street and South Street				0	7 2124		
Lincoln Street and South Street approximately 450 feet southwest o				2 - 16	17		
Kneeland Street.					13		
Public way, from 105 Beach Stree approximately 450 feet southwest o	et to f 165				3 7		
Kneeland Street.				0	2124		

Street	WdPrec	Dist PWD Zip	Street	Wd	Prec Dist PWD) Zip
Van Brunt Street, H.P., Public way, from Cranmore Road to Wakefield Avenue bet Badger Road and Needham Road.				02	6 132	
5	17 8			Varney Street, W.R., Public way, from Wachusett Street to 15 Wenham Street.	19	
02136					76 2	
Vancouver Street, Rox., from 60 Louis I Street to Ward Street between Ponce Way				02130		
St. Alphonsus Street. Public way, from 60 Louis Prang Street opposite 574 Huntington Avenue.				Vassar Street, Dor., Public way, from oppo 75 Norwell Street to 275 Washington Street.		
*Private way, from between 574 and				02121	3	
Huntington Avenue to Ward Street bet Ponce Way and St. Alphonsus Street.				Vaughan Avenue, Dor., from 148 Gen Avenue to opposite 20 Wyola Place.	eva	
1 - 57, 32 - 58	4 10 8			Public way, from 148 Geneva Avenue to Devon Street.	163	
0	10 2120			*Private way, from opposite 163 Devon Stree opposite 20 Wyola Place.	et to 14	
2 - 30	4 9				14 3	
	7 10			02121	5	
0	2120			*Venden Place, Chsn., Private way, from Rutherford Avenue to northwesterly.	74 2	
*Vanderbilt Avenue, H.P., Private way, fro Blake Street to 12 Orchard Street.	m 62 18			Rutherford Avenue to northwesterry.	11 1	
	65 8			02129	1	
02126				*Venice Street, E.B., Private way, from 2	268	
Van Ness Street, B.P., Public way, from nea Ipswich Street to 16 Kilmarnock Street.	r 176 5 28			Maverick Street to northeasterly.	1 21 9	
	28 10			02128		
02215 Van Winkle Street, Dor., from 41 Carruth S	14ma at			Ventura Street, Dor., Public way, from oppo 90 Butler Street to Medway Street at		
to 2012 Dorchester Avenue. Public way, from 41 Carruth Street to opposi				Neponset River Reservation.	17 13	
Bushnell Street and after an interval, from point approximately 774 feet northeast of	om a			3 02124	7	
Dorchester Avenue at the M.B.T.A. Railro 2012 Dorchester Avenue.				Vera Street, Dor., Public way, from 64 Galliv Boulevard to approximately 309	van feet	
*Private way, from 81 Bushnell Street	et to			northwesterly.	17 12	
southwesterly at the M.B.T.A. Railroad. Odd	16			3	7	
	11 3			02124		
0	7 2124			Verdun Street, Dor., Public way, from Carruth Street to 424 Gallivan Boulevard.	62 16	
Even	16			2	11	
	8 3			3 02124	7	
	7			Vermont Street, W.R., Public way, from	421	
U	2124			Baker Street to 236 Corey Street. 1 - 375, 246 - 290	20	
Varick Road, W.R., Public way, from opp 112 Chesbrough Road to 246 Temple Street				1 - 575, 240 - 290	20 17 6	
Odd	20 17				6	
	6				132	
	6			2 - 238	20 12	
0 Even	2132 20				6	
	13 6			02	6 132	
	U					

Street	WdPrec	Dist PWD Zip	Street	Wd	Prec	Dist PWD	Zip
296 - 336	20						
	13 6			02124			
	6			Veterans Drive, W.R.			
	02132			Note; see Jewish War Veterans Drive.			
340 - 370	20 17			Veterans of Foreign Wars Parkway, V			
	6			opposite 1200 Centre Street to the B Dedham Boundary Line.	oston and		
	6			Note; the portion of the Veterans of	of Foreign		
	02132			Wars Parkway, from opposite 1200 Cer			
*Verndale Street, Dor., Private way, 1	from 15			to 255 Spring Street, is under the car and custody of the D.C.R.	re, control		
Maryknoll Street to approximately 1				Note: the portion of the Veterans of	of Foreign		
northwesterly.	18 14			Wars Parkway, from 320 Spring Str			
	7			Boston and Dedham Boundary Line the care, control and custody of the Ma			
02126				Note; the portion of the Veterans of	of Foreign		
*Vernon Street, H.P., Private way, fr				Wars Parkway, from 320 Spring Str			
Turtle Pond Parkway to southwest of				Boston and Dedham Boundary Line, is of the Blue Star Memorial Highway.	s also part		
Street.	18			1 - 299, 2 - 300	20		
7	19 8				6		
02136	0				6 6		
Vernon Street, Rox., Public way, from	opposite				02131		
799 Shawmut Avenue to 2275 Was				301 - 347, 302 - 400	20 19		
Street.	9				6		
	57 10				6		
02119				353 - 523, 402 - 470, within the	02167		
Verona Street, W.R., Public way, f	rom 75			Brookline.	town of		
Carolina Avenue to 72 Child Street.	11			472 - 500, 525 - 681	20		
	96 2				20 6		
02130	2				6		
Verrill Street, Dor., Public way, fro	om 805			500 (70	02167		
Morton Street to 64 Woolson Street.	14			502 - 672	20 20		
	54				6		
02126	7				6		
				676 - 1172, 685 - 1181	02132 20		
	a				17		
Vershire Street, W.R., from 10 Cowing approximately 8 feet southwesterly.	Street to				6 6		
Public way, from 10 Cowing St					02132		
approximately 40 feet southwest of 57	Alleyne			1176 - 1400, 1185 - 1303	20		
Street.					5 6		
*Private way, from the end of the public approximately 8 feet southwesterly.	20 20				6		
approximately o feet southwesterry.	10			1000 1515 1400 1500	02132		
6	6			1309 - 1515, 1430 - 1520	20 16		
02132					6		
*Vesper Street, W.R., Private way					6		
between 3 and 9 Vermont Str	reet to 20				02132		
northwesterly.	20 17			Veterans Memorial Circle, Rox., at th of Dudley Street and Roxbury Stree			
6	6			Eliot Square.	a at juill		
02132				Note; it's a safety island.			
Vesta Road, Dor., Public way, from 820 H				Viaduct, S.B.			
Avenue to between 219 and 239 Harvard	l Street. 14			Note; this viaduct, is now called, Wo	orld Trade		
9	43			Center Avenue.			
				Vicksburg Street, S.B., Public way, East First Street to near 576 East Secor			

Street	WdPrec	Dist PWD Zip	Street	Wd Pro
	65 25			Viking Street, S.B., Public way, from 649 East Seventh Street to approximately 125 feet southerly. 7
02127				12
Victor Street, Dor., Public way, from 89 Avenue to 21 Dean Street.	Brook			02127 5
Odd	13 1 7 3 02125			Viking Terrace, Dor., Public way, from 15 Dania Street to 6 Linvale Terrace. Odd 18 4
Even	12 2 7 3 02125			3 02126 Even 18 1 4
Victoria Street, Dor., Public way, from Dorchester Avenue to 38 Pleasant Street. 02125	n 1029 13 83 3			7 02126 Village Court, B.P., Public way, from East Berkeley Street between Shawmut Avenue and Tremont Street to approximately 388 feet
Victoria Heights Road, H.P., Private way American Legion Highway to Farrar Aver				northeasterly. 5 12 1
5 02136	8			02118 Vinal Street, Bri., Public way, from 212 Allston Street between Bellvista Road and Summit Avenue to opposite 33 Woodstock Avenue. 21 89 4
				02146
				Vincent Road, W.R., Public way, from 22 Gretter Road to 40 Veterans of Foreign Wars Parkway.
Victory Road, Dor., from 396 Adams St the Neponset River. Public way, from 396 Adams Street	to 711			6 20 66 66
William T. Morrissey Boulevard and a interval, from William T. Morrissey Bou to the Sargent William G. Walsh Expressy Private way, from the Sargent William G.	ılevard vay.			02131 *Vine Avenue, Rox., Private way, from 46 Vine Street to southeasterly. 8 77
Expressway to the Neponset River. 1 - 89	16 5			77 10 02119
2 - 200, 91 - 229	3 7 02122 16 2			Vine Street, Chsn., Public way, from near 55Bunker Hill Street to Chelsea Street betweenFifth Street and Medford Street.21
	3 7			02129
Vienna Street, E.B., Public way, from op 398 Bennington Street to Neptune between Bennington Street and Frankfort	Road			Vine Street, Rox., Public way, from 339 Dudley Street to 76 Mt. Pleasant Avenue. 1 - 21, 2 - 54 8 7
10	1 19			7 10 02110
02128				23 - 49 02119 8 3
View South Avenue, W.R., Public way, fi St. Rose Street to approximately 17 southwesterly.	'8 feet 11			7 10 02119
6 02130	10 2			Vineland Street, Bri., Public way, from Market Street between Guest Street and North Beacon

Prec Dist PWD Zip

Street	WdPrec D	ist PWD Zip	Street	Wd	Prec Dist PWD
Street to opposite 286 North Beacon Stre 9 02135	et. 22 12 4			Virgil Road, W.R., Public way, from 5 Grange Street to approximately 332 southwesterly.	2 feet 20 13
Vining Street, Rox., Public way, from 52 Street to approximately 180 feet southwe				6 02132	6
Fenwood Road. 1 - 35, 16 - 36	10 4 8			Virginia Street, Dor., Public way, from op 52 Bird Street to 747 Dudley Street.	pposite 13 57 3
	10 02115			02125	5
2 - 12	10 10 3			Visconti Road, EB. Note; see George R. Visconti Road.	
	8 10 02115			Vista Street, W.R., Public way, from op 107 Augustus Avenue to opposite 12 Ma Road.	lverna 18
Vinson Street, Dor., Public way, fro Geneva Avenue to 263 Park Street.	16 13			5 02131	10 6
02124	7			Vogel Street, W.R., Public way, from Crosstown Avenue to 36 Fairlane Road.	m 29 20
Vinton Street, S.B., Public way, fro Dorchester Street to 96 Preble Street n Old Colony Avenue.				6 02132 Von Hillern Street, Dor., Public way,	
02127	5			between 690 and 749 Dorchester Aver approximately 619 feet southwest of I	Locust
Violante Street, Dor., from 577A River S 36 Rockdale Street.				Street.	7 82 3
Public way, from 577A River Street Rockdale Street.	10 30			02125	
*Private way, from 19 Violante St northeasterly.	reet to 18 44 8			Vose Avenue, H.P., Public way, from 98 E Street to between 490 and 570 Truman Pa and after an interval, from between and op 490 and 570 Truman Parkway to Erie Street	rkway posite
02126				5	8
Violet Street, Dor., Public way, fr Crossman Street to opposite 195 Delhi St				02136	-
02126					



Street	WdPrec	Dist PWD Zip	Street	Wd	Prec	Dist PWD	Zip
Wabash Street, Dor., Public way, from 8 Elene Street to 23 Prairie Street.	opposite 18 35				7 02124		
02126	7			Wait Street, Rox., Public way, fr Huntington Avenue to between 28 Sachem Street			
Wabeno Street, Rox., Public way, Waumbeck Street to 30 Wyoming Street	t. 12 27			Sachem Street. 1 - 35, 2 - 50	10 3 8		
02121	10				10 02120		
Wabon Street, Rox., Public way, from	opposite			37 - 63, 56 - 68	10 4		
19 Wabeno Street to 501 Warren Street.	12 27 10				8 10		
02121	10				02120		
Wachusett Street, H.P., Public way, f River Street to approximately 9 southeasterly at the Neponset River Res	08 feet			Wakefield Avenue, H.P., Public way, f 1024 Truman Parkway to 168 Washingt at Needham Road.			
5	18 58			5	8		
				02136 Walmilah Street Day, Dublia way from	70 Dala		
02126 Washingstt Street W.B. Dublis way	from 00			Wakullah Street, Rox., Public way, from Street to opposite 49 Rockland Street.	12		
Wachusett Street, W.R., Public way, Florian Street to 63 Weld Hill Street.	from 90				37 10		
1 - 243, 2 - 210	19 7			02119	10		
	6 2 02130			Walbridge Street, Bri., Public way, fro Commonwealth Avenue to the Bos Brookline Boundary Line.	ston and 21		
214 - 302, 251 - 309	19 12				89 4		
	6 2			02134			
Wade Street, Bri., Public way, fro	02130			Waldeck Street, Dor., Public way, fi Geneva Avenue at Tonawanda Stree Melville Avenue.			
Commonwealth Avenue to approxima feet southwesterly at Chestnut Hill Park	tely 661			1 - 55, 2 - 62	17 3 4		
9	4				7		
02135				59 - 101, 64 - 92	02124 17		
*Wadleigh Place, S.B., Private way, fro Ellery Street to westerly.	om near 5 7				2 4		
Enery Street to westerly.	62				7		
02127	5				02124		
Wadsworth Street, Bri., Public way,	from 52			Waldemar Avenue, E.B., from 1 Orien opposite 7 Walley Street to oppo			
Pratt Street to approximately 73 feet sou	theast of			William F. McClellan Highway.			
9 Hartley Terrace.	21 49 4			Public way, from 1 Orient Avenue of Walley Street to opposite 440 Wi McClellan Highway.			
02134				*Private way, from 17 Waldemar A			
Wainwright Street, Dor., Public way, Centre Street to 90 Welles Avenue.	from 91			approximately 283 feet southeasterly a Street.	t Walley 1		
1 - 15	17			1	14 9		
	6 4			02128)		
	7 02124			Walden Street, Rox., Public way, fr	rom 315		
2 - 54, 17 - 51	16			Centre Street to 178 Heath Street.	10 66		
	3			02120	10		
	5			02130			

Street	WdPrec	Dist PWD Zip	Street	Wd	Prec	Dist PWD	Zip
Waldo Street, Chsn., Public way, from op 44 Charles River Avenue to approximatel feet westerly (underneath, the North Washi Street Bridge) to Paul Revere Park.	y 105 ngton 2 11			252 - 730	5 2/7 02131 14 8		
02129	1				4 2/7		
Waldo Terrace, Bri., Public way, from Henshaw Street to 321 Washington Street.	n 56 22 39 4			559 - 731	02126 18 3 5		
02135	7				7 02126		
Waldorf Street, Dor., Public way, from Ashmont Street to 30 Mellen Street.	n 86 17 93 7			Wall Street, Chsn., Public way, from Street between Bunker Hill Street and Street to opposite 64 Walker Street.	Sullivan d Russell		
02124	/			1 - 19, 2 - 18	2 6		
Waldren Road, Rox., Public way, from Walnut Park to 65 Westminster Avenue.	n 50 11 37				1 1 02129		
02119	10			20 - 32, 21 - 31	2 5		
Wales Street, Dor., Public way, from 760 Hill Avenue to 98 Talbot Avenue.	Blue				1 1 02129		
1 - 121, 2 - 48, 82 - 114	7 4 3 02124			Wallace Court, Chsn., Private way, Monument Square and 67 Winthrop southeasterly.			
52 - 78	14 2			02129	1		
	4 3 02124			*Wallace Park, W.R., Private wa opposite 102 Bourne Street to southwes	terly. 19 12		
Walford Way, Chsn., Public way, from Decatur Street to 41 Corey Street and after interval, from 45 Tufts Street to 33 Polk Str	r and eet.			6 02130 Walley Street, E.B., from 1150 Be	2		
02129	24 11			Street to the Boston and Revere Bounda Public way, from 1150 Bennington St Waldemar Avenue.	ary Line.		
Walker Street, Chsn., Public way, from Main Street to 19 Wall Street.				*Private way, from 5 Waldemar Aven Boston and Revere Boundary Line. Odd	ue to the		
1 - 57, 2 - 52	2 6 1 1				14 1 9		
56 - 64	2129 2 5 1			Even	02128 1 13 1		
(1 2129				9 02128		
Walk Hill Street, Dor., W.R., Public way, 138 Hyde Park Avenue to 1351 Blue Avenue.	from			Wallingford Road, Bri., Public way, Chestnut Hill Avenue to 1767 Comm Avenue.	onwealth 21		
1 - 249, 2 - 250	19 7 6			9 02135	13 4		
251 - 549	2 02130 18 7			Walnut Avenue, Rox., W.R., Public way Sigourney Street at Peter Parley opposite 196 Warren Street.			

Street	WdPrec	Dist PWD Zip	Street	Wd	Prec Dist PWD	Zip
1 - 25, 2 - 78	12 1			Walnut Park, Rox., Public way, fro Walnut Avenue to 3050 Washington Stre		
	7			Odd	11	
	10				5	
27 215 00 140	02119				7	
27 - 215, 80 - 148	12 3				10 02119	
	3 7			Even	11	
	10				3	
	02119				7	
150 - 158, 212 - 264	12				10	
	5 7				02119	
	10			*Walnut Road, W.R., Private way, f	from 27	
	02119			Chestnut Road to near and opposite 11		
164 - 208	12			Road.	20	
	3 7			6	15 6	
	10			02132	0	
	02119				D	
221 - 359	11			Walnut Street, B.P., Public way, from 37 Street to opposite 63 Mt. Vernon Street.	5	
	3 7			Sheet to opposite of thit. Verifon Sheet.	38	
	10				1	
	02119			02108		
270 - 390	12			Walnut Street, Dor., Public way, from	opposite	
	8			26 Ericsson Street to Franklin Street and	l after an	
	7 2/10			interval, from Rice Street and Woodwor		
	02119			to 1154 William T. Morrissey Boule Neponset Circle.	evard at 16	
361 - 451	11			Nepoliset Chele.	10	
	5			3	7	
	7 2/10			02122		
	02119			Walnut Street, H.P., Public way, from 3	52 Dana	
453 - 495	11			Avenue to Second New Way.	18	
	5			5	18	
	7 2/10			5 02136	8	
	02130					
From Seaver Street to Sigourr				Walnut Street, W.R., Private way, from Avenue to 68 Ledge Hill Road.	35 Belle 20	
south side only.	12			Avenue to 08 Ledge Tim Road.	16	
	7			6	6	
	7 2			02132		
	02130			Walsh Memorial Expressway, Dor.		
4				Note; see Sargent William G.	Walsh	
*Walnut Court, Dor., Private way, Walnut Street to southeasterly.				Expressway.		
walnut Street to southeasterry.	16 10			Walter Street, H.P., Public way, from 11		
3	7			Street to approximately 100 feet souther	ast of 49	
02122				Pierce Street. 1 - 45, 2 - 30	18	
*Walnut Court, Rox., Private way	from 04			1 - 45, 2 - 50	13	
Walnut Avenue to southeasterly.	, 110111 94 12				5	
wallet i wollae to soulleasterry.	37				8	
	10			54	02136 18	
02119				<u>J4</u>	18	
Walnut Entrance, W.R., from opp	posite 427				5	
Walnut Avenue and School Street t	o Pierpont				8	
Road and Playstead Road, within Fran					02136	
Note; this entrance, into Franklin Par the care, control and custody of t				Walter Street, W.R., Public way, from	m 1200	
Parks and Recreation Department.	12			Centre Street to 873 South Street.	•	
-	77			1 - 139, 66 - 182	20	
02120	2				4 5	
02130					-	

Street	WdPrec	Dist PWD Zip	Street	Wd	Pre	c Dist PWD
	6				10	
	02131				02120	
2 - 60	20 1			70 - 176	10 1	
	5				8	
	6				10	
1/2 192	02131			141 175	02120	
163 - 182	19 2			141 - 175	4 10	
	6				7	
	2/6				10	
200 - 280	02131 20				02120	
	1			Ward Street S. P. from 262 Darahastar	Straat to	
	5			Ward Street, S.B., from 362 Dorchester S southerly.	Sueet to	
	2/6 02131			Public way, from 362 Dorchester St opposite 59 Preble Street.	treet to	
Waltham Street, B.P., Public way, fro				*Private way, from 59 Preble Street to sou	therly.	
Tremont Street to 100 Union Park Street.	. 3 72				76	
	1				25	
02118				02127		
Walton Street, Dor., Public way, from 17	7 Harley			Wardman Road, Rox., Public way, f	rom 60	
Street to 690 Washington Street.	17 94			Walnut Park to 71 Westminster Avenue.	11	
	94 7				37	
02124				02119	10	
Walworth Street, W.R., Public way, fr	om 942				agita 12	
South Street to 4525 Washington Street a				Ware Street, Dor., Public way, from opp Rill Street to 26 Trull Street.	15 losite 42	
Street. 1 - 11, 2 - 18	20				43	
1 - 11, 2 - 10	20 4			02125	3	
	5					
	6 02131			Wareham Street, B.P., Public way, fro Albany Street to 618 Harrison Ave		
15 - 105, 24 - 106	20			Malden Street.	8 8	
	2				12	
	5 6			02118	1	
	02131				1.40	
111 - 231, 112 - 232	20			Warner Street, Dor., Public way, fro Harvard Street to opposite 636 West Park		
	9 5				14	
	6			2	43	
	02131			02124		
*Warbler Way, W.R., Private way, fro	m West					
Main Street to approximately 386 feet no				Warren Avenue, B.P., Public way, from E Street between Gray Street and Tremor		
	14			to 430 Columbus Avenue at Columbus S		
4	87			1 - 63, 2 - 58	5	
02126					1 2 1	
*Ward Court, S.B., Private way, from 2	28 Ward				02116	
Street to northeasterly.	7			65 - 163, 68 - 168	4	
	62 5				1 2	
02127	-				1	
Ward Street, Rox., Public way, from	n 607A			165 207 172 210	02116	
Parker Street to St. Alphonsus St.				165 - 207, 172 - 210	4	
Huntington Avenue. 55 - 139	4				2	
55 - 157	4 9				1	
	7				02116	

Street	WdPrec	Dist PWD Zip	Street	Wd	Prec Dis	t PWD	Zip
Warren Avenue, Chsn., Public way,	from				10		
Constitution Road to Paul Revere Park. Note; this street, is under the North Wash	ington			2 - 60	02119 8		
Street Bridge.	2			2-00	4		
e	11				7		
	1				10		
02129				(2, 200, (4, 2(4	02119		
Warren Avenue, H.P., Public way, fro				63 - 299, 64 - 264	12 1		
Prospect Street to approximately 250					7		
northwest of Truman Parkway at the Nep					10		
River.	18 16				02119		
5	8			268 - 370	12		
02136	0				4 7		
					10		
*Warren Park, H.P., Private way, from					02119		
Warren Avenue to approximately 227	feet 18			303 - 417	12		
northeasterly.	18				5		
5	8				7 10		
02136					02119		
Warren Place, Rox., Public way, from I	Dovoar			372 - 432, 421 - 433	12		
Place to 88 Warren Street.	12				6		
	17				7		
	10				10		
02119				434 - 524	02119 12		
Warren Square, B.P., at the junction of 1	Friend				6		
Street, Market Street and Merrimac Street.	3				7		
	61				10		
02114	1			125 112	02121		
				435 - 443	12 2		
Warren Square, Rox.					7		
Note; see Joseph Warren Square.					10		
*Warren Square, W.R., Private way, fro	om 24				02119		
Green Street to 36 Green Street.	19			445 - 663, 528 - 648	12		
	66				2 7		
02120	2				10		
02130					02121		
Warren Street, Bri., Public way, from op				Warrenton Place, B.P., Public way	from 78		
715 Cambridge Street to 1443 Common				Charles Street South to near 78			
Avenue.	21 99			Street.	5		
	4				12		
02135				02116	1		
Warren Street, Chsn., Public way,	from						
Constitution Road to Church Court and				Warrenton Street, B.P., Public way. Stuart Street to Warrenton Place.	from 100		
Thompson Square.				1 - 43, 2 - 48	3		
1 - 45, 2 - 110	2			1 10,2 10	8		
	1 1				2		
	1				1		
	02129			50 - 112, 51 - 113	02116 5		
53 - 109	2			50 112, 51 - 115	1		
	3 1				2		
	1				1		
	02129				02116		
Warren Street, Rox., Public way, from 45	l Blue			Warwick Street, Rox., Public way			
Hill Avenue to opposite 2235 Washington				Hammond Street to 85 Windsor Street			
1 - 61	9			1 - 59, 2 - 48	9		
	5				3 7		
	7						
				1			

Street	WdPrec	Dist PWD Zip	Street	Wd	Prec Dist PWD	Zip
0.	10 2120				2 1/10	
50 - 140, 61 - 139	9 4			1595 - 1747	02118 9	
	7 10				2 7	
0.	2120				10 02118	
Washburn Street, S.B., Public way, from Boston Street to opposite 6 Howell Street.	106 7			1759 - 2031	9	
	82 5				3 7	
02125	5				10 02118	
*Washington Place, Chsn., Private way, from				1800 - 1998	8 3	
Washington Street to northeasterly.	2 11				7 10	
02129	1			2000 - 2030	02118 8	
Washington Street, B.P., Rox., W.R., Public					3 7	
from 1 Court Street and 1 State Street to Boston and Dedham Boundary Line.					10 02119	
Note; there is a portion of Washington St from Arborway at Morton Street to 1 Hyde	Park			2037 - 2193	9 4	
Avenue at Tower Street. This portion was pa the original location of Washington Street, j	orior				7	
to its relocation in the "1980's", due to construction of the new Forest Hills M.B.	T.A.				10 02119	
Railroad Station. This portion of Washin Street, is still a public way.	gton			2038 - 2224	8 4	
1 - 125, 2 - 192, 210 - 426	3 6				7 10	
	1 1			2201 - 2387, 2260 - 2380, 2397 -	02119 · 2695,	
0. 194 - 208	2108 3			2600 - 2698	9 5	
	6 1				7 10	
0	1 2109			2400 - 2584	02119 12	
432 - 950, 443 - 949	3				1 7	
	8 2				10 02119	
	1 2111			2700 - 2816, 2709 - 2923	11	
951 - 1129, 952 - 1130	3 8				2 7	
	2 1				10 02119	
0 1134 - 1370, 1135 - 1429	2118 3			2818 - 3044	11 3	
	7 2				7 10	
0	1 2118			2935 - 3123	02119 11	
1384 - 1526	8 1				4 6	
	2 1				2/10 02119	
	2118			3050 - 3122	11 5	
1433 - 1585	9 1 2				7 2	
~	2 1			3124 - 3248	02119 11	
0 1528 - 1788	2118 8			5127 - 3270	5 7	
	2				1	

Street	WdPrec	Dist PWD Zip	Street	Wd	Prec Dist PWD
	2			4645 - 4699	20
	02130				3
3125 - 3159	11				6
	4				6
	6 2/10			4701 - 4995	02131 20
	02130			4701 - 4775	3
3163 - 3349, 3252 - 3314	11				6
	6				6
	7 2			4702 4772	02132
	02130			4702 - 4772	18 11
3316 - 3490, 3355 - 3489	11				5
	7				6
	7				02132
	2 02130			4786 - 5200, 5001 - 5169, 5201 5206 - 5342	1 - 5341, 20
3492 - 3724, 3493 - 3651	11			5200 - 5542	15
0.02 0.2.,0.00 0001	8				6
	6				6
	2				02132
3731 - 3799, 3742 - 3798	02130 19				
5751 - 5799, 5742 - 5796	7				
	6				C 4
	2			Washington Street, Bri., Public way, Boston and Brookline Boundary Lir	
2801 2021 2802 2026	02130			Boston and Brookine Boundary Line.	
3801 - 3931, 3802 - 3936	19 7			1 - 65	21
	6				10
	2				9
	02131				4 02146
3935 - 4143, 3940 - 4062	19 11			2 - 48	21
	5				12
	2				9
	02131				4 02146
4070 - 4210	19			67 - 123, 84 - 108	21
	13 5				10
	2				9
	02131				4
4151 - 4379	20			116 - 198	02135 21
	2 5				11
	2/6				9
	02131				4
4228 - 4250	19			125 - 287	02135 21
	10			125 - 267	9
	5 6				9
	02131				4
4256 - 4550	18			200 - 394, 301 - 431	02135 22
	10			200 - 394, 301 - 431	3
	5 6				9
	02131				4
4387 - 4635	20			208 424	02135
	9			398 - 434	22 9
	5 6				9
	02131				4
4552 - 4700	18			127 517 120 521	02135
	11			437 - 517, 438 - 524	22 10
	5				9
	6 02131				4
	02101				02135
				1	

Street	WdPrec	Dist PWD Zip	Street	Wd	Prec Dist PWD
521 - 605, 526 - 606A	22			609 - 801	17
	7 9				8 3
	4				7
608 - 724	02135 22			680 - 798	02124 17
000 - 724	4			000 - 770	9
	9 4				4 7
	02135				02124
637 - 733	22 13			800 - 848	17 11
	9				4
	4				7
	02135			803 - 849	02124 17
Washington Street, Chsn., Public v Austin Street at New Rutherford Ave					10
Harvard Street.	2				3 7
	11 1				02124
02129	1			850 - 1022, 851 - 1041	17 4
Washington Street, Dor., Rox., Public					3
near 1239 Adams Street and 2297 I					7 02124
Avenue at Pierce Square to 480 Avenue.	Blue Hill			1028 - 1172, 1043 - 1089	17
1 - 115, 2 - 98	14				13 3
	3 4				7
	3			1103 - 1181	02124 17
119 - 139	02121 14			1105 - 1181	17
	6				3
	43				7 02124
	02121			Washington Street, H.P., Public way	
120 - 340, 143 - 183	14 4			Neponset Avenue to Wakefield	Avenue at
	4			Needham Road.	18 17
	3			5	8
185 - 345	02121 14			02136	
	2			Washington Street Place, H.P., Public	way, from
	4 3			148 Washington Street to approximate feet southeasterly.	18
246 450 247 457	02121			-	17
346 - 450, 347 - 457	17 1			5 02136	8
	4			Water Street, B.P., Public way, from	33 Broad
	3 02124			Street to 268 Washington Street.	3
461 - 585, 462 - 518	17				61 1
	3 4			02109	
	7			Water Street, Dor., Public way, from	
524 - 672	02124 17			Street to Taylor Street opposite Pope II Park.	John Paul 16
	6			II Faik.	10
	4 7			3	7
	02124				121
587 - 607	17 5			Waterloo Street, H.P., Public way, from Neponset Valley Parkway to 70 Ready	
	4 7			20	58
	02124				
				02136	
				'	

Street	WdPrec	Dist PWD Zip	Street	Wd	Prec Dist PWD
Waterlow Street, Dor., Public way, from Harvard Street to 85 Harvard Street.	n 55 14 24			Wayburn Road, W.R., Public way, from Eastland Road to 68 Eastland Road.	32 19 76
02121	3			02130	2
Waterman Road, W.R., Public way, from 167 Bourne Street to 108 Neponset Avenue.				Wayland Street, Dor., Rox., Public way, from Dacia Street to between 151 and 167 Magne Street.	
6 02131	2			1 - 77, 2 - 72	13 4 7
*Waterside Avenue, S.B., Private way, from Pier Boulevard to Marina Park Drive.	n Fan 6 12 5			02 74 - 120, 81 - 121	3 125 13 1
02210					7 3
Waumbeck Street, Rox., Public way, from Crawford Street to 517 Warren Street. 1 - 93	131 12 2 7 10			02 *Waymount Street, Rox., Private way, fr opposite 125 Parker Hill Avenue to Sach Street at Iroquois Street.	em 10 47
0 2 - 50	2121 12			02120	10
	9 7 10 2121			Wayne Street, Rox., Public way, from 545 B Hill Avenue to 92 Maple Street.	ilue 12 77 10
56 - 116, 97 - 115	12 8			02121	10
0 Wave Avenue, Dor., Public way, from 361 5	7 10 2121			Weaver Court, Rox., Public way, from Wea Way to approximately 108 feet northerly.	ver 11 27 10
Hill Avenue to approximately 146 northeasterly.				02119 Weaver Way , Rox., from Academy Road Ritchie Street between Marcella Street a Slayton Way. Public way, from Academy Road approximately 143 feet east of Weaver Court.	and to
Waverly Road, W.R., Private way, from 9 C. Lane to opposite 2383 Centre Street. 02132				*Private way, from the end of the public way Ritchie Street between Marcella Street a Slayton Way.	y to and 11 27
Waverly Street, Bri., Public way, from 12				02119	10
M. Birmingham Parkway to 420 We Avenue.	stern 22 59 4			Webb Park, S.B., Public way, from 531 E Sixth Street to approximately 123 feet souther	rly. 72
02135					25
Waverly Street, Rox., Public way, from 139 Hill Avenue to 270 Warren Street at Cope Street. 02119				02127 Webber Street, Rox., Public way, from 9 Albany Street to approximately 355 f northwesterly.	
*Way Street, H.P., Private way, from 14 Day	vison			02119	
Street to 1172 River Street. 5 02136	18 13 8			Webley Street, Bri., Public way, from Armington Street to approximately 256 to southeasterly at the Stanley A. Rin Playground.	feet

Street	WdPrec	Dist PWD Zip	Street	Wd	Prec Dist PWD Zip
Odd	21 7 9			Wedgewood Road, W.R., Public way opposite 55 Buchanan Road to 123 Weld	
	4			6	66
Even	02134 21			02131	
	6 9 4 02134			 Wedmore Street, Dor., Private way, fr Savin Hill Avenue to northeasterly. 3 	rom 265 13 10 3
*Webster Avenue, E.B., Private way,				5 02125	3
Sumner Street to 138 Webster Street. 02128	1 11 9			Weeks Avenue, W.R., Public way, Alpheus Road to opposite 15 Grew Hill I 22 02131	
Webster Place, B.P., Private way, from Street to northeasterly.	n 16 Fleet 3 11 1			Weitz Street, Bri., Public way, from 15 Street to 149 Franklin Street.	Bayard 22 19 4
02113	Sec			02134	7
Webster Place, E.B., Private way, Webster Street to southeasterly.	trom 255 1 11 9			Weld Avenue, W.R., Public way, from Columbus Avenue to between 73 and 85 Street.	
02128					57
Webster Square, B.P. Note; see Daniel Webster Square.				2/10 02119	
Webster Square, H.P., at the junction of Street and Webster Street.	of Central 18 13			Weld Street, W.R., Public way, from 26. Street to near 184 Walter Street. 1 - 89, 18 - 90	5 Corey 20
5 02136	8				1 5
Webster Street, E.B., Public way, Sumner Street to approximately northwest of 24 Orleans Street. 1 - 119, 2 - 124				2 - 16	6 02131 20 4 5 6
123 - 295, 126 - 280	1 9 02128 1			99 - 327, 100 - 328	02131 20 6 6
	1 9 02128			337 - 505, 338 - 534	6 02131 20 19 6
Webster Street, H.P., Public way, fi Hyde Park Avenue to 1117 River Street				511 - 651, 538 - 566, 604 - 650	6 02132 20
02136	0				20
Webster Street, W.R., Private way, Moville Street to 223 Spring Street.	20 56			570 - 598	6 02132 20
02132	6				18 6
*Wedgemere Road, W.R., Private v 2300 Centre Street to approximately	564 feet			Weld Hill Street, W.R., Public way, f	6 02132 from 36
southeasterly. 02132	20 56 6			Hyde Park Avenue to approximately 2 southeast of Wachusett Street at Fore Cemetery.	200 feet

Street	WdPrec	Dist PWD Zip	Street	Wd	Prec	Dist PWD	Zip
Odd	19 7				1 02118		
	6			Wellington Hill Footway, Dor., Public v			
	2 02130			626 Walk Hill Street to 62 Welling	gton Hill		
Even	11			Street.	14 84		
	8 6				7		
	2			02126			
Weldon Street, Rox., Public way, fi				Wellington Hill Street, Dor., Public v opposite 1292 Blue Hill Avenue to 66 Street.			
Holborn Street to opposite 26 Quincy Str	eet. 12 67			1 - 19, 71 - 159, 118 - 160	14		
	10				14 4		
02121					7		
Well Street, B.P., Public way, from I Street between Broad Street and India S				2 - 116, 25 - 61	02126 14		
Wharf Street.	3			2 - 110, 25 - 01	8		
	61 1				4 7		
02110	1				02126		
Welland Road, W.R., Public way, fi	rom 75			*Wellsmere Park, W.R., Private way,	from 88		
Sanborn Avenue to 146 Temple Street.	20			Wellsmere Road to northeasterly.	18		
6	13 6			5	10 6		
02132				02131	0		
Welles Avenue, Dor., Public way, from Dorchester Avenue to 670 Washington St	reet.			Wellsmere Road, W.R., Public way, Kittredge Street to 188 Roslindale Av			
1 - 81	17 9			140 Walworth Street.	20		
	4			1 - 49, 2 - 50	20 9		
	7 02124				5		
2 - 74	17				6 02131		
	6 4			53 - 115, 54 - 110	18		
	7				10 5		
82 - 168, 85 - 167	02124 16				6 02131		
	3			Weller of Tomore WD Dellis			
	3 7			Wellsmere Terrace, W.R., Public way, Wellsmere Road to approximately			
	02124			northeasterly.	18		
Wellesley Park, Dor., Public way, f				5	10 6		
Melville Avenue to 280 Park Street.	17 34			02131			
02124	7			Welton Road, W.R., Public way, from Grange Street to approximately	250 feet		
*Wellington Place, Chsn., Private way,	from 36			southwesterly.	20 13		
St. Martin Street to northwesterly.	2			6	6		
	71 1			02132			
02129				*Wendell Place, S.B., Private way,			
Wellington Street, B.P., Public way				Preble Street to southeasterly.	7 62		
Claremont Street to 559 Columbus Aven Odd	ue. 4				5		
oud	4			02127			
	7			Wendell Street, B.P., Public way, Batterymarch Street to 107 Broad Stree			
	02118				61		
Even	9 2			02110	1		
	2 7			02110			
				I			

Street	WdPrec	Dist PWD Zip	Street	Wd	Prec	Dist PWD	Zip
Wendeller Street, S.B., Public way, fr General William H. Devine Way to betw and 65 Preble Street.				Wesleyan Place, B.P., Private way, from Bromfield Street to southwesterly.	38 3 61 1		
02127	5			02108			
Wendover Street, Dor., Public way, fro Dudley Street to 32 Humphreys Street.	om 742 7 10			Wessex Street, Dor., Public way, from Gallivan Boulevard to 28 Weyanoke Street.	400 16 11 7		
7	3			02124	/		
02125 Wenham Street, W.R., Public way, from 1 Hill Street to 31 Weld Hill Street.	2 Walk 19 76			West Street, B.P., Public way, from 147 Tren Street to 509 Washington Street.	mont 3 82 1		
02130	2			02111			
Wenlock Road, Dor., Public way, fro Gallivan Boulevard to 72 Minot Street.	m 710 16 93 7			West Street, Chsn., Public way, from Al Street between Arlington Avenue and M Street at Sullivan Square to Beacham Street Main Street.	Aain		
02122	/				1		
Wenonah Street, Rox., Public way, from Hill Avenue to opposite 21 Waumbeck St				02129			
02121							
Wensley Street, Rox., Public way, fr Bucknam Street to 69 Heath Street at 6 Heath Square.				West Street, H.P., Public way, from the Nepo River to 624 Poplar Street. 1 - 67, 2 - 14	onset 18		
1 - 85, 2 - 50	10 5 8 10			02	15 5 8 2136		
54 - 80	02120 10 6 6 10 02120				18 13 5 8 2136		
Wentworth Street, Dor., Public way, fro Norfolk Street to 2 Wentworth Terrace.				75 - 151	18 14 5 8		
02124	7			02	2136 18		
Wentworth Terrace, Dor., Public way, f Dunbar Avenue to opposite 65 Wen Street.	ntworth 17 84			02	22 5 8 2136 18		
02124	7				12 5		
Wesley Place, B.P., Public way, from Hanover Street to approximately 12 northwesterly.					8 2136		
	31 1			*West Bellflower Street, Dor., Private way, 1 143 Boston Street to northwesterly.	from 7 82		
02113 Wesley Street Chan Public way from	7 Doorl			02125	3		
Wesley Street, Chsn., Public way, from Street to 41 Sullivan Street.	2 Pearl 2 61 1			West Boundary Road, H.P., W.R., from Turtle Pond Parkway to 4988 Washington St	reet.		
02129				Note; this is a park road, under the care, con and custody of the D.C.R.	ntrol 20 36		

Street	WdPrec	Dist PWD Zip	Street	Wd	Prec Dist PV	VD Zip
	6			49 - 147, 50 - 146	9	
02132					1	
West Boundary Road, W.R., Public way					2 1	
opposite 4975 Washington Stree					02118	
approximately 3,500 feet southeasterly.	20 36			151 - 191	4	
	6				$\frac{1}{2}$	
02132					1	
Westbourne Street, W.R., Public way,	from				02118	
opposite 353 Cornell Street to 732	West			152 - 206, 193 - 205	4 3	
Roxbury Parkway. Odd	20				2	
Odu	20				1	
	5				02118	
	6			West Canton Street, B.P., Public way	, from	
Even	02131 20			Carleton Street to 627 Tremont Street.		
Even	8			136 - 170, 137 - 205	4 1	
	5				2	
	6 02131				1	
				172 206	02118	
Westbourne Terrace, Bri., Public way, fro Corey Road to the Boston and Bro				172 - 206	4 3	
Boundary Line.	21				2	
-	10				1	
9	4			207 - 245, 208 - 240	02118 4	
02146				207 - 243, 200 - 240	2	
West Broadway, S.B., Public way, from be					2	
100 and 150 Dorchester Avenue to betwee and 100 Dorchester Street.	een 81				1 02118	
1 - 223, 2 - 296	6					
	1			West Cedar Street, B.P., Public way		
	2 5			opposite 326 Cambridge Street at Charles to 57 Chestnut Street.	s circle	
	02127			1 - 3, 2 - 114	5	
227 - 299	6				5	
	2 2				8 1	
	2 5				02108	
	02127			5 - 31	5	
300 - 414, 301 - 415	6				3	
	3 2				1	
	5				02108	
	02127			33 - 115	5 4	
416 - 486, 417 - 479	6 4				8	
	2				1	
	5				02114	
	02127			Westchester Road, W.R., Public way, from		
Westbrook Street, E.B., from 863 Sa	ratoga			Centre Street to approximately 34 northwest of Calvin Road.	8 feet 19	
Street to southeasterly. Public way, from 863 Saratoga Street t	o 700			northwest of Calvin Road.	22	
Bennington Street.	0 /00				2	
*Private way, from 709 Bennington Str	eet to			02130		
southeasterly.	1			West Concord Street, B.P., Public way, fr		
11/10/10	10			Tremont Street to 1631 Washington Stree		
11/12/13	19				27 1	
02128				02118	-	
West Brookline Street, B.P., Public way	from			Westcott Street, Dor., Public way, fro	m 192	
opposite 189 Warren Avenue to 11 Age	uadilla			Talbot Avenue to 622 West Park Street.	14	
Street and after an interval, from San Juan	Street				24	
to 1525 Washington Street.						

320212402130*Westcott Street South, Dor., Private way from 148 Bernard Street to opposite 202 Talbot Avenue.Western Avenue, Bri., Public way, from the Boston and Cambridge Boundary Line to Arsenal Street at the Boston and Watertown Boundary Line.0212402130	
*Westcott Street South, Dor., Private way from 148 Bernard Street to opposite 202 Talbot Avenue. 14 24 02124 Western Avenue, Bri., Public way, from the Boston and Cambridge Boundary Line to Arsenal Street at the Boston and Watertown Boundary Line. Note; the portion of Western Avenue and Arsenal Street Bridge, between the Boston and Bridge Bridge	
148 Bernard Street to opposite 202 Talbot Boston and Cambridge Boundary Line to Avenue. 14 24 24 02124 3	
02124 Arsenal Street Bridge, between the Boston and	
Bernard Street to 120 Westcott Street South. 14 24	
02124	
West Cottage Street, Dor., Rox., Public way, from opposite 133 Blue Hill Avenue to 553 Dudley Street.224 - 37222	
1 - 57 8 5 02134	
7 307 - 561, 380 - 538 2 02125	
2 - 30 13	
2 0213: 7 544 - 562 2: 3 12	
02125 32 - 112 13 1 0213:	
7 3 West Fifth Street, S.B., Public way, from 220 02125 Dorchester Avenue to 50 B Street and after an interval, from 201 D Street to 147 Dorchester Street.	
7 3 02125	
West Dedham Street, B.P., Public way, from 6080212Tremont Street to near 1421 Washington Street at Pelham Street.160 - 254, 209 - 2531212	
02118	
West Eagle Street, E.B., Public way, from 401 256 - 298, 257 - 295 Border Street to 220 Brooks Street. 1	
9 0212	
02128 West Fifth Street, S.B., Private way, from 239 West Fifth Street Place, S.B., Private way, from 25 West Fifth Street to southwesterly.	
Dorchester Street to approximately 252 feet northwest of 120 D Street. 77 - 99, 78 - 198 6 02127	
2	
2 5 02127West First Street, S.B., Public way, from A Street between Richards Street and West Second Street to the South Boston Haul Road and after an interval, from B Street to 7 Dorchester Street 1 - 299, 2 - 296	
02127 02127 02121	
Westerly Street, Rox., Public way, from 347 Centre Street to opposite 23 Sunnyside Street. 10 96304 - 424, 305 - 423	

Street	WdPrec	Dist PWD Zip	Street	Wd	Prec	Dist PWD	Zip
(2 5 02127			West Haven Street, B.P., Private way, Newland Street between Rutland Street West Newton Street to the rear of 684 Tree	t and		
Westford Place, Bri., Private way, from	n 23			Street.	9		
Westford Street to southwesterly.	22				12 1		
	29 4			02118			
02134	4			*West Hill Place, B.P., Private way, from	. 160		
				Charles Street to between 22 and			
Westford Street, Bri., Public way, from opp 9 Raymond Street to 32 Raymond Street.	22			Embankment Road.	5		
	29				58		
00104	4			02114	1		
02134							
				West Howell Street, Dor., Public way, from Boston Street to approximately 351	feet		
				northwesterly.	7 82		
					3		
				02125			
	c			Westinghouse Plaza, H.P., Private way, fro	m 58		
West Fourth Street, B.P., S.B., Public way, Albany Street between Frontage Road an				Neponset Valley Parkway to Readville Stree			
Broadway Bridge to B Street between				5	20 8		
Street and Silver Street and after an int	erval,			02136	0		
from 221 D Street to 119 Dorchester Street. 1 - 177, 2 - 178	6			Westland Avenue, Rox., Public way, from	m 86		
1 - 177, 2 - 178	1			Hemenway Street to near 301 Massach			
	2			Avenue at St. Stephen Street.	4		
	5				78		
308 - 402, 309 - 403)2127 6			02115	10		
,	3			Westland Entrance, Rox., from opposit	50		
	2 5			Fenway to opposite 86 Hemenway Stre			
()2127			Westland Avenue.			
409 - 461	7			Note; this is a park road, under the care, co and custody of the Boston Parks and Recre			
	4 2			Department.	4		
	5				78		
	02127			02115	10		
410 - 462	6 4				0		
	2			West Main Street, W.R., Public way, opposite 520 Harvard Street and 1 Morton S			
	5			to approximately 1,260 feet southwesterly.	14		
(From Albany Street to Dorchester Ave	2127				94		
8	1			02124	7		
	2						
(5)2118			West Milton Place, H.P., Private way, from West Milton Street to northeasterly.	18		
					20		
*Westgate Road, W.R., Private way,				5 02136	8		
opposite 42 Bryon Road within the Tow Newton to approximately 1,400	feet						
southeasterly.	20			West Milton Street, H.P., Public way, Sprague Street near 59 Milton Street and			
6	20			Readville street to the Boston and De			
6 02132	6			Boundary Line.	18		
	612			5	20 8		
Westglow Street, Dor., Public way, from Adams Street to approximately 98 feet north				02136	0		
of 30 Frost Avenue.	16			Westminster Avenue, Rox., Public way,	from		
	73 7			between and opposite 310 and 340 W			
02122	7			Avenue to 3012 Washington Street.	11		
					37		

Street	WdPrec Dist PWD Zip	Street	Wd	Prec Dist PWD Zip
	10			4
02119				7 02126
Westminster Street, H.P., Public way between 85 and 91 Providence Street Wood Avenue.			Westmoreland Street, Dor., Public wa 707 Adams Street to 9 Fairfax Street.	ay, from 16
1 - 73, 2 - 78	18 14			83 7
	5		02124	T
77 - 181	8 02136 18		Westmount Avenue, W.R., Public way, Dent Street to 42 Mt. Vernon Street.	from 31
// - 101	15		1 - 51	20 12
	5 8			6
	02136			6
82 - 172	18		2 - 40, 53	02132 20
	8 5		2 10,00	13
	8			6
	02136			6 02132
Westminster Street, Rox., Public way, Greenwich Street to 60 Hammond Street.	9 37		West Newton Street, B.P., Public way, f Huntington Avenue to Washington between Rutland Street and West B	n Street
02120	10		Street.	TOOKIIIIe
	Sec. 50		35 - 111, 36 - 110	9
Westminster Terrace, Bri., Private way, the Chestnut Hill Avenue to northeasterly.	22 rom 50			1 2
	39			1
02135	4		113 - 223, 116 - 168	02118 4
			115 225, 110 100	3
*Westminster Terrace, Rox., Private wa				2
19 Westminster Avenue to southwesterly.	11 37			02118
	10		114, 170 - 226	4
02119				4 7
*Westmoor Circle, W.R., Private way, fr				1
Westmoor Road to approximately 10 northwesterly.	00 feet 20		230 - 284, 231 - 251	02118 4
northwesterry.	36		250 - 264, 251 - 251	5
00100	6			7
02132				1 02118
*Westmoor Road, W.R., Private way, f			255 - 281	4
Running Brook Road to 22 Willers Street	. 20 36			2 2
	6			1
02132				02118
*Westmoor Terrace, W.R., Private way,	from 95		West Ninth Street, S.B., Public way, from	
Westmoor Road to approximately 34	40 feet		Street to 261 Dorchester Street.	7 52
northwesterly.	20 36			5
	6		02127	
02132			*Weston Street, H.P., Private way, from	m Acton
Westmore Road, Dor., Public way, fi			Street to opposite 15 Upton Street.	18
Deering Road to opposite 132 Hazleton S 1 - 89, 40 - 90	14		5	19 8
,	8		02136	
	4 6		Westover Street, W.R., Public way,	from 50
	02126		Farmington Road to 583 Weld Street.	20
2 - 38	14		6	20 6
	14		02132	

Street	WdPrec	Dist PWD Zip	Street	Wd	Prec Dist PWD Zij
West Park Street, Dor., Public way, a Bernard Street to Standish Street M.B.T.A. Railroad.				257 - 305	5 02127 6 3
02124	3				2 5
West Roxbury Parkway, W.R., from Washington Street to the Boston and B Boundary Line. Note; this is a park road, under the care	rookline			310 - 450, 311 - 463	02127 6 4 2 5
and custody of the D.C.R.	•				02127
240 - 434	20 6 6 6			West Selden Street, Dor., Public wa opposite 31 Crossman Street to 915 Street.	
	02132			Odd	18
243 - 475	20 19 6 6				2 4 7 02126
	02132			Even	18
436 - 566, 477 - 615	20 7 6				1 4 7
	6				02126
568 - 730	02132 20 8			West Service Road, S.B., Public was Boston Wharf Road to the South Bost Road.	ay, from
	5 6				61
617 - 651	02131 20			02210	5
	11 6 6			West Seventh Street, S.B., Public way, Dorchester Avenue at B Street to 197 Do Street.	
655 - 771	02131 20 10			1 - 47, 2 - 48	6 1 2
	6 6 02131			51 - 191, 52 - 146	5 02127 6
732 - 884	20 9 5				2 2 5
	6 02131			150 102	02127
West Rutland Square, B.P., Public wa 495 Columbus Avenue to approximat	ay, from			150 - 192	6 3 2
feet northwesterly.	4 47				5 02127
02118	1			195 - 229, 196 - 230	7 5
West School Street, Chsn., Public way, f					2 5
Main Street to New Rutherford Avenue Austin Street and Essex Street.	between 2 11			West Sixth Street, S.B., Public way, f	
02129	1			Dorchester Avenue to 30 B Street and interval, from 167 D Street to 169 Do Street.	
West Second Street, S.B., Public wa Dorchester Avenue between Gillette F West Broadway to 25 Dorchester Street. 1 - 249, 2 - 304	ark and 6			Note; a portion of West Sixth Street, bet B Street and 250 Dorchester Ave inaccessible as a public way. 1 - 27, 2 - 26	enue, is 6
	1				1
	2				2

Street	WdPrec	Dist PWD Zip	Street	Wd	Prec D	Dist PWD	Zip
	5 02127			West Tremlett Street, Dor., Public w 487 Washington Street to 125 Whitfield	Street.		
132 - 180, 133 - 179	6 2			3	17 47		
	2 5			02124			
183 - 225, 184 - 226	02127 6 3 2			Westview Street, Dor., Public way, from Street at Blue Hill Avenue to appro 1,924 feet easterly.	Stratton ximately		
	5			1 - 25, 60 - 240	14 10		
229 - 263	02127 7				4 7		
	5 2			2.26	02124		
	5 02127			2 - 26	14 2		
230 - 264	7				4 7		
	4 2				02124		
	5 02127			Westville Street, Dor., Public way, Bowdoin Street to 12 Corwin Street.			
West Sorrento Street, Bri., from 31 H Street to southeasterly and from 30 H				1 - 129, 2 - 128	15 5		
Street to northwest of 40 Eatonia Street.	•				4 3		
Public way, from 30 Hopedale Stree Eatonia Street.	t to 40			121 262	02124		
*Private way, from 31 Hopedale S	treet to			131 - 263	15 8		
southeasterly and from 40 Eatonia S northwesterly.	22				3 3		
	19 4			132 - 230	02122 15		
02134				152 - 250	5		
West Springfield Street, B.P., Public we 560 Columbus Avenue to 1721 Was					4 3 02122		
Street. 67 - 175, 68 - 224	9			242 - 264	15 9		
	2 7				3		
	1 02118				3 02122		
185 - 225	4			Westville Terrace, Dor., Public way,			
	4 7			Westville Street to approximately 1 northwesterly.	197 feet 15		
	1 02118				54 3		
West Third Street, S.B., Public way,				02124	5		
and 66 Dorchester Street to 49 West Street. 1 - 191, 2 - 174A				West Walnut Park, Rox., Public was between 120 and 153 Amory Street Washington Street.			
	1			washington Street.	46		
	2 5			02119	10		
176 - 276, 193 - 301	02127 6 3			Westwind Road, Dor., Private way, from Point Drive to South Point Drive.	13		
	2 5				33 3		
280 - 352, 303 - 367	02127 6			02125			
200 - 332, 303 - 307	4 2 5			*Westwood Street, Dor., Private wa Wilrose Street to southwesterly.	uy, from 14 14		
	02127			02121	3		

Street	WdPrec	Dist PWD Zip	Street	Wd	Prec Dist PWD) Zip
Weyanoke Street, Dor., Public way, opposite 62 Carruth Street to Wessex Street				5 02131	6	
3 02124	7			*Whipple Street, Rox., Private way, from Norway Street to southwesterly.	4	
Weybosset Street, Dor., H.P., Public way,					68 10	
621 Cummins Highway and near 204 Gree Road to opposite 50 Mariposa Street.	nfield 18			02115	10	
Roud to opposite 50 manposa Succe.	65			Whitby Street, E.B., from 70 Ashley Stree	t to 8	
02126	8			Ford Street. Public way, from 8 Ford Street to approxin 440 feet northwesterly.	nately	
Weymouth Avenue, W.R., from Washington Street to Cowan Avenue. Public way, from 5011 Washington Street	5011			 *Private way, from the end of the public w 70 Ashley Street. 	ay to 1	
approximately 410 feet northwesterly.				-	13	
*Private way, from the end of the public w	-			1 02128	9	
Cowan Avenue.	20 36			Whitby Terrace, Dor., Public way, from	m 65	
	6			Pleasant Street to approximately 286		
02132				southwesterly.	13 93	
Wharf Street, B.P., Public way, from 102					3	
Street to Well Street.	3 61			02125		
02110	1			Whitcomb Avenue, W.R., Public way, from 1125 Centre Street between Allandale Street	et and	
Wharton Court, H.P., Public way, from 40	Dietz			Westchester Road to 66 Malcolm Road.	19 26	
Road to approximately 180 feet easterly.	18 19				6	
5	8			02130		
02136				White Street, E.B., Public way, from 401 B	lorder	
Wheatland Avenue, Dor., from 505 Washi Street to southwesterly at the M.E				Street to near 196 Trenton Street. 1 - 95, 2 - 92	1 8	
Railroad. Public way, from 505 Washington Stree opposite 289 Norwell Street.	et to				1 9	
*Private way, from 289 Norwell Stre	et to			94 - 118	02128	
southwesterly at the M.B.T.A. Railroad.					9	
1 - 117, 2 - 62	17 3				1 9	
	4			(02128	
	7 02124			*White Street Place, E.B., Private way, fro	om 38	
66 - 116	17			White Street to northerly.	1	
	5				81	
	4 7			02128	9	
	02124			White Oak Road, W.R., Public way, fron	n 126	
Wheatley Way, Rox., Public way, from 99 Street to 130 Zeigler Street.	8			Wren Street to 142 Wren Street.	20 46	
	47 10			02132	6	
02119	10			02152		
*Wheelock Avenue, Dor., Private way, fro	m 12					
Hancock Street to southwesterly.	13 57			Whitfield Street, Dor., Public way, from Norfolk Street to 552 Park Street.		
02125	3			1 - 25, 2 - 98	17 5	
02125					4	
*Whipple Avenue, W.R., Private way,					7 02124	
Brookway Road to 4024 Washington Street	19 11			29 - 147, 112 - 158	17	
					3	

Street	WdPrec	Dist PWD Zip	Street	Wd	Prec Dist PWI) Zip
	4 7			Whittier Street, Rox., Public way, from O Street to 1176 Tremont Street.	Cabot 9	
	02124				47	
Whitford Street, W.R., Public way, fro Kittredge Street to 385 Poplar Street.	om 106			02120	10	
1 - 21, 2 - 22	18			Whittlers Alley, B.P., Private way, from		
	10 5			Commercial Street to northwesterly.	3 11	
	6				1	
25 - 139, 26 - 136	02131 18			02113		
23 - 139, 20 - 130	9			Wichita Terrace, Dor., Public way, from		
	5			River Street to approximately 257 northwesterly.	feet 17	
	6 02131			northwesterry.	14	
Whiting Street Day Dublic way from				3	7	
Whiting Street, Rox., Public way, from Warren Street to 59 Winthrop Street.	1 202A 12			02126		
Ĩ	17			Widett Circle, Rox., Public way, from Fro Road at the Southeast Expressway opp		
02119	10			South Bay Avenue to Frontage Road a		
	120			Southeast Expressway opposite South	-	
Whitman Street, Dor., Public way, from Norfolk Street to approximately 79				Avenue.	8	
southeasterly.	17			1/2	25	
	84 7			02118		
02124	/					
Whitridge Street, Dor., Public way, from	33 Hill			Wiget Street, B.P., Public way, from near 7 1 Margin Street to 90 Salem Street.	North 3	
Top Street to 175 Milton Street.	16			hangin bubbl to yo butch bubbl.	41	
2	12 7			02113	1	
3 02124	/					
Whittemore Street, W.R., Public way	/ from			Wiggin Street, B.P., Public way, from 31 I Bennet Street to 40 Tileston Street.	North 3	
opposite 12 Crest Street to 71 Montview					21	
12	20			02113	1	
12	66				2	
02132				Wigglesworth Street, Rox., Public way, 660 Huntington Avenue to 1605 Tremont S		
Whittemore Terrace, Dor., Public way, 1	from 43			1 - 49	10	
Hancock Street to approximately 2	11 feet 15				2 8	
southwesterly.	13				8 10	
	3				02120	
02125				2 - 24	10 3	
Whitten Street, Dor., Public way, fro Adams Street to 1686 Dorchester Avenue					8	
3 - 71, 6 - 50	16				10 02120	
	4			26 - 34	4	
	3 7				10	
	02122				8 10	
58 - 74	16 5				02120	
	3			*Wilbert Circle, W.R., Private way, from	m 37	
	7			Lorne Street to 29 Wilbert Road.	14	
	02122				94	
Whittier Place, B.P., Private way, from Road between Amy Court and Charles S	Street to			02124	7	
southwesterly.	3 58			*Wilbert Road, W.R., Private way, from	n 156	
	1			American Legion Highway to approxim		
02114				720 feet southeasterly.	14 94	

Street	WdPrec	Dist PWD Zip	Street	Wd	Prec Dist PWD Zip
02124	7			Wilkes Passage, B.P., Public way, from oppo 32 Bradford Street to opposite 1264 Washing	
*Wilbert Road, W.R., Private way, from Harvard Street to approximately 580 northwesterly.				Street. Note; this passage, runs parallel with Pe Park.	ters 3 72
02124	7			02118	
*Wilbur Court, E.B., Private way, from Sumner Street to southwesterly.	319 1 31 9			*Wilkins Place, W.R., Private way, from Sycamore Street to northerly. 5 02131	32 19 10 3
02128	9			Wilkinson Park, Dor., Public way, from 56 F	Past
Wilbur Street, Dor., Public way, from 7 Cus Avenue to 4 Upham Avenue.	13			Street to approximately 245 feet southeasterly	/. 15
	57 3			4	33
02125				02122	
Wilcock Street, Dor., Public way, from Blue Hill Avenue to near 636 Morton Street 4				Willers Street, W.R., Public way, from near Edgemere Road to approximately 20 southeast of Fensmere Road.	feet 20 36
02124				02132	6
Wilcox Road, Dor., Public way, from Beaumont Street to opposite 56 Elmer Road				*Willet Street, W.R., Private way, from Ea Street to 4935 Washington Street.	ngle 20 10
02124				6	6
*Wilcutt Road, Dor., Private way, from Rosseter Street to southwesterly.	n 63 14 44 3			02132 William C. Kelly Square, E.B., at the junction Bennington Street, Border Street, Liverp Street, Meridian Street and Saratoga Street. 1 - 9, 14 - 16, 66 - 68	
Wilder Street, Dor., Private way from bet	ween			1 - 9, 14 - 10, 00 - 00	6
74 and 94 Geneva Avenue to 34 Oldfields R				02	1 9 128
3	43			20 - 34, 21 - 35	1
02121					4 1
Wildwood Street, Dor., from 40 Woolson S to northeast of 31 Middleton Street. Public way, from 40 Woolson Street to opp				02 William Cardinal O'Connell Way, B.P., Pul	9 128 blic
 31 Middleton Street. *Private way, from 31 Middleton Street northeasterly. 	et to			way, from 51 Blossom Street to 20 Stanif Street.	
1 - 3, 2 - 4	14 13			02114	1
	4			William E. Mullins Way, B.P., Public way, fr	om
0 - 64, 7 - 53	7 2124 14			321 Harrison Avenue to Washington Sti between Herald Street and Traveler Street.	
	5 4 7			02118	1
55 - 93, 66 - 94	2124 14 5 4 7 2126			William F. McClellan Highway, E.B., from East Boston Expressway at 398 Benning Street to the Boston and Revere Boundary Lin Note; this highway, is under the care, con and custody of the MassDOT. 1 - 21, 2 - 22	ton ne.

Street	WdPrec	Dist PWD Zip	Street	Wd	Prec Dist PW	D Zip
	1				10	
	9			02119		
23 - 275, 24 - 306	02128 1 11 1			Williams Street, W.R., Public wa Street, opposite 142 Carolina Street Street to 265 Forest Hills Street.		
	9			1 - 9	11	
	02128				10 6	
279 - 381, 310 - 412	1 13				2	
	15				02130	
	9			2 - 8	19 6	
282 482 414 514	02128 1				6	
383 - 483, 414 - 514	14				2	
	1			12 - 202	02130 11	
	9			12 - 202	7	
	02128				6	
William J. Day Boulevard, Dor., Castle Island to Kosciuszko Circle.	S.B., from				2 02130	
Note; this is a park road, under the c	are, control			13 - 167	11	
and custody of the D.C.R.	,				8	
6/7	22				6	
1/9	23				2 02130	
02125				William T. Morrissey Boulevard		
William Jackson Avenue, Bri., Public 112 Academy Hill Road to 81 Ch Avenue.	estnut Hill			Columbia Road at Kosciuszko (Neponset River Bridge. Note; this boulevard, is under the	Circle to the	
Odd	21 13			and custody of the D.C.R.	13	
	9			1 - 201, 2 - 200	3	
	4				3	
Even	02135 22				3 02125	
Lven	9			204 - 552, 205 - 553	13	
	9				10	
	4 02135				3	
					02125	
Williams Avenue, H.P., Public way, Truman Parkway to the Boston a Boundary Line.				620 - 780, 621 - 781	16 2 3	
2 - 38	18				7	
	16 5				02122	
	8			784 - 848, 785 - 849	16 5	
	02136				3	
9 - 55	18 18				7	
	5			856 - 1176, 857 - 1177	02122 16	
	8			850 - 1170, 857 - 1177	10	
48 - 66, 65 - 169	02136 18				3	
48 - 00; 05 - 109	17				7	
	5				02122	
	8			Willis Street, Dor., Public way, from	n 11 Pleasant	
80 - 170	02136 18			Street to 36 Sumner Street. 1 - 15, 2 - 50	13	
	16			,	6	
	5				3	
	8 02136				3 02125	
				19 - 49	7	
Williams Street, Rox., Public way, Shawmut Avenue to 2115 Washington					9	
Shawmut Avenue to 2115 washington	47				2	

		Street	WdPrec	Dist PWD Zip	Street	Wd	Prec	Dist PWD	Zip
Williota Rad, Br., Pablic way, from opposite 91 Core Rad to the Boston and Brookine Boundary Line. 2132 9 4 9 4 9 4 9 4 9 4 9 4 9 6 6 6 * Willoughby Place, Rox., Private way, from opposite 14 Blanchard Street to northwesterly 57 10 10 7 10 7 11 7 11 7 11 8 11 7 11 7 11 10 11 10 11 10 11 10 12 10 13 10 14 10 15 10 16 12 16 12 16 22 16 22 16 12 16 22 16 23 17 14 16 12 16 12 17 14 18 14 19 14 19 14 19 14			3				18		
Willow Rad, Br., Public way, from opposite Pointary Line. 12 Particewar, Row W.R., Public way, from 8 Pointary Line. 12 Particewar, Row M.R., Public way, from 8 9 6 6 6 *Willowghby Place, Rox, Private way, from opposite 14 Banchaid Street to northwestery. 9 6 9 7 6 6 90 7 7 Note the Boston and Bookline Boundary Line. 10 02119 7 Note the Boston and Bookline Boundary Line. 8 1-47, 24-46 2 02132 10 1-47, 24-46 2 02132 10 02135 10 10 10 10 1-47, 24-46 2 02133 10 1-47, 24-46 2 02132 02132 Willow Avenue, ILP, Public way, from 51 10 10 1-47, 24-46 2 02132 11 1-47, 24-46 2 02132 12 1-1 11 12 12 12 1-1 11 12 12 12 1-1 11 12 12 </td <td></td> <td></td> <td>02125</td> <td></td> <td></td> <td></td> <td>6</td> <td></td> <td></td>			02125				6		
$\begin{array}{llllllllllllllllllllllllllllllllllll$						02132			
9 4 19 02146 6 6 *Willoughby Place, Rox., Private way, from opposite 14 Blanchard Struct to northwestery. 9 0 7 9 10 7 9 02119 8 10 10 7 10 11 14, 2, 24 - 40 2 12 14, 2, 24 - 40 2 13 10 2 14, 2, 24 - 40 2 14 22 10 12 14, 2, 24 - 40 2 14 22 10 12 14, 2, 24 - 40 2 14 22 10 14 22 10 15 10 213 16 11 12 17 10 14 18 14 14 19 1213 14 19 11 14 19 1213 14 19 1213 14 19 1214 14 19 1213 14 19 1214 14 19 1214 14 19 1215 12 101 14<	Boundary LI	ne.							
*Willoghy Place, Rox, Private way, from opposite 14 Blanchard Street to northwesterly.									
*Willow Place, Rox, Private way, from opposite 14 Blanchard Streets to northwesterly. 10 10 10 10 10 10 10 10 10 10	02146						6		
Jamaicaway to the Boston and Brookline Biological Publication Street, Dir., Public way, from 125 Catter Street, B.P., Public way, from 175 Catter Street, B.P., Public way, from 178 Catter Street, B.P., Public way, from 128 Catter Street, B.P., Public way, from 128 Catter Street, B.P., Public way, from 126 Catter Stree	*Willoughby	Place, Rox., Private way	y, from						
Note; this is a park road, under the care, control and custory of the D.C.R. Northeasterly side. 10 Sciencing Road to 21 Rogers Park Avenue. 1 - 47, 24 - 46 2 - 16 2 - 104, 35 - 105 14 2 - 104, 35 - 105 17 2 - 16 2 - 104, 35 - 105 17 2 - 16 2 - 104, 35 - 105 17 2 - 104, 35 2 - 104 2 - 104	opposite 14 I	Blanchard Street to northwes	95			Jamaicaway to the Boston and Brook			
Willoughly Street, Bri., Public way, from 51 Northeasterly side: 10 1 - 47, 24 - 40 2 2 1 - 47, 24 - 40 2 2 2 - 16 22 2 2 - 16 22 2 2 - 16 22 2 2 - 16 22 2 2 - 16 22 2 2 - 16 22 2 2 - 16 22 2 2 - 16 22 2 2 - 16 22 2 2 - 16 22 2 2 - 16 22 2 2 - 16 22 2 2 - 16 2 2 2 - 16 2 2 2 - 16 2 2 2 - 16 2 2 2 - 16 2 2 2 - 16 2 2 2 - 16 2 2 2 - 16 2 2 2 - 16 2 2 2 - 16 2 1 2 - 16 3 2 2 - 16 3 2 2 - 104, 35 - 105 14 Willow Avenue, Dr.Public way, from 18/street, Dr.Public way, from 14 2 2 - 102			7			Note; this is a park road, under the care, con	trol		
Glemmin Road to 21 Rogers Park Avenue. $1 - 47, 24 - 46$ 229021329021352 - 1622902135021350213202135021320213502132Willow Avenue, H.P., Public way, from 23 Hyde1 - 3191 - 3191 - 3190213502135021240213502124021361 - 31021371 - 310213802124021361 - 311 - 3114902124021361 - 311 - 103, 2 - 961 - 103, 2 - 961 - 103, 2 - 961 - 103, 2 - 961 - 103, 2 - 961 - 103, 2 - 961 - 103, 2 - 971 - 103, 2 - 961 - 103, 2 - 1051 - 103, 2 - 961 - 103, 2 - 1051 - 103, 2 - 961 - 103, 2 - 1051 - 103, 2 - 961 - 103, 2 - 1051 - 103, 2 - 961 - 103, 2 - 1051 - 103, 2 -		0	51			Northeasterly side.			
$\begin{array}{cccccccccccccccccccccccccccccccccccc$									
9 Southwesterly side. 10 02135 02132 9 02133 02135 02132 9 02135 02135 02132 Willow vood Street, Dor, Public way, from 355 02135 02135 02136 Willow vood Street, Dor, Public way, from 351 14 5 8 02124 02136 2 - 104, 35 - 105 14 7 02124 02124 02135 2 - 104, 35 - 105 14 7 02124 02124 Willow Court, Dor, Public way, from Allstate 4 Road near Massachasetis Avenue to near 59 14 Enterprise Street, 82 02125 02124 Willow Street, B.P., Public way, from 37 1 - 103, 2 - 96 Chestnut Street, to 86 Mt, Verno Street, 5 1 38 02124 Willow Street, W.R., from 32 Farmington Road to 1785 02124 Centre Street, Prom 32 Farmington Road to 1785 02126 1 - 123, 2 - 168 1 02126 1 - 123, 2 - 168 1 1									
$\begin{array}{ccccc} & & & & & & & & & & & & & & & & &$							-		
$\begin{array}{ccccc} 0 & 0 & 0 & 0 \\ 2 - 16 & 2 & 0 & 0 \\ 4 & 0 & 0 & 0 \\ 0 & 135 & 0 & 0 \\ 0 & 0 & 0 & 0 \\ 0 & 0 & 0 & 0$						Southwesterly side.			
9 02132 9 Willow vocod Street, Dor., Public way, from 35 02135 1 - 31 1 - 31 12 Park Avenue to 151 Providence Street. 18 2136 2 - 104, 35 - 105 14 7 5 02132 1236 2 - 104, 35 - 105 14 12 7 14 7 14 7 14 7 14 7 14 80 2 - 104, 35 - 105 14 14 82 02124 9 14 1010 14, 35 - 105 11 14 11 13 12 14 82 02124 101 14 102125 100 - 174, 111 - 183 11 101, 2 - 96 12 100 - 174, 111 - 183 13 17 14 100 - 174, 111 - 183 14 100 - 174, 111 - 183 15 16 16 02124 17 11 18 100 - 174, 111 - 183 19 17 101 17 11 101 </td <td></td> <td></td> <td></td> <td></td> <td></td> <td></td> <td>6</td> <td></td> <td></td>							6		
9 02135Willow vood Street, Dor., Public way, from 355 Norfolk Street to 166 Woodrow Avenue.Willow Avenue, H.P., Public way, from 923 Hyde Park Avenue to 151 Providence Street.1 - 3145 5 6802124201362 - 104, 35 - 10513Willow Court, Dor, Public way, from Allstate Road near Massachusetts Avenue to near 59 Enterprise Street.1347 6 70212402124Willow Street, B.P., Public way, from 37 Chestnut Street to 86 Mt. Vernoo Street.11101100171113021208100 - 174, 111 - 18317Willow Street, W.R., from 32 Farmington Road to approximately 358 feet southeast of 1780 Centre Street.0212402124Private way, from 32 Farmington Road approximately 358 feet southeast of 1780 Centre Street.0212402124Willow Street, Street is approximately 358 feet southeast of 1780 Centre Street.0212402124Private way, from 32 Farmington Road to approximately 358 feet southeast of 1780 Centre Street.0212402124Villow Street, Street is approximately 358 feet southeast of 1780 Centre Street.0212402124Villow Street, Street is approximately 358 feet southeasterity. Centre Street.0212666 6 6 0213202126646 0213202126627 0213202136202136Willow Street is approximately 200213613100 021320213613 <td< td=""><td>2 - 16</td><td></td><td></td><td></td><td></td><td></td><td></td><td></td><td></td></td<>	2 - 16								
4 02135Willow was Street, Dor, Public way, from 355Willow Arenne, H.P., Public way, from 923 Hyde Park Avenue to 151 Providence Street.1111112580212402136202124Willow Court, Dor., Public way, from Allstate Road near Massachusetts Avenue to near 59 Enterprise Street.138202124021258Willow Street, B.P., Public way, from 37 Chestnut Street to 86 Mt. Vernon Street.130210810210802124Willow Street, Street.38 7 10210802124Willow Street, Street.5 38 7 70210802124Willow Street, Street.7 10210802124Willow Street, Street.7 10210802124Willow Street, Street.7 10210802124Willow Street, Street.7 1021087 1Willow Street, P. Public way, from 1780 Centre Street.1 1021261 6 6 0112241123 7 7112 2112 1113 1113 11100 - 174, 111 - 183 7 7 7112 21123 7 7112 21124 1113 21100 - 174, 111 - 183 21123 2			-						
Willow Avenue, H.P. Public way, from 923 Hyde Park Avenue to 151 Providence Street.18 14 7 5 82-104, 35 - 10514 02136 1334Willow Court, Dor, Public way, from Allstate Road near Massachusetts Avenue to near 59 Enterprise Street.7 7 82 Courte Street.7 7 02125 02124 Willow Street, B.P., Public way, from 37 Chestnut Street to 86 Mt. Vernon Street.12 38 7 1 02125 02124 Willow Street, W.R., from 32 Farmington Road to approximately 358 feet southeast of 1780 Centre Street.100 - 174, 111 - 183 7 7Willow Street, Street.20 7Public way, from 1780 Centre Street to approximately 358 feet southeast of 1780 Centre Street.2126 12 $1 - 123, 2 - 168$ 20 12 12 $1 - 123, 2 - 168$ 20 1232 12 $1 - 123, 2 - 168$ 20 1232 12 $1 - 123, 2 - 168$ 20 1232 12 $127 - 271, 176 - 280$ 20 20 128 $127 - 271, 1$			-			Norfolk Street to 166 Woodrow Avenue.			
Park Avenue to 151 Providence Street.184141475802124021362 - 104, 35 - 10514Wilkow Court, Dor, Public way, from Allstate4Road near Massachusetts Avenue to near 597Enterprise Street.70212582Wilkow Street, B.P., Public way, from 37Chestnut Street to 86 ML Vernon Street.31 - 103, 2 - 9611202108100 - 174, 111 - 183Wilkow Street, W.R., from 32 Farmington Road to 1785Centre Street.02124Public way, from 1780 Centre Street.Private way, from 1780 Centre Street.0212666612121212121212121314151617181819191112100 - 174, 111 - 1831112111212121314141515161718191911121112121314151516171819191112 <td>Willow Avenu</td> <td>Ie. H.P., Public way, from 92</td> <td>3 Hvde</td> <td></td> <td></td> <td>1 - 31</td> <td></td> <td></td> <td></td>	Willow Avenu	Ie. H.P., Public way, from 92	3 Hvde			1 - 31			
58 02124 02136 $2 - 104, 35 - 105$ 14 Wilkow Court, Dor., Public way, from Allstate Road near Massachusetts Avenue to near 59 Enterprise Street. 7 02124 02125 7 02125 02124 Wilkow Street, B.P., Public way, from 37 Chestnut Street to 86 Mt. Vernon Street. 17 12 02108 $100 - 174, 111 - 183$ 17 $100 - 174, 111 - 183$ Wilkow Street, W.R., from 32 Farmington Road to approximately 358 feet southeasterly. 2124 02124 Wilkow Street, J. Public way, from 1780 Centre Street. 02124 Wilkow Street, 38 to approximately 358 feet southeasterly. $1 - 123, 2 - 168$ 02124 Wilkow Street, 38 to 6 02124 02124 Wilkow Terete, $1 - 123, 2 - 168$ 20 16 Wilkow Terete, 02132 20 Wilkow Terete, W.R., Public way, from 128 02132 20 Wilkow Terete, W.R., Public way, from 128 02132 20 Wilkow Terete, W.R., Public way, from 128 02132 20			18						
02136 $2 - 104, 35 - 105$ 14 Willow Court, Dor, Public way, from Allstate 13 Road near Massachusetts Avenue to near 59 7 Enterprise Street. 7 82 02125 Willow Street, B.P., Public way, from 37 12 Chestnut Street to 86 Mt. Vernon Street. 5 38 7 02108 100 - 174, 111 - 183 Willow Street, W.R., from 32 Farmington Road 7 10 approximately 358 feet southeast of 1780 7 Centre Street. 02124 Public way, from 128 02124 Villow Street, Street. 02124 100 - 174, 111 - 183 17 02108 100 - 174, 111 - 183 Willow Street, W.R., from 32 Farmington Road 0 10 approximately 358 feet southeast of 1780 02124 Centre Street. 02124 Private way, from 1780 Centre Street to 02124 1 - 123, 2 - 168 20 02132 17 127 - 271, 176 - 280 20 02132 02136 Willow Terrace, W.R., Public way, from 128 8 02132 <td>5</td> <td></td> <td></td> <td></td> <td></td> <td>02</td> <td></td> <td></td> <td></td>	5					02			
Willow Court, Dor, Public way, from Allstate Road near Massachusetts Avenue to near 59 Enterprise Street. 4 22125 Wilmigton Avenue, Dor, Public way, from 14 Gallivan Boulevard to opposite 18 Ogden Street. 1 - 103, 2 - 96 7 12 Willow Street, B.P., Public way, from 37 Chestnut Street to 86 Mt. Vernon Street. 3 02108 $1 - 103, 2 - 96$ 12 17 12 Willow Street, W.R., from 32 Farmington Road to approximately 358 feet southeast of 1780 Centre Street. $00 - 174, 111 - 183$ 17 17 $100 - 174, 111 - 183$ 17 Willow Street, W.R., from 128 to approximately 358 feet southeast of 1780 Centre Street. 02124 02124 Villow Street, W.R., from 32 Farmington Road to approximately 358 feet southeast of 1780 Centre Street. 02124 02124 Villow Street, W.R., from 1780 Centre Street to approximately 358 feet southeast of 1780 Centre Street. 02124 02124 Villow Street, W.R., from 1780 Centre Street to approximately 358 feet southeast of 1780 Centre Street. 02124 02124 Villow Street, W.R., from 1780 Centre Street. 02124 02124 02124 Villow Street, W.R., Pivate way, from 128 Centre Street. 86 Centre Street. 7 20 20 Villow Terrace, W.R., Public way, from 128 Willow Street to approximately 240 feet couthwester to to approximately 240 feet Centre Street. 20			0						
Road near Massachusetts Avenue to near 59 Enterprise Street.7 7 0212482 02125 3 02125Wilmington Avenue, Dor., Public way, from 14 Galivan Boulevard to opposite 18 Ogden Street. 1 - 103, 2 - 9602126 1 02108 1 02108 0 02124 0 02125 0 02126 10 $127 - 271, 176 - 280$ 20 <	Willow Cour	t Dor Public way from	Allstate						
Enterprise Street.702124 82 3 Wilmington Avenue, Dor., Public way, from 14 Gallivan Boulevard to opposite 18 Ogden Street.02125IWillow Street, B.P., Public way, from 37 Chestnut Street to 86 Mt. Vernon Street.1 38 1 102108021240210802124Willow Street, W.R., from 32 Farmington Road to approximately 358 feet southeast of 1780 Centre Street.02124Public way, from 32 Farmington Road to 1785 Centre Street.02124Pivate way, from 1780 Centre Street to approximately 358 feet southeasterly.021241 - 123, 2 - 168206 6 (2132)67 (2132)20127 - 271, 176 - 280206 6 (2132)20Willow Terrace, W.R., Public way, from 128 Willow Street to approximately 240 feet restreet.180213202136Willow Street to approximately 240 feet restreet.850213220021322002132200213220021322002134200213520021362002136200213620031320031420031520									
3Wilmington Avenue, Dor, Public way, from 14 Galivan Boulevard to opposite 18 Ogden Street.Willow Street, B.P., Public way, from 37 Chestnut Street to 86 Mt. Vernon Street5 38 11 - 103, 2 - 9617 12 37 1O210802124 100 - 174, 111 - 18302124 100 - 174, 111 - 18302124 37 7Willow Street, W.R., from 32 Farmington Road to approximately 358 feet southeast of 1780 Centre Street.02124 37 702124Public way, from 1780 Centre Street to approximately 358 feet southeasterly. 1 - 123, 2 - 16802124 2002124Private way, from 1780 Centre Street to approximately 358 feet southeasterly. 6 6 6 21220212624 7 20127 - 271, 176 - 28020 20 6 6 6 213218 20 20 200213638 2 20 20Willow Terrace, W.R., Public way, from 128 Willow Street to approximately 240 feet rawthwerster, willow Street to approximately 240 feet rawthewerster, will be approximately 240 feet rawthewerster, will be approximately 240 feet rawthewerster, will be approximately 240 feet <td>Enterprise St</td> <td>reet.</td> <td></td> <td></td> <td></td> <td>02</td> <td></td> <td></td> <td></td>	Enterprise St	reet.				02			
02125Gallivan Boulevard to opposite 18 Ogden Street.Willow Street, B.P., Public way, from 37 Chestnut Street to 86 Mt. Vernon Street.5 38 38 71 1 021240210802124 100 - 174, 111 - 18302124 7 7Willow Street, W.R., from 32 Farmington Road to approximately 358 feet southeast of 1780 Centre Street.4 3 7 7Public way, from 32 Farmington Road to 1785 Centre Street.02124Private way, from 1780 Centre Street to approximately 358 feet southeasterly. 1 - 123, 2 - 16820 206 6 021327 7Willow Terrace, W.R., Public way, from 128 Willow Street to approximately 240 feet contres tree to approximately 240 feet contres tree to approximately 240 feet contextent.Willow Street to approximately 240 feet contextent.Willow Street to approximately 240 feet contextent.20Willow Street to approximately 240 feet contextent.20						Wilmington Avenue, Dor Public way from	14		
Willow Street, B.P., Public way, from 37 1 Chestnut Street, B.P., Public way, from 37 5 1 38 02108 02124 100 - 174, 111 - 183 17 Willow Street, W.R., from 32 Farmington Road to 1785 02124 Centre Street. 7 Public way, from 32 Farmington Road to 1785 02124 Centre Street. 7 Private way, from 1780 Centre Street to approximately 358 feet southeasterly. 02124 1 - 123, 2 - 168 20 6 7 02122 7 02124 Wilmore Street, Dor., Public way, from 1326 Blue Hill Avenue to 569 Norfolk Street. 18 02126 7 02132 02126 *Wilmor Street, W.R., Private way, from near 917 American Legion Highway to 50 Navarre Street. 18 02132 20 2136 Willow Street to approximately 240 feet outproximately 193 feet southwesterly. 20 Willow Street to approximately 240 feet outproximately 193 feet southwesterly. 20	02125		5						
Chestnut Street to 86 Mt. Vernon Street.5 38 110210802124Willow Street, W.R., from 32 Farmington Road to approximately 358 feet southeast of 1780 Centre Street.100 - 174, 111 - 183Public way, from 32 Farmington Road to 1785 Centre Street.02124Private way, from 1780 Centre Street to approximately 358 feet southeasterly. 1 - 123, 2 - 16802124Willow Terrace, W.R., Public way, from 128 (02132100 - 174, 111 - 183Willow Terrace, W.R., Public way, from 128 Willow Street to approximately 240 feet routhwesterly02Willow Street to approximately 240 feet routhwesterly2002132202136202020202020202020202020202136202136202136202136202136202136202136202136202136202136202136	Willow Stre	et. B.P., Public way, fr	om 37			1 - 103, 2 - 96			
38 02108 02124 Willow Street, W.R., from 32 Farmington Road 100 - 174, 111 - 183 17 to approximately 358 feet southeast of 1780 4 3 Centre Street. 02124 100 - 174, 111 - 183 17 Public way, from 32 Farmington Road to 1785 02124 100 - 174, 111 - 183 17 Centre Street. 02124 2124 2124 2124 Private way, from 1780 Centre Street to approximately 358 feet southeasterly. 02124 <			5						
02108 02124 Willow Street, W.R., from 32 Farmington Road to 1780 100 - 174, 111 - 183 Centre Street. 7 Public way, from 32 Farmington Road to 1785 02124 Centre Street. 02124 Private way, from 1780 Centre Street to approximately 358 feet southeasterly. 02124 1 - 123, 2 - 168 20 6 7 6 7 02132 24 127 - 271, 176 - 280 20 6 20 6 20 6 20 6 20 6 20 6 2 02132 20 Willow Terrace, W.R., Public way, from 128 20 Willow Street to approximately 240 feet 20 Willow Street to approximately 240 feet 20							7		
Willow Street, W.R., from 32 Farmington Road to approximately 358 feet southeast of 1780 Centre Street.4 3 7 02124Public way, from 32 Farmington Road to 1785 Centre Street.02124Private way, from 1780 Centre Street to approximately 358 feet southeasterly. 1 - 123, 2 - 16820 71 - 123, 2 - 16820 6 6 6 6 021327127 - 271, 176 - 28020 20 6 6 6 021327Willow Terrace, W.R., Public way, from 128 Willow Street to approximately 240 feet routhwesterly.20Willow Street to approximately 240 feet routhwesterly.202020 202020 202020 202020 202020 20 202020 20 202020 20 202020 20 202020 20 202020 20 202020 20 202020 20 202020 20 202020 20 202020 20 202020 20 202020 20 202020 202020 20 202020 20 202020 20 202020 20	02108		1						
to approximately 358 feet southeast of 1780 Centre Street. Public way, from 32 Farmington Road to 1785 Centre Street. Private way, from 1780 Centre Street to approximately 358 feet southeasterly. 1 - 123, 2 - 168 20 1 - 123, 2 - 168 20 1 - 123, 2 - 168 20 24 24 24 24 24 25 26 20 20 20 20 20 20 20 20 20 20 20 20 20	Willow Stree	t WR from 32 Farmingto	n Road			100 - 174, 111 - 185			
Outlie Street.Public way, from 32 Farmington Road to 1785 Centre Street.02124Private way, from 1780 Centre Street to approximately 358 feet southeasterly. 1 - 123, 2 - 168Wilmore Street, Dor., Public way, from 1326 Blue Hill Avenue to 569 Norfolk Street.1 - 123, 2 - 168206767702126820620620127 - 271, 176 - 28020206626262127 - 271, 176 - 2802020662620213202132Willow Terrace, W.R., Public way, from 128 Willow Street to approximately 240 feet outbursterly202020									
Willow Terrace, W.R., Public way, from 128Willow Street to approximately 240 feet outburster202020213220202132213220202132213220202132213220202132213220202136213220213620213220202136213220202021322020202132202021362020202020202020			1505			02			
Private way, from 1780 Centre Street to approximately 358 feet southeasterly. 1 - 123, 2 - 168 20 32 1 - 123, 2 - 168 20 24 6 6 7 02132 02132 7 127 - 271, 176 - 280 20 85 6 6 2 02132 02132 18 Willow Terrace, W.R., Public way, from 128 240 feet Willow Street to approximately 240 feet 20 20 20 2132 20			1/85						
approximately 358 feet southeasterly. 24 $1 - 123, 2 - 168$ 20 18 0212 6 6 6 6 6 6 $127 - 271, 176 - 280$ 20 20 6 6 6 6 6 20 6 2132 20 02132 02136 Willow Terrace, W.R., Public way, from 128Willow Street to approximately 240 feetWillow Street to approximately 240 feet 20	Private way,	from 1780 Centre St	reet to						
18 02126 6 6 6 6 02132 127 - 271, 176 - 280 127 - 271, 176 - 280 20 20 6 6 2 02132 02136 Willow Terrace, W.R., Public way, from 128 Willow Street to approximately 240 feet willow Street to approximately 240 feet 20 20 20 20 20			20				24		
6 6 02132 02132 127 - 271, 176 - 280 20 20 6 6 2 02132 0 Willow Terrace, W.R., Public way, from 128 Willow Street to approximately 240 feet Willow Street to approximately 240 feet 20 20 20 20 20 20 20 20 20 20 20 20 20 20 20 20 20	1 - 123,	2 - 108				02126	7		
02132 02132 127 - 271, 176 - 280 20 20 6 6 2 02132 02132						02120			
127 - 271, 176 - 280 20 917 American Legion Highway to 30 Navane 20 6 85 6 2 02132 Willow Terrace, W.R., Public way, from 128 Willow Street to approximately 240 feet 02132 Willow Street to approximately 240 feet 20 20 20 20 20									
20 85 6 2 02132 02136 Willow Terrace, W.R., Public way, from 128 Wilna Court, W.R., Public way, from 72 Willow Street to approximately 240 feet withwasterly 20	127 - 27	71, 176 - 280							
6 02132 Willow Terrace, W.R., Public way, from 128 Wilna Court, W.R., Public way, from 72 Willow Willow Street to approximately 240 feet Street to approximately 193 feet southwesterly. 20 20						Succi.			
02132 02136 Willow Terrace, W.R., Public way, from 128 Wilna Court, W.R., Public way, from 72 Willow Willow Street to approximately 240 feet Street to approximately 193 feet southwesterly. 20 20						00104			
Willow Terrace, W.R., Public way, from 128 Willow Street to approximately 240 feet 20						02136			
Willow Street to approximately 240 feet 20	Willow Terr	ace, W.R., Public way fro	om 128						
southwesterly 20	Willow Str	eet to approximately 24				Street to approximately 193 feet southwester	-		
	southwesterl	у.	20			18			

Street	WdPrec Dist PW	VD Zip	Street	Wd	Prec	Dist PWD	Zip
				between 79 and 95 Broadway.	5		
02132					12		
Wilrose Street, Dor., Public way, from 17 Pur Avenue to approximately 80 feet northwest				02116	1		
Westwood Street at the M.B.T.A. Railroad.				Winchester Terrace, W.R., Public way, from			
Odd	14 1			Westchester Road to approximately 290 northeasterly.	feet 19		
	4				26		
02	3 121			02130	2		
Even	15				102		
	1 3 3			Windermere Road, Dor., Public way, from Cushing Avenue to 107 Stoughton Street.	102 13 63		
02	121			02125	3		
Wilson Park, Bri., Public way, from 14	686						
Commonwealth Avenue to 1688 Commonwealth Avenue.	alth 21			Windham Road, H.P., W.R., Public way, f 260 Austin Street to 85 Dale Street.	rom 18 22		
9	12 4			5	8		
02135	4			02136			
Wilson Square, Bri. Note; see George A. Wilson Square.				Windom Street, Bri., Public way, from Cambridge Street to approximately 95 northwest of 60 Hopedale Street.			
*Wilson Street, W.R., Private way, from Au	stin				19 4		
Street to between 50 and 56 Lorne Street.	14 94			02134	4		
	7			Windsor Street, Rox., Public way, from	675		
02124				Shawmut Avenue between Hammond Street	and		
Wilton Street, Bri., Public way, from	40			Melnea Cass Boulevard to near 46 Warv Street.	vick 9		
Braintree Street to 391 Cambridge Street.	22 29			Succi.	37		
	4			02120	1		
02134				Winfield Street, S.B., Public way, from 460 1	East		
Wilton Street, H.P., Public way, from 1448 H Park Avenue to approximately 452 southeasterly at the Neponset River Reservation	feet on.			Eighth Street to 431 East Seventh Street.	7 32 5		
18	18 58			02127			
02136	56			*Wingate Road, H.P., Private way, from Neponset Valley Parkway to approximately			
				feet northeasterly.	18		
*Wilton Terrace, Bri., Private way, from Wil Street at 40 Braintree Street to southwesterly.				5	20 8		
,	29			02136	,		
02134	4			Winship Place, Bri., Private way, from	32		
Wiltshire Road, Bri., Public way, from	145			Winship Street to southeasterly.	22 39		
Chestnut Hill Avenue to 172 Foster Street. Note: the portion of Wiltshire Road, from				02135	4		
Foster Street to a point approximately 100	feet			Winship Street, Bri., Public way, from	66		
northwest of 3 Portina Road, is unconstruct but is, part of the public way.	ted, 22			Chestnut Hill Avenue to 288 Washington Street			
but is, part of the public way.	99			1 - 59, 2 - 58	22		
02135	4				3 9		
	105				4		
Winborough Street , H.P., Public way, from Taunton Avenue to 23 Tileston Street.	105 18			60 - 64, 61 - 63	2135 21		
	55				13		
02126	8				9 4		
	-om			02	135		
Winchester Street, B.P., Public way, fi between 108 and 122 Arlington Street							

Street	WdPrec	Dist PWD Zip	Street	Wd	Prec Dist PWD	Zip
Winslow Street, H.P., from 1421 River S northwest of 145 Child Street.				02110	1	
Public way, from 1421 River Street to 144 Street. Private way, from 145 Child Street	eet to			Winthrop Square, B.P., at the junction Devonshire Street, Otis Street and Wint Lane.		
northwesterly.	18 12			Lane.	61	
5 02136	8			02110	1	
Winslow Street, Rox., Public way, from b 194 and 208 Dudley Street to oppose Zeigler Street.	site 80 8			Winthrop Street, Chsn., Public way, from Main Street to 1 and 50 Monument Square.		
02119	47 10			1 - 37, 2 - 14	2 1 1	
Winslow Square, Rox.				0	1 2129	
Note; see Commodore Winslow Square.				18 - 74, 59 - 69	2 2 3	
Winston Road, Dor., Public way, fro Lucerne Street to between and opposite 50 Willowwood Street.					1 1	
Odd	14				2129 for m	
	12 4 7			Winthrop Street, Dor., Rox., Public way, between and opposite 14 and 28 Brook Av to 108 Warren Street.		
Even	02124 14			1 - 69, 2 - 24	12 1	
	13 4				7 10	
	7				2119	
	02124			40 - 70	8 4	
*Winter Place, B.P., Private way, free Winter Street to southwesterly.	om 24 3				7 10	
	82 1				2119	
02108	1			72 - 158, 73 - 159	7	
Winter Street, B.P., Public way, from Tremont Street to 435 Washington Street.					7 3/10 2119	
Odd	3 6			169 - 193, 170 - 194	8 5	
	1 1				7 3/10	
Even	02108 3			0	2119	
	8 2 1			Winthrop Street, E.B., Public way, from Maverick Square to opposite 32 Paris Street		
	02108			00100	9	
Winter Street, Dor., Public way, from 34				02128 Wintheon Street, U.D. Dublic way from	. 14	
Street to 409 Bowdoin Street.	15 43 3			Winthrop Street, H.P., Public way, from Central Avenue to approximately 200 southwesterly and after an interval,	feet from	
02122				Harvard Avenue to approximately 100 southwesterly.	feet	
Winter Street, H.P., Public way, fi Glenwood Avenue to Reservation Road b Hyde Park Avenue and the Neponset Rive	etween er. 18			Odd	18 13 5	
5	18 8				8 2136	
02136 Winthrop Lane, B.P., Public way, from 8	0 Arch			Even	18 18	
Street to 20 Winthrop Square at Dev	onshire				5 8	
Street and Otis Street.	3 61			0	2136	

Street	WdPrec Dist PV	WD Zip	Street	Wd	Prec	Dist PWD	Zip
Winton Street, W.R., Public way, from Beech Street to approximately 639 southwesterly.				Odd	14 13 4 7		
5 02131	6			Even	02124 14		
Wirt Street, Bri., Public way, from opposi Henshaw Street to 307 Washington Street.	te 29 22 39 4				10 4 7 02124		
02135				Wood Avenue, Dor., H.P., Public way,	from 531		
Wise Street, Rox., Public way, from 278 C Street to Roys Street.	Centre 10 76 10			Cummins Highwy to 853 River Street. 1 - 111, 2 - 122	18 6 5		
02130					8 02126		
Wistar Place, Chsn., Private way, from 42 Street to northwesterly.	2 Elm 2 51 1			115 - 135	18 8 5 8		
02129	1				02126		
Withington Street, Dor., Public way, from Norfolk Street to 29 Torrey Street.	17 84			124 - 330	18 6 5 8		
02124	7			137 - 221	02136 18		
Wolcott Court, H.P., Public way, from Hyde Park Avenue and 200 Neponset V Parkway at Wolcott Square to approxim 126 feet northeast of 8 Wolcott Street.	/alley			227 - 329	8 5 8 02136 18 15		
02136	0				5 8		
Wolcott Square, H.P., at the junction of Park Avenue, Neponset Valley Park Prescott Street and Wolcott Square. 5 02136				Wood Street, Chsn., Public way, from Street to between 169 and 185 Main St	02136 58 High		
Wolcott Street, Dor., Public way, from	n 39			02129			
Columbia Road to between 73 and 76 Street.				Woodard Road, W.R., Public way, fron and opposite 55 and 71 Emmonsdale 727 West Roxbury Parkway. 1 - 47, 2 - 126			
02121					6		
 Wolcott Street, H.P., from 12 Wolcott Consoutheasterly. Public way, from 12 Wolcott Courapproximately 423 feet southeasterly. Private way, from the end of the public w southeasterly. 	t to			53 - 125	6 02132 20 14 6 6		
5	20 8				02132		
02136				Woodbine Street, Rox., Public way, Blue Hill Avenue to 324 Warren Street.	2		
Wolfe Street, W.R., Public way, from 177 Street to 614 La Grange Street.	Dent 20 12			02119	47 10		
6 02132	6			Woodbole Avenue, Dor., Public way, Standard Street to near 17 Woodgate St	reet. 18		
Wollaston Terrace, Dor., Public way, from Jones Avenue to 112 Woodrow Avenue.	m 33			02126	14 7		

Street	WdPrec	Dist PWD Zip	Street	Wd	Prec	Dist PWD	Zip
Woodbourne Road, W.R., Public way, fre Eastland Road to 30 Eastland Road.	om 12 19 76 2			*Woodland Place, H.P., Private way, from Maple Street to southwesterly.	65 18 18		
02130	2			5 02136	8		
Woodbrier Road, W.R., Public way, from Centre Street to approximately 592 southeasterly.	feet 20 56			Woodland Road, W.R., Public way, from Moss Hill Road to opposite 345 Pond Street.			
02132	6			02130			
Woodcliff Street, Dor., Rox., Public way, 244 Blue Hill Avenue to approximately 21 southeast of 130 Howard Avenue. 1 - 71, 2 - 56	4 feet 13			Woodlawn Street, W.R., Public way, from Hyde Park Avenue to approximately 1,067 f southeasterly at the Forest Hills Cemetery.			
	1 7			02130			
58 - 78	3 02125 13 4			Woodledge Street, Dor., Public way, from Cunningham Street to approximately 237 f northerly.	eet		
	7			Odd	13 1		
	3 02125				7 3		
Wooddale Avenue, Dor., Public way, from	n 128			Even 021	25 13		
Delhi Street to 159 West Selden Street.	18 24				4		
02126	7				7 3		
Woodfield Street, Dor., Public way, fror	n 598			021			
Gallivan Boulevard to 122 Minot Street.	16 93 7			 Woodley Avenue, W.R., from 76 De Soto Ro to 5016 Washington Street. Public way, from 5016 Washington Street 			
02122				approximately 430 feet southeasterly. *Private way, from the end of the public way	to		
Woodford Street, Dor., Public way, opposite 14 Magnolia Street to 25 Ma Street.				76 De Soto Road.	20 36 6		
	27 3			02132			
02125	-			Woodman Street, W.R., Public way, from Custer Street to opposite 24 Jamaica Street.			
Woodgate Street, Dor., Public way, from Morton Street to 107 Standard Street.	1033 18 14			02130	96 2		
02126	7			Woodmere Street, Dor., Public way, from 9	000		
Woodglen Road, H.P., Public way, fror Garfield Avenue to 118 Washington Street.				Morton Street to 31 Woodbole Avenue.	18 14 7		
5	17 8			02126			
02136				Woodmont Street, Bri., Public way, from Brooks Street to approximately 450 f			
Woodhaven Street, Dor., Public way, from Blue Hill Avenue to Cummins Hig between Brockton Street and Regis Road.				northwesterly.	22 11 4		
1 - 75	18			02135	4		
	3 5 7 02126			Woodrow Avenue, Dor., Public way, from 11 Blue Hill Avenue to 129 Norfolk Street at N England Avenue.			
2 - 126, 79 - 123	18 21			1 - 23	17 5		
	5				4 7		
	7 02126			021			

Street	WdPrec Dist PW	D Zip Street	Wd	Prec Dist PWD Zip
2 - 18	17 7			3 02119
20 - 112, 25 - 157	4 7 02124 14 10		*Woodville Terrace, Rox., Private way, fro Woodville Street to southeasterly.	om 13 8 57 3
	4		02119	5
118 - 166	7 02124 14		Woodward Avenue, Rox., Public way, from Dudley Street to 105 George Street.	n 430 8 57
	13 4 7		02119	3
163 - 255, 170 - 262	02124 14 12 4 7		*Woodward Place, S.B., Private way, fr Woodward Street to southeasterly.	om 9 7 62 5
	02124		02127	
Woodruff Way, Dor., Public way Woodbole Avenue to approximatel southeast of near 121 Woodbole Aven	y 900 feet nue. 18 14		Woodward Street, S.B., Public way, from Dorchester Avenue to 361 Dorchester Stree Odd	
02126	7			5
*Woods Place, Chsn., Private way North Mead Street to northwesterly.	y, from 16 2 71		Even	02127 7 5 2
	1			5
02129				02127
Woodside Avenue, W.R., Public wa Forest Hills Street to 3316 Washingto Odd	n Street. 11		Woodward Park Street, Dor., Public way, opposite 28 Folsom Street to 58 Howard Av	
	7 6		02125	2
Even	2 02130 11		Woodworth Street, Dor., Public way, fro Redfield Street to opposite 59 Walnut Street	
	6 6		3	7
	2		02122	10
Woodstock Avenue, Bri., Public way			Woolsey Square, W.R., Public way, from no Gordon Street to near 131 Green Street.	ear 13 19 66
Kelton Street to 295 Summit Avenue	21 89		02130	2
02146	4		Woolson Street, Dor., Public way, from	near
02146 Woodville Park, Rox., Public way Dennis Street to approximately	320 feet		1222 Blue Hill Avenue to 465 Norfolk Stre	
southeasterly.	8 57 3		02126 Worcester Square, B.P., Public way, from	
02119			Harrison Avenue to 1672 Washington Stree	
Woodville Street, Rox., Public way Blue Hill Avenue to 69 West Cottage	Street.		02118	22 1
1 - 25	8 5 7 3 02119		Worcester Street, B.P., Public way, from Columbus Avenue to 1679 Washington Stree 1 - 101, 2 - 100	
2 - 46, 29 - 49	8 7 7			7 1 02118

	Street	WdPrec	Dist PWD Zip	Street	Wd	Prec Dist PW	D Zip
1 Wren Street, ILB, Public way, from 70 problem opposite if 50 (ching Street, to opposite 150 william F.MC.Claim Highway, Note; the produced from 40 workworth Street, is called the Charter Finest Andrews Footbrdge. 2 - 78 20 1 - 11, 2 - 110 1 6 6 1 - 11, 2 - 110 1 6 6 1 - 12, 186, 115 - 189 1 6 6 1 - 12, 186, 115 - 189 1 6 6 1 - 12, 186, 115 - 189 1 6 6 1 - 12, 186, 115 - 189 1 6 6 1 - 12, 186, 115 - 189 1 6 6 1 - 12, 186, 115 - 189 1 6 6 1 - 12, 186, 115 - 189 1 6 6 1 - 162, 186, 115 - 189 1 6 6 1 - 101, 2 - 186, 115 - 189 1 6 6 1 - 102, 28 171 - 277 10 0 1 - 186, 115 - 189 1 6 6 6 1 - 186, 115 - 189 1 6 1 6 1 - 167, 180, 180 cwst, from 70	105 - 159, 106 - 158						
wordsworth Street, E.B., Police Way, from opposite 10° Coloridge Street to opposite 150 1 - 169, 80 - 168 30 William F. McClellan Highway, from 210 1 6 1 - 111, 2 - 110 1 6 1 - 111, 2 - 110 1 6 1 - 111, 2 - 110 1 6 1 - 111, 2 - 110 1 6 1 - 111, 2 - 110 1 6 1 - 112, 2 - 186, 113 - 189 1 02128 World Trude Center Avenue, S.B., from Commonweilh Per at the World Trade Center, above Scapen Fuel Concentration Center near D Pairwey Scapen Center, above Sca		1				0 Robin	
opposite 167 Coloridge Street to opposite 150 6 William F. Kucklahn Highway, Err, from 6 between 158 and 175 Worksworth Street, is 2 - 78 20 1 - 111, 2 - 110 1 6 02128 170 - 228, 171 - 277 20 02128 02128 6 World Trade Center Avenue, S.B., from 63 63 02128 02128 7 01 World Trade Center Avenue, S.B., from 63 7 0124 Note; the source, is under the case, control and more street, opposite the Boston Convention Center nare D 7 0124 Note; this avenue, was formerity called Viaduet. 9 9 102124 World Street, W.R., from 22 Brock Farm Road 6 02131 02100 25 5 0 0 02110 6 02131 32 32 Varenses of Proving Wars Parkeway. 02127 10 32 02110 6 02131 32 10 02121 5 0 0 32 10 32 02110 6 0 0 32							
William F. McClellan Highway: 6 Note: the potition of Worksworth Street, is 2 - 78 20 1 - 111, 2 - 110 1 6 1 - 112, 2 - 110 1 6 1 - 111, 2 - 110 1 6 1 - 112, 2 - 110 1 6 02128 100 - 228, 171 - 277 20 012 - 28, 171 - 277 20 6 02128 02132 6 02128 100 - 228, 171 - 277 20 02132 02132 6 02128 100 - 228, 171 - 277 20 02132 02132 6 02128 Wrentham Street, Dar., Public way, from 597 7 02124 7 7 7 02124 7 7 7 02124 7 7 7 7 02124 7 7 7 7 7 02120 10 10 10 10 10 10 02110 10 10 10 10 10 10 02110 10 10 </td <td></td> <td></td> <td></td> <td></td> <td></td> <td></td> <td></td>							
between 158 and 175 Worksworth Steet, is called the Charles Emest Andrews Footbridge. 1 - 111, 2 - 110 1 - 112, - 110 1 - 112, - 110 1 - 112, - 110 1 - 112, - 110 1 - 120 1 - 110 1 - 110 1 - 100 1 100 1 - 100 1	William F. McClellan Highway.					6	
called the Charles Finest Andrews Footbridge. 1 1 - 111, 2 - 110 11 1 - 111, 2 - 110 11 9 170 - 228, 171 - 277 112 - 186, 113 - 189 12 02128 Wrentham Street, Dor., Public way, from 597 Adams Street to 1856 Dorchester Avenue. 16 02128 Wrentham Street, Dor., Public way, from 70 Street 02124 World Trade Center Avenue, S. I., from 02124 Commonwealth Pier at the World Trade Center, above Scaport Houlcard to Summer Street, Order Avenue, S. I., from 70 02124 World Trade Center Avenue, S. I., from 70 02124 World Trade Center Avenue, S. I., from 70 02124 Boots Convention Center near D 10 Street 02130 02100 10 02110 10 02120 5 02131 10 02130 20 02131 21 02130 21 02131 32 02132 5 02132 21 03131 21 04 6					2 78		
1 - 111, 2 - 110 1 0		,			2 - 78		
$ \begin{array}{cccc} & & & & & & & & & & & & & & & & & $		1					
$\begin{array}{c} 9 \\ 0.2128 \\ 112 - 186, 113 - 189 \\ 12 \\ 0.2128 \\ \hline 12 - 186, 113 - 189 \\ 12 \\ 0.2128 \\ \hline 12 - 186, 113 - 189 \\ 12 \\ 0.2128 \\ \hline 12 - 186, 113 - 189 \\ 12 \\ 0.2128 \\ \hline 12 - 186, 113 - 189 \\ 12 \\ 0.2128 \\ \hline 12 \\ \hline 12 - 186, 113 - 189 \\ 12 \\ 0.2128 \\ \hline 12 \\ \hline 12 - 186, 113 - 189 \\ 12 \\ 0.2128 \\ \hline 12 \\ \hline \\ 0 \\ \hline 12 \\ 12 \\$							
$\begin{array}{cccccccccccccccccccccccccccccccccccc$					170 - 228, 171 - 277	20	
	112 196 112 190						
$\begin{array}{c} \begin{array}{c} \begin{array}{c} \begin{array}{c} \begin{array}{c} \\ 02128 \end{array} \end{array} \end{array} \\ \begin{array}{c} \mbox{Wretham Street, Dor., Public way, from 597 Adams Street to 1856 Dorchester Avenue, 16 63 \\ \hline \\ \mbox{Adams Street to 1856 Dorchester Avenue, 16 63 \\ \hline \\ \mbox{Adams Street to 1856 Dorchester Avenue, 16 63 \\ \hline \\ \mbox{Adams Street to 1856 Dorchester Avenue, 16 63 \\ \hline \\ \mbox{Adams Street to 1856 Dorchester Avenue, 16 7 \\ \hline \\ \mbox{Basic Dorchester Avenue, is under the care, control and caster Avenue, 16 1 \\ \hline \\ \mbox{Adams Street to 1856 Dorchester Avenue, 16 1 \\ \hline \\ \mbox{Street}. \\ \mbox{Note; this avenue, was formerly called Viaduet.} \\ \hline \\ \mbox{C2110} \end{array} \\ \begin{array}{c} \begin{array}{c} \begin{array}{c} 0 \\ \mbox{Street}, Ne, from 22 Brook Farm Road to opposite 6 Dwinell Street to 170 \\ \hline \\ \mbox{Veterans of Foreign Wars Parkway.} \end{array} \\ \begin{array}{c} \begin{array}{c} 0 \\ \mbox{Private way, from 251 } \\ \mbox{Adams Street to 22 Brook Farm Road 17 6 \\ \hline \\ \mbox{Output Veterans of Foreign Wars Parkway, 0 2126 \\ \hline \\ \mbox{Worel Street, S. B., Private way, from 251 } \\ \mbox{Atrees to southeasterly.} \\ \mbox{Atrees to southeasterly.} \\ \mbox{Output Discovers Street to 29 Tilesboro Street.} \\ \begin{array}{c} 0 \\ \mbox{Output Discovers Street to 29 Tilesboro Street.} \\ \mbox{Other Street, No., Public way, from 252 } \\ \mbox{Other Street, No., Public way, from 251 } \\ \mbox{Atrees to 29 Tilesboro Street.} \\ \mbox{Other Street, No., Public way, from 252 } \\ \mbox{Other Street, No., Public way, from 324 } \\ \mbox{Other Street, No., Public way, from 340 } \\ \mbox{Other Street, No., Public way, from 340 } \\ \mbox{Other Street, No., Public way, from 340 } \\ \mbox{Other Street, No., Public way, from 340 } \\ \mbox{Other Street, No., Public way, from 340 } \\ \mbox{Other Street, No., Public way, from 340 } \\ \mbox{Other Street, No., Public way, from 340 } \\ \mbox{Other Street, No., Public way, from 340 } \\ \mbox{Other Street, No., Public way, from 340 } \\ \mbox{Other Street, No., Public way, from 340 } \\ \mbox{Other Street, No., Public way, from 340 } \\ \mbox{Other Street, No., Public way, from 340 } \\ Other Street, No., Public way$	112 - 180, 113 - 189						
02128Wrentham Street, Dor., Public way, from 597 Adams Street 10 Storek, Step 10 9000111World Trade Center, above Seaport Boulevard to Summer Street, opposite the Boston Convention Center near D Street. Note; this avenue, was formerly called Viaduet.61 25Note; this avenue, was formerly called Viaduet. 10 50211061 25Worldy Street, W.R., from 22 Brook Farm Road to opposite o Dwinell Street. Public way, from 715 Veterans of Foreign Wars Parkway.9Public way, from 715 Veterans of Foreign Wars Parkway to 22 Brook Farm Road. 10 9Public way, from 715 Veterans of Foreign Wars Parkway to 22 Brook Farm Road. 12 9Wortell Street, S.B., Private way, from 251 A Street to southeasterly. 12 8Worrell Street, D20, Public way, from 251 7 7Worrell Street, D20, Public way, from 251 7 7Worrell Street, D20, Public way, from 600 Hunington Avenue to 1605 Tremont Street. 10 10 9Worrell Street, D20, Public way, from 6060 Hunington Street, D20, Public way, from 6060 Hunington Avenue to 1605 Tremont Street. 10 10 10Worthington Street, Nox., Public way, from 340 Centre Street to 137 Lamartine Street. 10 10 10 1091-101, 92-1009991-101, 92-10092130						02132	
WordTradeCenterAvenue, S. B., from Commonweith Pier at the Wordh Trade Center, above Scaport Boulevard to Summer Street, opposite the Boston Convention Center near D Street.7Otte: this avenue, is under the care, control and custody of the M.P.A.7102124Note: this avenue, was formerly called Viaduet.7Outlet 25211002110255Worky Street, W.R., from 22 Brook Farm Road to opposite 6 Dwinell Street.100211056Worky Street, W.R., from 22 Brook Farm Road to opposite 6 Dwinell Street.7Veteraus of Foreign Wars Parkway.20Parkway to 22 Brook Farm Road to 21327*Wright's Court, S.B., Private way, from 251 A Street to 301 Street to 710 Veteraus of Parme Road. to 21327*Worned Street, S.B., Private way, from 251 A Street to 29 Tilesboro Street.1602110502132*Wornel Street, Dor., Public way, from 22 Dope's Hill Street to 29 Tilesboro Street.160212077021227Worthington Street, Row, Private way, from 660 Humington Avenue to 1605 Tremont Street. 110110213040 - 52, 41 - 4710102130		-				e. 16	
Commonwealth Fier at the World Trade Center, above Scaport Boulevand to Summer Street, opposite the Boston Convention Center near D Street.02124* Wright Street, W.R., Private way, from 70 Hawthorne Street to approximately 223 feet north-assetry and after an interval, from a point approximately 102 feet southeast of 59 Sycamore Street to 39 Systemore Street to 19 Street.0211061 2510 5 6 02131Worley Street, W.R., from 22 Brook Farm Road to opposite 6 Dwinell Street to 710 Veterans of Foreign Wars Parkway to 22 Brook Farm Road. 20 6 6 02132*Wright'S court, S.B., Private way, from 202 Baker Street to opposite 91 Gardner Street. 26 6 02132*Morey Street, S.B., Private way, from 251 A Street to 29 Tilesboro Street. 1 5 0221020 20 2132*Wring Street, Dor., Public way, from 22 Pope's Hill Street to 29 Tilesboro Street. 1 - 35, 2 - 3420 20 210Worrell Street, I - 35, 2 - 34 0 10 40 - 52, 41 - 47 1010Worrell Street, I - 35, 2 - 3410 2 2 2 1002120 40 - 52, 41 - 4710 10213011 2 2	World Trade Center Avenue S.B.	from					
opposite the Boston Convention Center near D Street. Note: this avenue, is under the care, control and custedy of the M.P.A."Wright Street, W.R., Private way, from 70 Hawthorne Street to 59 Sycamore Street in 59 Sycamore Street to 59 Sycamore Street in 50 Sycamore Street in 50 Sycamore Street in 54 Weight's Court, S.B., Private way, from 20 Pade in 50 Sycamore Street in 54 Weight Avenue, W.R., Public way, from 20 Pade in 56 Socamer Street in 20 Pade in 56 Socamer Street in 20 Pade in 56 Socamer Street in 20 Pade in 20 Pa	Commonwealth Pier at the World Trade	e Center,			02124	,	
Note: this avenue, is under the care, control and custody of the M.P.A.northeaster(y and after an interval, from a point approximately 102 feet southeast of 59 Sycamore Street to 59 Sycamore Street.1902110 $\frac{61}{25}$ 5602110*Wright's Court, S.B., Private way, from 279 Athens Street to 354 West Broadway.602110*Wright's Court, S.B., Private way, from 279 Athens Street to 354 West Broadway.602110*Wright's Court, S.B., Private way, from 279 Athens Street to 354 West Broadway.60212020502127*Private way, from 715 Veterans of Foreign Wars Parkway to 22 Brook Farm Road 02132208*Wornwood Street, S.B., Private way, from 251 A Street to southeasterly.602132*Wornwood Street, S.B., Private way, from 251 A Street to 29 Tilesboro Street.602132*Wornington Street, Dor., Public way, from 252 A Street to 29 Tilesboro Street.10702120702130102Worthington Street, Rox., Public way, from 252 A Street to 137 Lamartine Street.1010210072021301Worthington Street, Rox, Public way, from 22 Pope's Hill Street to 1605 Tremont Street.1011 - 35, 2 - 34102021300102021300102021300102021300102021300102021300102021300 <td>opposite the Boston Convention Center</td> <td></td> <td></td> <td></td> <td></td> <td></td> <td></td>	opposite the Boston Convention Center						
custody of the M.P.A.approximately 102 feet southeast of 59 Sycamor Street to 59 Sycamor Street of 59 Sycamor Street to 354 West Broadway.02110* Wright's Court, S.B., Private way, from 279 Athens Street to 354 West Broadway.weterans of Foreign Wars Parkway to 22 Brook Farm Road. 17 6 6 0213220 Street to 30 Street, S.B., Private way, from 202 Baker Street to opposite 91 Gardner Street. 20 20132* Wornwood Street, S.B., Private way, from 251 A Street to 29 Tilesboro Street.6 10 25 2120Worrell Street, Dor., Public way, from 22 Pope's Hill Street to 29 Tilesboro Street.16 23 20 2130Worrington Street, Rox., Public way, from 660 Huntington Arenue to 1605 Tremont Street. 10 02120 40 - 52, 41 - 4710 2 20 2130Worthington Arenue to 1605 Tremont Street. 10 0213010 21 2102130 0213091 - 101, 92 - 10002130 0213091 - 101, 92 - 100		strol and					
Note; this avenue, was formerly called Viaduct.Sycamore Street to 59 Sycamore Street.19 25 25 6 02110 25 6 Worley Street, W.R., from 22 Brook Farm Road to opposite 6 Dwinell Street. 77 Public way, from opposite 6 Dwinell Street to 710 Veterans of Foreign Wars Parkway to 22 Brook Farm Road. 17 20127 *Private way, from 715 Veterans of Foreign Wars Parkway to 22 Brook Farm Road. 17 02127 *Wornwood Street, S.B., Private way, from 251 A Street to southeasterly. 6 02132 6 Worrell Street, Dor., Public way, from 22 Pope's Hill Street to 29 Tilesboro Street. 16 57 02122 77 02122 77 02122 77 02122 77 02122 60 $40 - 52, 41 - 47$ 10 10 02130 $91 - 101, 92 - 100$ $40 - 52, 41 - 47$ 10 10 02130 6		inor and					
25 5 6 02110 Workey Street, W.R., from 22 Brook Farm Road to opposite 6 Dwinell Street to 710 *Wright's Court, S.B., Private way, from 279 Athens Street to 354 West Broadway. 32 *Public way, from opposite 6 Dwinell Street to 710 32 veterans of Foreign Wars Parkway. 32 *Private way, from 715 Veterans of Foreign Wars Parkway to 22 Brook Farm Road. 20 6 6 02132 02132 *Wornwood Street, S.B., Private way, from 251 A Street to southeasterly. 12 5 02210 6 Worrell Street, Dor., Public way, from 22 Pope's Hill Street to 29 Tilesboro Street. 16 12 7 02122 7 Worthington Street, Rox., Public way, from 660 10 Huntington Avenue to 1605 Tremont Street. 10 1 2 02130 9 10 2 0 10 2 0 10 2 0 10 2 0 10 2 0 10 2 0 10 2	Note; this avenue, was formerly called V					19	
0211002131Worley Street, W.R., from 22 Brook Farm Road to opposite 6 Dwinell Street. Public way, from 2018 Extent to 710 Veterans of Foreign Wars Parkway. 32 32 *Private way, from 715 Veterans of Foreign Wars Parkway to 22 Brook Farm Road. 20 17 32 02127 *Wornwood Street, S.B., Private way, from 202 Baker Street to opposite 9 I Gardner Street. 26 02132 02132 *Wornwood Street, S.B., Private way, from 251 A Street to southeasterly. 5 02132 *Wornwood Street, S.B., Private way, from 251 A Street to 29 Tilesboro Street. 16 77 "Wyman Place, Rox., Private way, from 284 Centre Street to 137 Chestnut Avenue. 77 2130 Worthington Street, Rox, Public way, from 660 Huntington Avenue to 1605 Tremont Street. $1 - 35, 2 - 34$ 10 02120 02130 Worthington Street, Rox, Public way, from 660 Huntington Avenue to 1605 Tremont Street. $1 - 35, 2 - 34$ 10 02120 $40 - 52, 41 - 47$ 10 02130 Worthington Street, Area 02130 02130					5		
Worley Street, W.R., from 22 Brook Farm Road to opposite 6 Dwinell Street. Public way, from poposite 6 Dwinell Street to 710 Veterans of Foreign Wars Parkway to 22 Brook Farm Road. 20 * Private way, from 715 Veterans of Foreign Wars Parkway to 22 Brook Farm Road. 20 6 6 02132*Wright's Court, S.B., Private way, from 202 Baker Street to opposite 91 Gardner Street. 20 Baker Street to opposite 91 Gardner Street. 20 02132 32 02127 *Wornwood Street, S.B., Private way, from 251 A Street to southeasterly. 02210 6 6 6 02132 02132 *Wornell Street, Dor., Public way, from 22 Pope's Hill Street to 29 Tilesboro Street. 16 02122 16 77 02122 02130 Worthington Street, Rox., Public way, from 660 Huntington Avenue to 1605 Tremont Street. $1 - 35, 2 - 34$ 00 $40 - 52, 41 - 47$ 10 00 10 $91 - 101, 92 - 100$ $91 - 101, 92 - 100$ 02130 02130 $91 - 101, 92 - 100$ 02130 91 02130	02110				02131		
to opposite 6 Dwinell Street. Public way, from opposite 6 Dwinell Street to 710 Veterans of Foreign Wars Parkway. * Private way, from 715 Veterans of Foreign Wars Parkway to 22 Brook Farm Road. 20 6 02132 * Wornwood Street, S.B., Private way, from 251 A Street to southeasterly. 6 02132 * Wornmewood Street, S.B., Private way, from 251 A Street to southeasterly. 6 02132 * Wornmewood Street, S.B., Private way, from 251 A Street to southeasterly. 6 02132 * Wornmewood Street, S.B., Private way, from 222 pop's Hill Street to 29 Tilesboro Street. 16 1-35, 2-34 10 02120 Worthington Street, Rox., Public way, from 660 Huntington Avenue to 1605 Tremont Street. 10 1-35, 2-34 10 02120 40 - 52, 41 - 47 10 02130	Worley Street, W.R., from 22 Brook Fai	rm Road					
Public way, from opposite 6 Dwnell Street to 710 Veterans of Foreign Wars Parkway to 22 Brook Farm Road.5* Private way, from 715 Veterans of Foreign Wars Parkway to 22 Brook Farm Road.20 17 186660213266* Wornwood Street, S.B., Private way, from 251 A Street to southeasterly.6602132126602132602132* Wornwood Street, S.B., Private way, from 251 A Street to southeasterly.60213202210502132Worrell Street, Dor., Public way, from 22 Pope's Hill Street to 29 Tilesboro Street.167702122702130Worthington Street, Rox., Public way, from 660 Huntington Avenue to 1605 Tremont Street.102110213091 - 101, 92 - 100940 - 52, 41 - 471026021301021301	to opposite 6 Dwinell Street.				Athens Street to 354 West Broadway.		
* Private way, from 715 Veterans of Foreign Wars Parkway to 22 Brook Farm Road. 20 17 6 17 6 6 02132 6 * Wornwood Street, S.B., Private way, from 251 A Street to southeasterly. 6 12 6 5 02132 * Wornwood Street, S.B., Private way, from 251 A Street to southeasterly. 6 12 5 02210 7 Worrell Street, Dor., Public way, from 22 Pope's Hill Street to 29 Tilesboro Street. 10 02122 7 Worthington Street, Rox., Public way, from 660 Huntington Avenue to 1605 Tremont Street. 1 1 - 35, 2 - 34 10 02120 8 40 - 52, 41 - 47 1		et to 710					
Parkway to 22 Brook Farm Road. 20 Wycliff Avenue, W.R., Public way, from 202 6 6 6 02132 6 6 *Wormwood Street, S.B., Private way, from 251 6 6 A Street to southeasterly. 6 6 02132 12 6 02132 *Wormwood Street, S.B., Private way, from 251 6 02132 A Street to southeasterly. 12 6 02132 02210 5 02130 *Wyman Place, Rox., Private way, from 284 Centre Street to 13 Chestnut Avenue. 10 7 Vorrell Street, Dor., Public way, from 22 Pope's 16 02130 Hill Street to 29 Tilesboro Street. 16 02130 Vorthington Street, Rox., Public way, from 660 7 02130 Huntington Avenue to 1605 Tremont Street. 1 1 1 1 10 2 02130 9 40 - 52, 41 - 47 10 2 02130		on Wars			02127		
		-					
02132 6 *Wornwood Street, S.B., Private way, from 251 6 A Street to southeasterly. 6 12 12 02210 5 Worrell Street, Dor., Public way, from 22 Pope's 10 Hill Street to 29 Tilesboro Street. 16 53 7 02122 0 Worthington Street, Rox., Public way, from 660 Huntington Avenue to 1605 Tremont Street. 6 1 - 35, 2 - 34 10 02120 2 40 - 52, 41 - 47 10 1 02130	4				Baker Street to opposite 91 Gardner Stre		
*Wornwood Street, S.B., Private way, from 251 *Wyman Place, Rox., Private way, from 284 A Street to southeasterly. 12 02210 5 Worrell Street, Dor., Public way, from 22 Pope's 10 Hill Street to 29 Tilesboro Street. 16 7 02120 Worthington Street, Rox., Public way, from 660 Huntington Avenue to 1605 Tremont Street. $1 - 35, 2 - 34$ 10 02120 2 $40 - 52, 41 - 47$ 10 $40 - 52, 41 - 47$ 1		0					
A Street to southeasterly. 12 11 12 1	*W	251			02132		
$\begin{array}{c} 12 \\ 5 \\ 02210 \\ \hline \\ \textbf{Worrell Street, Dor., Public way, from 22 Pope's \\ Hill Street to 29 Tilesboro Street. 16 \\ 53 \\ 02122 \\ \hline \\ \textbf{Worthington Street, Rox., Public way, from 660 \\ Huntington Avenue to 1605 Tremont Street. 1 \\ 1 - 35, 2 - 34 \\ 02120 \\ 40 - 52, 41 - 47 \\ 1 \end{array} \begin{pmatrix} 12 \\ 5 \\ 5 \\ 7 \\ 02122 \\ \hline \\ Worthington Street, Rox., Public way, from 660 \\ 10 \\ 10 \\ 10 \\ 10 \\ 10 \\ 2 \\ 2 \\ 10 \\ 10$						om 284	
$\begin{array}{cccccccccccccccccccccccccccccccccccc$		12				Chastnut	
7/7Worrell Street, Dor., Public way, from 22 Pope'sHill Street to 29 Tilesboro Street.1653702122Wyman Street, Rox., Public way, from 340Worthington Street, Rox., Public way, from 660Wyman Street, Rox., Public way, from 340Huntington Avenue to 1605 Tremont Street.11 - 35, 2 - 341020213040 - 52, 41 - 471012102130	02210	5					
Hill Street to 29 Tilesboro Street.16 53 7 02130 Worthington Street, Rox., Public way, from 660 Huntington Avenue to 1605 Tremont Street. 02130 1 - 35, 2 - 3410 2 2 10 40 - 52, 41 - 47 02120 40 - 52, 41 - 4710 1 02130							
$ \begin{array}{c} 53\\7\\02122\\ \hline \textbf{Worthington Street, Rox., Public way, from 660}\\ Huntington Avenue to 1605 Tremont Street.\\1 - 35, 2 - 34\\ 10\\6\\40 - 52, 41 - 47\\ 1\end{array} \begin{array}{c} 53\\7\\0\\0\\0\\0\\0\\0\\0\\0\\0\\0\\0\\0\\0\\0\\0\\0\\0\\0\\$		-			02130	2	
02122Centre Street to 137 Lamartine Street. $1 - 87, 2 - 90$ 10 9 Worthington Street, Rox., Public way, from 660 Huntington Avenue to 1605 Tremont Street. $1 - 35, 2 - 34$ 10 2 02130 9 $91 - 101, 92 - 100$ $000000000000000000000000000000000000$		53				om 340	
Worthington Street, Rox., Public way, from 660 9 Huntington Avenue to 1605 Tremont Street. 6 1 - 35, 2 - 34 10 2 2 02130 8 91 - 101, 92 - 100 19 10 4 02120 6 40 - 52, 41 - 47 10 2 1 02130	02122	7			Centre Street to 137 Lamartine Street.		
1 - 35, 2 - 34 10 2 2 02130 8 91 - 101, 92 - 100 10 4 02120 6 40 - 52, 41 - 47 10 1 02130					1 07,2-90		
2 8 91 - 101, 92 - 100 4 02120 40 - 52, 41 - 47 1 1 02130 6 2 02130 6 2 02130 6 2 02130 6 02130 6 02130 6 02130 6 02130 6 02130 0 4 02130 0 4 02130 0 4 02130 0 4 02130 0 4 02130 0 4 02130 0 4 02130 0 4 02130 0 4 02130 0 4 02130 0 4 02130 0 4 0 2 0 2 0 1 9 1 0 0 2 0 0 1 9 1 0 0 2 0 0 0 2 0 0 0 0 0 0 0 0 0 0 0 0							
10 4 02120 6 40 - 52, 41 - 47 10 1 02130	1 - JJ, 2 - J 1						
02120 6 40 - 52, 41 - 47 10 2 1 02130					91 - 101, 92 - 100		
40 - 52, 41 - 47 10 2 1 02130							
1 02150	40 - 52, 41 - 47	10				2	
		-				02130	
		5					

Street	WdPrec Dist PWD Zip	Street	Wd	Prec Dist PWD	Zip
Wyola Place, Dor., Public way, from Columbia Road to Vaughan Avenue.	247 14 14 3		Railroad. 5 02126	18 21 7	
02121	5				
Wyoming Street, Rox., Public way, from Humboldt Avenue to 493 Warren Street. 02121	n 120 12 27 10		*Yuill Circle, H.P., Private way, from Neponset Valley Parkway to 214 Nepo Valley Parkway.		
			02136		
Wyvern Street, W.R., Public way, from be 348 and 362 Hyde Park Avenue to 62 Nep Avenue. 6 02131			Yuletide Road, Dor., H.P., Public way, from Hebron Street to 20 Seminole Street. 02126	1201 18 65 8	
*Yale Terrace, W.R., Private way, from 1 Hills Avenue to 113 Morton Street. 1 - 39, 2 - 60	Forest 11 8 5 2		*Zamora Court, W.R., Private way, from Zamora Street to approximately 190 southwesterly. 02130		
45 - 55	02130 19 7 6 2		Zamora Street, W.R., Public way, from Castleton Street to 59 Perkins Street. 02130	n 14 10 96 2	
Yarmouth Street, B.P., Public way, Carleton Street to 357 Columbus Avenue. 02116	02130 from 4 22 1		Zeigler Street, Rox., Public way, from Dearborn Street to 38 Warren Street. 1 - 31, 2 - 34	9 5 7 10	
 York Street, Dor., Public way, from 112 Gle Street to 61 Greenwood Street. 02121 	nway 14 24 3		35 - 139, 36 - 144	2119 8 4 7 10 2119	
Yorktown Street, W.R., Public way, opposite 562 La Grange Street to oppos Potomac Street.	from ite 58 20 12 6		Zeller Street, W.R., Public way, from 95 Sel Street to approximately 764 feet northwester 1		
02132			02131		
*Young's Road, Dor., Private way, fro Regis Road to northwesterly at the M.F			Zwiercan Way, S.B. Note; see Al Zwiercan Way.		